

THE FEDERAL COMMITTEE FOR METEOROLOGICAL SERVICES AND SUPPORTING RESEARCH (FCMSSR)

MR. SCOTT B. GUDES, Chairman Department of Commerce

DR. ROSINA BIERBAUM Office of Science and Technology Policy

DR. RAYMOND MOTHA Department of Agriculture

MR. JOHN J. KELLY, JR. Department of Commerce

CAPT FRANK GARCIA, USN Department of Defense

DR. ARISTIDES PATRINOS Department of Energy

DR. ROBERT M. HIRSCH Department of the Interior

MR. RALPH BRAIBANTI Department of State

MR. RANDOLPH LYON Office of Management and Budget MR. MONTE BELGER Department of Transportation

MS. MARGARET LAWLESS (Acting) Federal Emergency Management Agency

DR. GHASSEM R. ASRAR National Aeronautics and Space Administration

DR. MARGARET S. LEINEN National Science Foundation

MR. PAUL MISENCIK National Transportation Safety Board

MR. ROY P. ZIMMERMAN U.S. Nuclear Regulatory Commission

DR. JOEL SCHERAGA (Acting) Environmental Protection Agency

MR. SAMUEL P. WILLIAMSON Federal Coordinator

MR. JAMES B. HARRISON, Executive Secretary Office of the Federal Coordinator for Meteorological Services and Supporting Research

THE INTERDEPARTMENTAL COMMITTEE FOR METEOROLOGICAL SERVICES AND SUPPORTING RESEARCH (ICMSSR)

MR. SAMUEL P. WILLIAMSON, Chairman Federal Coordinator

DR. RAYMOND MOTHA Department of Agriculture

MR. JOHN E. JONES, JR. Department of Commerce

CAPT FRANK GARCIA, USN Department of Defense

MR. RICKEY PETTY Department of Energy

MR. LEWIS T. MOORE Department of the Interior

MR. JEFFREY MACLURE Department of State

MR. DAVID WHATLEY Federal Aviation Administration Department of Transportation DR. JONATHAN M. BERKSON United States Coast Guard Department of Transportation

DR. JOEL SCHERAGA (Acting) Environmental Protection Agency

MR. JOHN GAMBEL Federal Emergency Management Agency

DR. RAMESH KAKAR National Aeronautics and Space Administration

DR. JARVIS MOYERS National Science Foundation

MR. DONALD E. EICK National Transportation Safety Board

MS. LETA A. BROWN U.S. Nuclear Regulatory Commission

MS. JENNIFER BAFFI Office of Management and Budget

MR. JAMES B. HARRISON, Executive Secretary Office of the Federal Coordinator for Meteorological Services and Supporting Research

FEDERAL COORDINATOR FOR METEOROLOGICAL SERVICES AND SUPPORTING RESEARCH

8455 Colesville Road, Suite 1500 Silver Spring, Maryland 20910

NATIONAL HURRICANE OPERATIONS PLAN

FCM-P12-2001

Washington, D.C. May 2001

CHANGE AND REVIEW LOG

Use this page to record changes and notices of reviews.

Change Number	Page Numbers	Date Posted	Initial
1			
2			
3			
4			
5			
6			
7			
8			
9			
10			

Changes are indicated by a vertical line in the margin next to the change or by shading and strikeouts.

Review Date	Comments	Initial

FOREWORD

The Interdepartmental Hurricane Conference (IHC) is sponsored annually by the Office of the Federal Coordinator for Meteorological Services and Supporting Research (OFCM) with the goal to bring together the cognizant Federal agencies, together with representatives from the user communities, especially the emergency management community, to address and reach agreement on items of mutual interest and concern related to the provision of hurricane/tropical cyclone forecast and warning services. The procedures and agreements reached at the 55th IHC, which was held in Orlando, Florida, March 5-9, 2001, resulted in this publication--the 39th edition of the *National Hurricane Operations Plan* (NHOP).

This edition includes a number of revisions and changes. Twelve action items were addressed during an open meeting of the Working Group for Hurricane and Winter Storms Operations and Research (WG/HWSOR). Seven of the twelve items were closed through incorporation into the NHOP as approved recommendations and/or changes. Of the remaining five, two action items were for information only, and three were non-NHOP related and are being staffed by the WG/HWSOR. The action items will be published in the *Minutes of the 55th Interdepartmental Hurricane Conference*.

Appendix A on local National Weather Service (NWS) Office products, which was new to the NHOP last year, was updated with a new table, indicating how tropical cyclone watch/warningrelated products are issued for local users. Chapter 3, *General Operations and Procedures of the National Weather Service Hurricane Centers*, includes a significant revision of abbreviated communications headings. In Chapter 5, *Aircraft Reconnaissance*, the section on Air Traffic Control (ATC) Clearances was updated to incorporate revised procedures between the Federal Aviation Administration (FAA), the National Oceanic and Atmospheric Administration (NOAA), the Air Force Reserve Command (AFRC), and the National Aeronautics and Space Administration (NASA), regarding weather reconnaissance and research operations. Chapter 8 was retitled--*National Data Buoy Capabilities and Requirements-*-and includes new documentation on the Navy's drifting buoy program. Chapter 6, *Satellite Reconnaissance*, and Chapter 9, *Marine Weather Broadcasts*, were also substantially updated.

The 2000 season, which included Hurricane Keith whose name was retired, was both active and unusual from the standpoint that the United States experienced no landfalling hurricanes. The season, however, put our multiagency tropical cyclone warning support system to the test, and, once again, the system superbly responded--a tribute to the professionalism, dedication, and cooperation of the civilian and military agencies involved.

Samuel P. Williamson Federal Coordinator for Meteorological Services and Supporting Research

NATIONAL HURRICANE OPERATIONS PLAN

TABLE OF CONTENTS

CHANGE AN	D REV	IEW LOG ii
FOREWORD	••••	iii
TABLE OF CO	ONTE	NTS v
CHAPTER 1	INTI	RODUCTION
	1.1.	General
	1.2.	Scope 1-1
CHAPTER 2	RES	PONSIBILITIES OF COOPERATING FEDERAL AGENCIES . 2-1
	2.1.	General
	2.2.	DOC Responsibilities 2-1
	2.3.	DOD Responsibilities 2-4
	2.4.	DOT Responsibilities 2-5
	2.5.	Annual Liaison with Other Nations
	2.6.	Air Traffic Control/Flight Operations Coordination 2-5
CHAPTER 3	GEN	ERAL OPERATIONS AND PROCEDURES OF THE NATIONAL
	WEA	THER SERVICE HURRICANE CENTERS
	3.1.	General
	3.2.	Products
	3.3.	Designation of Tropical and Subtropical Cyclones 3-4
	3.4.	Transfer of Warning Responsibility 3-6
	3.5.	Alternate Warning Responsibilities 3-6
	3.6.	Abbreviated Communications Headings 3-11
CHAPTER 4	NAT	IONAL WEATHER SERVICE PRODUCTS FOR THE
	DEP	ARTMENT OF DEFENSE 4-1
	4.1.	General
	4.2.	Observations 4-1
	4.3.	Tropical Cyclone Forecast/Advisories 4-1
CHAPTER 5	AIR	CRAFT RECONNAISSANCE
	5.1.	General
	5.2.	Responsibilities
	5.3.	Control of Aircraft 5-3

	5.4.	Reconnaissance Requirements	. 5-3
	5.5.	Reconnaissance Planning and Flight Notification	. 5-7
	5.6.	Reconnaissance Effectiveness Criteria	5-19
	5.7.	Aerial Reconnaissance Weather Encoding, Reporting,	
		and Coordination	5-20
	5.8.	Operational Flight Patterns	
	5.9.	Aircraft Reconnaissance Communications	5-26
CHAPTER 6	SATE	CLLITE SURVEILLANCE OF TROPICAL AND SUBTROPICA	L
	CYCI	LONES	
	6.1.	Satellites	
	6.2.	National Weather Service (NWS) Support	
	6.3.	NESDIS Satellite Analysis Branch (SAB)	. 6-6
	6.4.	Air Force Support and the Defense Meteorological	
		Satellite Program (DMSP)	. 6-6
	6.5.	Satellites and Satellite Data Availability for the	
		Current Hurricane Season	
	6.6.	Current Intensity and Tropical Classification Number	6-13
CHAPTER 7	SURF	FACE RADAR REPORTING	
	7.1.	General	
	7.2.	The WSR-88D	. 7-1
	7.3.	Procedures	. 7-1
CHAPTER 8	NATI	ONAL DATA BUOY CAPABILITIES AND REQUIREMENTS	8-1
	8.1.	General	
	8.2.	Requests for Drifting Buoy Deployment	
	8.3.	Communications	. 8-2
CHAPTER 9	MAR	INE WEATHER BROADCASTS	. 9-1
	9.1.	General	. 9-1
	9.2.	Global Maritime Distress and Safety System	
		(GMDSS)	
	9.3.	Coastal Marine Safety Broadcasts	. 9-2
	9.4.	High Seas Broadcasts	
	9.5.	Additional Information	. 9-3
CHAPTER 10	PUBI	JCITY	
	10.1.	News Media Releases	
	10.2.	Distribution	10-1
APPENDIX A	LOCA	AL NATIONAL WEATHER SERVICE (NWS) OFFICE	
		DUCTS	A-1

APPENDIX B	DEFINING POINTS FOR TROPICAL CYCLONE WATCHS/ WARNINGS
APPENDIX C	JOINT TYPHOON WARNING CENTER (JTWC) BULLETINS C-1
APPENDIX D	FORMAT FOR NHOP/NWSOP FLIGHT INFORMATION FOR INTERNATIONAL AND DOMESTIC NOTAM ISSUANCE D-1
APPENDIX E	SAFFIR-SIMPSON HURRICANE SCALE
APPENDIX F	OFFICIAL INTERAGENCY AGREEMENTS F-1
APPENDIX G	RECCO, HDOB, MINOB, AND TEMP DROP CODES, TABLES, AND REGULATIONS
APPENDIX H	WSR-88D OPERATIONS PLAN FOR TROPICAL CYCLONE EVENTS
APPENDIX I	TELEPHONE AND TELETYPE LISTING I-1
APPENDIX J	PHONETIC PRONUNCIATION LISTING J-1
APPENDIX K	ACRONYMS/ABBREVIATIONS K-1
APPENDIX L	GLOSSARY L-1
APPENDIX M	DISTRIBUTION M-1

LIST OF FIGURES

U		0
1-1.	Tropical cyclone forecast centers' areas of responsibility	. 1-2
2-1.	Super Typhoon Bilis, August 21, 2000	. 2-3
4-1.	Tropical cyclone forecast/advisory format	. 4-3
4-2.	Tropical cyclone public advisory format	. 4-4
5-1.	WC-130 Weather Reconnaissance Aircraft	. 5-2
5-2.	G-IV Weather Surveillance Aircraft	. 5-2
5-3.	NOAA P-3 Weather Surveillance Aircraft	. 5-3
5-4.	Vortex data message worksheet	. 5-8
5-5.	Supplementary vortex data message	. 5-9
5-6.	Example Vortex Data Message (VDM) and Supplementary Vortex Data	
	Message (SVDM) for the WC-130H and WC-130J	5-13
5-7.	NHOP coordinated request for aircraft reconnaissance	5-14
5-8.	Tropical cyclone plan of the day format	5-15
5-9.	Mission evaluation form	5-21
5-10.	Flight pattern ALPHA	5-24
5-11.	Suggested patterns for investigative missions	5-25
5-12.	Schematic of aircraft-to-satellite data link for NOAA P-3 aircraft	5-28
5-13.	Schematic of aircraft-to-satellite data link for AFRC WC-130 aircraft	5-29
6-1.	The GOES satellite system	. 6-2
6-2.	Center fix data form and message format (satellite)	. 6-8
8-1.	NDBC moored buoy locations in the Atlantic Ocean, the Gulf of Mexico, and the Great Lakes	. 8-5
8-2.	NDBC moored buoys in the Pacific Ocean	
8-3.	C-MAN stations in the coastal U.S.	
8-4.	NDBC planned and current Gulf of Mexico moored buoy network	
8-5.	Drifting data buoy deployment patterns	
G-1.	Reconnaissance code recording form	
G-2.	HDOB Description and Sample Messages	
G-3.	MinOb Description and Sample Message	
G-4.	Example TEMP DROP Message for Tropical Cyclone Operations	

Figure

LIST OF TABLES

Table

Table		Page
3-1.	Atlantic Tropical Cyclone Names	3-7
3-2.	Eastern Pacific Tropical Cyclone Names	
3-3.	Central Pacific Tropical Cyclone Names	3-9
3-4.	International Tropical Cyclone Names for the Western Pacific and	
	South China Sea	3-10
5-1.	Requirement for aircraft reconnaissance data	5-6
5-2.	Vortex data message entry explanation	5-10
6-1.	Communications headings for satellite tropical weather discussion summaries .	
6-2.	Satellite and satellite data availability for the current hurricane season	6-9
6-3.	The empirical relationship between the C.I. number and the maximum	
	wind speed and the relationship between the T-number and the minimum	
	sea-level pressure	6-13
7-1.	Participating radar stations	7-2
8-1.	Moored buoy locations and configurations	8-3
8-2.	C-MAN sites	8-4
8-3.	Code forms for moored data buoys, C-MAN stations, and drifting buoys	8-10
G-l.	Reconnaissance code tables	G-3
G-2.	Reconnaissance code regulations	G-4
G-3.	HDOB Message Format	
G-4.	NOAA MinOb Message Format	G-9
G-5.	TEMP DROP code	

CHAPTER 1

INTRODUCTION

1.1. General. The tropical cyclone warning service is an interdepartmental effort to provide the United States and designated international recipients with forecasts, warnings, and assessments concerning tropical and subtropical weather systems. The National Oceanic and Atmospheric Administration (NOAA) of the Department of Commerce (DOC) is responsible for providing forecasts and warnings for the Atlantic and Eastern and Central Pacific Oceans while the Department of Defense (DOD) provides the same services for the Western Pacific and Indian Ocean (see Figure 1-1). NOAA, along with other Federal agencies such as the U.S. Navy and the National Aeronautics and Space Administration (NASA), also conducts supporting research efforts to improve tropical cyclone warning services. The bottom line--this interdepartmental cooperation achieves economy and efficiency in the provision of the tropical cyclone warning services to the Nation. The *National Hurricane Operations Plan* provides the basis for implementing agreements reached at the Interdepartmental Hurricane Conference (IHC), which is sponsored annually by the Office of the Federal Coordinator for Meteorological Services and Supporting Research. The goal of the IHC is to bring together the responsible Federal agencies to achieve agreement on items of mutual concern related to tropical cyclone warning services for the Atlantic and Pacific Oceans.

1.2. <u>Scope</u>. The procedures and agreements contained herein apply to the Atlantic Ocean, Gulf of Mexico, Caribbean Sea, and the Pacific Ocean. The plan defines the role of the individual agencies participating in the tropical cyclone warning service when more than one agency is involved in the delivery of service in any specific area. When a single agency is involved in any specific area, that agency's procedures should be contained in internal documents and, to the extent possible, be consistent with NHOP practices and procedures. Please note that under the National Weather Service Modernization Plan, the former National Hurricane Center (NHC) was incorporated into the Tropical Prediction Center (TPC), one of the seven service-oriented centers and two central support activities that comprise the National Centers for Environmental Prediction (NCEP)--formerly the National Meteorological Center. The tropical cyclone warning mission still resides with the NHC (Hurricane Specialist Unit), which is a major component of the TPC. For completeness, the NHC will be referred to as TPC/NHC throughout the document.

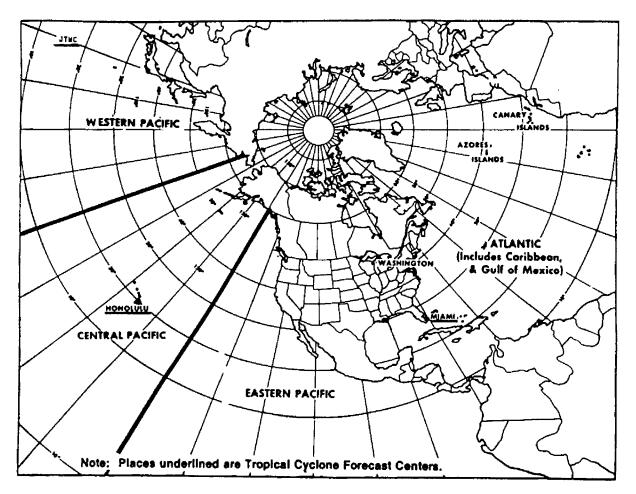


Figure 1-1. Tropical cyclone forecast centers' areas of responsibility

CHAPTER 2

RESPONSIBILITIES OF COOPERATING FEDERAL AGENCIES

2.1. <u>General</u>. The Department of Commerce (DOC), through the National Oceanic and Atmospheric Administration (NOAA), is charged with the overall responsibility to implement a responsive, effective national tropical cyclone warning service. Many local, state, and Federal agencies play a vital role in this system; their cooperative efforts help ensure that necessary preparedness actions are taken to minimize loss of life and destruction of property. The joint participation by the Department of Defense (DOD) and the Department of Transportation (DOT) with the DOC brings to bear those limited and expensive Federal resources considered essential for storm detection and accurate forecasting. This cooperative effort has proven to be a cost- effective, highly responsive endeavor to meet national requirements for tropical cyclone warning information.

2.2. DOC Responsibilities.

2.2.1. Forecast and Warning Services. The DOC will provide timely dissemination of forecasts, warnings, and all significant information regarding tropical and subtropical cyclones to the appropriate agencies, marine and aviation interests, and the general public.

2.2.2. Support to DOD. Through NOAA's National Weather Service (NWS), the DOC will:

- Consult, as necessary, with the DOD regarding their day-to-day requirements for forecast/advisory services and attempt to meet these requirements within the capabilities of the tropical cyclone warning service.
- Provide, through the Tropical Prediction Center/National Hurricane Center (TPC/NHC), the coordinated DOC requirements for weather reconnaissance and other meteorological data to be acquired by the DOD on tropical or subtropical cyclones and disturbances.
- Provide facilities, administrative support, and the means to disseminate meteorological data for the Chief, Aerial Reconnaissance Coordination, All Hurricanes (CARCAH) as agreed to by the DOC and DOD.
- Provide the DOD with basic meteorological information, warnings, forecasts, and associated prognostic reasoning concerning location, intensity, and forecast movement of tropical and subtropical cyclones in the following maritime areas, including the adjacent states and possessions of the United States:

- Atlantic Ocean (north of the equator including the Caribbean Sea and Gulf of Mexico). Advisories are the responsibility of the Director, TPC/NHC, Miami, FL. The TPC/NHC will consult with the Naval Atlantic Meteorology and Oceanography Center (NAVLANTMETOCCEN), Norfolk, VA, prior to issuing initial and final advisories and prior to issuing any advisory that indicates a significant change in forecast of intensity or track from the previous advisory. Exchange of information is encouraged on subsequent warnings when significant changes are made or otherwise required.
- Eastern Pacific Ocean (north of the equator and east of 140°W). Advisories are the responsibility of the Director, TPC/NHC, Miami, FL. The TPC/NHC will consult with the Joint Typhoon Warning Center (JTWC), Pearl Harbor, HI, prior to issuing initial and final advisories and prior to issuing any advisory that indicates a significant change in forecast of intensity or track from the previous advisory. Exchange of information is encouraged on subsequent warnings when significant changes are made or otherwise required.
- Central Pacific Ocean (north of the equator between 140°W and 180°). Advisories are the responsibility of the Director, Central Pacific Hurricane Center (CPHC), Honolulu, HI. The CPHC will consult with JTWC prior to issuing initial and final advisories and prior to issuing any advisory that indicates a significant change in forecast of intensity or track from the previous advisory. Exchange of information is encouraged on subsequent warnings when significant changes are made or otherwise required.
- West Pacific Ocean (Guam and Micronesia). Public advisories are prepared by the NWS Forecast Office, Tiyan, Guam, using the tropical cyclone forecasts/advisories prepared by JTWC.

2.2.3. Post Analysis of Tropical Cyclones. The DOC, through NWS, will conduct an annual post analysis for all tropical cyclones in the Atlantic and the Pacific regions east of 180° and prepare an annual hurricane report for issue to interested agencies.

2.2.4. Environmental Satellite Systems. The National Environmental Satellite, Data, and Information Service (NESDIS) will operate DOC environmental satellite systems capable of providing coverage of meteorological conditions in the tropics during the tropical cyclone season (see Figure 2-1), and monitor and interpret DOC satellite imagery. The DOC will obtain, as necessary, National Aeronautics and Space Administration (NASA) research and development satellite data and Defense Meteorological Satellite Program (DMSP) data for NWS operational use and to comply with TPC/NHC and CPHC satellite data requirements.




Figure 2-1. Super Typhoon Bilis, August 21, 2000

2.2.5. Data Buoy Systems. Through the National Data Buoy Center (NDBC), the DOC will, subject to available funding, develop, deploy, and operate environmental data buoy systems and automated coastal stations to support the data requirements of TPC/NHC and CPHC.

2.2.6. Weather Reconnaissance. Through the NOAA Office of Marine and Aviation Operations (OMAO), DOC will provide weather reconnaissance flights, including synoptic surveillance, as specified in Chapter 5, unless relieved of these responsibilities by the Administrator of NOAA.

2.3. **DOD Responsibilities**. The DOD will:

- Disseminate in a timely manner significant meteorological information on tropical and subtropical cyclones to the NWS.
- Provide TPC/NHC and CPHC current DOD requirements for tropical and subtropical cyclone advisories.
- Meet DOC requirements for aircraft reconnaissance and other special observations as agreed to by DOD and DOC (see Appendix C).
- Provide at TPC/NHC a 24-hour aircraft operations interface--Chief, Aerial Reconnaissance Coordination, All Hurricanes (CARCAH).
- Designate CARCAH as the liaison to TPC/NHC. CARCAH will serve as TPC/NHC's point of contact to request special DOD observations in support of this plan; i.e., DMSP fixes, additional upper-air observations, etc.
- Provide weather reconnaissance data monitor services to evaluate and disseminate reconnaissance reports.
- Provide, resources permitting, through the Air Force Weather Agency (AFWA), Offutt AFB, NE, surveillance support with fixes and/or intensity and gale-wind radius estimates to all United States tropical cyclone warning agencies through analysis of satellite imagery obtained primarily from the DMSP system.
- Provide NWS with basic meteorological information, forecasts, and associated prognostic reasoning, concerning location, intensity, and forecast movement of tropical and subtropical cyclones for the Northwest Pacific west of 180°.
- Tropical cyclone forecasts/advisories are the responsibility of the Joint Typhoon Warning Center (JTWC). JTWC will consult with the NWS Forecast Office (NWSFO) Tiyan, Guam, regarding all tropical cyclones affecting Micronesia and Guam. Consultation will occur prior to issuing initial and final advisories and prior

to issuing any advisory that indicates a significant change in forecast intensity or track from the previous advisory.

• Deploy, through the Naval Oceanographic Office (NAVOCEANO), drifting data buoys in support of Commander-in-Chief, Atlantic Fleet (CINCLANTFLT) requirements.

2.4. DOT Responsibilities.

2.4.1. Information Dissemination. The DOT will provide NWS with timely dissemination of significant information received regarding tropical and subtropical cyclones.

2.4.2. Flight Assistance. Through the Federal Aviation Administration (FAA), the DOT will provide air traffic control, communications, and flight assistance services.

2.4.3. U. S. Coast Guard. The DOT will provide the following through the U.S. Coast Guard:

- Personnel, vessel, and communications support to the NDBC for development, deployment, and operation of moored environmental data buoy systems.
- Surface observations to NWS from its coastal facilities and vessels.
- Communications circuits for relay of weather observations to NWS in selected areas.
- Coastal broadcast facilities at selected locations for tropical storm or hurricane forecasts and warnings.

2.5. <u>Annual Liaison with Other Nations</u>. The DOD, DOC, and DOT will cooperate in arranging an annual trip to the Caribbean and the Gulf of Mexico area to carry out a continuing and effective liaison with the directors of meteorological services, air traffic control agencies, and disaster preparedness agencies of nations in those areas, regarding the provision of tropical cyclone warning services. *The Air Force Reserve Command (AFRC) and TPC/NHC jointly have the responsibility to plan and execute this mission, resources permitting. TPC/NHC will coordinate with the meteorological services in the countries to be visited. AFRC will fly the mission and will issue invitational travel orders (ITO) to the TPC/NHC director and staff, other U.S. officials, and the media on a non-interference, non-reimbursable basis.</u>*

2.6. <u>Air Traffic Control/Flight Operations Coordination</u>. The operations officers of the principal flying units, the Assistant Manager, Operations, Air Traffic Control System Command Center, Herndon, VA, and the assistant managers for traffic management or assistant manager for military operations, as appropriate, at key Air Route Traffic Control Centers (ARTCC) will maintain a close working relationship on a continuing basis to ensure mission success under actual tropical

storm conditions. This will involve visits to each other's facilities, familiarization flights, and telephone and teletype communications to improve the understanding of each other's requirements and capabilities.

2.6.1. Gulf of Mexico Weather Reconnaissance. The 53rd Weather Reconnaissance Squadron and the NOAA Aircraft Operations Center operations officers will maintain a close working relationship with the Air Traffic Control System Command Center, the ARTCCs, and the Fleet Aerial Control and Surveillance Facility (FACSFAC) for the coordination of weather reconnaissance flights in the Gulf of Mexico and over the Caribbean Sea in particular, and in the United States in general. The operations officers will:

- Request the assistance of the appropriate ARTCC/FACSFAC in support of the *National Hurricane Operations Plan*.
- Provide the current operations officer's name and telephone number to the appropriate ARTCC and FACSFAC.
- Publish the unit's telephone numbers [Defense Switched Network (DSN)/Commercial] and teletype address code for Service B (Appendix I).

2.6.2. Air Traffic Control Assistance. The Air Traffic Control System Command Center, appropriate ARTCCs, and FACSFAC will maintain a close working relationship with the weather reconnaissance units and provide airspace and air traffic control assistance to the extent possible. Those organizations will:

- Provide the current names and telephone numbers of points of contact to the flying units.
- Publish telephone numbers (DSN/Commercial) and teletype code for Service B (Appendix I).

CHAPTER 3

GENERAL OPERATIONS AND PROCEDURES OF THE NATIONAL WEATHER SERVICE HURRICANE CENTERS

3.1. <u>General</u>. This chapter describes the products, procedures, and communications headers used by the Tropical Prediction Center/National Hurricane Center (TPC/NHC) and the Central Pacific Hurricane Center (CPHC). See Appendix A for a description of local National Weather Service (NWS) office products which support the tropical cyclone forecast and warning program.

3.2. Products.

3.2.1. Tropical Weather Outlook (TWO). Tropical weather outlooks are prepared and issued by the TPC/NHC and CPHC during their respective hurricane seasons. The TPC/NHC writes TWOs for both the Atlantic and Eastern Pacific Basins. They are transmitted at 0530, 1130, 1730, and 2230 Eastern Local Time in the Atlantic and at 0400, 1000, 1600, and 2200 Pacific Local Time. In the Central Pacific, TWOs are transmitted by the CPHC at 0200, 0800, 1400, and 2000 UTC. The outlook briefly describes significant areas of disturbed weather and their potential for tropical cyclone development out to 48 hours. A tropical weather summary of Atlantic, Eastern Pacific, and Central Pacific tropical cyclone activity will be prepared and issued at the end of each month during the hurricane season.

3.2.2. Tropical Cyclone Discussion. The TPC/NHC and the CPHC will, as appropriate, issue tropical cyclone discussions on Atlantic, Eastern Pacific, and Central Pacific tropical cyclones at 0300, 0900, 1500, and 2100 UTC. Discussions will contain preliminary prognostic positions and maximum wind-speed forecasts up to 72 hours; will describe objective techniques, synoptic features, and climatology used; and will provide reasons for track changes.

3.2.3. Tropical Cyclone Public Advisories. Tropical cyclone public advisories are issued by the TPC/NHC for all tropical cyclones in the Atlantic. In the Eastern Pacific, tropical cyclone public advisories are issued by TPC/NHC for tropical cyclones that are expected to affect land within 48 hours. In the Central Pacific, tropical cyclone public advisories are issued by CPHC for all tropical cyclones within the area of responsibility. Scheduled tropical cyclone public advisories are issued. Watch and warning break points are listed in Appendix B. In the Western Pacific, public advisories are issued by the NWS Forecast Office, Tiyan, Guam, for all tropical cyclones within the Territory of Guam and Micronesia, using tropical cyclone forecast/advisories prepared by the JTWC as guidance.

[NOTE: To further publicize local products, when a tropical cyclone threatens a land area, the following statement shall be included in the advisory..."For storm information specific to your area...please monitor products issued by your local weather office." Tropical cyclone public advisories use statute miles for distance and miles per hour for speed. Nautical miles and knots may be added at the discretion of the centers. Atlantic advisories should include the metric units in

kilometers and kilometers per hour following the equivalent English units except when the United States is the only country threatened.]

3.2.4. Tropical Cyclone Forecast/Advisories. Tropical cyclone forecast/advisories are issued by the TPC/NHC and the CPHC. See Section 4.3 for content and format of the advisories. In both the Atlantic and Pacific, the advisories are scheduled for 0300, 0900, 1500, and 2100 UTC. Pacific advisories should be transmitted 15 minutes before the effective time. In the Western Pacific, tropical cyclone forecasts/advisories are issued by the JTWC; Appendix C provides a listing of the abbreviated communications headings and titles for JTWC products. Information on the broadcast of tropical cyclone information to coastal and high-seas shipping can be found in Chapter 9, Marine Weather Broadcasts.

3.2.5. Probability of Hurricane/Tropical Storm Conditions.

3.2.5.1. When Issued. The probability of hurricane/tropical storm conditions shall be issued in tabular form at regularly scheduled tropical cyclone public advisory and tropical cyclone forecast/advisory times, and when public advisories are issued. These probabilities will generally be carried for all named storms in the Atlantic Basin¹ within 72 hours of forecasted landfall. In addition, TPC/NHC may issue probabilities for tropical depressions forecast to become named storms and be a threat to land within 72 hours. When a tropical cyclone is forecast to track parallel to a coastline, maximum values over water points should be included, and the tropical cyclone public advisory should state that the highest probabilities are over water. The 72-hour cumulative probabilities of less than 5 percent are not included in the transmitted probability tables.

3.2.5.2. When Computed. The probabilities, which are based on the official forecast track, should be issued when the 72-hour forecast position approaches the coast and should be carried in advisories until the storm makes landfall. Two conditions in which probability information should not be issued are: (1) the hurricane/tropical storm has made landfall and is not expected to reemerge over water and/or (2) the computed probability values are not significant. TPC/NHC may discontinue issuance of probabilities earlier if other factors arise, such as difficulties with evacuation orders, etc. At the discretion of the hurricane forecaster, probabilities need not be listed for sites where the tropical storm or hurricane would likely be over land or less than tropical storm strength at the time it would affect the site. TPC/NHC may include a brief explanation of probabilities in the advisory.

These probabilities should be computed shortly after synoptic times for the 0-24, 24-36, 36-48, and 48-72 hours. A total probability for the next 72 hours should be shown in the last column and should represent a total of all forecast periods. The probability of the storm striking a coastal location within 48 hours may be determined by adding the 0-24, 24-36, and 36-48 hour probabilities. If the probability for a location is less than 1 percent, an "X" will be indicated in the table. If probabilities are not to be issued, a statement will be included in both the tropical cyclone public advisory and the

¹ Atlantic Basin includes the Atlantic, Caribbean, and Gulf of Mexico

tropical cyclone forecast/advisory. Refer to *Probability of Hurricane/Tropical Storm Conditions:* A User's Manual for further information.

3.2.5.3. Locations. When appropriate, specific probabilities will be computed for the following locations:

Brownsville, TX	Fort Pierce, FL
Corpus Christi, TX	Cocoa Beach, FL
Port O'Connor, TX	Daytona Beach, FL
Galveston, TX	Jacksonville, FL
Port Arthur, TX	Savannah, GA
New Iberia, LA	Charleston, SC
New Orleans, LA	Myrtle Beach, SC
Buras, LA	Wilmington, NC
Gulfport, MS	Morehead City, NC
Mobile, AL	Cape Hatteras, NC
Pensacola, FL	Norfolk, VA
Panama City, FL	Ocean City, MD
Apalachicola, FL	Atlantic City, NJ
St. Marks, FL	New York City, NY
Cedar Key, FL	Montauk Point, NY
Tampa, FL	Providence, RI
Venice, FL	Nantucket Island, MA
Fort Myers, FL	Hyannis, MA
Marco Island, FL	Boston, MA
Key West, FL	Portland, ME
Marathon, FL	Bar Harbor, ME
Miami, FL	Eastport, ME
West Palm Beach, FL	28N 93W
29N 85W	28N 95W
29N 87W	27N 96W
28N 89W	25N 96W
28N 91W	

Note: Probabilities are not issued for the west coast of the continental United States, Hawaii, and the Territory of Guam and Micronesia.

3.2.6. Tropical Cyclone Updates. Tropical cyclone updates are brief statements in lieu of or preceding special forecasts to inform of significant changes in a tropical cyclone, or to post or cancel watches and warnings.

3.2.7. Atlantic and Gulf of Mexico Tropical Cyclone Position Estimates. The hurricane centers may issue a position estimate between scheduled advisories/forecasts whenever the storm center is within 200 nm of a U.S. land-based radar and sufficient and regular radar reports are

available to the center. Position estimates disseminated to the public, DOD, and other Federal agencies will provide geographical positions in two ways: by latitude and longitude and by distance and direction from a well-known point.

3.2.8. Special Tropical Disturbance Statement. Special tropical disturbance statements may be issued to furnish information on strong formative, non-depression systems.

3.2.9. Storm Summaries. Storm summaries are written by the Hydrometeorological Prediction Center (HPC) after subtropical and tropical cyclones have moved inland and tropical cyclone public advisories and tropical cyclone forecast/advisories have been discontinued. Storm summaries shall continue to be numbered in sequence with tropical cyclone public advisories on named storms. Also, these summaries will reference the former storm's name and be issued as long as the remnants of the storm pose a serious hydrometeorological threat. As required, storm summaries will be issued four times daily at 0300, 0900, 1500, and 2100 UTC.

3.2.10. Tropical Disturbance Rainfall Estimates. As required, the TPC/NHC/CPHC will issue satellite-based rainfall estimates for tropical disturbances and tropical cyclones within 36 hours of forecasted landfall.

3.2.11. Tropical Weather Summary (Monthly). NHC and CPHC will prepare and issue these products each month during the hurricane season. The product will summarize the previous month's tropical cyclone activity. The last product issued at the end of the hurricane season will summarize November's activity plus the activity for the whole season.

3.2.12. Tropical Cyclone Summary - Fixes. CPHC will issue these products when a tropical cyclone is classifiable using the Dvorak technique. Fixes will be issued for the north central Pacific from 140 °W to 180 ° and for the south central Pacific from 120 °W to 160 °E. After the initial tropical cyclone fix, succeeding fixes will be done at approximately 0000, 0600, 1200, and 1800 UTC as long as the system is classifiable using the Dvorak technique.

3.3. Designation of Tropical and Subtropical Cyclones.

3.3.1. Numbering of Tropical and Subtropical Depressions. The hurricane centers are responsible for numbering tropical and subtropical depressions in their areas of responsibility. Tropical depressions shall be numbered consecutively beginning each season with the spelled out number "ONE." For ease in differentiation, tropical depression numbers shall include the suffix "E" for Eastern Pacific, "C" for Central Pacific, or "W" for Western Pacific, after the number. In both the Atlantic and Pacific, once the depression has reached tropical storm strength, it shall be named and the depression number dropped, not to be used again until the following year.

3.3.1.1. Atlantic, Caribbean, and Gulf of Mexico. Depression numbers, ONE, TWO, THREE, will be assigned by the TPC/NHC after advising the Naval Atlantic Meteorology and Oceanography Center (NAVLANTMETOCCEN) Norfolk.

3.3.1.2. Pacific East of 140°W. Depression numbers, with the suffix E, e.g., ONE-E, TWO-E, THREE-E, will be assigned by the TPC/NHC after advising the Joint Typhoon Warning Center (JTWC), Pearl Harbor, HI. The assigned identifier shall be retained even if the depression passes into another warning area.

3.3.1.3. Pacific West of 140°W and East of 180°. Depression numbers, with suffix C; e.g., ONE-C, TWO-C, THREE-C, will be assigned by the CPHC after advising JTWC.

3.3.1.4. Pacific West of 180° and North of 0°. Depression numbers, with suffix W; e.g., ONE-W, TWO-W, THREE-W, are assigned by JTWC.

3.3.1.5. Subtropical Depressions. The numbering of subtropical cyclones shall follow the same procedure as above except a separate consecutive numbering sequence beginning with "ONE" shall be used for subtropical depressions and continues in effect if the system strengthens into a subtropical storm.

3.3.2. Naming of Tropical and Subtropical Storms and Hurricanes.

3.3.2.1. Atlantic and Eastern Pacific. Once the depression has reached tropical storm strength, it shall be named and the depression number will be dropped. If a subtropical cyclone becomes a tropical storm or hurricane, it receives the next available <u>name</u> in the tropical storm naming sequence. A different set of names will be used each year. After a set is used, it will drop to the end of the list to be used again in 6 years. Names of significant hurricanes will be retired and replaced. Lists of Atlantic and Eastern Pacific names are provided in Tables 3-2 and 3-3, respectively.

3.3.2.2. Central Pacific. When a tropical depression intensifies into a tropical storm or hurricane between 140° W and 180° , the depression number will be discontinued and replaced by an appropriate name. The CPHC will select the name from the list of Central Pacific names in Table 3-4. All of the names listed in each column, beginning with column 1, will be used before going on to the next column.

3.3.2.3. Western Pacific. For the Pacific west of 180°, the names of tropical storms and typhoons are assigned by RSMC Tokyo. The names listed in Table 3-5 (International Tropical Cyclone Names for the Western Pacific and South China Sea) are for information only. The meaning of each name, its phonetic pronunciation, and, in most instances, the name pronounced by a native speaker is available on the Hong Kong Observatory web site: www.weather.gov.hk/informtc/sound/tcname2000e.htm. A special program is required to hear the names pronounced by a native speaker; those names appear in blue. The program is available for downloading from the web site.

3.4. Transfer of Warning Responsibility.

3.4.1. TPC/NHC to CPHC. When a tropical or subtropical cyclone approaches 140°W, the coordinated transfer of warning responsibility from TPC/NHC to CPHC will be made and the appropriate advisory issued.

3.4.2. CPHC to JTWC/(RSMC, Tokyo). When a tropical or subtropical cyclone crosses 180° from east to west, the coordinated transfer of warning responsibility from CPHC to JTWC will be made and the appropriate advisory issued. At the same time, the CPHC will coordinate with the RSMC, Tokyo so that they are aware that CPHC will be suspending the issuance of advisories.

3.4.3. JTWC/(**RSMC**, **Tokyo**) **to CPHC**. When a tropical or subtropical cyclone crosses 180° from west to east, the coordinated transfer of warning responsibility from JTWC to CPHC will be made. JTWC will append the statement, "Next advisory by CPHC-HNL" to their last advisory. At the same time, the CPHC will coordinate with RSMC, Tokyo so that they are aware that CPHC will be assuming the issuance of advisories.

3.5. <u>Alternate Warning Responsibilities</u>.

3.5.1. Transfer to Alternate. In the event of impending or actual operational failure of a hurricane forecast center, tropical warning responsibilities will be transferred to an alternate facility in accordance with existing directives and retained there until resumption of responsibility can be made. Alternate facilities are as follows:

<u>PRIMARY</u>	<u>ALTERNATE</u>
TPC/NHC	National Centers for Environmental Prediction Hydrometeorological Prediction Center (HPC) Camp Springs, MD
СРНС	TPC/NHC
CARCAH	53rd Weather Reconnaissance Squadron (53 WRS)
JTWC	NAVPACMETOCCEN Yokosuka
NWSO Tiyan, Guam	СРНС

3.5.2. Notification. The NAVLANTMETOCCEN, Norfolk, and JTWC, Pearl Harbor, will be advised by TPC/NHC, CARCAH, and CPHC, as appropriate, of impending or actual transfer of responsibility by the most rapid means available. JTWC will advise CPHC and TPC/NHC of impending or actual transfer of JTWC responsibilities. In the event of an operational failure of CARCAH, direct communication is authorized between the 53 WRS and the forecast facility. Contact 53 WRS at DSN 597-2409/COM 601-377-2409 or through the Keesler AFB Command Post at DSN 597-4330/COM 601-377-4330 (ask for the 53 WRS).

Table 3-1. Atlantic Tropical Cyclone Names

<u>2001</u>		<u>2002</u>		<u>2003</u>	
ALLISON BARRY CHANTAL DEAN ERIN FELIX GABRIELLE HUMBERTO IRIS JERRY KAREN LORENZO MICHELLE NOEL OLGA PABLO REBEKAH SEBASTIEN TANYA VAN WENDY	shan-TAHL AIR-in FEEL-ix gay-bree-EL oom-BAIR-to EYE-ris PA-blowv say-BAS-tyan TAHN-ya	ARTHUR BERTHA CRISTOBAL DOLLY EDOUARD FAY GUSTAV HANNA ISIDORE JOSEPHINE KYLE LILI MARCO NANA OMAR PALOMA RENE SALLY TEDDY VICKY WILFRED	BUR-tha CRIS-to-ball eh-DWARD GOO-stahv IS-i-door JO-ze-feen LIL-ee NAN-uh pa-LOW-ma re-NAY	ANA BILL CLAUDETTE DANNY ERIKA FABIAN GRACE HENRI ISABEL JUAN KATE LARRY MINDY NICHOLAS ODETTE PETER ROSE SAM TERESA VICTOR WANDA	claw-DET ERR-ree-ka FAY-bee-in ahn-REE IS-a-bell WAN NIK-o-las o-DET te-REE-sa VIC-ter
<u>2004</u>		2005		<u>2006</u>	
ALEX BONNIE CHARLEY DANIELLE EARL FRANCES GASTON HERMINE IVAN JEANNE KARL LISA MATTHEW NICOLE OTTO PAULA RICHARD SHARY TOMAS VIRGINIE WALTER	dan-YELL GAS-tone her-MEEN eye-van JEEN LEE-sa ni-COLE RICH-erd SHA-ree to-MAS vir-JIN-ee	ARLENE BRET CINDY DENNIS EMILY FRANKLIN* GERT HARVEY IRENE JOSE KATRINA LEE* MARIA NATE OPHELIA PHILIPPE RITA STAN TAMMY VINCE WILMA	ho-ZAY ka-TREE-na ma-REEH-ah o-FEEL-ya fe-LEEP	ALBERTO BERYL CHRIS DEBBY ERNESTO FLORENCE GORDON HELENE ISAAC JOYCE <i>KIRK</i> LESLIE MICHAEL NADINE OSCAR PATTY RAFAEL SANDY TONY VALERIE WILLIAM	al-BAIR-to BER-ril er-NES-toe he-LEEN EYE-sak MIKE-el nay-DEEN ra-fa-EL

If over 21 tropical cyclones occur in a year, the Greek alphabet will be used following the W-named cyclone. *Kirk replaces the retired name of Keith*.

2001 ADOLPH BARBARA COSME DALILA ERICK FLOSSIE	COS may	2002 ALMA BORIS CRISTINA DOUGLAS ELIDA FAUSTO	AL mah ELL ee dah FOW sto	2003 ANDRES BLANCA CARLOS DOLORES ENRIQUE FELICIA	ahn DRASE BLAHN kah anh REE kay fa LEE sha
GIL HENRIETTE ISRAEL JULIETTE KIKO	hen ree ETT KEE ko	GENEVIEVE HERNAN ISELLE JULIO KENNA	her NAHN ee SELL HOO lee o	guillermo Hilda Ignacio Jimena Kevin	gee YER mo eeg NAH cio he MAY na
LORENA MANUEL NARDA OCTAVE PRISCILLA	low RAY na mahn WELL AHK tave	LOWELL MARIE NORBERT ODILE POLO	oh DEAL	LINDA MARTY NORA OLAF PATRICIA	OH lahf
RAYMOND SONIA TICO VELMA	SONE yah TEE koh	RACHEL SIMON TRUDY VANCE WINNIE		RICK SANDRA TERRY VIVIAN	
WALLIS XINA	ZEE nah	XAVIER	ZAY vier	WALDO XINA	ZEE nah
YORK ZELDA	ZEL dah	YOLANDA ZEKE	yo LAHN da	YORK ZELDA	ZEL dah
<u>2004</u> AGATHA BLAS CELIA DARBY		<u>2005</u> ADRIAN BEATRIZ CALVIN DORA	BEE a triz	<u>2006</u> ALETTA BUD CARLOTTA DANIEL	ah LET ah
ESTELLE FRANK GEORGETTE HOWARD		EUGENE FERNANDA GREG HILARY	fer NAN dah	EMILIA FABIO GILMA HECTOR	ee MILL ya FAH bee o GIL mah
ISIS JAVIER KAY LESTER MADELINE	EYE sis ha VEE AIR	IRWIN JOVA KENNETH LIDIA MAX	HO vah	ILEANA JOHN KRISTY LANE MIRIAM	ill ay AH nah
NEWTON ORLENE PAINE ROSLYN SEYMOUR	or LEAN	NORMA OTIS PILAR RAMON SELMA	rah MONE	NORMAN OLIVIA PAUL ROSA SERGIO	SIR gee oh
TINA VIRGIL		TODD VERONICA		TARA VICENTE	vee CEN tay
WINIFRED XAVIER	ZAY vier	WILEY XINA	ZEE nah	WILLA XAVIER	, ZAY vier
YOLANDA ZEKE	yo LAHN da	YORK ZELDA	ZEL dah	YOLANDA ZEKE	yo LAHN da

Table 3-2. Eastern Pacific Tropical Cyclone Names

If over 24 tropical cyclones occur in a year, the Greek alphabet will be used following ZEKE or ZELDA.

Name	COLUMN 1	C	COLUMN 2
	Pronunciation	Name	Pronunciation
AKONI	ah-KOH-nee	aka	AH-kah
EMA	EH-mah	Ekeka	eh-KEH-kak
HANA	HAH-nah	Hali	HAH-lee
IO	EE-oo	Iolana	ee-OH-lah-nah
KELI	KEH-lee	Keoni	keh-ON-nee
LALA	LAH-lah	Li	LEE
MOKE	MOH-keh	Mele	MEH-leh
NELE	NEH-leh	Nona	NOH-nah
OKA	OH-kah	Oliwa	oh-LEE-vah
PEKE	PEH-keh	Paka	PAH-kah
ULEKI	oo-LEH-kee	Upana	oo-PAH-nah
WILA	VEE-lah	Wene	WEH-neh
	COLUMN 3	C	COLUMN 4
Name	Pronunciation	Name	Pronunciation
ALIKA	ah-LEE-kah	ANA	AH-nah
ELE	EH-leh	ELA	EH-lah
HUKO	HOO-koh	HALOLA	hah-LOH-lah
IOKE	ee-OH-keh	IUNE	ee-OO-neh
KIKA	KEE-kah	KIMO	KEE-moh
LANA	LAH-nah	LOKE	LOH-keh
MAKA	MAH-kah	MALIA	mah-LEE-ah
NEKI	NEH-kee	NIALA	nee-AH-lah
OLEKA	oh-LEH-kah	OKO	OH-koh
PENI	PEH-nee	PALI	PAH-lee
ULIA	oo-LEE-ah	ULIKA	oo-LEE-kah
WALI	WAH-lee	WALAKA	wah-LAH-kah

Table 3-3. Central Pacific Tropical Cyclone Names

NOTE: Use Column 1 list of names until exhausted before going to Column 2, etc. All letters in the Hawaiian language are pronounced, including double or triple vowels.

	I	II	111	IV	V
Contributor	NAME	NAME	NAME	NAME	NAME
Cambodia	Damrey	Kong-rey	Nakri	Krovanh	Sarika
China	Longwang	Yutu	Fengshen	Dujuan	Haima
DPR Korea	Kirogi	Toraji	Kalmaegi	Maemi	Meari
HK, China	Kai-tak	Man-yi	Fung-wong	Choi-wan	Ma-on
Japan	Tembin	Usagi	Kammuri	Koppu	Tokage
Lao PDR	Bolaven	Pabuk	Phanfone	Ketsana	Nock-ten
Macau	Chanchu	Wutip	Vongfong	Parma	Muifa
Malaysia	Jelawat	Sepat	Rusa	Melor	Merbok
Micronesia	Ewiniar	Fitow	Sinlaku	Nepartak	Nanmadol
Philippines	Bilis	Danas	Hagupit	Lupit	Talas
RO Korea	Kaemi	Nari	Changmi	Sudal	Noru
Thailand	Prapiroon	Wipha	Mekkhala	Nida	Kulap
U.S.A.	Maria	Francisco	Higos	Omais	Roke
Viet Nam	Saomai	Lekima	Ba∨i	Conson	Sonca
Cambodia	Bopha	Krosa	Maysak	Chanthu	Nesat
China	Wukong	Haiyan	Haishen	Dianmu	Haitang
DPR Korea	Sonamu	Podul	Pongsona	Mindulle	Nalgae
HK, China	Shanshan	Lingling	Yanyan	Tingting	Banyan
Japan	Yagi	Kajiki	Kujira	Kompasu	Washi
Lao PDR	Xangsane	Faxai	Chan-hom	Namtheun	Matsa
Macau	Bebinca	Vamei	Linfa	Malou	Sanvu
Malaysia	Rumbia	Tapah	Nangka	Meranti	Mawar
Micronesia	Soulik	Mitag	Soudelor	Rananim	Guchol
Philippines	Cimaron	Hagibis	Imbudo	Malakas	Talim
RO Korea	Chebi	Noguri	Koni	Megi	Nabi
Thailand	Durian	Ramasun	Morakot	Chaba	Khanun
U.S.A.	Utor	Chataan	Etau	Aere	Vicente
Viet Nam	Trami	Halong	Vamco	Songda	Saola

Table 3-4. International Tropical Cyclone Namesfor the Western Pacific and South China Sea

NOTE: The official international name list was effective January 1, 2000. Names will be assigned in rotation starting with Damrey for the first tropical cyclone of the year 2000 which is of tropical storm strength or greater. When the last name in column 5 (Saola) is used, the sequence will begin again w the first name in column 1 (Damrey).

3.6. <u>Abbreviated Communications Headings</u>. Abbreviated communications headings are assigned to advisories on tropical and subtropical cyclones and other advisories based on depression numbers or storm name and standard communications procedures.

[NOTE: An abbreviated heading consists of three groups with ONE space between each of the groups. The first group contains a data type indicator (e.g., WT for hurricane), a geographical indicator (e.g. NT for Atlantic Basin), and a number. The second group contains a location identifier of the message originator (e.g., KNHC for TPC/NHC). The third group is a date-time group in UTC. An example of a complete header is: WTNT31 KNHC 180400.]

Abbreviated communications headers for the areas of responsibility follow:

3.6.1. Atlantic (see paragraph 3.6.3 also).

ABNT20 KNHC	Tropical Weather Outlook
ABNT30 KNHC	Tropical Weather Summary (monthly)
WTNT61 KNHC	Tropical Cyclone Update
WTNT51 KNHC	Tropical Cyclone Position Estimate
WONT41 KNHC	Special Tropical Disturbance Statement
FXUS01 KWBC	<i>1-2 Day Discussion</i>
FXUS02 KWBC	<i>3-7 Day Discussion</i>
FXUS04 KWBC	<i>Precipitation Discussion</i>

3.6.2. Pacific (see paragraph 3.6.3 also).

ABPZ20 KNHC	Tropical Weather Outlook (Eastern Pacific)
ACPN50 PHFO	Tropical Weather Outlook (Central Pacific)
ACPN60 PHFO	Tropical Weather Summary (monthly)
TXPN40 PHFO	Northern Hemisphere Tropical Cyclone Summary (Fixes)
TXPS40 PHFO	Southern Hemisphere Tropical Cyclone Summary (Fixes)
WTPZ51 KNHC	Tropical Cyclone Position Estimate (Eastern Pacific)
WTPA50 PHFO	Tropical Cyclone Position Estimate (Central Pacific)
WTPZ61 KNHC	Tropical Cyclone Position Update (Eastern Pacific)
WTPA60 PHFO	Tropical Cyclone Position Update (Central Pacific)
WOPZ41 KNHC	Special Tropical Disturbance Statement (Eastern Pacific)
ACPA80 PHFO	Special Tropical Disturbance Statement (Central Pacific)

3.6.3. Numbering. Depressions are numbered internally and storms are named internally, but the number in the abbreviated headings does not relate to either the internal number of the depression or the name of the storm. The first cyclone would have 21 and 31 in the abbreviated headings, the second cyclone would have 22 and 32, the sixth cyclone would have 21 and 31, etc. The abbreviated heading would not change when a depression was upgraded to storm status.

WTNT21-25 KNHC	Tropical Cyclone Forecast/Advisory (Atlantic)
WTNT31-35 KNHC	Tropical Cyclone Public Advisory (Atlantic)
WTNT41-45 KNHC	Tropical Cyclone Discussion (Atlantic)
WTNT71-75 KNHC	Tropical Cyclone Strike Probabilities (Atlantic)
WTPZ 21-25 KNHC	Tropical Cyclone Forecast/Advisory (Eastern Pacific)
WTPZ 31-35 KNHC	Tropical Cyclone Public Advisory (Eastern Pacific)
WTPZ41-45 KNHC	Tropical Cylcone Discussion (Eastern Pacific)
WTPA21-25 PHFO	Tropical Cyclone Forecast/Advisory (Central Pacific)
WTPA31-35 PHFO	Tropical Cyclone Public Advisory (Central Pacific)
WTPA 41-45 PHFO	Tropical Cyclone Discussion (Central Pacific)
WTPQ31-35 PGUM	Tropical Cyclone Public Advisory (Western Pacific)

CHAPTER 4

NATIONAL WEATHER SERVICE PRODUCTS FOR THE DEPARTMENT OF DEFENSE

4.1. <u>General</u>. The Department of Defense (DOD) and the Department of Commerce (DOC) weather forecasting, reconnaissance, and distribution agencies share technical information and some responsibilities. Mutually supportive relationships have developed over the years and have resulted in a mutual dependency. Due to the nature and distribution of DOD resources and operations, the DOD requires certain meteorological information beyond that available to the general public. Accordingly, the DOC provides DOD with special observations and advisories on tropical and subtropical storms threatening DOD resources or operations.

4.2. <u>**Observations.**</u> The Tropical Prediction Center/National Hurricane Center (TPC/NHC) and Central Pacific Hurricane Center (CPHC) will make available to DOD all significant tropical and subtropical cyclone observations that they receive.

4.3. <u>Tropical Cyclone Forecast/Advisories</u>.

4.3.1. General. The TPC/NHC and CPHC will provide to DOD forecasts and related information for tropical and subtropical weather disturbances of depression intensity or greater. Forecasts will include location, movement, intensity, and dimension of the disturbances. Tropical cyclone forecast/advisories will be disseminated through the National Weather Service (NWS) communications facility at Suitland, MD, to the Automatic Digital Weather Switch (ADWS) hub at Tinker AFB, OK, for further relay to DOD agencies. The DOD forecasters, who must give advice concerning an imminent operational decision, may contact the appropriate hurricane center forecaster (see Chapter 2) when published tropical cyclone forecast/advisories require elaboration. Telephone numbers for the hurricane centers are in Appendix I.

4.3.2. Tropical Cyclone Forecast/Advisory Issue Frequency. The first tropical cyclone forecast/advisory will normally be issued when meteorological data indicate that a tropical or subtropical cyclone has formed. Subsequent advisories will be issued at 0300, 0900, 1500, and 2100 UTC from TPC/NHC and CPHC. The public advisories issued by the NWS Forecast Office (NWSO) Tiyan, Guam, are issued 1 hour after the JTWC guidance. Advisories will continue to be issued until the system is classified below the depression intensity level. In addition, special forecasts will be issued whenever the following criteria are met:

- A significant change has occurred, requiring the issuance of a revised forecast package.
- Conditions require a hurricane or tropical storm watch or warning to be issued.

Remarks stating the reason for the special forecast or the relocation will be mandatory in all special forecasts or advisories that include a relocated position.

[NOTE: Tropical cyclone updates are permitted without the requirement of a special forecast, including when coastal warnings are cancelled. However, in some cases, a special forecast may follow.]

4.3.3. Tropical Cyclone Forecast/Advisory Content. Tropical cyclone forecast/ advisories issued by the TPC/NHC and CPHC will contain appropriate information as shown in Figure 4-1. Tropical cyclone public advisories issued by the NWS Forecast Office, Tiyan, Guam, will contain appropriate information as shown in Figure 4-2. The forecast will contain 12, 24, 36, 48, and 72-hour forecast positions. A code string is appended at the end of the line "NATIONAL WEATHER SERVICE MIAMI FL." This is the Automated Tropical Cyclone Forecasting (ATCF) System Storm Identification Character String recognized by the WMO for tracking and verification of tropical cyclones. The ATCF storm identifier is three spaces after "FL" and uses the format below.

NATIONAL WEATHER SERVICE MIAMI FL BSNOYR where: BS is the basin (AL, EP, or CP) NO is the storm number (01, 02, 03,...99) YR is the last two digits of the year.

4.3.3.1. Definition of Wind Radii by Quadrant. The working definition of the wind radius for a quadrant is: use the largest radius of that wind speed found in the quadrant. Example: TPC/NHC's quadrants are defined as NE ($0^{\circ}-90^{\circ}$), SE ($90^{\circ}-180^{\circ}$), SW ($180^{\circ}-270^{\circ}$), and NW ($270^{\circ}-360^{\circ}$). Given a maximum 34-knot radius of 150 nm at 0° , 90 nm at 120° , and 40 nm at 260° , the following line would be carried in the forecast/advisory: 150NE 90SE 40SW 150NW.

4.3.4. Numbering of Tropical Cyclone Forecast/Advisories. All tropical cyclone forecast/advisories will be numbered sequentially; for example,

Tropical Depression ONE Forecast/Advisory Number 1 Tropical Depression ONE Forecast/Advisory Number 2 Tropical Storm Anita Forecast/Advisory Number 3 Hurricane (Typhoon) Anita Forecast/Advisory Number 4 Tropical Depression Anita Forecast/Advisory Number 5 ZCZC MIATCMAT2 ALL TTAA00 KNHC DDHHMM TROPICAL STORM DEBBY FORECAST/ADVISORY NUMBER 8 NATIONAL WEATHER SERVICE MIAMI FL AL0700 1500Z MON AUG 21 2000

AT 11 AM AST...1500 UTC...THE GOVERNMENTS OF FRANCE...ANTIGUA...AND THE NETHERLANDS ANTILLES HAVE ISSUED HURRICANE WARNINGS FOR THEIR RESPECTIVE ISLANDS EXTENDING FROM GUADELOUPE NORTH AND NORTHWESTWARD THROUGH THE BRITISH VIRGIN ISLANDS. ALSO AT 11 AM AST...1500 UTC...A HURRICANE WARNING IS IN EFFECT FOR THE U.S. VIRGIN ISLANDS...AND THE GOVERNMENT OF BARBADOS HAS ISSUED A TROPICAL STORM WARNING AND A HURRICANE WATCH FOR DOMINICA. A HURRICANE WARCH REMAINS IN EFFECT FOR PUERTO RICO...AND MAY BE UPGRADED TO A HURRICANE WARNING LATER TODAY.

TROPICAL STORM CENTER LOCATED NEAR 15.7N 57.3W AT 21/1500Z POSITION ACCURATE WITHIN $45\ \text{NM}$

PRESENT MOVEMENT TOWARD THE WEST OR 275 DEGREES AT 19 KT

ESTIMATED MINIMUM CENTRAL PRESSURE 1008 MB MAX SUSTAINED WINDS 60 KT WITH GUSTS TO 80 KT. 50 KT......50NE 40SE 25SW 50NW. 34 KT......125NE 75SE 40SW 125NW. 12 FT SEAS..250NE 100SE 75SW 150NW. WINDS AND SEAS VARY GREATLY IN EACH QUADRANT. RADII IN NAUTICAL MILES ARE THE LARGEST RADII EXPECTED ANYWHERE IN THAT QUADRANT.

Repeat...Center located near 15.7n $\,$ 57.3w at 21/1500z at 21/1200z center was located near 15.6n $\,$ 56.4w

FORECAST VALID 22/0000Z 16.2N 60.2W MAX WIND 65 KT...GUSTS 80 KT. 64 KT... 20NE 10SE 10SW 10NW. 50 KT... 50NE 40SE 25SW 50NW. 34 KT...125NE 75SE 40SW 125NW.

FORECAST VALID 22/1200Z 17.0N 63.8W MAX WIND 75 KT...GUSTS 90 KT. 64 KT... 20NE 10SE 10SW 20NW. 50 KT... 60NE 50SE 35SW 60NW. 34 KT...125NE 80SE 50SW 125NW.

FORECAST VALID 23/0000Z 18.0N 67.2W MAX WIND 75 KT...GUSTS 90 KT. 64 KT... 20NE 20SE 10SW 20NW. 50 KT... 50NE 50SE 40SW 60NW. 34 KT...130NE 90SE 60SW 130NW.

REQUEST FOR 3 HOURLY SHIP REPORTS WITHIN 300 MILES OF 15.7N 57.3W

EXTENDED OUTLOOK...USE FOR GUIDANCE ONLY...ERRORS MAY BE LARGE

OUTLOOK VALID 23/1200Z 19.0N 70.0W MAX WIND 70 KT...GUSTS 85 KT. 50 KT... 60NE 45SE 45SW 60NW. 34 KT...100NE 100SE 100SW 100NW.

OUTLOOK VALID 24/1200Z 21.0N 75.0W MAX WIND 85 KT...GUSTS 105 KT. 50 KT... 70NE 70SE 50SW 50NW. 34 KT...130NE 130SE 150SW 150NW.

NEXT ADVISORY AT 21/2100Z

FORECASTER STEWART

NNNN

Figure 4-1. Tropical cyclone forecast/advisory format

WTPQ31 PGUM 011600 BULLETIN SUPER TYPHOON STORMY ADVISORY NUMBER 14 NATIONAL WEATHER SERVICE OFFICE TIYAN GU 2AM LST MON NOV 02 1998

...STORMY HAS BEEN UPGRADED TO A SUPER TYPHOON...

TYPHOON WARNINGS REMAIN IN EFFECT FOR GUAM...ROTA...TINIAN AND SAIPAN IN THE MARIANA ISLANDS.

AT 1AM...1500Z...THE CENTER OF SUPER TYPHOON STORMY WAS LOCATED NEAR LATITUDE 13.0 DEGREES NORTH AND LONGITUDE 149.2 DEGREES EAST...OR ABOUT 300 MILES EAST OF GUAM.

STORMY IS MOVING TOWARD THE WEST-NORTHWEST AT 15 MPH... AND IS EXPECTED TO CONTINUE MOVING IN THE SAME DIRECTION FOR THE NEXT 24 HOURS. ON ITS PRESENT COURSE TYPHOON CONDITIONS WILL BEGIN TO AFFECT THE MARIANAS AROUND NOON TODAY.

MAXIMUM SUSTAINED WINDS ARE 150 MPH...WITH HIGHER GUSTS. TYPHOON FORCE WINDS EXTEND OUTWARD 60 MILES FROM THE CENTER AND TROPICAL STORM FORCE WINDS EXTEND OUTWARD 150 MILES FROM THE CENTER.

EXTREMELY HAZARDOUS SURF IN EXCESS OF 20 FEET AND TORRENTIAL RAINS OF 7 TO 9 INCHES ARE EXPECTED AS STORMY MOVES THROUGH THE MARIANAS TONIGHT. BEACH EROSION AND FLOODING OF LOW-LYING AREAS ARE LIKELY.

THIS IS A VERY POWERFUL TYPHOON AND IS A VERY SERIOUS THREAT TO THE MARIANAS. FINAL PREPARATIONS FOR THE ONSET OF DAMAGING WINDS...ESPECIALLY BY PEOPLE LIVING ALONG THE COASTLINE AND IN POORLY DESIGNED STRUCTURES...SHOULD BE COMPLETED IMMEDIATELY. RESIDENTS SHOULD SEEK SAFE SHELTER AND REMAIN INSIDE UNTIL THE ALL-CLEAR IS GIVEN BY CIVIL DEFENSE OFFICIALS.

REPEATING THE 1 AM POSITION...13.0 NORTH LATITUDE AND 149.2 EAST LONGITUDE MOVING WEST-NORTHWEST AT 15 MPH WITH MAXIMUM SUSTAINED WINDS OF 150 MPH.

AN INTERMEDIATE ADVISORY IS SCHEDULED TO BE ISSUED BY THE NATIONAL WEATHER SERVICE AT 5AM GUAM LST...FOLLOWED BY THE NEXT COMPLETE ADVISORY ISSUED AT 8AM LST.

NNNN

Figure 4-2. Tropical cyclone public advisory format

CHAPTER 5

AIRCRAFT RECONNAISSANCE

5.1. General. All Department of Commerce (DOC) tropical and subtropical cyclone aircraft reconnaissance needs will be requested and provided in accordance with the procedures of this chapter. As outlined in the Air Force Reserve Command (AFRC)/National Oceanic and Atmospheric Administration (NOAA) Memorandum of Agreement (see Appendix F), DOC has identified a requirement for, and the Department of Defense (DOD) maintains aircraft to support, up to five sorties per day (see Figure 5-1). Requirements exceeding five sorties will be accomplished on a "resources-permitting" basis. Congress has directed the DOD to fund an AFRC flying hour program of 1600 hours in support of hurricane reconnaissance coverage. In times of national emergency or war, some or all DOD reconnaissance resources may not be available to fulfill DOC needs. The Global Decision Support System (GDSS) JCS Priority Code for tasked, operational weather reconnaissance is **1A3** (IAW DOD Regulation 4500.9-R and Joint Publications 4-01 and 4-04). The Force Activity Designator (FAD)/Urgency of Need Designator (UND) Supply Priority Designator Determination code is **IIA2** (IAW Joint Publication 4-01 and Air Force Manual 23-110, Volume 2, Part 13, Attachment 3A-2.)

5.2. <u>**Responsibilities.**</u> The DOD, through the AFRC's 53rd Weather Reconnaissance Squadron (53 WRS), and DOC, through NOAA's Aircraft Operations Center (AOC), operate a complementary fleet of aircraft to conduct hurricane/tropical cyclone reconnaissance, synoptic surveillance, and research missions.

5.2.1. DOD. The DOD is responsible for:

- Providing operational aircraft for vortex fixes and data, synoptic surveillance missions, and investigative flights in response to DOC needs.
- Developing operational procedures and deploying data buoys to satisfy DOC needs.
- **5.2.2. DOC.** The DOC is responsible for aircraft operations that may be requested to:
 - Provide synoptic surveillance soundings (see Figure 5-2).
 - Augment AFRC aircraft reconnaissance when DOC needs exceed the capabilities of DOD resources (see Figure 5-3).
 - Assume responsibility for hurricane reconnaissance over foreign airspace that may be restricted for military operations.
 - Conduct research flights.



Figure 5-1. WC-130 Weather Reconnaissance Aircraft



Figure 5-2. G-IV Weather Surveillance Aircraft



Figure 5-3. NOAA P-3 Weather Surveillance Aircraft

5.2.3 DOT. The DOT is responsible for providing air traffic control services to aircraft when within airspace controlled by the FAA. This includes offshore oceanic airspace. To expedite the handling of reconnaissance aircraft, paragraph 5.5.4, Air Traffic Control Procedures, has been significantly revised to update and incorporate the procedures in the FAA/AFRC/NOAA Letter of Agreement (LOA) entitled, Meteorological Reconnaissance Flights, found in Appendix F.

5.3. <u>Control of Aircraft</u>. Operational control of aircraft flying tropical and subtropical cyclone reconnaissance will remain with the operating agencies which own the aircraft.

5.4. <u>Reconnaissance Requirements</u>.

5.4.1. Meteorological Parameters. Data needs in priority order are as follows:

- Geographical position of the flight level vortex center (vortex fix) and relative position of the surface center, if known.
- Center sea-level pressure determined by dropsonde or extrapolation from within 1,500 ft of the sea surface or from the computed 925 hPa or 850 hPa height.

- Minimum 700, 850 or 925 hPa height, if available.
- Wind profile data for surface and flight level.
- Temperature at flight level.
- Sea-surface temperature.
- Dew-point temperature at flight level.

5.4.2. Accuracy.

5.4.2.1. Geographic Position.

- Aircraft position: within 3 nm.
- Storm surface center (wind/pressure): within 6 nm.
- Flight level storm center (wind/pressure): within 6 nm.

5.4.2.2. Wind Direction.

- Surface: within 10 deg.
- Flight level for winds greater than 20 kt: within 5 deg.

5.4.2.3. Wind Speed.

- Surface: within 10 kt.
- Flight level: within 4 kt.

5.4.2.4. Pressure Height.

- Surface: within 2 hPa.
- Flight level at or below 500 hPa: within 10 m.
- Flight level above 500 hPa: within 20 m.

5.4.2.5. Temperature.

- Sea surface: within l°C.
- Flight level: within $l^{\circ}C$.

5.4.2.6. Dew-Point Temperature.

- From -20° C to $+40^{\circ}$ C: within 1° C.
- Less than -20°C: within 3° C.

5.4.2.7. Absolute Altitude: Within 10 m.

5.4.2.8. Vertical Sounding.

- Pressure: within 2 hPa.
- Temperature: within 1°C.
- Dew-point temperature: From -20°C to +40°C: within 1°C. Less than -20°C: within 3°C.
- Wind direction: within 10 deg. Wind speed: within 5 kt.

[NOTE: Present weather reconnaissance capabilities do not completely satisfy these requirements; data will be collected as close to stated requirements as possible.]

5.4.3. High Density/High Accuracy (HD/HA) Data Requirements. The HD/HA data include time, latitude, longitude, pressure altitude, D-value, radar altitude, peak winds, flight-level wind speed and direction, temperature, and dew-point temperature. The DOC requires rapid acquisition and transmission of tropical cyclone data, especially within the 24-hour period prior to landfall. If HD/HA capability is lost on an operational mission, the airborne meteorologist will contact CARCAH immediately to determine whether a backup aircraft is required and available.

5.4.4. Synoptic Surveillance Data Requirements. When required, the TPC/NHC will request mid- and/or upper-tropospheric sounding data on the periphery of systems approaching the United States. The TPC/NHC and HRD will coordinate to provide specific tracks including control points, control times and dropwindsonde frequency allocations to Chief, Aerial Reconnaissance Coordination, All Hurricanes (CARCAH) for coordination with the reconnaissance units.

5.4.5. Required Frequency and Content of Observations. Requirements, where applicable, are summarized in Table 5-1.

5.4.5.1. Horizontal Observations. Standard RECCO Section 1, plus 4ddff and 9VTTT, if applicable, (9-groups are not required for WC-130s). The format is as specified in Appendix G of the National Hurricane Operations Plan (NHOP).

• En route. Horizontal observations will be taken and transmitted approximately every 30 minutes. If an automated system is not in use, encode observations every 15 minutes when over water within 15 degrees of the tasked coordinates, and transmit hourly.

• Fix Missions. A horizontal observation is required at the end point of each Alpha pattern leg. If HD/HA data are not available, then one additional horizontal observation is required midway between the outbound leg and inbound leg of the Alpha pattern.

• Invest Missions. A horizontal observation is required every 15 minutes and at major turn points.

	RECCO	VORTEX	SVD^1	VERTICAL
EN ROUTE	Approximately every 30 minutes while over water.	NA	NA	Every 400 nm while over water
INVEST	Every 15 minutes and major turn points.	After closing the circulation.	NA	NA
FIX	At the end points of Alpha pattern legs. (non HD/HA) At end points and midway between outbound and inbound legs.	Tasked: VDM ² Intermediate: VDM ²	Two per mission. (non HD/HA) One per fix.	Each scheduled fix at 700 mb and above, and as tasked. Others at crew discretion.

Table 5-1. Requirement for aircraft reconnaissance data

5.4.5.2. HD/HA Data. HD/HA data are collected every 30 seconds, organized into a HDOB message with a 30-second, 1-minute, or 2-minute data encoding interval and transmitted to TPC/NHC. See Appendix G for the WC-130 HD/HA data message formats.

5.4.5.3. Vortex and Supplemental Vortex Observations. Vortex and supplemental vortex observations are collected, encoded, and transmitted in accordance with NHOP pattern requirements (see para 5.8). See Figures 5-4 and 5-5; see Table 5-2 for data formats. Figure 5-6 depicts the differences in the structure of the Vortex Data Message (VDM) and the Supplementary Vortex Data Message (SVDM) between the WC-130H and the WC-130J.

5.4.5.4. Vertical Observations. The frequency of vertical observations en route to and from the storm or invest area will be approximately every 400 nm over water, unless otherwise specified. Center dropwindsonde data will be provided for scheduled fixes made at 700 hPa or above. The distribution of vertical observations for eyewall and outer-wind field sampling are specified in paragraph 5.8.4. The format for all vertical observations is WMO TEMP DROP code (FM 37-VII). See Appendix G for the format.

¹ SVD = Supplementary Vortex Data

² VDM = Vortex Data Message

5.5. <u>Reconnaissance Planning and Flight Notification</u>.

5.5.1. DOC Requests for Aircraft Reconnaissance Data.

5.5.1.1. Coordination. The Tropical Prediction/National Hurricane Center (TPC/NHC) will coordinate with the Central Pacific Hurricane Center (CPHC) to determine a list of the total DOC requirements for data on tropical and subtropical cyclones or disturbances for the next 24-hour period (1100 to 1100 UTC) and an outlook for the succeeding 24-hour period. This coordinated request will be provided to CARCAH as soon as possible, but not later than 1630 UTC each day in the format of Figure 5-7. Amendments will be provided as required.

5.5.1.2. Tropical Cyclone Plan of the Day. From the coordinated DOC request, Figure 5-6, CARCAH will publish the Tropical Cyclone Plan of the Day (TCPOD). The format for the TCPOD is shown in Figure 5-8. When DOC reconnaissance needs exceed DOD and DOC resources, CARCAH will coordinate with the TPC/NHC to establish priorities of requirements.

5.5.1.3. Anticipated Reconnaissance Requests. Reconnaissance requests can be anticipated for a forecast or actual storm location.

- For the Atlantic, Gulf of Mexico, Caribbean, and Central Pacific areas, the requests can be:
 - ► Up to four 6-hourly fixes per day when a storm is within 500 nm of landfall and west of 55°W in the Atlantic.
 - Up to eight 3-hourly fixes per day when a storm is forecast to be within 300 nm of the U.S. coast, Hawaiian Islands, Puerto Rico, Virgin Islands, DOD installations, and other DOD assets when specified.
 - One synoptic surveillance mission per 24-hour period for potentially landfalling storms.
- Investigative flights may be requested for disturbances in areas defined above, i.e., one or two flights per day dependent upon proximity of landfall and upon known or suspected stage of development.
- Exceptions may be made when additional reconnaissance is essential to carry out warning responsibilities.

DAT	E		SCHEDULED FIX TIME	AIRCRAFT NUMBER	ARWO			
wx	WX MISSION IDENTIFICATION OB							
vo	RTEX DATA	MESSAGE						
А			Z DATE AND TIME OF FIX					
	DEG	MIN N S	LATITUDE OF VORTEX FIX	LATITUDE OF VORTEX FIX				
В	DEG	MIN E W	LONGITUDE OF VORTEX FIX	<				
С	MB	N	MINIMUM HEIGHT AT STAN	IDARD LEVEL				
D		К	T ESTIMATE OF MAXIMUM S	URFACE WIND OBSERV	ED			
Е	DEG	NM	BEARING AND RANGE FROM	M CENTER OF MAXIMU	M SURFACE WIN	ND		
F	DEG	К	T MAXIMUM FLIGHT LEVEL W	/IND NEAR CENTER				
G	DEG	NM	BEARING AND RANGE FROM	M CENTER OF MAXIMU	M FLIGHT LEVEL	WIND		
Н		М		MINIMUM SEA LEVEL PRESSURE COMPUTED FROM DROPSONDE OR EXTRAPOLATED FROM FLIGHT LEVEL. IF EXTRAPOLATED, CLARIFY IN REMARKS.				
	C/	Ν	MAXIMUM FLIGHT LEVEL T	MAXIMUM FLIGHT LEVEL TEMP/PRESSURE ALTITUDE OUTSIDE EYE				
J	C/	Ν	M MAXIMUM FLIGHT LEVEL T	MAXIMUM FLIGHT LEVEL TEMP/PRESSURE ALTITUDE INSIDE EYE				
К	C/		C DEWPOINT TEMP/SEA SUR	DEWPOINT TEMP/SEA SURFACE TEMP INSIDE EYE				
L			EYE CHARACTER: Closed v	vall, poorly defined, ope	n SW, etc.			
м	M M M M M M M M M M M M M M M M M M M							
N	FIX DETERMINED BY/FIX LEVEL. FIX DETERMINED BY: 1 - Penetration; 2 - Radar; 3 - Wind; 4 Pressure; 5 - Temperature. FIX LEVEL (Indicate surface center if visible; indicate both surface a flight level centers only when same): 0 - Surface; 1 - 1500ft; 9-925mb; 8 - 850 mb; 7 - 700 mb; 500 mb; 4 - 400 mb; 3 - 300 mb; 2 - 200 mb; NA - Other.							
0	/	N	A NAVIGATION FIX ACCURAC	NAVIGATION FIX ACCURACY/METEOROLOGICAL ACCURACY				
р	REMARKS							
	MAX FL WIND KT QUAD Z							
	SLP EXTRAP FROM (1500 FT/ 925 MB/ 850 MB/ DROPSONDE)							
	SFC C	NTR	/	NM FROM FL CNTR				
	SFC CNTR/NM FROM FL CNTR MAX FL TEMPCNM FROM FL CNTR							

INSTRUCTIONS: Items A through G (and H when extrapolated) are transmitted from the aircraft immediately following the fix. The remainder of the message is transmitted as soon as available for scheduled fixes and at the ARWO's discretion for unscheduled (intermediate) fixes.

Figure 5-4. Vortex data message worksheet

WX MISSION ID SUPPLEMENTAR (L _a L _a L _a) 01 02	Y VORTEX DATA I (L _o L _o L _o L _o)	SUPPLEMEN				OB
(L _a L _a L _a) 01						СВ
01		MESSAGE				LEGEND
	1	(jHHH) 1	(T [*]	TT _d T _d)	(ddfff)	
	2	2	2			01 INDICATOR FOR DATA COLLECTED APPROXIMATELY 105 NM FROM STORM
03	3	3	3			CENTER (INBOUND) OR APPROXIMATE- LY 15 NM FROM CENTER (OUTBOUND)
04	4	4	4			OTHER INDICATORS (02/2, 03/3) FOR DATA AT APPROXIMATELY 15 NM INTER-
05	5	5	5			VALS INBOUND OR OUTBOUND FROM STORM CENTER. INDICATORS MAY BE
06	6	6	6			EXPANDED BEYOND 07(08,09) AS NECESSARY AT APPROXIMATELY 15NM
07	7	7	7			INTERVALS.
						MF = INDICATOR FOR MAXIMUM FLIGHT LEVEL WIND OBSERVED
						fff = SPEED OF WIND IN KNOTS
						dd = TRUE DIRECTION OF FLIGHT LEVEL WIND SPEED IN TENS OF DEGREES
MF (L,L,L,)	M ^{(L} ,L,L,L)	MF ^(fff)	<u> </u>			4
OBS 01 AT: Z	OBS	AT Z		OBS 01 SFC		1
01 ^{(L} "L"L")	1 ^{(L} .L.L.)	1 ^(jHHH)		TT _d T _d)	(ddfff)	TTT _d T _d = TEMP/DEWPOINT IN DEGREES CELSIUS: ADD 50 FOR NEGA- TIVE VALUES
02	2	2	2			jHHH = PRESSURE HEIGHT DATA IN RECCO
03	3	3	3			
04	4	4	4			LaLaLa = LATITUDE IN DEGREES/TENTHS
05	5	5	5			L。L。L。L = LONGITUDE IN DEGREES/ TENTHS
06	6	6	6			/ = DATA UNKNOWN/UNOBTAINABLE
07	7	7	7			_
(L _a L _a L _a) MF	(L _o L _o L _o L _o) M	(fff) MF				
OBS 01 AT:			7	OBS 07	SFC WND:	
REMARKS (end o	Z OBS f message)	AT	Z	1		L
	Figure	5-5. Supp	oleme	entary	vortex da	ata message

DATA ITEM ENTRY MISSION IDENTIFIER As determined in Chapter 5, paragraph 5.7.6. **OBSERVATION NUMBER** A two digit number determined by the sequential order in which the observation is transmitted from the aircraft. A (ALPHA) Date and time (UTC) of the flight level center fix. If the flight level center cannot be fixed and the surface center is visible, enter the time of the surface center fix. B (BRAVO) The latitude and longitude of the center fix associated with item ALPHA. NOTE: If the surface center is fixable, enter bearing and range from the center in item QUEBEC, e.g., SFC CNTR 270/15 nm, if the centers are separated by over 5 nm. C (CHARLIE) Indicate the standard atmospheric surface e.g. 925, 850 or 700 hPa. The minimum height of the standard surface observed inside the center. If at 1,500 ft or below or not within 1,500 ft of a standard surface, enter NA. The maximum surface wind observed during the inbound leg D (DELTA) associated with this fix. E(ECHO) Bearing and range of the maximum surface wind observed (item DELTA) from the coordinates reported in item BRAVO. F (FOXTROT) The maximum flight level wind observed during the inbound leg associated with this fix. If a significant secondary maximum wind is observed, report it in remarks.

Table 5-2. Vortex data message entry explanation

G (GOLF)	Bearing and range of the maximum flight level wind observed (item FOXTROT) from the coordinates reported in item BRAVO.
H (HOTEL)	The minimum sea level pressure (SLP) to the nearest hectopascal observed at the coordinates reported in item BRAVO. Preface the SLP with "EXTRAP" (extrapolated) when the data are not derived from dropsonde or when the SLP is extrapolated from a dropsonde that terminated early. Clarify the difference in remarks (e.g., SLP EXTRAPOLATED FROM BELOW 1500 FEET/850 HPA/DROPSONDE)
I (INDIA)	MAX FLT LVL TEMPThis temperature is taken just outside the central region of a cyclone (i.e., just outside the eyewall or just beyond the maximum wind band). This temperature may not be the highest recorded on the inbound leg but is representative of the environmental temperature just outside the central region of the storm.
	PRESSURE ALTPressure altitude data (meters) are taken at the same location as the maximum temperature data reported in item INDIA
J (JULIET)	MAX FLT LVL TEMPThe maximum temperature observed within 5 nm of the center fix coordinates. If a higher temperature is observed at a location more than 5 nm away from the flight level center (item BRAVO), it is reported in item QUEBEC including bearing and distance from the flight level center.
	PRESSURE ALTPressure altitude data (meters) are taken at the same location as the maximum temperature data reported in item JULIET.
K (KILO)	Dewpoint temperature/sea surface temperature are collected at the same location as the maximum temperature reported in item JULIET. Enter NA if not observed.

L (LIMA)	Only report if at least 50 percent of the center has an eyewall, otherwise enter NA. Closed wallif the center has 100 percent coverage with no eyewall weakness. Open XXif the center has 50 percent or more but less than 100 percent coverage. State the direction of the eyewall weakness.
M (MIKE)	Self explanatory. Report only if item LIMA is reported, otherwise enter NA.
N (NOVEMBER)	Fix determined by: Always report 1. Report 2 if radar indicates curvature or banding consistent with fix location. Report 3 if recorded or observed winds indicate a closed center. Report 4 if the fix pressure is lower than all reported on the inbound leg. Report 5 if the fix temperature is at least higher than any reported on the inbound leg.
	Fix level: Report 0 alone if fix is made solely on surface winds. Report 0 and the flight-level code if the centers are within 5 nm of each other.
O (OSCAR)	Navigational and meteorological accuracy are reported as the upper limit of probable error. Meteorological accuracy is normally reported as one-half of the diameter of the light and variable wind center.
P (PAPA)	Remarks to enhance the data reported above. Required remarks include: (1) mission identifier and observation number; (2) the maximum flight level wind observed, time of observation, and the relative quadrant of the storm of the observed wind on the latest pass through any portion of the storm; (3) the method of deriving the central SLP when extrapolated; and (4) the bearing and range of the surface center and/or maximum flight level temperature if not within 5 nm of the flight level center.

Table 5-2. Vortex data message entry explanation (continued)

<u>WC-130H</u>

URNT12 KNHC 161821 VORTEX DATA MESSAGE A. 16/1821Z B. 15 DEG 30 MIN N 68 DEG 53 MIN W C. 700 MB 2818 M D. 70 KT E. 263 DEG 13 NM F. 329 DEG 81 KT G. 263 DEG 53 NM H. 967 MB I. 10 C/ 3073 M J. 18 C/ 3098 M K. 8 C/ NA L. OPEN SOUTH M. E34/30/20 N. 12345/7 O. 0.1/2 NM P. AF866 1016A LENNY OB 07 MAX FL WIND 81 KT W QUAD 1806Z

<u>WC-130J</u>

URNT12 KNHC 162129 VORTEX DATA MESSAGE A. 16/21:16:20Z B. 15 DEG 41 MIN N 068 DEG 07 MIN W C. NA MB 2743 M D. NA KT E. NA DEG NM F. 121 DEG 087 KT G. 034 DEG 010 NM H. EXTRAP 957 MB I. 7 C/ 3056 M J. 16 C/ 3040 M K. 10 C/ NA L. OPEN W M. E270/30/20 N. 12345/07 O. 0.02 / 3 NM P. AF301 WXWXA LENNYTEST1 OB 05 MAX FL WIND 87 KT NE QUAD 21:13:30Z SLP EXTRAP FROM 700 MB URNT14 KNHC 162152 SUPPLEMENTARY VORTEX DATA MESSAGE INBOUND

Figure 5-6. Example Vortex Data Messages (VDM) and Supplementary Vortex Data Messages (SVDM) for the WC-130H and WC-130J

				AISSANCE	
				_	Original Amendment Check One)
TLANTIC REQUIREME	NTS				
STORM NAME DEPRESSION # SUSPECT AREA	FIX OR ON STATION TIME	COORDI- NATES	FLIGHT PATTERN	FCST MV MT	NHC PRIOR- ITY
SUCCEEDING DAY OU					
REMARKS					
STORM NAME DEPRESSION #	FIX OR ON STATION			FCST	NHC PRIOR-
SUSPECT AREA	TIME	NATES	PATTERN	MV MT	ITY
SUCCEEDING DAY OU	тlook				
REMARKS					
DISTRIBUTION A. TO CARCAH BY 163	0Z OR AMEND AT	ANY TIME			
	STORM NAME DEPRESSION # SUSPECT AREA SUSPECT AREA SUCCEEDING DAY OUT REMARKS STORM NAME DEPRESSION # SUSPECT AREA SUCCEEDING DAY OUT REMARKS SUCCEEDING DAY OUT	DEPRESSION # STATION SUSPECT AREA TIME SUCCEEDING DAY OUTLOOK REMARKS CENTRAL PACIFIC REQUIREMENTS STORM NAME FIX OR ON DEPRESSION # STATION SUSPECT AREA TIME SUCCEEDING DAY OUTLOOK REMARKS SUCCEEDING DAY OUTLOOK REMARKS	STORM NAME FIX OR ON DEPRESSION # STATION COORDI- SUSPECT AREA TIME NATES SUSPECT AREA TIME NATES SUCCEEDING DAY OUTLOOK	STORM NAME FIX OR ON COORDI- FLIGHT SUPPECT AREA TIME NATES PATTERN SUCCEEDING DAY OUTLOOK	STORM NAME DEPRESSION # SUSPECT AREA FIX OR ON STATION COORDI- NATES FLIGHT PATTERN FCST MVMT SUCCEEDING DAY OUTLOOK

Figure 5-7. NHOP coordinated request for aircraft reconnaissance

TROPICAL CYCLONE PLAN OF THE DAY FORMAT ATLANTIC AND CENTRAL PACIFIC OCEANS						
FM: CARCAH, NATIONAL HURRICAN	CARCAH, NATIONAL HURRICANE CENTER, MIAMI, FL					
0: (AFRC-APPROVED ADDRESSEES)/(NOAA-APPROVED ADDRESSEES)						
VALID Z (MONTH) TO	SUBJECT: THE TROPICAL CYCLONE PLAN OF THE DAY VALIDZ (MONTH) TOZ (MONTH) (YEAR) TCPOD NUMBER(YR)					
I. ATLANTIC REQUIREMENTS						
1. (STORM NAME, DEPRESSIO	DN, SUSPECT AREA) or (NEGATIVE RECON REQUIREMENTS)					
FLIGHT ONE (NHC F	PRIORITY, if applicable)					
A	ZFIX/INVEST TIME					
(Resources permi	tting if applicable) Z					
В	MISSION IDENTIFIER					
C	ZDEPARTURE LOCATION/TIME					
D	FORECAST POSITION					
E	DESTINATION					
F	ZTIME ON STATION					
G	ALTITUDE(S) ON STATION					
Н	REMARKS (if needed)					
FLIGHT TWO (if app	licable, same as FLIGHT ONE)					
2. (SECOND SYSTEM, if applic	able, same as in 1. above)					
3. OUTLOOK FOR SUCCEEDIN	G DAY (NHC PRIORITY, if applicable)					
A. POSSIBLE <u>(Unit</u> AT <u>(Time)</u> Z.	A. POSSIBLE (Unit) ON STATION REQUIREMENT NEAR (Location)					
II. CENTRAL PACIFIC REQUIREMENTS (Sa	ENTRAL PACIFIC REQUIREMENTS (Same as in ATLANTIC)					

Figure 5-8. Tropical cyclone plan of the day format

5.5.2. DOD and DOC Reconnaissance Aircraft Responsiveness.

5.5.2.1. Requirement Notification. Notification of requirements must precede tasked-on-station time by at least 16 hours plus en route time to the area of concern.

5.5.2.2. Prepositioning. The "Succeeding Day Outlook" portion of the TCPOD provides advance notification of requirements and authorizes units to preposition aircraft to forward operating locations. For missions requiring prepositioning, the "Succeeding Day Outlook" may not provide adequate advance notification. In this situation, an "Additional Day Outlook" may be included in the TCPOD to authorize units to preposition aircraft.

5.5.2.3. Resources Permitting. When circumstances preclude the appropriate notification lead time, the requirement will be levied as "resources permitting." When a "resources permitting" requirement is levied in an amendment, the TPC/NHC will indicate the priority of all existing or remaining requirements.

5.5.2.4. Emergency Requirement. If a storm develops unexpectedly and could cause a serious threat to lives and property within a shorter time than provided for in the paragraphs above, CARCAH will contact the reconnaissance units, or higher headquarters, as appropriate, and request assistance in implementing emergency procedures not covered in this plan. The TPC/NHC and CPHC directors have authority to declare an emergency.

5.5.3. Reconnaissance Tropical Cyclone Plan of the Day.

5.5.3.1. Preparation. CARCAH will coordinate the TCPOD (Figure 5-8) daily during the period from June 1 to November 30 and at other times during the year as required. Transmitted TCPODs will be serially numbered each season.

- CARCAH will coordinate the TCPOD with TPC/NHC, the 53 WRS, and NOAA AOC before publication.
- The TCPOD will list all DOC and DOD required tropical and subtropical cyclone operational reconnaissance and research missions. The remarks section of the TCPOD will include appropriate comments whenever research and operational flights overlap.
- The DOD-required tropical or subtropical cyclone reconnaissance missions in the Atlantic or the Pacific west to 180° will be identified in the TCPOD as USN or USAF requirements.
- Amendments to the TCPOD will be published only when requirements change. When amended, the impact on each listed flight will be identified; i.e., No Change, Change Added, or Cancel.

5.5.3.2. Dissemination. The TCPOD will be made available to appropriate agencies, such as FAA, DOD, and NOAA, that provide support to or control of reconnaissance aircraft or are a part of the tropical cyclone warning service. Under normal circumstances, the TCPOD will be disseminated by 1900 UTC each day including weekends and holidays. If there are no current day or succeeding-day reconnaissance requirements, a negative report, which covers the appropriate time frame, will be disseminated. Amendments will be disseminated as required.

[NOTE: The TCPOD is disseminated under "NOUS42 KNHC. The TCPOD can also be seen on the Internet at www.hurricanehunters.com/wxdata.htm and clicking on Plan of the Day.]

5.5.4. Air Traffic Control (ATC) Clearances.

5.5.4.1. Air Traffic Control Clearances. Flight plans for reconnaissance and research flights shall be filed with the FAA as soon as practicable before departure time.

5.5.4.2. Prior Coordination. The 53 WRS/DOO, AOC Flight Operations Division, and the appropriate NASA facility shall contact the Air Traffic Control System Command Center (ATCSCC) at (703) 708-5140/5144 as soon as possible prior to an NHOP/NWSOP reconnaissance, surveillance, or research mission, and provide the following information:

- Mission call sign.
- Departure point and estimated time of departure.
- Approximate route to be flown.
- Requested altitude(s).
- Any special requests.

They shall also contact the affected Air Route Traffic Control Center (ARTCC), or the ATCSCC shall contact the affected ARTCCs, if requested to do so. In addition, the 53 WRS, AOC, and NASA shall transmit via facsimile the information in Appendix D to the U.S. NOTAM office no later than 2 hours prior to departure, or as soon as possible. Transmittal of NOTAM information to the NOTAM office via other electronic means must be agreed upon in advance by the NOTAM office.

5.5.4.2.1. The 53 WRS shall only use the call sign "Teal ##," AOC shall only use "NOAA ##," and NASA shall only use "NASA ##." ATC will provide TEAL and NOAA aircraft priority handling when specifically requested.

5.5.4.3. Air Traffic Control (ATC) Separation. The FAA will provide ATC services and separation from nonparticipating aircraft on instrument flight rules to the 53 WRS, AOC, and NASA aircraft operating in other than Class G airspace. Aircraft not flying on instrument flight rules may be operating near the storm environment; therefore, adherence to ATC clearances is mandatory for safety. When appropriate, military pilots shall clearly state to ATC that a segment of flight will be conducted under the provisions of "due regard."

5.5.4.3.1. It is the responsibility of the aircraft commander to remain clear of obstacles and nonparticipating aircraft when operating in Class G airspace.

5.5.4.3.2. The 53 WRS, AOC, and NASA are responsible for ensuring that air traffic clearances and messages are relayed to/from the FAA in an accurate manner when those relays are initiated by the 53 WRS, AOC, and NASA and are routed through other than Aeronautical Radio, Inc. (ARINC).

5.5.4.3.3. CARCAH will advise the 53 WRS, AOC, and NASA operations centers whenever more than one PARTICIPATING AIRCRAFT will be in the area of interest at the same time. The respective operations centers will advise the affected flight crews.

5.5.4.3.4. PARTICIPATING AIRCRAFT crews will set 29.92 (inches hg) in at least one pressure altimeter. When contact is made with other PARTICIPATING AIRCRAFT, crews will confirm (as a minimum) other aircraft's pressure altitude, geographic position, and true heading. Crews will not fly within 2,000 feet (vertical) of other participants operating in the same area of interest without concurrence of other PARTICIPATING AIRCRAFT.

5.5.4.4. Assigned Altitudes. When storm aircraft are unable to maintain assigned altitudes due to turbulence, ATC shall be advised. When deviation from assigned altitude is required, the pilot shall coordinate with ATC and obtain a clearance prior to changing altitudes. When numerous changes in altitude will be required, the pilot should request a "block altitude" clearance from ATC. Any deviations from ATC clearance shall first be coordinated with the appropriate ATC facility.

5.5.4.5. Release of Dropsondes. During NHOP missions and when operationally feasible, dropsonde instrument releases from FL 190 or higher and sensor activation shall be coordinated with the appropriate *ARTCC/CERAP* by advising of a pending drop or sensor activation at least 10 minutes prior to the event when in direct radio contact with ATC. When contact with ATC is via ARINC, event coordination shall be included with the position report prior to the point where the action will take place, unless all instrument release points have been previously relayed to the affected ATC center(s). Example: "Teal 63, SLATN at 1215, FL290 block 310, estimating FLANN at 1250, CHAMP next; Weather instrument release at FLANN." Contact between participating aircraft will be made using the frequencies listed in paragraph 5.9.3.

5.5.4.5.1. During NHOP missions, commencing 5 minutes prior to release of dropsondes from FL190 or higher, the aircraft commander will broadcast in the blind on radio frequencies 121.5 MHZ and 243.0 MHZ to advise any traffic in the area of the impending drop. Pilots shall not make these broadcasts if they will interfere with routine ATC communications, such as in the vicinity of an airport approach control facility. The aircraft commander is responsible for determining the content and duration of a broadcast, concerning a dropsonde release or sensor activation.

5.5.4.5.2. The aircraft commander is the sole responsible party for all dropsonde releases or activation of sensors. *Aircraft commanders will insure coordination with other PARTICIPATING AIRCRAFT prior to sensor activation or dropwindsonde release.*

5.5.4.6. ATC Communications Backup. When 53 WRS, AOC, or NASA flights are unable to contact ATC to request an en route clearance, a clearance request may be relayed through the Chief, Aerial Reconnaissance Coordination, All Hurricanes (CARCAH) or the 53 WRS *Mission Commander/Supervisor of Flying*. This backup procedure will only be used to preclude a potential emergency or safety-related situation.

5.5.4.7. Hurricane/Tropical Cyclone (NHOP) Mission Procedures. PARTICIPATING AIRCRAFT will comply with procedures in the NHOP in order to provide separation from other PARTICIPATING AIRCRAFT.

5.6. <u>Reconnaissance Effectiveness Criteria</u>.

5.6.1. General. Specified reconnaissance times are established to allow sufficient time for the forecaster to analyze the data before issuing an advisory. Every effort should be made to obtain data at scheduled times. The following criteria will be used to assess reconnaissance mission effectiveness:

5.6.1.1. Tropical Cyclone Fix Mission.

- ON-TIME. The fix is made not earlier than 1 hour before nor later than 1/2 hour after scheduled fix time.
- EARLY. The fix is made from 1 hour before scheduled fix time to one-half of the time interval to the preceding scheduled fix, not to exceed 3 hours.
- LATE. The fix is made within the interval from ½ hour after scheduled fix time to one-half of the time interval to the succeeding scheduled fix, not to exceed 3 hours.
- MISSED. Data are not obtained within the parameters specified for on-time, early, or late.

[NOTE: Appropriate credit will be given when the aircraft arrives in the requested area but is unable to locate a center due to storm dissipation or rapid movement. Credit will also be given for radar fixes if penetration is not possible due to geographic or other flight restrictions.]

5.6.1.2. Tropical Cyclone Investigative Missions.

• ON-TIME. An observation must be taken within 250 nm of the specified coordinates by the scheduled time.

- LATE. An observation is taken within 250 nm of the specified coordinates after the scheduled time but not later than the scheduled time plus 2 hours.
- MISSED. When the aircraft fails to be within 250 nm of the specified coordinates by the scheduled time plus 2 hours.

5.6.1.3. Synoptic Surveillance Missions.

- SATISFIED. Requirements are considered satisfied upon completion of the assigned track and the acquired dropwindsonde data are transmitted from the aircraft prior to the HPC/MPC deadline for synoptic analysis.
- MISSED. When parameters listed in para A. above are not satisfied.

5.6.2. Mission Assessment. The TPC/NHC or CPHC will provide CARCAH a written assessment of the reconnaissance mission anytime its timeliness or quality is outstanding or substandard (see Figure 5-9). Mission requirements levied as "resources permitting" will not be assessed for timeliness but may be assessed for quality of data gathered.

5.6.3. Summaries. CARCAH will maintain monthly and seasonal reconnaissance summaries, detailing missions actually flown to satisfy TPC/NHC-levied requirements.

5.7. <u>Aerial Reconnaissance Weather Encoding, Reporting, and Coordination</u>.

5.7.1. Vortex Data. A vortex data message (Figure 5-4) will be prepared for all scheduled fixes, using all observed vortex fix information. For intermediate fixes, limited vortex data may be transmitted, depending upon availability of information and forecaster requirements.

5.7.2. Center Fix Data. When proximity to land, air traffic control restriction, or other factors prevent actual penetration of the vortex by the reconnaissance aircraft, it is permissible to fix the cyclone by radar. All aircraft radar fix reports will be made in plain text and appended to a RECCO observation taken at fix time or to a supplementary vortex data message completed up to the time of the radar fix, e.g., RADAR CENTER FIX 21.5N 83.0W, POOR RADAR PRESENTATION, NAV ACCURACY 5NM. The remark stating the type of radar fix and quality of the radar presentation is in accordance with Chapter 7, paragraph 7.3.3.

5.7.3. Peripheral Data. Storm penetration and collection of peripheral data will normally begin at the operational altitude approximately 105 nm from the center as determined by the flight meteorologist. The Supplementary Vortex Data Message (Figure 5-5) will be encoded and reported as specified in Table 5-1.

MISS	ION EVALUATION FO	RM	
MEMORANDUM FOR: OL-A, 53WRS/CARCA	ιH		
FROM: (Director, NHC, CPHC)			
SUBJECT: Mission(Mission Identifier)	Evaluation		
PUBLISHED REQUIREMENTS:			
Premission Coordinates (As Updat	ed Prior to TKO)	N	W
Flight Pattern			
Mission Requirements Times			
RECONNAISSANCE MISSION PERFORMANC			
	Completely		Other
Horizontal Data Coverage:	Complete Incomplete	Timely Untimely	Accurate
Vertical Data Coverage:	Complete Incomplete	Timely Untimely	Accurate
Requirements Accomplished:	On Time Missed	Early	Late
OVERALL MISSION EVALUATION:			
OUTSTANDING			
UNSATISFACTORY	FOR		
COMPLETENESS	TIMELINESS	ACCURAC	Y
EQUIPMENT	PROCEDURES	OTHER	
<u>REMARKS</u> : (Brief but specific)			
FORECASTER's SIGNATURE			

Figure 5-9. Mission evaluation form

5.7.4. Mission Coordination. Mission coordination for all missions will be accomplished through CARCAH. Meteorological discussions for Central Pacific missions may be accomplished directly with the CPHC; however, any changes to tasking will be accomplished through CARCAH.

5.7.5. Post-flight Debriefing. Unless otherwise directed, the flight meteorologist will provide either an airborne or post-flight debriefing to the appropriate hurricane center through CARCAH to ensure all observations were received and understood.

5.7.6. Mission Identifier. Regular weather and hurricane reconnaissance messages will include the five-digit agency/aircraft indicator followed by the CARCAH-assigned mission/storm-system indicator. Elements of the mission identifier follow:

Agency/Aircraft	Mission Storm Sy	stem Indicator				
Agency + Aircraft Number ^{1.2}		Two-digit depression number or two-letter identifier if not a depression or greater issions, WXWX, or for a sion or stronger, WX+ er.	Location A,E,C,or W ³	Storm name or mission type (i.e., CYCLONE, or INVEST)		
		-EXAMPLES-				
AF966 0201C CYCLONE		(USAF aircraft 966 on the second mission on tropical depression number 1 in the Central Pacific. Invest or fix as specified in the TCPOD.)				
AF984 0403E CARLOS		(USAF aircraft 984 on the fourth mission on tropical depression 3 which formed in the Eastern Pacific and acquired the name Carlos.)				
NOAA2 01CCA INVEST		(NOAA aircraft 42RF on the first mission to investigat the third suspect area in the Atlantic, Gulf of Mexico o Caribbean.)				
NOAA3 WX01A AGNES		(NOAA aircraft 43RF on a non-tasked mission into AGNES.)				

5.7.7. Observation Numbering and Content. The mission identifier will be the first mandatory remark followed by the observation number.

5.7.7.1. First Weather Observation. In addition, the first weather observation will

¹ AF plus last 3 digits of tail number

² NOAA, plus last digit of aircraft registration number

³ A=Atlantic, Caribbean, or Gulf of Mexico, E=Eastern Pacific, C=Central Pacific, W=Western Pacific

have appended as remarks the four-letter ICAO identifier for the departure station, time of departure, and estimated time of arrival (ETA) at the invest points, coordinates of the storm, or control point, as applicable.

-EXAMPLE-

URNT11 KNHC DDZZZZ 97779 TEXT TEXT... RMK AF987 0308A EMMY OB 01 DPTD KBIX AT 10/2100Z ETA 31.5N 75.0W 11/0015Z NNNN

5.7.7.2. Numbering Scheme. All observations (RECCO, vortex, supplemental, and dropsonde) from the first to the last will be numbered sequentially. *HDOBs will be automatically numbered sequentially, but separately from other observations*. When an aircraft is diverted from its original mission to fulfill TPC/NHC requirements, conclude the original mission by using the last report remark. The next observation from the diverted aircraft will be labeled OB 01, will use the CARCAH-assigned mission identifier, and will include time of diversion and ETA of coordinates of interest.

-EXAMPLE-

URNT10 KNHC DDZZZZ 97779 TEXT TEXT... RMK AF987 0IXXA INVEST OB 01 DPTD AF987 WX MISSION AT 05/1235Z ETA 18N 85W 05/1630Z NNNN

5.7.7.3. Final Weather Observation. Append to the final weather observation a remark that includes ETA, destination, number of observations (excluding HDOB), and monitor(s) that copied the observations.

-EXAMPLE-

URNT10 KNHC DDZZZZ 97779 TEXT TEXT... RMK AF987 0317A JOAN OB 16 ETA KBIX 15/2030Z. LAST REPORT OBS 01 THRU 16 TO KNHC. NNNN

5.8. Operational Flight Patterns. This section details the operational flight patterns that provide vortex and peripheral data on tropical and subtropical cyclones.

5.8.1. Flight Pattern ALPHA Operational Details.

5.8.1.1. Flight Levels and Sequence. Flight levels will normally be 1,500 ft, 925 hPa, 850 hPa, or 700 hPa, depending on data requirements and flight safety. Legs will normally be 105 nm long and flown on intercardinal tracks (45 degrees off cardinal tracks). The flight sequence

is shown in Figure 5-10. The pattern can be started at any intercardinal point and then repeated throughout the mission. Prior to starting an inbound or outbound track the aircrew should evaluate all available data, e.g., radar presentation, satellite photo, for flight safety. Once started on course, every effort should be made to maintain a straight track and the tasked altitude. A horizontal observation is required at each leg end point. This data is transmitted immediately. The ALPHA pattern may be modified to satisfy unique customer requirements (such as extending legs to examine the wind profile of a strong storm) or because of proximity of land or warning areas.

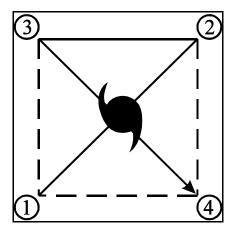


Figure 5-10. Flight pattern ALPHA

5.8.1.2. Vortex fix data. On each transit of the center a fix will be made and a vortex data message completed, using data gathered on the inbound track since the previous fix and will be transmitted immediately. Center dropsonde data will also be provided for scheduled fixes made at 700 hPa or above. The dropsonde will be released at the flight-level center coordinates (item BRAVO of the vortex data message). When making a fix from 925 hPa, 850 hPa, or 700 hPa, the sea-level pressure will be extrapolated using the tables in Appendix F or by using an approved computer program.

5.8.1.3. Supplementary Vortex Messages (SVDM). Two SVDM (one ALPHA pattern) will normally be provided per fix mission. Requests for additional SVDM will be directed to CARCAH. When high density data is not available, supplementary vortex data messages will be provided with each fix.

5.8.2. Investigative Missions. An investigative mission is tasked on tropical disturbances to determine the existence or non-existence of a closed circulation, supply reconnaissance observations in required areas, and locate the vortex center, if any.

5.8.2.1. Flight Levels. Flight level will normally be at or below 1,500 ft absolute altitude but may be adjusted as dictated by data requirements, meteorological conditions, or flying safety factors.

5.8.2.2. Vortex Fix. A vortex data message is required if a vortex fix is made.

5.8.2.3. Closed Circulation. A closed circulation is supported by at least one sustained wind reported in each quadrant of the cyclone. Surface winds are preferred.

5.8.2.4. Flight Pattern. The preferred approach is to fly to the tasked coordinates of the forecasted center and then execute a pattern as observed conditions dictate. Suggested patterns are the X, Box, or Delta patterns, but the flight meteorologist may choose any approach. See Figure 5-11. Turns are usually made to take advantage of tailwinds whenever possible.

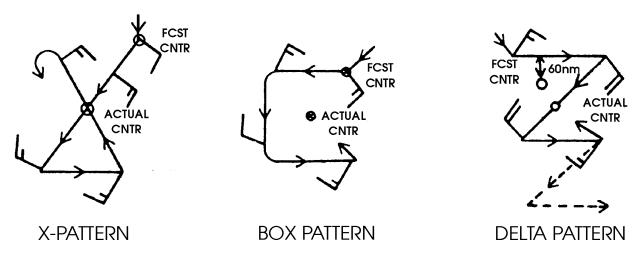


Figure 5-11. Suggested patterns for investigative missions

- On the X pattern, the aircraft is turned to head directly towards the center, as indicated by the surface or flight level winds. The aircraft is flown through the calm center until winds from the opposite direction occur (second quadrant). The aircraft is then turned to a cardinal heading until a wind shift occurs (third quadrant). Finally, the aircraft is turned towards the center and flown straight through the center to the last quadrant.
- On the Box pattern, the aircraft is flown on cardinal headings around the suspected center. The track resembles three sides of a square.
- On the Delta pattern, the aircraft is flown on a cardinal heading to pass 60 nm from the forecasted center. After observing a wind shift (second quadrant) the aircraft is turned to pass through the center until winds from the opposite direction occur (third quadrant). Finally, the aircraft is turned on a cardinal heading (parallel to the initial heading) to pick up the fourth quadrant winds. If data indicate that the aircraft is far north of any existing circulation, the pattern is extended as shown by the dashed lines.

[NOTE: The depicted pattern may be converted to a mirror image if entry is made from a different direction.]

5.8.3. Synoptic Surveillance Missions. A synoptic surveillance mission is tasked to measure the large-scale wind and thermodynamic fields within approximately 800 nautical miles of tropical cyclones. Specific flight tracks will vary depending on storm location and synoptic situation, and multiple aircraft may be required to satisfy surveillance mission requirements.

5.8.4. Eyewall and Outer-Wind Field Sampling Modules. These are patterns of dropwindsonde releases designed to measure the maximum surface wind, as well as the extent of hurricane and tropical storm force surface winds. They are meant to be flown using the operational alpha pattern. Dropwindsonde releases in these modules are in addition to any other releases required by paragraph 5.4.5.4.

5.8.4.1. Eyewall Module. While executing a standard alpha pattern to satisfy a fix requirement, one sounding will be taken during each inbound and outbound passage through the eyewall (except as noted below), for a total of four soundings. The releases should be made at or just inward (within 1-2 km) of the flight-level radius of maximum wind (RMW). If the radar presentation is suitable, the inner edge of the radar eyewall may be used to identify the release point. If possible, and when resources and safety permit, two dropwindsondes, spaced less than 30 seconds apart, should be deployed on the inbound leg on the side of the storm believed to have the highest surface winds (normally the right-hand side). In this case, the outer of the two releases should be made at the RMW, with the second release following as soon as possible. Typically, the eyewall module will be tasked within 48 hours of a forecasted hurricane landfall.

5.8.4.2 Outer-Wind Field Module. On an alpha pattern, deploy dropwindsondes at 50 nm intervals from the center on each of two successive inbound and outbound legs, outward to 200 nm. A release should also be made at the midpoint of the cross (downwind) leg, for a total of 17 soundings. The length of the legs and the sounding interval may be adjusted, depending on the size of the storm.

5.9. Aircraft Reconnaissance Communications.

5.9.1. General. The 53 WRS WC-130 and NOAA WP-3D aircraft will normally transmit reconnaissance observations via the Air Force Satellite Communications System (AFSATCOM), Aircraft-to-Satellite Data Link, or high frequency (HF) radio phone patch. The NOAA G-IV will normally transmit WMO Temp Drop messages via INMARSAT commercial SATCOM. Flight meteorologists should contact CARCAH following the first fix, and periodically throughout the mission.

5.9.2. Air-to-Ground Communications (HF Radio). The weather reconnaissance crew may relay weather data via direct telephone patch to the weather data monitor. Monitors will evaluate these reports and disseminate them through the Air Force's Automated Weather Network (AWN) or to the weather communications facility at Suitland, Maryland. When requested, aeronautical stations will provide a discrete frequency for mission use, if possible. Specific radio procedures and terminology will comply with Allied Communications Publication 125, Standard Telephone and Radio Procedures. The use of IMMEDIATE precedence for transmission of hurricane reconnaissance data is authorized because of the perishable nature and potential operational impact of weather data. Data will be routed by direct phone patch between the aircraft and CARCAH.

5.9.3. Air-to-Air Communications. When more than one aircraft is known to be operating in a particular area of interest, the following frequencies will be used for airplane-to-airplane communications and coordination unless otherwise directed by air traffic control:

- Primary: VHF 123.05 MHZ
- Secondary: UHF 304.8 MHZ
- Back-up: HF 4701 KHz USB

5.9.4. Aircraft-to-Satellite Data Link (ASDL) Equipped Aircraft. Aircraft equipped with ASDL have the option to utilize the ASDL system. Figure 5-12 depicts these communication links.

5.9.4.1. Data Transmission Test. Prior to the beginning of the hurricane season, each ASDL-equipped aircraft will perform a ground or airborne test of the equipment and data ground handling procedures to determine the equipment reliability, transmission errors, and time lapse between transmission of the data from the aircraft and receipt of the data by the hurricane forecaster. Test data will be forwarded to the Chairman, Working Group for Hurricane and Winter Storms Operations and Research.

5.9.5. Improved Weather Reconnaissance System (IWRS)-Equipped Aircraft. The AFRC aircraft equipped with IWRS will use the SATCOM data link with ground stations at TPC/NHC and at Keesler AFB, MS, to relay data to the TPC/NHC and the AWN. Figure 5-13 depicts these communication links.

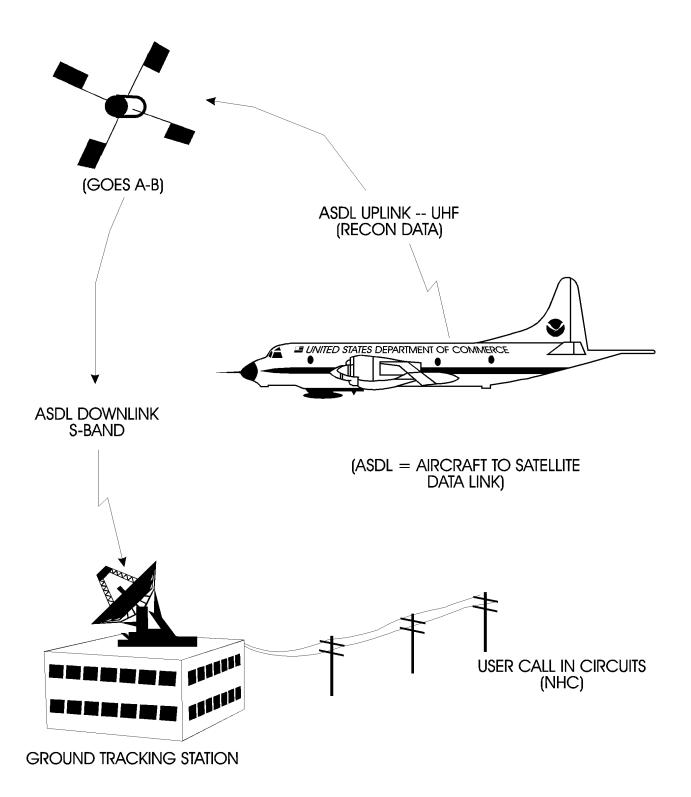


Figure 5-12. Schematic of aircraft-to-satellite data link for NOAA P-3 aircraft

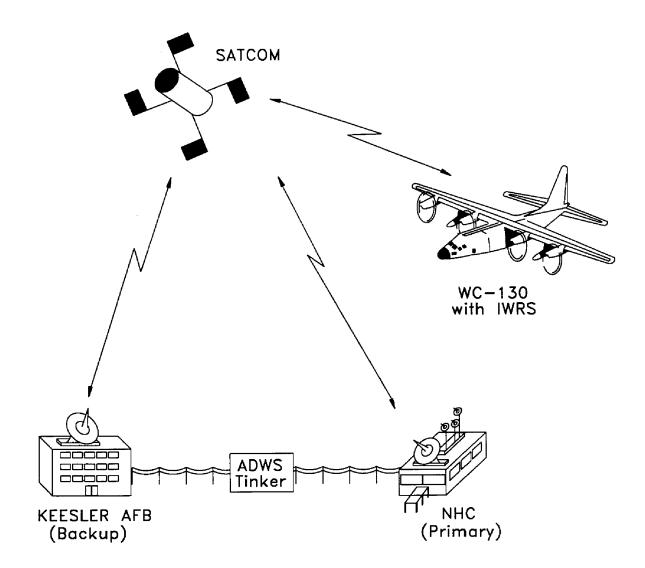


Figure 5-13. Schematic of aircraft-to-satellite data link for AFRC WC-130 aircraft

CHAPTER 6

SATELLITE SURVEILLANCE OF TROPICAL AND SUBTROPICAL CYCLONES

6.1. Satellites.

6.1.1. Geostationary Operational Environmental Satellite (GOES). Using modern 3-axis stabilization for orbit control, GOES-8 at 75°W and GOES-10 at 135°W support the operational two-GOES constellation. Independent imager and sounder instruments eliminate the need to time share, yielding an increase in spatial coverage of image and sounder data at more frequent scanning intervals. The new GOES also provides higher resolution and additional spectral channels than its predecessor, affording the hydrometeorological community improvements in detection, monitoring, and analysis of developing tropical cyclones. From 135°W and 75°W, routine GOES satellite data coverage is extensive, stretching from the central Pacific through the Americas to the eastern Atlantic, including the vital breeding grounds for tropical cyclones.

Routinely, GOES schedules provide two views of the CONUS (GOES-10 view is termed PACUS) every 30 minutes. More frequent interval scans can be employed to support NOAA's warning programs, including the tracking of tropical and subtropical cyclones. Government agencies and the private sector have access to digital data transmissions directly from NOAAPORT.

The current series of GOES satellites provide satellite data generated from full resolution, and imager and sounder data. Imagery at 1, 2, 4, and 8 km resolution is available for daytime and nighttime applications. The increased resolution of the satellite imagery is a vast improvement from previous satellites. Visible data are available at 1 and 2 km, "near infrared" (channel 2 data) as well as the infrared channels 4 and 5 are available at 4 km resolution, and water vapor (channel 3) is available at 8 km resolution. Channel 2 data are valuable for the detection of low clouds, fog, stratus, and surface hot spots; channel 5 data *in combination with data from channels 2 and/or 4* are useful for detecting volcanic ash in the atmosphere. The digital data may be enhanced to emphasize different features as desired. A suite of digital data and products is available to users in the National Weather Service (NWS), the National Environmental Satellite, Data, and Information Service (NESDIS), other Federal agencies, the academic community, and many private agencies, both national and international. These data are made available through NOAAPORT, RAMSDIS, the Internet, and other means such as local networks.

6.1.1.1. GOES-8. GOES-8, supporting a GOES-East station at 75°W, continues to serve NOAA operations including the TPC/NHC, other Federal agencies, and the private sector. Various imager channels at higher resolutions are being utilized to monitor the intensification and movement of tropical cyclones over the Atlantic Ocean and a portion of the East Pacific. In particular, greater detail in the imagery facilitates tropical cyclone monitoring and analysis, and the addition of the 3.9 micron channel to the GOES imager has vastly improved the detection of low-level

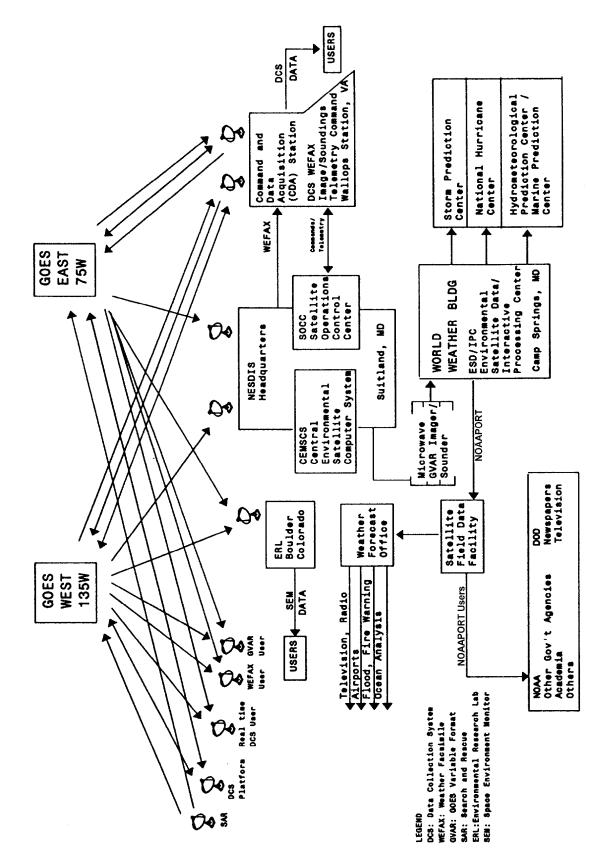


Figure 6-1. The GOES satellite system

circulation centers at night to assist in storm positioning. Moisture retrievals from the GOES sounder, specifically four layers of derived precipitable water, are now being incorporated into NCEP's numerical models to improve model output. In addition, sounder data are being exploited to generate derived product imagery such as total precipitable water, atmospheric stability indices, and surface and cloud temperatures.

During the 1996 hurricane season, NESDIS instituted a specialized GOES-8 sounder schedule consisting of four sectors covering distinct areas of the Atlantic Ocean. *Of the four sounder sectors, the CONUS sector is scanned every hour and covers the northern Gulf of Mexico and the east coast of the United States. During routine scanning operations, of the other 3 sounder sectors (the Gulf of Mexico, North Atlantic, and the East Carribean) the Gulf of Mexico sector is designated as the "primary OCONUS" (off CONUS) sector and is scanned 4 times in a 6 hour period, while the other two sectors are only scanned once in every 6 hour period. Event driven, this "primary OCONUS" sounder sector can be changed by the TPC/NHC. The "primary" OCONUS sector provides frequent scans over the area of interest to generate experimental sounder winds (identifies steering currents) and provide moisture and temperature retrievals. Sounder winds are made available to TPC/NHC as a forecasting tool by the Cooperative Institute for Mesoscale Meteorological Studies (CIMSS), University of Wisconsin.*

6.1.1.2. GOES-9. GOES-9 has been replaced by GOES-10 as the operational satellite located at 135°W. GOES-9 is now in on-orbit storage standby if needed, but the satellite is severely degraded.

6.1.1.3. GOES-10. GOES-10, a clone of GOES-8, was launched on April 24, 1997, and supports the GOES-West station at 135°W. The spacecraft carries the same specified imager and sounder instruments as GOES-8 and GOES-9. Due to the imminent failure of GOES-9, GOES-10 was declared operational in July 1998 and was moved to 135°W. The routine scanning mode of GOES-10 emulates GOES-9 operations, providing coverage of the Northern and Southern Hemisphere eastern Pacific Ocean as well as the western United States. The GOES-West satellite also supports the missions of both the TPC/NHC and the CPHC, and provides coverage of developing tropical cyclones over the East and Central Pacific. The DOD and other Federal agencies are also supported.

6.1.1.4. GOES-11. *GOES-11* was successfully launched on May 3, 2000. GOES-11 is also a clone of GOES-8 and carries the same imager and instrumentation capabilities as GOES-8 and GOES-10. GOES-11 is stored on orbit storage at 106 °W until required to replace either of the older operational satellites.

6.1.1.5. GOES-M. GOES-M (GOES-12 on orbit) is scheduled for launch no earlier than July 12, 2001. GOES-M is similar to GOES-8 through GOES-11, with a few exceptions. The current 12 μ m channel (channel 5), which has 4 km resolution, will be replaced by a 13.3 μ m channel (channel 6), which will have 8 km resolution. This new channel should aid in the tracking of satellite-derived winds. In addition, the current 6.7 μ m channel (channel 3-the water vapor channel)

will improve from 8 km to 4 km resolution. GOES-M will be placed into on-orbit storage after initial checkout and will be available to replace GOES-8 or GOES-10 as required.

(NOTE: Sounding schedules can be obtained at http://www.ssd.noaa.gov--click on "GOES Scanning Schedules" on the left side of the web page.)

6.1.2. EUMETSAT Meteosat Geostationary Satellites. Meteosat-7 provides vital coverage of developing tropical waves off the African Coast and western Atlantic Ocean. Conventionally, the full disk IR, visible (VIS), and water vapor have a 5 km resolution whereas specialized VIS sectors provide a maximum 2.5 km resolution. The digital data are transmitted to NESDIS and NCEP at the NOAA Science Center (NSC) in Camp Springs, MD, every half hour. They are also transmitted to the TPC and the Storm Prediction Center (SPC). Meteosat WEFAX data are also available and distributed *via the GOES WEFAX system and through NOAAPORT as part of a northern hemisphere composite image*.

In December 1995, EUMETSAT, the program administrator, began encrypting digital Meteosat data 24 hours per day to regulate use within Europe. Based on international data policy agreements, U.S. *non-government* users are allowed access via a domestic satellite to non-encrypted Meteosat data 8 times per day at synoptic times; at other times, the data are encrypted. Hence, if half-hourly transmissions are required to support operational requirements, it is necessary for users to register with EUMETSAT to acquire decryption devices for installation at their local site (NOAA/DOD and other U.S. government agencies are registered). The Meteosat Second Generation (MSG) satellite is planned for launch in late 2000. This is a new generation of Meteosat with enhanced capabilities similar to the current GOES satellites.

6.1.3. National Oceanic and Atmospheric Administration (NOAA) Polar-Orbiting Satellites. Two primary operational NOAA polar orbiting satellites, NOAA-14 and NOAA-15, provide image coverage four times a day over a respective area in 5 spectral channels. These satellites cross the U.S. twice per day at 12-hour intervals for each geographical area near the Equatorial crossing times listed in Table 6-1. NOAA-15 provides the same capabilities as previous NOAA satellites, except for the addition of an Advanced Microwave Sounder Unit (AMSU). However, the AVHRR instrument on NOAA-15 has experienced difficulties, and the NOAA-12 AVHRR instrument has been partly used in place of the NOAA-15 AVHRR since August 1, 2000. Testing continues on the NOAA-15 AVHRR instrument in hopes that it will provide continuous, reliable data. Data are available via direct readout--high resolution picture transmission (HRPT) or automatic picture transmission (APT)--or central processing. Data from the Advanced Very High Resolution Radiometer (AVHRR) are available on a limited basis through the GOES distribution system (Figure 6-1). The Air Force Weather Agency (AFWA), Offutt AFB, NE, receives global NOAA imagery data direct from central readout sites on a pass-by-pass basis. The Command and Data Acquisition (CDA) stations at Fairbanks, AL, and Wallops, VA, acquire recorded global area coverage data, and then route the data to NESDIS computer facilities in Suitland, MD, where the data are processed and distributed to the NOAA, the DOD, and private communities. New ground equipment installed at various NWS regions including Kansas City and Miami (TPC), enable direct readout and data processing of AVHRR data from NOAA-14 and NOAA-15. The high resolution polar data and products generated at TPC complement other satellite data sources to support tropical mission objectives.

6.1.3.1. NOAA-15. NOAA-15 is in full operational use. The type of data and products provided are the same as the current operational polar orbiting satellite, NOAA-14, except for the addition of the AMSU and an AVHRR shortwave channel at 1.6 microns. New sounder-based derived products include rain rate, total precipitable water, and surface winds over water.

6.1.3.2. NOAA-16. NOAA-16 was successfully launched on September 21, 2000. This new satellite will have the same capabilities as NOAA-15 and is slated to replace NOAA-14 as an operational satellite by late March 2001.

6.2. National Weather Service (NWS) Support.

6.2.1. Station Contacts. The GOES imagery is available in support of the surveillance of tropical and subtropical cyclones at specific NWS offices. Satellite meteorologists can be contacted at these offices; telephone numbers are in Appendix I.

6.2.2. Products. In addition to the satellite-related products listed in paragraphs 3.6.1, 3.6.2, and 3.6.3, there are two additional satellite products issued by the centers and their alternates.

6.2.2.1. Satellite Tropical Weather Discussions. TPC/NHC issues these discussions four times a day. They describe significant features from the latest surface analysis and significant weather areas for the Gulf of Mexico, the Caribbean, and between the equator and 32 °N in both the Atlantic and eastern Pacific east of 140 °W. CPHC issues these discussions twice a day. They describe significant features from the latest surface analysis and significant weather areas for the central north and south Pacific from 140 °W to 180 °, and for the western north and south Pacific from 100 °E to 180 °. Plain Language is used.

6.2.2.2. Satellite Interpretation Message. CPHC issues these messages four times a day to describe synoptic features and significant weather areas in the vicinity of the Hawaiian Islands. FAA contractions are used.

6.2.3. Satellite Tropical Weather Discussion. The Miami and Honolulu WSFOs distribute satellite discussions for prescribed oceanic regions at the times indicated in Table 6-1. The Miami WSFO is responsible for the tropical regions of the Atlantic and Eastern Pacific; Honolulu WSFO monitors the tropical regions of the Central and Western Pacific. These satellite discussions describe significant weather in tropical regions including tropical storm activity over the Atlantic, Eastern Pacific, Central Pacific, and Western Pacific Oceans.

6.3. <u>NESDIS Satellite Analysis Branch (SAB).</u> The SAB operates 24 hours a day to provide satellite support to the HPC/MPC, TPC, CPHC, and other worldwide users. SAB coordinates, as conditions warrant, four times per day with TPC and CPHC, relaying pertinent information on tropical cyclone development, including location, tracking, and intensity analysis. A Satellite Weather Bulletin for the Indian Ocean and West Pacific Ocean, providing current position and current intensity of tropical cyclones, is also disseminated four times per day at the times indicated in Table 6-1. A satellite tropical disturbance summary for the Indian Ocean, including location and current intensity of tropical storms, is also disseminated twice per day at the times indicated in Table 6-1. For numerical model input and forecasting applications, data from high density cloud motion wind vectors, high density water vapor wind vectors, four layers of derived precipitable water from sounder moisture retrievals, and tropical rainfall estimates are provided to HPC and TPC. Telephone numbers for the SAB are located in Appendix H.

6.4. <u>Air Force Support and the Defense Meteorological Satellite Program (DMSP).</u> Data covering the *National Hurricane Operations Plan* areas of interest are received centrally at the Air Force Weather Agency (AFWA) and locally at several direct readout sites. The USAF uses all available meteorological satellite data when providing fix and intensity information to NWS hurricane forecasters. The DOD will provide DMSP coverage of tropical and subtropical cyclones whenever possible.

6.4.1. North Atlantic and Eastern Pacific Surveillance. AFWA readouts will augment NESDIS surveillance for the North Atlantic and Eastern Pacific. AFWA will, resources permitting, transmit twice daily teletype bulletins, describing the location and intensity classification of the system, using format shown in Figure 6-2 to the TPC/NHC on organized disturbances evident at the tropical classification of one point five (T-1.5) or higher. AFWA will, resources permitting, provide gale wind radius analysis utilizing SSM/I data for all systems with maximum intensities greater than 50 kt.

6.4.2. Central Pacific Surveillance. AFWA will maintain the capability to provide surveillance support cited in para 6.4.1 to the CPHC. Detachment 1, PACAF Air Operations Squadron (Joint Typhoon Warning Center Satellite Operations) will provide fix and intensity information to the CPHC on systems upon request.

WMO HEADING	TIME ISSUED	OCEANIC AREA	TYPE OF DATA
ACPA40 PHFO	2200 UTC	Central Pacific (north and south) from 180° to 140°W	VIS/IR
ACPW40 PHFO	2200 UTC	Western Pacific (north and south) from 100°E to 180°	VIS/IR
ATHW40 PHFO	0030, 0530, 1230, 1830 UTC	Vicinity of the Hawaiian Islands	VIS/IR
AXNT20 KNHC	0000,0600, 1200,1800 UTC	Atlantic Ocean South of 32°N to Equator Caribbean, Gulf of Mexico	VIS/IR
AXPZ20 KNHC	0135, 0735 1335, 1935 UTC	Eastern Pacific South of 32°N to the Equator east of 140° W	VIS/IR
TCIO11 KWBC	2200 UTC	Indian Ocean	IR Night
TCIO10 KWBC	1000 UTC	Indian Ocean	VIS/IR Day
WWPN20 KWBC	0400, 1000, 1600, 2200 UTC	West Pacific Ocean	VIS/IR
WWPS20 KWBC	0400, 1000, 1600, 2200 UTC	South Pacific Ocean	v VIS/IR
WWIO20 KWBC	0400, 1000, 1600, 2200 UTC	North Indian Ocean	VIS/IR
WWIO21 KWBC	0400, 1000, 1600, 2200 UTC	South Indian Ocean	VIS/IR

Table 6-1. Communications headings for satellite tropical weather discussion summaries

A CYCLONE DESIGNATOR	А.	Designator of tropical cyclone category including name/number. When a cloud system been designated by name/number enter TROPICAL DISTURBANCE. Sample entry: TROPICAL STORM AMY (15)				
B DATE/TIME (Z) OF FIX	B.	Date and nodal crossing time in Zulu; round time to nearest minute. Sample entry:				
C LATITUDE OF POSITION	C.	Latitude to nearest tenth of degree (N or S), followed by checksum. Sample entry:				
D LONGITUDE OF POSITION	D.	Longitude to nearest tenth of degree followed by checksum. Sample entry: 56.7 W				//8
E VIS/IR POSITION CODE NUMBER SSM/I CONFIDENCE NUMBER	E.				(DMSP, NOAA, etc.). Spell of Number and PCN number fr	
			PHICAL GRIDDING		RIS GRIDDING	
		ONE: THREE:	eye fix well defined circulation center	TWO: eye FOUR:	e fix well defined circulation center	
		FIVE:	poorly defined circulation center	SIX:	poorly defined circulation center	
		Sample ent	ry: MI4/DMSP/SIX			
F DVORAK CLASSIFICATION	F.	Dvorak classification for storm intensity as described in NOAA Technical Report NESDIS 11 Dvorak classification will be made a minimum of twice each day based on infrared and/or vist data. If a new Dvorak classification number cannot be derived, use the last reported number. in parentheses the date and nodal time of the data on which the Dvorak analysis is based.				
		in parenthe	ew Dvorak classification n ses the date and nodal time	umber cannot b of the data on		
		in parenthe	ew Dvorak classification n	umber cannot b of the data on		
	G.	in parenthe Sample ent	ew Dvorak classification n ses the date and nodal time ry: T 4.5/4.5/D1.0/25HRS ormation, as appropriate, o	umber cannot b of the data on (252305Z) n data type, eye		based.
REMARKS	G. H.	in parenthe Sample ent Include info changes in	ew Dvorak classification n ses the date and nodal time ry: T 4.5/4.5/D1.0/25HRS ormation, as appropriate, o storm movement, departur	umber cannot b e of the data on (252305Z) n data type, eye es from Dvorak	which the Dvorak analysis is l	based. ds, unexpected
REMARKS		in parenthe Sample ent Include info changes in Include cro	ew Dvorak classification n ses the date and nodal time ry: T 4.5/4.5/D1.0/25HRS ormation, as appropriate, o storm movement, departur	umber cannot b of the data on (252305Z) n data type, eye es from Dvorak latitude betwee	which the Dvorak analysis is l characteristics, spiral rainban (modeled) intensities, etc. on fix center and satellite nadii	based. ds, unexpected
REMARKS H NADIR REFERENCE DISTANCE I		in parenthe Sample ent Include info changes in Include cro Sample Ent	ew Dvorak classification n ses the date and nodal time ry: T 4.5/4.5/D1.0/25HRS ormation, as appropriate, o storm movement, departur sstrack distance in degrees try: Center WAS 5.4 DEG	umber cannot b of the data on (252305Z) n data type, eye es from Dvorak latitude betwee EAST OF NA	which the Dvorak analysis is l characteristics, spiral rainban (modeled) intensities, etc. on fix center and satellite nadii	based. ds, unexpected • subtrack.
REMARKS H NADIR REFERENCE DISTANCE I	H.	in parenthe Sample ent Include info changes in Include cro Sample Ent Experiment speed algor	ew Dvorak classification n ses the date and nodal time ry: T 4.5/4.5/D1.0/25HRS ormation, as appropriate, o storm movement, departur sstrack distance in degrees try: Center WAS 5.4 DEG tal gale wind (34kt) radius	umber cannot b of the data on (252305Z) n data type, eye es from Dvorak latitude betwee EAST OF NA boundary utiliz	which the Dvorak analysis is l characteristics, spiral rainban (modeled) intensities, etc. en fix center and satellite nadii DIR ing image mapped SSM/I oce	based. ds, unexpected • subtrack.
REMARKS H NADIR REFERENCE DISTANCE I	H.	in parenthe Sample ent Include info changes in Include cro Sample Ent Experiment speed algor	ew Dvorak classification n ses the date and nodal time ry: T 4.5/4.5/D1.0/25HRS ormation, as appropriate, o storm movement, departur sstrack distance in degrees try: Center WAS 5.4 DEG tal gale wind (34kt) radius ithm estimates.	umber cannot b of the data on (252305Z) n data type, eye es from Dvorak latitude betwee EAST OF NA boundary utiliz	which the Dvorak analysis is l characteristics, spiral rainban (modeled) intensities, etc. en fix center and satellite nadii DIR ing image mapped SSM/I oce	based. ds, unexpected • subtrack.
REMARKS H NADIR REFERENCE DISTANCE I	H.	in parenthe Sample ent Include info changes in Include cro Sample Ent Experiment speed algor Sample Ent	ew Dvorak classification n ses the date and nodal time ry: T 4.5/4.5/D1.0/25HRS ormation, as appropriate, o storm movement, departur sstrack distance in degrees try: Center WAS 5.4 DEG tal gale wind (34kt) radius ithm estimates.	umber cannot b of the data on (252305Z) n data type, eye es from Dvorak latitude betwee EAST OF NA boundary utiliz	which the Dvorak analysis is l characteristics, spiral rainban (modeled) intensities, etc. en fix center and satellite nadii DIR ing image mapped SSM/I oce empass Points	based. ds, unexpected • subtrack.
REMARKS H NADIR REFERENCE DISTANCE I	H.	in parenthe Sample ent Include info changes in Include cro Sample Ent Experiment speed algor Sample Ent <u>Experiment</u> Sample Ent	ew Dvorak classification n ses the date and nodal time ry: T 4.5/4.5/D1.0/25HRS ormation, as appropriate, o storm movement, departur sstrack distance in degrees try: Center WAS 5.4 DEG tal gale wind (34kt) radius ithm estimates. try: Gale Wind Radius An <u>R DIST-NM</u> 140 130	umber cannot b of the data on (252305Z) n data type, eye es from Dvorak latitude betwee EAST OF NA boundary utiliz al-Boundary Co LAT 29.4N 28.9N	which the Dvorak analysis is l characteristics, spiral rainban (modeled) intensities, etc. en fix center and satellite nadii DIR ing image mapped SSM/I oce empass Points LONG 88.2W 86.6W	based. ds, unexpected • subtrack.
REMARKS H NADIR REFERENCE DISTANCE I	H.	in parenthe Sample ent Include info changes in Include cro Sample Ent Experiment speed algor Sample Ent <u>Experiment</u> Sample Ent <u>Include 1000000000000000000000000000000000000</u>	ew Dvorak classification n ses the date and nodal time ry: T 4.5/4.5/D1.0/25HRS ormation, as appropriate, o storm movement, departur sstrack distance in degrees try: Center WAS 5.4 DEG tal gale wind (34kt) radius ithm estimates. try: Gale Wind Radius An R DIST-NM 140 130 80	umber cannot b of the data on (252305Z) n data type, eye es from Dvorak latitude betwee EAST OF NA boundary utiliz al-Boundary Co LAT 29.4N 28.9N 27.0N	which the Dvorak analysis is l characteristics, spiral rainban (modeled) intensities, etc. en fix center and satellite nadii DIR ing image mapped SSM/I oce empass Points LONG 88.2W 86.6W 86.7W	based. ds, unexpected • subtrack.
REMARKS H NADIR REFERENCE DISTANCE I	H.	in parenthe Sample ent Include info changes in Include cro Sample Ent Experiment speed algor Sample Ent Sample Ent I. N 2. NE 3. E 4. SE	ew Dvorak classification n ses the date and nodal time ry: T 4.5/4.5/D1.0/25HRS ormation, as appropriate, o storm movement, departure sstrack distance in degrees try: Center WAS 5.4 DEG tal gale wind (34kt) radius ithm estimates. try: Gale Wind Radius An R DIST-NM 140 130 80 65	umber cannot b of the data on (252305Z) n data type, eye es from Dvorak latitude betwee EAST OF NA boundary utiliz al-Boundary Co LAT 29.4N 28.9N 27.0N 26.2N	which the Dvorak analysis is l characteristics, spiral rainban (modeled) intensities, etc. en fix center and satellite nadii DIR ing image mapped SSM/I oce empass Points LONG 88.2W 86.6W 86.7W 87.4W	based. ds, unexpected • subtrack.
G REMARKS H NADIR REFERENCE DISTANCE I GALE WIND RADIUS ANALYSIS	H.	in parenthe Sample ent Include info changes in Include cro Sample Ent Experiment speed algor Sample Ent <u>Experiment</u> Sample Ent <u>Include cro</u> Sample Ent <u>Include cro</u> Sample Ent	ew Dvorak classification n ses the date and nodal time ry: T 4.5/4.5/D1.0/25HRS ormation, as appropriate, o storm movement, departur sstrack distance in degrees try: Center WAS 5.4 DEG tal gale wind (34kt) radius ithm estimates. try: Gale Wind Radius An R DIST-NM 140 130 80 65 65 65	umber cannot b of the data on (252305Z) n data type, eye es from Dvorak latitude betwee EAST OF NA boundary utiliz al-Boundary Co LAT 29.4N 28.9N 27.0N 26.2N 25.9N	which the Dvorak analysis is l characteristics, spiral rainban (modeled) intensities, etc. en fix center and satellite nadii DIR ing image mapped SSM/I oce empass Points LONG 88.2W 86.6W 87.4W 88.2W	based. ds, unexpected • subtrack.
REMARKS H NADIR REFERENCE DISTANCE I	H.	in parenthe Sample ent Include info changes in Include cro Sample Ent Experiment speed algor Sample Ent Sample Ent I. N 2. NE 3. E 4. SE	ew Dvorak classification n ses the date and nodal time ry: T 4.5/4.5/D1.0/25HRS ormation, as appropriate, o storm movement, departure sstrack distance in degrees try: Center WAS 5.4 DEG tal gale wind (34kt) radius ithm estimates. try: Gale Wind Radius An R DIST-NM 140 130 80 65	umber cannot b of the data on (252305Z) n data type, eye es from Dvorak latitude betwee EAST OF NA boundary utiliz al-Boundary Co LAT 29.4N 28.9N 27.0N 26.2N	which the Dvorak analysis is l characteristics, spiral rainban (modeled) intensities, etc. en fix center and satellite nadii DIR ing image mapped SSM/I oce empass Points LONG 88.2W 86.6W 86.7W 87.4W	based. ds, unexpected • subtrack.

Figure 6-2. Center fix data form and message format (satellite)

6.5. <u>Satellites and Satellite Data Availability for the Current Hurricane Season</u>.

Table 6-2 lists satellite capabilities for the current hurricane season.

SATELLITE	TYPE OF DATA	LOCAL TIME	PRODUCTS
GOES-8 at 75°W GOES-9 at 106°W (on-orbit storage) GOES-10 at 135°W GOES-11 at 104 °W (on-	TYPE OF DATAMultispectral Imagerand Sounder5 Channels forImager19 Channels forSounder	Every 30 min, in Routine Scan Mode, provides 3 sectors with prescribed coverages: Northern Hemisphere (NH) or Extended NH; CONUS or PACUS; and Southern Hemisphere. Exception is transmission of full	 1, 2, 4, and 8 km resolution visible standard sectors. 4 km equivalent resolution IR sectors. Equivalent and full resolution IR enhanced imagery. Full disk IR every 3 hours. 8 km water vapor sectors. Quantitative precipitation estimates; high density cloud
orbit storage) GOES-M (to be stored on orbit)		disk every 3 hours. (Available Rapid Scan Operations yield increased transmissions to 7.5 minute intervals to capture rapidly changing, dynamic weather events).	 and water vapor motion wind vectors; and experimental visible and sounder winds. 7. Operational moisture sounder data (precipitable water) in four levels for inclusion in NCEP numerical models. Other sounder products including gradient winds, vertical temperature and moisture profiles, mid-level winds, and derived product imagery (precipitable water, lifted index, and surface skin temperature). 8. Tropical storm monitoring and derivation of intensity analysis. 9. Volcanic ash monitoring and dissemination of Volcanic
			Ash Advisory Statements. 10. Daily northern hemisphere snow cover analysis. 11. Twice daily fire and smoke analysis over specific areas within CONUS.

Table 6-2. Satellite and satellite data availability for the current hurricane season

SATELLITE	TYPE OF DATA	LOCAL TIME	PRODUCTS
METEOSAT-7	Multi-spectral Spin-Scan Radiometer	(24 hr/day)	 2.5 km resolution digital VIS imagery; 5 km resolution digital IR imagery. 5 km resolution VIS and IR WEFAX imagery. 5 km water vapor imagery. Tropical storm monitoring and derivation of intensity analysis.

Table 6-2. Satellite and satellite data availability for the current hurricane season (continued)

SATELLITE	TYPE OF DATA	LOCAL TIME	PRODUCTS
NOAA-16	AVHRR GAC and LAC (recorded) HRPT, AMSU, HIRS	0155D ¹ /1355A ²	 1 km resolution HRPT and Local Area Coverage (LAC) data. 4 km resolution APT and Global Area Coverage (GAC)
NOAA-15	AVHRR (experiencing some difficulties) GAC and LAC (recorded) HRPT and APT (direct) RTOVS AMSU	0722D/1922A	 data. Mapped imagery. Unmapped imagery (all data types) at DMSP sites. Sea-surface temperature analysis. Soundings. Moisture profiles. Remapped GAC sectors.
NOAA-14	same as NOAA-15 except no AMSU	0337D/1537A	9. Sounding-derived productstotal precipitable water, rain rate, and surface
NOAA-12 (replaced by NOAA-15 for processing)	AVHRR GAC and LAC (recorded) HRPT and APT (direct) TOVS	0504D/1704A	 winds under sounding (NOAA-15, NOAA-16 (May 01)). 10. Daily northern hemisphere snow cover analysis. 11. Twice daily fire and smoke analysis over specific areas within CONUS.

Table 6-2. Satellite and satellite data availability for the current hurricane season (continued)

¹ D - descending

² A - ascending

SATELLITE	TYPE OF DATA	LOCAL TIME	PRODUCTS
DMSP F-12	OLS Imagery (recorded and direct), SSM/I (non- functional), SSM/T- 1 (non-functional), SSM/T-2 (recorded and direct)	0805D/2005A	 0.3 nm (regional) and 1.5 nm (global) resolution (visual and infrared) imagery available via stored data recovery through AFWA. Regional coverage at 0.3 nm and 1.5 nm resolution (visual and infrared) imagery
DMSP F-13	OLS Imagery (recorded and direct), SSM/I, SSM/T-1	0605D/1805A	available from numerousDOD tactical terminals.3. SSM/T-1, SSM/T-2,SSM/I data transmitted to
DMSP F-14	OLS Imagery (recorded and direct), SSM/I, SSM/T-1 (inop),	0840D/2040A	NESDIS and FNMOC from AFWA.
DMSP F-15	SSM/T-2 OLS Imagery (recorded and direct), SSM/I, SSM/T-1, SSM/T-2	0930D/2130A	

Table 6-2. Satellite and satellite data availability for the current hurricane season (continued)

6.6. <u>**Current Intensity and Tropical Classification Number.</u>** The current intensity (C.I.) number relates directly to the intensity of the storm. The empirical relationship between the C.I. number and a storm's wind speed is shown in Table 6-3. The C.I. number is same as the tropical classification number (T-number) during the development stages of a tropical cyclone but is held higher than the T-number while a cyclone is weakening. This is done because a lag is often observed between the time a storm pattern indicates weakening has begun and the time when the storm's intensity decreases.</u> An added benefit of this rule is the stability it adds to the analysis when short-period fluctuations in the cloud pattern occur. In practice, the C.I. number is not lowered until the T-number has shown weakening for 12 hours or more.</u>

C.I. NUMBER	MAXIMUM	T-NUMBER	MINIMUM S	EA-LEVEL PRESSURE
	WIND SPEED		(Atlantic)	(NW Pacific)
1	25 kt	1		
1.5	25	1.5		
2	30	2	1009 hPa	1000 hPa
2.5	35	2.5	1005	997
3	45	3	1000	991
3.5	55	3.5	994	984
4	65	4	987	976
4.5	77	4.5	979	966
5	90	5	970	954
5.5	102	5.5	960	941
6	115	6	948	927
6.5	127	6.5	935	914
7	140	7	921	898
7.5	155	7.5	906	879
8	170	8	890	858

Table 6-3. The empirical relationship* between the C.I. number and the maximum wind speed and the relationship between the T-number and the minimum sea-level pressure

*Dvorak, V, 1984: Tropical Cyclone Intensity Analysis Using Satellite Data. NOAA Tech Report NESDIS 11, Washington, D.C.

CHAPTER 7

SURFACE RADAR REPORTING

7.1. <u>General</u>. Radar observations of tropical cyclones will be made at Department of Defense (DOD), National Weather Service (NWS), and Federal Aviation Administration (FAA) Weather Surveillance Radar-1988 Doppler (WSR-88D) facilities. Participating radar sites are listed in Table 7-1.

7.2. <u>The WSR-88D</u>. The WSR-88D is a computerized radar data collection and processing system. The design and implementation of the WSR-88D was a joint effort of the DOD, NWS, and FAA, and the utilization of the radar continues to be governed by a triagency agreement. The WSR-88D is a 750 kilowatt, S-band (10 cm), coherent radar, with a nominal beam width of 1 degree. The maximum data ranges are 248 nm (reflectivity) and 124 nm (velocity). Radar scanning strategies are selectable, using predetermined volume coverage patterns (VCP). The VCP selected depends upon which weather phenomena are under surveillance. Once collected, the radar data are processed automatically at the radar site by a suite of algorithms which provide graphical products for forecaster use. TPC/NHC, as an external user, obtains these products through a dial-up connection. CPHC controls and operates four WSR-88Ds in Hawaii and obtains the products directly.

7.3. <u>Procedures</u>. In order to perform radar center-fixing and obtain other diagnostic information, TPC/NHC must obtain radar products from WSR-88D sites in the area of landfall. As a tropical cyclone approaches, software commands must be issued at the site, using the Unit Control Position (UCP), in order for TPC/NHC to obtain the necessary products. To facilitate this process, TPC/NHC, in cooperation with the Operational Support Facility (OSF), has developed an operations plan for use during tropical cyclone events (see Appendix H for details). The plan is also available via facsimile from the OSF hotline at 1-800-643-3363. A formal agreement between the NWS and DOD on the use of the plan at DOD facilities is pending.

7.3.1. Radar Observation Requirements, WSR-88D. Chief among the requirements is the appropriate display of hurricane-force winds. The WSR-88D, with default settings, will not display winds greater than 64 kt. Changes must be made at the radar site in order to deal effectively with hurricane conditions; the procedures are detailed in Appendix H, "WSR-88D Operations Plan for Tropical Cyclone Events." The physical characteristics of the tropical cyclone are best represented by use of the precipitation mode, usually VCP 11 or 21, depending upon range. Radar characteristics of hurricanes are given in *Federal Meteorological Handbook No. 11 (FMH-11), Part B*, "Doppler Radar Theory and Meteorology," Chapter 9. Further discussion of product usage appears in *FMH-11, Part D*, "Unit Description and Operational Applications." A recommended product list appears in *FMH-11, Part D*, Chapter 4, Table 4-1 (Application versus Product).

	LATITUDE	LONGITUDE
NATIONAL WEATHER	SERVICE RADARS	
U.S. Gulf and Atl	antic Coasts	
WCD OOD	40°25'N	74004304
		74°04'W
		84°34'W
		89°49'W
		75°59'W
		86°46'W
		71°08'W
		97°25'W
		67°48'W
		80°47'W
		81°03'W
		97°31'W
		97°18'W
		82°13'W
		95°05'W
WSR-88D	32°19'N	90°05'W
WSR-88D	30°29'N	81°42'W
WSR-88D	24°36'N	81°42'W
WSR-88D	30°07'N	93°13'W
WSR-88D	28°07'N	80°39'W
WSR-88D	25°37'N	80°25'W
WSR-88D	30°41'N	88°15'W
WSR-88D	34°46'N	76°53'W
WSR-88D	30°20'N	89°50'W
WSR-88D	40°52'N	72°52'W
	39°57'N	74°25'W
		70°15'W
		78°29'W
		80°16'W
		97°23'W
		93°50'W
		78°00'W
		77°29'W
		84°20'W
		82°24'W
		77°00'W
		78°26'W
	U.S. Gulf and Atl WSR-88D	WSR-88D $33^{\circ}22'N$ WSR-88D $42^{\circ}12'N$ WSR-88D $41^{\circ}57'N$ WSR-88D $41^{\circ}57'N$ WSR-88D $25^{\circ}55'N$ WSR-88D $46^{\circ}02'N$ WSR-88D $32^{\circ}33'N$ WSR-88D $32^{\circ}33'N$ WSR-88D $32^{\circ}39'N$ WSR-88D $32^{\circ}39'N$ WSR-88D $32^{\circ}34'N$ WSR-88D $32^{\circ}19'N$ WSR-88D $32^{\circ}19'N$ WSR-88D $32^{\circ}19'N$ WSR-88D $30^{\circ}29'N$ WSR-88D $30^{\circ}29'N$ WSR-88D $30^{\circ}07'N$ WSR-88D $30^{\circ}07'N$ WSR-88D $30^{\circ}07'N$ WSR-88D $30^{\circ}41'N$ WSR-88D $30^{\circ}20'N$ WSR-88D $30^{\circ}20'N$ WSR-88D $30^{\circ}20'N$ WSR-88D $30^{\circ}41'N$ WSR-88D $30^{\circ}41'N$ WSR-88D $30^{\circ}21'N$ WSR-88D $30^{\circ}21'N$ WSR-88D $30^{\circ}43'N$ WSR-88D $30^{\circ}24'N$ WSR-88D $36^{\circ}59'N$

Table 7-1. Participating radar stations¹

¹The criterion for selection is that the radar site lie within approximately 124 nm (maximum velocity range) of the coastline.

Table 7-1. Participating radar stations (continued)

NATIONAL WEATHER SERVICE RADARS

	U.S. Southwest		
Phoenix, AZ San Diego, CA Tucson, AZ Yuma, AZ	WSR-88D WSR-88D WSR-88D WSR-88D	33°17'N 33°49'N 31°57'N 32°40'N	111°40'W 117°38'W 110°54'W 114°37'W
	FAA RADARS		
Molokai, HI Kohala, HI San Juan, PR South Hawaii, HI South Kauai, HI	WSR-88D WSR-88D WSR-88D WSR-88D WSR-88D	21°08'N 20°06'N 18°07'N 19°06'N 21°54'N	157°11W 155°45W 66°05W 155°34W 159°33W
	DEPARTMENT OF DEFEN <u>U.S. Gulf and Atlantic Coa</u>		
Dover AFB, DE Eglin AFB, FL Fort Hood, TX Fort Polk, LA Fort Rucker, AL Maxwell AFB, AL Moody AFB, GA Robins AFB, GA	WSR-88D WSR-88D WSR-88D WSR-88D WSR-88D WSR-88D WSR-88D WSR-88D	38°50'N 30°34'N 30°43'N 31°09'N 31°28'N 32°32'N 30°33'N 32°40'N	75°26W 85°55W 97°23W 92°58W 85°28W 85°28W 85°47W 83°00W 83°21W

(NHC has dial-in access to the above DOD sites.)

7.3.2. Central Region Report. The following fix definitions and criteria are used in reporting WSR-88D tropical cyclone radar observations:

- If the central region of a storm is defined by an identifiable circular, or nearly circular, wall cloud with an echo-free center, the fix (the geometric center) is reported as an "**EYE**."
- If the central region is recognizable, but not well defined by a wall cloud (as in the case of a tropical storm), it is reported as a "**CENTER**."
- When the eye or center is only occasionally recognizable or some other central region uncertainty exists, the eye or center is reported as "**PSBL EYE**" or "**PSBL CENTER**."

Remarks stating the degree of confidence will be included, and will be classified as either "good," "fair," or "poor." If an eye is present, a "good" fix is reported when the eye is symmetrical--virtually surrounded by wall cloud; a "poor" fix is reported when the eye is asymmetrical--less than 50 percent surrounded by wall cloud; a "fair" fix is reported to express a degree of confidence between "good" and "poor." Note that a partial eyewall may be the result of excessive range from the radar or represent the true structure of the system. Doppler velocities will, in general, increase confidence in the center position, and if available, should always be examined prior to establishing a fix.

7.3.3. Transmission of Radar Reports. When the tropical cyclone is within 200 nm of a WSR-88D and the center fix is considered reliable, the appropriate tropical cyclone warning center (TPC/NHC or CPHC) may issue a tropical cyclone position estimate (AFOS category TCE) between 2-hourly intermediate advisories. Note that although the issuance of this product depends upon the quality of the radar fix, other data sources such as aircraft reconnaissance may be blended with the radar estimate to obtain a position. Thus, a radar position established on one particular radar may appear to disagree with the TCE position but has, in fact, been taken into consideration.

In the case of communications failure and/or an event that prevents the TPC/NHC from obtaining the necessary radar data, the local National Weather Service Office may be called upon to estimate the radar position and render a qualitative assessment of the circulation. Other radar facilities not having weather transmission capability, but wishing to provide information deemed important, should call the nearest National Weather Service Office or the TPC/NHC.

CHAPTER 8

NATIONAL DATA BUOY CAPABILITIES AND REQUIREMENTS

8.1. <u>General</u>.

8.1.1. Automated Reporting Stations. The National Data Buoy Center (NDBC) maintains automated reporting stations in the Gulf of Mexico, in the coastal areas and deep ocean of the Atlantic and Pacific Oceans, and in the Great Lakes. These data acquisition systems obtain measurements of meteorological and oceanographic parameters for operations and research purposes. Moored buoy station locations and configurations are given in Table 8-1. The locations of Coastal-Marine Automated Network (C-MAN) stations are listed in Table 8-2. Figures 8-1 through 8-3 show the locations of all moored buoys and C-MAN stations. Figure 8-4 is a detailed chart of the network in the Gulf of Mexico and along the southeast U.S. coast. The operational status and measurement capability of stations can be obtained from NDBC *Operations Branch*, Stennis Space Center, MS 39529-6000, phone 228-688-*3134*, or on-line via NDBC's home page on the World Wide Web (www) at http://www.ndbc.noaa.gov.

8.1.2. Data Acquisition. Moored buoy and C-MAN stations routinely acquire, store, and transmit data every hour; a few selected stations report more frequently. Data obtained operationally include sea-level pressure, wind speed and direction, peak wind, and air temperature. Sea-surface temperature and wave spectra data are measured by all moored buoys and a limited number of C-MAN stations. Relative humidity is also measured at several stations.

8.1.3. Drifting Buoys.

8.1.3.1. NDBC. NDBC is capable of acquiring, preparing, and deploying drifting buoys; however, a *NOAA* operational drifting buoy requirement has not been identified or funded. Research interests should contact NDBC directly with drifting buoy requirements.

8.1.3.2. Navy. Since 1998, the Naval Oceanographic Office (NAVOCEANO) has deployed meteorological drifting buoys to report surface meteorological and oceanographic measurements, for operational purposes, as tropical systems move through data sparse regions tracking toward the U.S. East Coast. Additionally, Navy drifting buoys have been deployed in the Intertropical Convergence Zone (ITCZ). The drifting buoy measurements, which are available to tropical forecasters, provide invaluable input for defining tropical storm movement and intensity, improve forecast model initialization, and give tropical forecasters a much better sense of storm characteristics and track as they approach the fleet concentration areas of Jacksonville, FL, and Norfolk, VA. Drifting buoys typically have a life span of 1 to 2 years, and the data are available through the NAVOCEANO homepage and through standard World Meteorological Organization (WMO) data sources.

NAVOCEANO acquires, prepares, and deploys drifting meteorological buoys based on operational requirements identified by Commander-in-Chief, Atlantic Fleet (CINCLANTFLT).

Currently, CINCLANTFLT has identified the Navy's drifting buoy support as a standing requirement to support fleet safety, assist in fleet sortie decisions, and enhance tropical weather preparedness.

8.2. <u>**Requests for Drifting Buoy Deployment.**</u> NDBC drifting buoy deployments should be coordinated with the Department of Commerce (DOC), through the National Oceanic and Atmospheric Administration (NOAA). NOAA will initiate a request through the Office of the Federal Coordinator for Meteorology (OFCM). The request for deployment support will then be sent to the 53rd Weather Reconnaissance Squadron (53 WRS) through HQ Air Force Reserve Command (AFRC). Deployments in advance of a U.S. land-threatening hurricane require a 36- to 48-hour notification. All requests will include specific information, regarding onloading base, accompanying technicians, desired pickup times, reimbursement funding, and other pertinent data.</u>

8.2.1. Tropical Prediction Center/National Hurricane Center (TPC/NHC). TPC/NHC forecasters will issue through the Tropical Cyclone Plan of the Day (TCPOD) an alert or outlook for drifting buoy deployment 48 hours prior to the planned deployment. Hard tasking for the deployment will be issued 14 hours prior to the event via the TCPOD.

8.2.2. Deployment Buoys. DOC may request the deployment of up to four drifting buoys between 185 and 333 km (100 and 180 nm) from the storm center, depending on the dynamics of the storm system. DOC will ensure the buoys and mission-related DOC personnel are available for pickup by AFRC aircraft. The specific DOC request for placement of the buoys will depend on several factors, including:

- Characteristics of the storm, including size, intensity, and velocity.
- Storm position relative to the coast and population centers.

8.2.3. Deployment Position. The final deployment position will be provided before the flight crew briefing. Two examples of possible buoy deployment patterns are shown in Figure 8-5.

8.3. <u>Communications</u>. Moored buoy and C-MAN data are transmitted via the Geostationary Operational Environmental Satellite (GOES) to the National Environmental Satellite, Data, and Information Service (NESDIS) and then are relayed to the NWS Telecommunications Gateway (NWSTG) for processing and dissemination. Moored buoy observations are formatted into the World Meteorological Organization (WMO) FM 13-IX SHIP code. The SHIP code is defined in Federal Meteorological Handbook No. 2, Surface Synoptic Codes. C-MAN measurements are formatted into C-MAN code, which is very similar to the WMO FM 12-IX SYNOP code. Code forms are shown in Table 8-3. The C-MAN code is contained in the C-MAN Users' Guide, which is available from NDBC. Drifting buoy data are sent through NOAA's polar-orbiting environmental satellites (POES) to the U.S. Argos Global Processing Center, Largo, MD. Service Argos processes and formats the data into the WMO FM 18 BUOY code defined in the WMO *Manual on Codes*, Volume I. The messages are then routed to the NWSTG for distribution.

	Table 8-1. Moore	ed buoy locations an	d configuration	S
SITE	STATION ID	LOCATION	HULL SIZE (m)	ANEMOMETER HEIGHT (m)
GULF OF MEXICO	42001	25.9°N 89.7°W	10	10
OULI OI MEAICO	42002	25.9°N 93.6°W	10	10
	42002	25.9°N 85.9°W	10	10
	42003	30.1 °N 88.8 °W	3	5
	42019	27.9°N 95.4°W	3	5
	42019	26.9°N 96.7°W		
			3	5
	42035	29.2°N 94.4°W	3	5
	42036	28.5°N 84.5°W	3	5
	42039 ¹	28.8°N 86.0°W	3	5
	42040 ¹	29.2°N 88.2°W	3	5
	42054	26.0 °N 87.7 °W	12	10
ATLANTIC OCEAN	41001	34.7°N 72.6°W	6	5
	41002	32.3°N 75.2°W	6	5
	41004	32.5°N 79.1°W	3	5
	41008	31.4°N 80.9°W	3	5
	41009 ¹	28.5°N 80.2°W	3	5
	41010^{1}	28.9°N 78.5°W	6	5
	44004	38.5°N 70.7°W	6	5
	44005	42.9°N 68.9°W	6	5
	44007	43.5°N 70.1°W	3	5
	44008	40.5°N 69.4°W	3	5
	44009	38.5°N 74.7°W	3	5
	44011	41.1°N 66.6°W	6	5
	44013	42.4°N 70.7°W	3	5
	44014 ¹	36.6°N 74.8°W	3	5
	44014	40.3°N 73.2°W	3	5
PACIFIC OCEAN	46002	42.5°N 130.3°W	6	5
(SOUTH OF 45°N)	46006	40.8°N 137.5°W	6	5
	46011	34.9°N 120.9°W	3	5
	46012	37.4°N 122.7°W	3	5
	46013	38.2°N 123.3°W	3	5
	46014	39.2°N 124.0°W	3	5
	46022	40.8°N 124.5°W	3	5
	46023 ¹	34.7°N 121.0°W	3	5
	46025	33.8°N 119.1°W	3	5
	46026	37.8°N 122.8°W	3	5
	46027	41.9°N 124.4°W	3	5
	46028	35.7°N 121.9°W	3	5
	46029	46.1°N 124.5°W	3	5
	46030	40.4°N 124.5°W	3	5
	46042	36.8°N 122.4°W	3	5
	46047	32.4°N 119.5°W	3	5
	46050	44.6°N 124.5°W	3	5
	46053	34.2°N 119.8°W	3	5
	46054 ¹	34.3°N 120.4°W	10	10
	46059	38.0°N 130.0°W	6	5
	46062 ¹	35.1°N 121.0°W	10	10
		34.3°N 120.7°W		5
	46063		6	
	51001	23.4°N 162.3°W	6	6
	51002	17.2°N 157.8°W	6	6
	51003	19.2°N 160.7°W	6	6
	51004	17.4°N 152.5°W	6	5
	51028 ¹	0.0°N 153.9°W	3	5

¹Temporary site established with other special funding.

SITE	STATION ID	LOCATION	STATION NAME
GULF OF MEXICO	BURL1	28.9°N 89.4°W	Southwest Pass, LA
OULI OF MEAICO	CDRF1 ¹	29.1 °N 83.0 °W	Cedar Key, FL
	CSBF1	29.7°N 85.4°W	Cape San Blas, FL
	DPIA1	30.3°N 88.1°W	Dauphin Island, AL
	DRYF1 ¹	24.6°N 82.9°W	Dry Tortugas, FL
	GDIL1	29.3°N 90.0°W	Grand Isle, LA
	KTNF1 ¹	29.8°N 83.6°W	Keaton Beach, FL
	LONF1 ¹	24.8°N 80.9°W	Long Key, FL
	PTAT2	24.8 N 80.9 W 27.8°N 97.1°W	Port Aransas, TX
	SRST2	29.7°N 94.1°W	Sabine, TX
	VENF1	27.1°N 82.4°W	Venice, FL
ATLANTIC OCEAN	ALSN6	40.5°N 73.8°W	Ambrose Light, NY
	BUZM3	41.4°N 71.0°W	Buzzards Bay, MA
	CHLV2	36.9°N 75.7°W	Chesapeake Light, VA
	CLKN7	34.6°N 76.5°W	Cape Lookout, NC
	DSLN7	35.2°N 75.3°W	Diamond Shoals, NC
	DUCN7	36.2°N 75.8°W	Duck Pier, NC
	FBIS1	32.7°N 79.9°W	Folly Island, SC
	FPSN7	33.5°N 77.6°W	Frying Pan Shoals, NC
	FWYF1 ¹	25.6°N 80.1°W	Fowey Rocks, FL
	IOSN3	43.0°N 70.6°W	Isle of Shoals, NH
	LKWF1	26.6°N 80.0°W	Lake Worth, FL
	MDRM1	44.0°N 68.1°W	Mt. Desert Rock, ME
	MISM1	43.8°N 68.9°W	Matinicus Rock, ME
	MLRF1	25.0°N 80.4°W	Molasses Reef, FL
	SANF1 ¹	24.5°N 81.9°W	Sand Key, FL
	SAUF1	29.9°N 81.3°W	St. Augustine, FL
	SMKF1	24.6°N 81.1°W	Sombrero Key, FL
	SPGF1	26.7°N 79.0°W	Settlement Point, GBI
	TPLM2	38.9°N 76.4°W	Thomas Point, MD
	11 1/1/12	50.7 11 70.4 11	
EASTERN PACIFIC	CARO3	43.3°N 124.4°W	Cape Arago, OR
OCEAN (SOUTH OF	NWPO3	44.6°N 124.1°W	Newport, OR
45°N)	PTAC1	39.0°N 123.7°W	Point Arena, CA
- 7	PTGC1	34.6°N 120.6°W	Point Arguello, CA

¹Temporary site established with other special funding. ²Station is expected to be moved offshore approximately 2 nm south of its present location by 6/1/01.

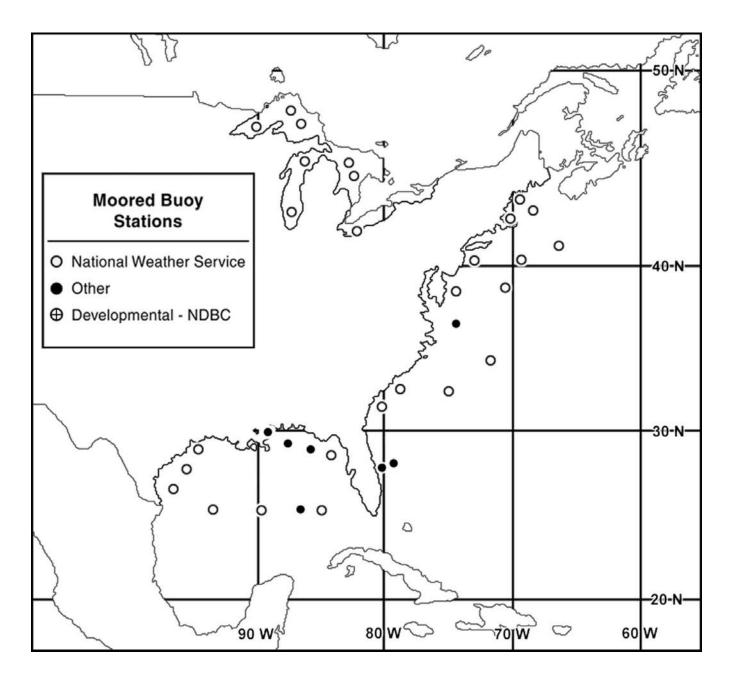


Figure 8-1. NDBC moored buoy locations in the Atlantic Ocean, the Gulf of Mexico, and the Great Lakes

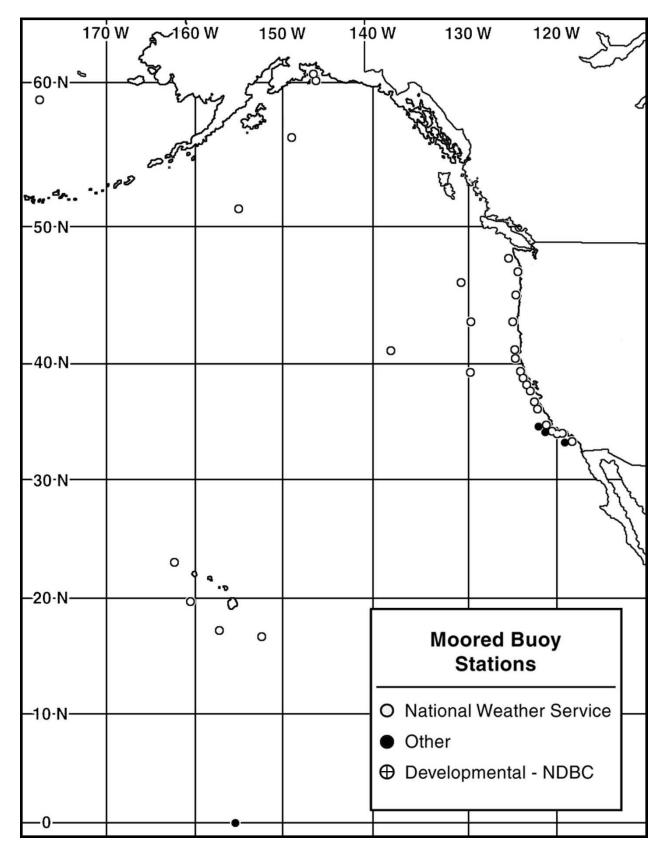


Figure 8-2. NDBC moored buoys in the Pacific Ocean

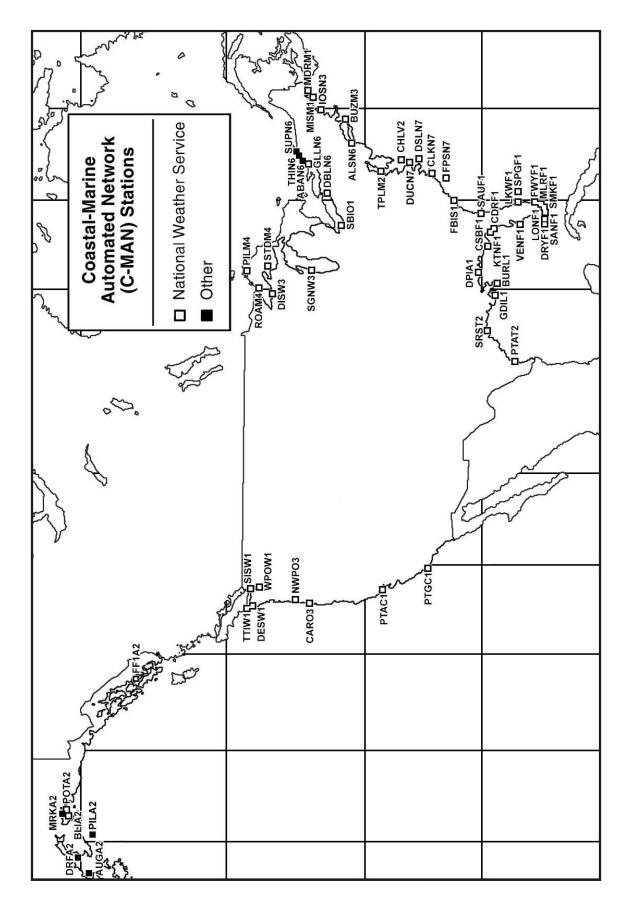


Figure 8-3. C-MAN stations in the coastal U.S.

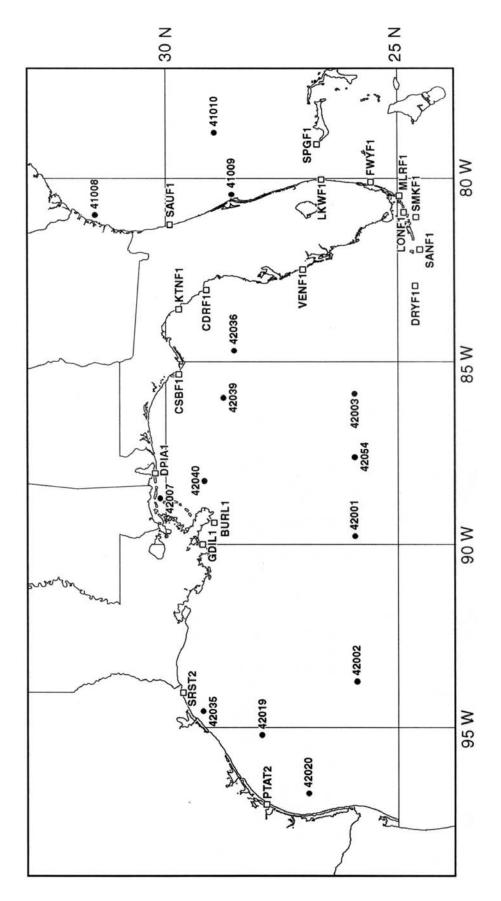


Figure 8-4. NDBC planned and current Gulf of Mexico moored buoy network

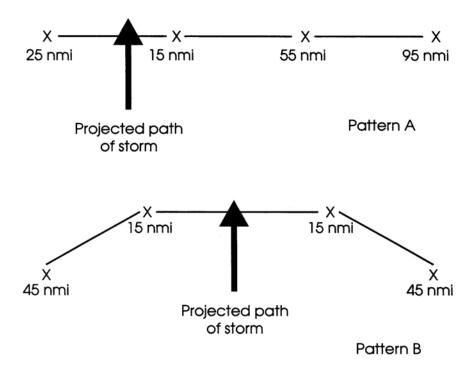


Figure 8-5. Drifting data buoy deployment patterns

FORM		CODE
REPORT OF SYNOPTIC SURFACE OBSERVATION FROM A SEA STATION (AUTOMATIC WEATHER STATION) $i_{\mu}i_{x}///$ /ddff $1s_{n}TTT (2s_{n}T_{d}T_{d}T_{d}) 3P_{0}P_{0}P_{0}P_{0}P_{0}P_{0}P_{0}P_{0}$		55 11fff 22fff (3GGgg 4ddf _m f _m) $G_cG_cg_cg_c d_1d_1d_1f_1f_1 f_1 d_6d_6d_6f_6f_6f_6) d_2d_2d_2f_2f_2f_2 d_3d_3d_3f_3f_3f_3$
U.S. NATIONAL (C-MAN LAND STAT MODIFIED FM 12-IX	FION) X 5a 22 33 44 55 (6	MAN YYGGi _w XXXn _t $i_R i_x hVV$ Nddff (00fff) $1s_n TTT 2s_n T_d T_d T_d 3P_0 P_0 P_0 4PPPP$ appp 6RRt _R 9GGgg 22// $0s_n T_w T_w T_w 1_{wa} P_{wa} P_{wa} H_{wa} H_{wa} 70H_{wa} H_{wa} H_{wa}$ 33 912ff (00fff) 44 $1P_{av} P_{av} P_{av}/$ 55 11fff 22fff (3GGgg) (4ddf _m f _m f _m) 46 $G_c G_c g_c g_c d_1 d_1 d_1 f_1 f_1 f_1 d_6 d_6 d_6 f_6 f_6) d_2 d_2 d_2 f_2 f_2 d_3 d_3 d_3 f_3 f_3 d_4 d_4 d_4 f_4 f_4 d_3 d_3 f_3 f_5 f_5$ (TIDE1111)
FM 18 BUOY REPORT OF A DRIFTING BUOY OBSERVATION	Section 1: Section 2: Section 3:	$ \begin{array}{l} ZZYY A_{1}b_{w}n_{b}n_{b}n_{b} \ YYMMJ \ GGggi_{w} \ Q_{c}L_{a}L_{a}L_{a}L_{a}L_{a} \ L_{0}L_{0}L_{0}L_{0}L_{0}L_{0}L_{0}U_{0} \ YYMMJ \\ \hline 6Q_{1}Q_{t}O_{d}/ \\ \hline \underline{111}Q_{d}Q_{x} \ 0ddff \ (\underline{1}s_{n}TTT) \ [(2s_{n}T_{d}T_{d}T_{d}) \ or \ (\underline{29}UUU)] \ (\underline{3}P_{o}P_{o}P_{o}P_{o}) \ (\underline{4}PPPP) \ (\underline{5}appp) \\ \hline \underline{222}Q_{d}Q_{x} \ (\underline{0}S_{n}T_{w}T_{w}T_{w}) \ (\underline{1}P_{wa}P_{wa}H_{wa}H_{wa}) \ (\underline{20}P_{wa}P_{wa}P_{wa}) \ (\underline{21}H_{wa}H_{wa}H_{wa}) \ \underline{333}Q_{d1}Q_{d2} \ (8887k_{2} \ 2z_{0}z_{0}z_{0} \ 3T_{0}T_{0}T_{0} \ 4S_{0}S_{0}S_{0}S \ \dots \ \dots \ 2z_{n}z_{n}z_{n}z_{n} \ 3T_{n}T_{n}T_{n}T_{n} \ 4S_{n}S_{n}S_{n}S_{n}) \ (66k_{o}9k_{3} \ 2z_{0}z_{0}z_{0} \ d_{0}d_{0}c_{0}c_{0}c_{0} \ \dots \ \dots \ 2z_{n}z_{n}z_{n}z_{n} \ d_{n}d_{n}c_{n}c_{n}c_{n}) \ \underline{444} \ (\underline{1}Q_{p}Q_{2}Q_{nw}Q_{4}) \ (\underline{2}Q_{n}Q_{1}/') \ [(Q_{c}L_{a}L_{a}L_{a}L_{a}L_{a}L_{0}L_{0}L_{0}L_{0}L_{0}L_{0}L_{0}L_{0$

 Table 8-3. Code forms for moored data buoys, C-MAN stations, and drifting buoys

CHAPTER 9

MARINE WEATHER BROADCASTS

9.1. <u>General</u>. The Department of Transportation's United States Coast Guard (USCG) broadcasts forecast products that include information on tropical cyclones issued by the National Hurricane Center and the Central Pacific Hurricane Center. The broadcast of these products supports the U.S. participation in the Global Maritime Distress and Safety System, which provides the communications support to the International Maritime Organization's (IMO) global search and rescue plan.

9.2. <u>Global Maritime Distress and Safety System (GMDSS)</u>. The goals of GMDSS are to provide more effective and efficient emergency and safety communications, and to disseminate maritime safety information to all ships on the world's oceans regardless of location or atmospheric conditions. These goals are defined in the International Convention for the Safety of Life at Sea (SOLAS) 1974. GMDSS is based upon a combination of satellite and terrestrial radio services and has changed international distress communications from being primarily ship-to-ship based to ship-to-shore (rescue coordination center) based. GMDSS provides for automatic distress alerting and locating, and requires ships to receive broadcasts of maritime safety information which could prevent a distress from happening in the first place. The NWS participates directly in the GMDSS by preparing weather forecasts and warnings for broadcast via two primary GMDSS systems--NAVTEX and Inmarsat-C SafetyNET.

9.2.1. NAVTEX. NAVTEX is an international, automated system for instantly distributing maritime navigational warnings, weather forecasts and warnings, search and rescue notices, and similar information to ships. It has been designated by the IMO as the primary means for transmitting coastal urgent marine safety information to ships worldwide. NAVTEX is broadcast from the 12 USCG stations. Coverage is reasonably continuous along the east, west, and Gulf coasts of the United States, as well as the area around Kodiak, Alaska, Guam, and Puerto Rico. Typical NAVTEX transmissions range from 200-400 nm.

9.2.2. SafetyNET. Satellite systems operated by the International Mobile Satellite Organization (Inmarsat) are an important element of the GMDSS. Inmarsat-C provides ship/shore, shore/ship, and ship/ship store-and-forward data and telex messaging; the capability for sending preformatted messages to a rescue coordination center; and the SafetyNET service. The Inmarsat-C SafetyNET service is a satellite-based worldwide maritime safety information broadcast service of high seas weather warnings, navigational warnings, radionavigation warnings, ice reports and warnings generated by USCG-conducted International Ice Patrol, and other information not provided by NAVTEX.

9.3. <u>Coastal Maritime Safety Broadcasts</u>. In addition to NAVTEX, the USCG and other government agencies broadcast maritime safety information, using a variety of different radio systems to ensure coverage of different ocean areas for which the United States has responsibility and to ensure all ships of every size and nationality can receive this vital safety information.

9.3.1. VHF Marine Radio. The USCG broadcasts nearshore and storm warnings of interest to the mariner on VHF channel 22A (157.1 MHZ) following an initial call on the distress, safety, and calling channel 16 (156.8 MHZ). Broadcasts are made from over 200 sites, covering the coastal areas of the U.S., including the Great Lakes, major inland waterways, Puerto Rico, Alaska, Hawaii, and Guam. All ships in U.S. waters over 20 meters in length are required to monitor VHF channel 16 and must have radios capable of tuning to the VHF simplex channel 22A. Typical coverage is 25 nm offshore.

9.3.2. Medium Frequency Radiotelephone (Voice). The USCG broadcasts offshore forecasts and storm warnings of interest to mariners on 2670 kHz, after first being announced on the distress, safety, and calling frequency 2182 kHz.

9.3.3. NOAA Weather Radio. The NOAA Weather Radio network continually broadcasts coastal and marine forecasts on frequencies near 162 MHZ. Recorded voice broadcasts are in the process of transitioning to voice synthesis. The network provides near-continuous coverage of the coastal U.S., Great Lakes, Hawaii, Guam, and the populated Alaska coastline. Typical coverage is 25 nm offshore.

9.4. <u>High Seas Broadcasts</u>. NWS high seas weather forecasts and warnings are also available on the following high frequency (HF) broadcasts.

9.4.1. HF Radiotelephone (Voice). Weather forecasts and warnings for the high seas are broadcast over scheduled HF radiotelephone channels from USCG communications stations using a very distinctive and recognizable computer-synthesized voice. Limited offshore forecasts are also available.

9.4.2. HF Radiofacsimile. The USCG broadcasts NWS high seas weather maps from five communications stations--Boston, MA (NMF); Point Reyes, CA (NMC); New Orleans, LA (NMG), Honolulu, HI (KVM-70) (a DOD station); and Kodiak, AK (NOJ). Limited satellite imagery, sea surface temperature maps, and text forecasts are also available.

9.4.3. HF Radiotelex (HF SITOR). High seas forecasts in text format, recognized by the GMDSS, are broadcast over scheduled GMDSS HF narrow-band direct printing channels from USCG communications stations. Limited offshore forecasts are also available.

9.4.4. WWV, WWVH HF Voice (Time Tick). Atlantic high seas warnings are broadcast at 7 and 8 minutes past the hour over WWV (Boulder, CO) on the following HF frequencies: 2.5,

5, 10, 15, and 20 MHZ; Pacific high seas warnings are broadcast at 9 minutes past the hour. Pacific high seas warnings are broadcast from 48-51 minutes past the hour over WWVH (Honolulu, HI) at 2.5, 5, 10, and 15 MHZ. These are the National Institute of Standards and Technology (NIST) standard time/frequency broadcasts.

9.5. <u>Additional Information</u>. Further information concerning these broadcasts, including schedules, frequencies, and links to products can be found at the following Internet web pages: www.nws.noaa.gov/om/marine/home.htm and www.navcen.uscg.mil/marcomms/marcomms.htm. In addition, NIMA Publication 117, *Radionavigation Aids*, contains detailed information on maritime safety information broadcasts within the U.S. and worldwide. This publication is available from the *Superintendent of Documents*; it can be ordered by calling *1-202-512-1800* or by visiting the Internet site at *http://bookstore.gpo.gov*.

CHAPTER 10

PUBLICITY

10.1. <u>News Media Releases</u>. News media releases, other than warnings and advisories, for the purpose of informing the public of the operational and research activities of the Departments of Commerce, Defense, and Transportation should reflect the joint effort of these agencies by giving due credit to the participation of other agencies.

10.2. <u>Distribution</u>. Copies of these releases should be forwarded to the following agencies:

- NOAA Office of Public Affairs Herbert C. Hoover Building 14th and Constitution Avenue, N.W. Washington, DC 20230
- Commander, Naval Meteorology and Oceanography Command 1100 Balch Boulevard Stennis Space Center, MS 39529-5005
- Hq Air Force Reserve Command (AFRC/PA) Robins AFB, GA 31093
- The Joint Chiefs of Staff (J3/JRC) Washington, DC 20318-3000
- Federal Aviation Administration (APA-310) 800 Independence Avenue, S.W. Washington, DC 20591
- Director, NOAA Aircraft Operations Center P.O. Box 6829 MacDill AFB, FL 33608-0829
- Federal Coordinator for Meteorology Suite 1500, 8455 Colesville Road Silver Spring, MD 20910

APPENDIX A

LOCAL NATIONAL WEATHER SERVICE (NWS) OFFICE PRODUCTS

A.1 <u>Hurricane/Typhoon Local Statements (HLS)</u>.

A.1.1 Times and Circumstances of Issuance (HLS). The HLS shall be issued by a NWS local office when its area of responsibility is affected by: (1) a tropical cyclone watch/warning, (2) evacuation orders, or (3) rumors that the local MIC feels should be countered by appropriate statements. These unnumbered products will be highly specific, designed to inform the media, local decision makers, and the public on present and anticipated storm effects in their county warning area (CWA) and adjacent coastal waters. An HLS shall also include those counties under an inland high wind watch/warning for hurricane force winds to help focus the threat for impacted inland counties. HLSs shall be issued at regular and frequent intervals, every 2 to 3 hours or more frequently as circumstances warrant when a tropical storm or hurricane is close to the coast. They localize detail to Tropical Cyclone Center's advisory releases and shall not conflict with or repeat advisory information that does not directly apply to the local office's CWA. Tornado, severe thunderstorm, and flash flood WARNINGS shall be issued independent of HLSs as stand-alone products. An HLS can take the place of severe weather, special weather, marine weather, coastal flood, and flash flood statements during storm situations. HLSs shall not be released immediately before an advisory unless information is coordinated with the appropriate Tropical Cyclone Center and--for watches or warnings--the valid initiation time is specified. HLSs do not need to immediately follow the issuance of a new hurricane advisory. Issuing them midway between advisories maintains a steady flow of information to the media and the public. Whenever a new advisory changes the potential impact on a local area, information needs to be distributed in a fresh HLS as soon as possible. HLSs should use tropical cyclone position estimates between advisories when appropriate. When tropical cyclones threaten the Samoas--American Samoa and Samoa--the two local offices shall coordinate with RSMC Nadi, CPHC, and with each other to determine the best integrated and internally consistent forecast of conditions expected in the area.

A.1.2 Format and Content. Format shall be standardized with "headlines by hazard" in accordance with instructions and examples in this appendix. Each section of the HLS shall be preceded by a content/topic header set off by three dots before and after each header. The order of information will be as consistent as possible. Information order can be prioritized and adjusted to focus on the greatest threat and most important information impacting the area. The "first" HLS should contain standard, generic preparedness information (board windows, fill vehicles with fuel, etc.) Before the first HLS, routine preparedness information about storing water, filling vehicles with gas, etc., will be released in public information statements (PNS). Information may be added to the end of the HLS describing where additional storm information can be found in supporting Center's TCP and TCM as well as PNSs and NOWs issued by the local office.

A.1.3 Relationship of HLSs to the NOW. The NOWcast (Short term Forecast) shall be a stand-alone product focused on conditions impacting the office's CWA for the next 0 to 6 hours. It will complement the HLS by providing critical storm information in the first eight lines.

A.1.4 Optional Use of Special Weather Statements for Probability of Tropical Cyclone Conditions (SPS). Special Weather Statements (SPS) are used to briefly describe tropical cyclone probabilities prior to HLS release. These statements are needed four times a day following the issuance of probabilities in the 0300, 0900, 1500, 2100 UTC hurricane or tropical storm advisories, or following the issuance of special advisories. The statement will refer to probabilities in the "totals" column instead of various time periods. The probability for your area should be included along with an explanation on how that probability compares to the surrounding coastal sections.

A.2 <u>Tornado, Severe Thunderstorm, and Flash Flood Warnings (TOR/SVR/FFW)</u>. Warnings shall be issued when conditions warrant.

Inland Hurricane Wind Watch/Warning (NPW). When a tropical cyclone is expected to A.3 remain at hurricane strength well inland, inland high wind watches and warnings for hurricane-force winds shall be issued. Inland high wind watches for hurricane-force winds normally will not be issued beyond the second period of the forecast. Wind fields from the Tropical Cyclone Forecast/Advisory of NHC will be used as guidance in the watch. Inland sections of coastal counties may be placed under inland high wind watches for hurricane-force winds versus using tropical cyclone watches when the effects of the tropical cyclone can be clearly described to the public. Coordination shall occur with all impacted offices and NHC before issuance. Watches will be highlighted in the appropriate forecasts and statements. Inland high wind warnings for hurricaneforce winds normally will not be issued beyond the first period of the forecast. Wind fields from the Tropical Cyclone Forecast/Advisory of NHC will be used as guidance in preparation of the warning. Inland sections of coastal counties may be placed under inland high wind warnings for hurricaneforce winds versus using tropical cyclone warnings when the effects of the tropical cyclone can be clearly described to the public and not lead to confusion. Coordination shall occur with surrounding local offices and NHC prior to issuance. Warnings will be highlighted in the appropriate forecasts and statements.

A.4 <u>Inland High Wind Watches and Warnings for Subtropical and Extratropical Storms</u>. Local NWS offices will issue inland high wind watches and warnings for hurricane-force winds when a subtropical/extratropical storm is expected to spread hurricane/typhoon force winds well

inland.

A.5 <u>Correction Procedures</u>. If, during a tropical situation, a NWS local office product needs correction, the reason for the correction shall be listed immediately after the header of the corrected product.

A.6 <u>Essential Contents of Hurricane Local Statements</u>.

...Headline...

Concise lead sentence or headline.

...Areas Affected...

Details of which counties, parishes, or cities are included in the HLS.

...Watches Warnings...

Watches and warnings in effect and counties or parishes to which they apply.

...Storm Information...

Present location, movement, and winds and expected time of onset of tropical storm/ hurricane/typhoon force winds. (The tropical cyclone forecast/advisory should be used as guidance.)

... Precautionary/Preparedness Actions...

Short-term precautionary actions and times they should be completed. This includes any evacuation recommendations contained in the advisory or stated by local authorities. Listing these actions is particularly important once a tropical cyclone watch or warning is announced.

...Storm Surge Flood and Storm Tide Impacts...

Storm surge and storm tide (storm surge plus astronomical tide) information, including times various heights are expected, present heights, and their locations. Storm surge information must agree with Tropical Cyclone Center forecasts as included in the advisories. Storm tide information should be included because local officials might not have access to tide tables. Storm tide forecasts should be referenced to appropriate datums understood by local authorities. For many portions of the coast, this would be mean sea level although some areas use mean lower low water instead.

...Tornado Impacts...

Any required statements on potential tornado and flood/flash flood threats, rip currents, beach erosion, high wind warnings inland, etc.

...Wind Impacts...

Present winds and expected time of onset of tropical-storm or hurricane- force winds. (The tropical cyclone forecast/advisory should be used as guidance.)

... Probability of Hurricane/Tropical Storm Conditions...

Information on probability of hurricane/typhoon/tropical storm conditions is optional.

...Next Update...

Time of next or final statement.

Routine HLSs may cease when the tropical cyclone is no longer a threat to an office's CWA.

All HLSs shall use a mass media standard text heading as illustrated in the following examples. Use the (Z) form of the Universal Generic Code.

A.7 <u>Product Examples</u>.

--EXAMPLE: HLS by Office Expecting a Direct Hit from a Major Hurricane--

XXXHLSXXX TTAA00 XXXX 232200 XXZ018>022-240100-

HURRICANE XXXXXX LOCAL STATEMENT NATIONAL WEATHER SERVICE XXXXXXX XXX PM EDT DAY MON Date Year

...EXTREMELY DANGEROUS HURRICANE XXXX TAKING AIM ON SOUTHEAST FLORIDA...

...Areas Affected...

THIS STATEMENT RECOMMENDS ACTIONS TO BE TAKEN BY RESIDENTS OF DADE...BROWARD...GLADES...HENDRY...AND COLLIER COUNTIES OF SOUTH FLORIDA IN PREPARATION FOR HURRICANE XXXXX.

....Watches Warnings...

A HURRICANE WARNING IS IN EFFECT FOR THE SOUTHEAST FLORIDA COAST AND KEYS INCLUDING DADE AND BROWARD COUNTIES. A HURRICANE WARNING IS ALSO IN EFFECT FOR LAKE OKEECHOBEE AND COLLIER COUNTY.

...Storm Information...

HURRICANE XXXXX REMAINS EXTREMELY STRONG WITH MAXIMUM WINDS OF 150 MPH. AT 5 PM EDT XXXXX WAS CENTERED 240 MILES EAST OF MIAMI AND MOVING TOWARD THE WEST AT 16 MPH. AT PRESENT XXXXXX IS COMPARABLE TO THE GREAT 1926 AND 1928 HURRICANES WHICH DEVASTATED SOUTHEAST FLORIDA.

...Precautionary Actions...

RESIDENTS IN THE HURRICANE WARNING AREA MUST TAKE IMMEDIATE ACTION TO PROTECT LIFE AND PROPERTY BEFORE NIGHTFALL. EMERGENCY MANAGEMENT AND OTHER LOCAL GOVERNMENT OFFICIALS IN DADE AND BROWARD COUNTIES HAVE ORDERED AN EMERGENCY EVACUATION OF AREAS PRONE TO FLOODING BY HURRICANE TIDES FROM A CATEGORY FOUR HURRICANE. COLLIER...GLADES...AND HENDRY COUNTY OFFICIALS WILL BE ISSUING SPECIFIC INSTRUCTIONS AND RECOMMENDED ACTIONS TO BE TAKEN. OFFICIALS OF THE FEDERAL EXECUTIVE BOARD ADVISE THAT ALL FEDERAL EMPLOYEES WITHOUT EMERGENCY RESPONSIBILITIES ARE EXCUSED FROM REPORTING FOR WORK UNTIL THIS EMERGENCY IS OVER. LISTEN TO LOCAL RADIO AND TV FOR INSTRUCTIONS AS TO WHEN TO RETURN TO WORK. MOBILE HOME RESIDENTS IN THESE COUNTIES AND THE COUNTIES OF DADE... COLLIER...AND BROWARD SHOULD FOLLOW THE ADVICE OF LOCAL GOVERNMENT OFFICIALS IF ORDERED TO EVACUATE. MANY OF THE DEATHS IN HURRICANES OCCUR IN MOBILE HOMES.

...Storm Surge and Tide Impacts...

THE THREAT OF COASTAL FLOODING WILL BE ON THE INCREASE THIS EVENING AS TIDAL STORM SURGES OF 7 TO 10 FEET ABOVE NORMAL SPREAD INLAND NEAR AND NORTH OF LANDFALL. TIDAL SURGE HEIGHTS MAY REACH 13 FEET ABOVE NORMAL IN BISCAYNE BAY. THE FLOODING OF LOW LYING COASTAL ROUTES IS IMMINENT.

...Wind Impacts...

TROPICAL STORM FORCE WINDS OF 40 TO 50 MPH WILL BEGIN POUNDING DADE AND BROWARD COUNTIES BY MIDNIGHT. HURRICANE CONDITIONS WILL AFFECT SOUTHEAST FLORIDA TOWARD DAYBREAK AND CONTINUE INTO THE MORNING HOURS AS XXXXXX MOVES INLAND AND LOSES SOME OF ITS INTENSITY. HIGH WINDS WILL SPREAD TO THE INTERIOR OF FLORIDA...IN SOME AREAS REACHING HURRICANE FORCE. HIGH WIND WARNINGS HAVE BEEN POSTED FOR THE INLAND COUNTIES OF GLADES AND HENDRY.

...Next Update...

THE NEXT SCHEDULED STATEMENT WILL BE ISSUED BY THE MIAMI FORECAST OFFICE OF THE NATIONAL WEATHER SERVICE AT 9 PM EDT. A RECORDING OF THE LATEST XXXXXX ADVISORY INFORMATION IS AVAILABLE BY CALLING...305-662-5702.

--EXAMPLE: Short Term Forecast (NOWcast)--

BHMNOWMOB TTAA00 KMOB 192130 SHORT TERM FORECAST NATIONAL WEATHER SERVICE MOBILE AL 430 PM CDT SAT AUG 19 1995

ALZ051>064-MSZ067-075-076-078-079-192330-

.NOW...

...HURRICANE GARY WILL MOVE ACROSS BALDWIN AND MOBILE COUNTIES BY 530 PM... SUSTAINED WINDS ABOVE 80 MPH WITH HIGHER GUSTS AND TORRENTIAL RAINFALL CAN BE EXPECTED AS THE RAINBAND MOVES ACROSS. THE RAINBAND SHOULD WEAKEN SLIGHTLY AS IT MOVES ACROSS CLARKE...WASHINGTON...AND GEORGE COUNTIES BY 6 PM. BUT PEOPLE IN THESE COUNTIES SHOULD EXPECT WIND GUSTS TO NEAR HURRICANE FORCE AND EXTREMELY HEAVY RAINFALL. &&

SCATTERED AREAS OF MODERATE TO HEAVY RAINFALL WILL CONTINUE ACROSS SOUTHERN ALABAMA AND MISSISSIPPI THROUGH 6 PM. BANDS OF STRONG STORMS WILL MOVE NORTHWESTWARD ACROSS THE AREA. EAST WINDS OF 30-40 MPH AND HEAVY RAIN WILL PERSIST WITH STRONGER WINDS AND HEAVIER RAINFALL NEAR THE RAINBANDS. TEMPERATURES ACROSS THE REGION WILL REMAIN IN THE 70S. \$\$

--EXAMPLE: Special Weather Statement--

BHMSPSPNS TTAA00 KBHM 261400 FLZ001>004-261600-

SPECIAL WEATHER STATEMENT NATIONAL WEATHER SERVICE PENSACOLA FL 1000 AM EDT THU AUG 26 1992

...HURRICANE PROBABILITIES ARE INCREASING ALONG THE NORTHWEST FLORIDA COAST...

HURRICANE OPHELIA...NOW 350 MILES SOUTHEAST OF NEW ORLEANS...IS MOVING SLOWLY NORTH AT 5 MILES AN HOUR. THE PROBABILITY OF OPHELIA STRIKING PENSACOLA HAS INCREASED TO 12 PERCENT. THE NORTHWEST FLORIDA COAST AND THE ALABAMA COAST HAVE PROBABILITIES IN THE 10 TO 12 PERCENT RANGE WITH LOWER PROBABILITIES FOR THE REST OF THE GULF COAST. ACCORDINGLY...THE PROBABILITIES SUGGEST THAT GREATEST ATTENTION SHOULD BE FOCUSED ON THE NORTHWEST FLORIDA AND ALABAMA COASTS.

A HURRICANE WATCH MAY BE ISSUED LATER TODAY FOR THE NORTHWEST COAST OF FLORIDA AND ADJACENT COUNTIES IN SOUTH ALABAMA. KEEP TUNED TO THIS STATION FOR FURTHER INFORMATION ON OPHELIA.

--EXAMPLE: Inland High Wind Watch--

CAENPWCAE TTAA00 KCAE 151430 SCZ001>050-162200-

INLAND HIGH WIND WATCH FOR HURRICANE FORCE WINDS NATIONAL WEATHER SERVICE COLUMBIA SC 1030 AM EDT WED JUL 15 1995

...AN INLAND HIGH WIND WATCH FOR HURRICANE FORCE WINDS IS IN EFFECT FOR SOUTH CAROLINA FOR LATE TONIGHT INTO THURSDAY...

HURRICANE JENNIFER IS HEADED FOR SOUTH CAROLINA. THE NATIONAL HURRICANE CENTER HAS INDICATED THAT JENNIFER COULD MAKE LANDFALL BETWEEN ON THE COAST OF SOUTH CAROLINA LATE TONIGHT. JENNIFER IS A CATEGORY 3 HURRICANE AND IS EXPECTED TO RETAIN WINDS OF HURRICANE FORCE WELL INLAND AS IT MOVES NORTHWEST ACROSS THE STATE TOWARD WESTERN NORTH CAROLINA.

IF JENNIFER CONTINUES AT ITS PRESENT STRENGTH, SUSTAINED HURRICANE WINDS WILL DEVELOP ALONG THE COAST AFTER MIDNIGHT TONIGHT WITH HURRICANE WINDS SPREADING INLAND AS FAR AS COLUMBIA BY EARLY THURSDAY MORNING. PRESENT INDICATIONS ARE THAT JENNIFER COULD STILL CONTAIN HURRICANE FORCE WINDS BY THE TIME IT REACHES THE NORTHWESTERN PORTIONS OF THE STATE MIDDAY THURSDAY.

THIS WATCH MEANS THAT CONDITIONS ARE FAVORABLE FOR JENNIFER TO SPREAD WINDS OF HURRICANE FORCE ACROSS INTERIOR SOUTH CAROLINA. IF YOU LIVE IN A MOBILE HOME OR A HOME THAT AFFORDS LITTLE PROTECTION FROM FLYING GLASS AND DEBRIS...DEVELOP OPTIONS FOR ALTERNATIVE SHELTER NOW.

--EXAMPLE: Inland High Wind Warning--

SATNPWHOU TTAA00 KHGX 101030

URGENT - WEATHER MESSAGE NATIONAL WEATHER SERVICE HOUSTON-GALVESTON TX 600 AM CDT FRI SEP 10 1995

HURRICANE FRED...LOCATED 60 MILES SOUTHEAST OF GALVESTON TX AT

6 AM CDT...IS MOVING TO THE NORTH NORTHWEST AT 10 MPH AND IS EXPECTED TO MAKE LANDFALL AROUND NOON CDT ON THE UPPER TEXAS COAST. FRED IS THEN FORECAST TO CONTINUE ON A NORTH NORTHWEST COURSE MOVING ACROSS HOUSTON AND REACHING THE SAN JACINTO NATIONAL FOREST BY LATE AFTERNOON. SUSTAINED WINDS OF 100 MPH WITH GUSTS TO 120 MPH SHOULD BEGIN SWEEPING ACROSS THE UPPER TEXAS COAST BY LATE MORNING.

TXZ177>179-197>199-210>212-102200-WALKER-SAN JACINTO-POLK-WASHINGTON-GRIMES-MONTGOMERY-COLORADO-AUSTIN-WALLER-

...INLAND HIGH WIND WARNING FOR HURRICANE FORCE WINDS...

WINDS ARE EXPECTED TO RAPIDLY INCREASE TO 50 TO 60 MPH BY 12 NOON AND 80 MPH WITH GUSTS TO 100 MPH BY MID AFTERNOON. 75 MPH WINDS WITH HIGHER GUSTS ARE LIKELY AS FAR INLAND AS HUNTSVILLE...NAVASOTA...AND LAKE LIVINGSTON BY LATE AFTERNOON.

BE PREPARED FOR NUMEROUS DOWNED TREES AND WIRES. DO NOT CROSS DOWNED WIRES...WHICH MAY STILL BE LIVE. \$\$

TXZ226-227-235-213-200-102200-WHARTON-FORT BEND-JACKSON-HARRIS-LIBERTY-

...INLAND HIGH WIND WARNING FOR HURRICANE FORCE WINDS...

WINDS FROM WHARTON TO HOUSTON AND LIBERTY ARE EXPECTED TO INCREASE TO 50 TO 60 MPH THIS MORNING AND 90 MPH WITH GUSTS TO NEAR 110 MPH BY MIDDAY...DECREASING TO 50 TO 60 MPH LATE THIS AFTERNOON.

FLYING DEBRIS WILL POSE A MAJOR THREAT TO ALL STRUCTURES IN THE WARNED AREA...ESPECIALLY GLASS FROM HIGH-RISE BUILDINGS IN DOWNTOWN HOUSTON. PEOPLE LIVING IN MOBILE HOMES AND THOSE CONCERNED ABOUT THE ABILITY OF THEIR HOMES TO WITHSTAND HURRICANE WINDS SHOULD MOVE TO A STRONG BUILDING OR SHELTER IMMEDIATELY. BE PREPARED FOR NUMEROUS DOWNED TREES AND WIRES. TAKE SHELTER IN SMALL INTERIOR ROOMS OR REINFORCED STRUCTURES.

\$\$

APPENDIX B

DEFINING POINTS FOR TROPICAL CYCLONE WATCHES/WARNINGS

La Pesca, MX	23.76°N 97.78°W	Steinhatchee River, FL	29.70°N 83.40°W
Rio San Fernando, MX	25.00°N 97.60°W	Suwanee River, FL	29.30°N 83.17°W
Brownsville, TX	25.00 11 77.00 11	Tampa Bay, FL	27.50 11 05.17 11
Brownsville, TX	25.95°N 97.16°W	Suwanee River, FL	29.30°N 83.17°W
Port Mansfield, TX	26.59°N 97.29°W	Yankeetown, FL	29.03°N 82.74°W
Baffin Bay, TX	27.29°N 97.37°W	Bayport, FL	28.54°N 82.65°W
Corpus Christi, TX		Anclote Key, FL	28.18°N 82.85°W
Baffin Bay, TX	27.29°N 97.37°W	Tarpon Springs, FL	28.15°N 82.77°W
Corpus Christi, TX	27.67°N 97.19°W	Anna Maria Island, FL	27.53°N 82.75°W
Port Aransas, TX	27.83°N 97.08°W	Longboat Key, FL	27.39°N 82.64°W
Port O'Connor, TX	28.40°N 96.39°W	Englewood, FL	26.94°N 82.38°W
Houston, TX		Boca Grande, FL	26.72°N 82.27°W
Port O'Connor, TX	28.40°N 96.39°W	Bonita Beach, FL	26.33°N 81.85°W
Matagorda, TX	28.63°N 95.93°W	<u>Miami, FL (Gulf)</u>	
Sargent, TX	28.75°N 95.60°W	Bonita Beach, FL	26.33°N 81.85°W
Freeport, TX	28.93°N 95.33°W	Chokoloskee, FL	25.80°N 81.36°W
San Luis Pass, TX	29.08°N 95.13°W	East Cape Sable, FL	25.15°N 81.08°W
High Island, TX	29.57°N 94.39°W	Flamingo, FL	25.14°N 80.93°W
Lake Charles, LA		Key West, FL (Gulf)	
High Island, TX	29.57°N 94.39°W	Flamingo, FL	25.14°N 80.93°W
Sabine Pass, TX	29.71°N 93.85°W	Dry Tortugas, FL	24.66°N 82.86°W
Cameron, LA	29.80°N 93.30°W	Key West, FL	24.55°N 81.81°W
Intracoastal City, LA	29.62°N 92.04°W	Seven Mile Bridge, FL	24.70°N 81.15°W
Morgan City, LA	29.49°N 91.29°W	Craig Key, FL	24.83°N 80.77°W
<u>New Orleans, LA</u>		Pigeon Key, FL	25.06°N 80.51°W
Morgan City, LA	29.49°N 91.29°W	Key Largo, FL	25.09°N 80.44°W
Grand Isle, LA	29.25°N 89.96°W	Ocean Reef, FL	25.32°N 80.26°W
Mouth of Mississippi		<u>Miami, FL (Atlantic)</u>	
River, LA	29.12°N 89.11°W	Ocean Reef, FL	25.32°N 80.26°W
Mouth of Pearl		Florida City, FL	25.45°N 80.33°W
River, LA	30.15°N 89.60°W	Golden Beach, FL	25.97°N 80.12°W
Pascagoula, MS	30.37°N 88.55°W	Hallandale, FL	25.99°N 80.13°W
Mobile, AL		Deerfield Beach, FL	26.32°N 80.10°W
Pascagoula, MS	30.37°N 88.55°W	Boca Raton, FL	26.36°N 80.07°W
Alabama-Florida Border		Jupiter Inlet, FL	26.95°N 80.07°W
Fort Walton Beach, FL	30.41°N 86.62°W	<u>Melbourne, FL</u>	
Destin, FL	30.39°N 86.50°W	Jupiter Inlet, FL	26.95°N 80.07°W
<u>Tallahassee, FL</u>		Stuart, FL	27.21°N 80.18°W
Destin, FL	30.39°N 86.50°W	Fort Pierce, FL	27.46°N 80.30°W
Panama City, FL	30.12°N 85.70°W	Vero Beach, FL	27.66°N 80.37°W
Indian Pass, FL	29.68°N 85.27°W	Sebastian Inlet, FL	27.84°N 80.43°W
Apalachicola, FL	29.73°N 84.99°W	Cocoa Beach, FL	28.32°N 80.61°W
Ochlockonee River, FL	29.95°N 84.40°W	Titusville, FL	28.64°N 80.63°W
St. Marks, FL	30.11°N 84.21°W	New Smyrna Beach, FL	29.03°N 80.89°W
Aucilla River, FL	30.05°N 83.92°W	Flagler Beach, FL	29.47°N 81.13°W

Jacksonville, FL	
Flagler Beach, FL	29.47°N 81.13°W
St. Augustine, FL	29.89°N 81.31°W
Fernandina Beach, FL	30.66°N 81.45°W
Brunswick, GA	31.15°N 81.38°W
Brunswick (Altamaha	
Sound), GA	31.30°N 81.29°W
Charleston, SC	
Brunswick (Altamaha	
Sound), GA	31.30°N 81.29°W
Savannah River, GA	32.04°N 80.86°W
Edisto Beach, SC	32.40°N 80.33°W
South Santee River, SC	33.12°N 79.27°W
Wilmington, NC	
South Santee River, SC	33.12°N 79.27°W
Murrells Inlet, SC	33.56°N 79.00°W
Little River Inlet, SC	33.85°N 78.55°W
Cape Fear, NC	33.87°N 77.94°W
Surf City, NC	34.44°N 77.50°W
Morehead City, NC	
Surf City, NC	34.44°N 77.50°W
New River Inlet, NC	34.32°N 77.20°W
Bogue Inlet, NC	34.39°N 77.06°W
Cape Lookout, NC	34.58°N 76.55°W
Ocracoke Inlet, NC	35.06°N 76.00°W
Cape Hatteras, NC	35.22°N 75.52°W
Oregon Inlet, NC	35.76°N 75.50°W
(The inclusion of Pamlic	o and Albemarle
Sounds should be on a ca	se-by-case basis).
Currituck Beach	
Light, NC	36.38°N 75.83°W
Wakefield, VA	
Currituck Beach	
Light, NC	36.38°N 75.83°W
NC/VA State Line	36.55°N 75.87°W
Cape Charles Light, VA	
Parramore Island, VA	37.53°N 75.63°W
Chincoteague, VA	37.93°N 75.32°W
Chesapeake Bay, New Po	oint
Comfort, VA	37.30°N 76.28°W
Chesapeake Bay,	
Windmill Point,VA	37.61°N 76.28°W
Chesapeake Bay,	
Smith Point, VA	37.89°N 77.07°W
<u>Sterling, VA</u>	
Chesapeake Bay,	
Smith Point, VA	37.89°N 77.07°W
Tidal Potomac,	
Cobb Island, MD	38.26°N 76.84°W

Tidal Potomac,		
Indian Head, MD	38.61°N	77.15°W
Tidal Potomac,		
Key Bridge, MD	38.89 N	77.07 °W
Chesapeake Bay,		
Drum Point, MD	39.33°N	76.42°W
Chesapeake Bay,		
North Beach, MD	38.70°N	76.53°W
Chesapeake Bay,		
Sandy Point, MD	39.02°N	76.40°W
Chesapeake Bay,	57.02 10	/0.10 11
Pooles Island, MD	39 29°N	76.27°W
Mt. Holly, NJ	57.27 10	/0.2/ //
Cape Henlopen, DE	38 80 °N	75.09 °W
Cape May, NJ		74.90 W
Great Egg Inlet, NJ		74.54 °W
Little Egg Inlet, NJ		74.31 W
Manasquan Inlet, NJ		74.03 W
Delaware Bay north/sout		/ 1100 //
Slaughter Beach, DE to		75.30 °W
East Point, NJ		75.02 W
Sandy Hook, NJ		74.00 W
<u>New York City, NY</u>	10.10 11	,
Sandy Hook, NJ	40 46 °N	74.00 °W
Fire Island Inlet, LI, NY		73.30°W
Moriches Inlet, LI, NY		72.75°W
Montauk Point, LI, NY		71.86°W
Port Jefferson Harbor,	11.07 10	/1.00 11
LI, NY	40 95°N	73.08°W
New Haven, CT		72.91°W
Watch Hill, RI		71.86°W
Boston, MA		/ 1.00
Watch Hill, RI	41.31°N	71.86°W
Point Judith, RI		71.49°W
Westport, MA		71.20°W
Woods Hole, MA		70.69°W
Chatham, MA		69.95°W
Plymouth, MA		70.65°W
Gloucester, MA		70.66°W
Merrimack River, MA		70.82°W
Portland, ME	12:01 10	/0.02 11
Merrimack River, MA	42.84°N	70.82°W
Portsmouth, NH		70.70°W
Portland, ME		70.20°W
Rockland, ME		69.10°W
Stonington, ME		68.67°W
<u>Caribou, ME</u>		20.07 11
Stonington, ME	44 16°N	68.67°W
Bar Harbor, ME		68.20°W
Eastport, ME		67.00°W
Lusiport, ML	r7.74 IN	07.00 ₩

APPENDIX C

JOINT TYPHOON WARNING CENTER (JTWC) BULLETINS

Below are the abbreviated communications headers and titles for the products for which JTWC is responsible. A brief description of each product, to include scheduled transmission times, is available in USCINCPACINST 3140.1 (series)–JTWC's governing instruction.

ABIO 10 PGTW	Significant Weather Advisory, Indian Ocean
ABPW 10 PGTW	Significant Weather Advisory, Western Pacific Ocean
WTPN 21-26 PGTW	Tropical Cyclone Formation Alert, Northwest Pacific Ocean
WTPN 31-36 PGTW	Tropical Cyclone Warning, Northwest Pacific Ocean
WDPN 31-36 PGTW	Prognostic Reasoning Bulletin, Northwest Pacific Ocean
WTIO 21-25 PGTW	Tropical Cyclone Formation Alert, North Indian Ocean
WTIO 31-35 PGTW	Tropical Cyclone Warning, North Indian Ocean
WTPS 21-25 PGTW	Tropical Cyclone Formation Alert, Southwest Pacific Ocean
WTPS 31-35 PGTW	Tropical Cyclone Warning, Southwest Pacific Ocean
WTXS 21-26 PGTW	Tropical Cyclone Formation Alert, South Indian Ocean
WTXS 31-36 PGTW	Tropical Cyclone Warning, South Indian Ocean
WTPN 21-25 PHNC	Tropical Cyclone Formation Alert, Northeast Pacific Ocean
WTPN 31-35 PHNC	Tropical Cyclone Warning, Northeast Pacific Ocean
FKPN 31-35 PHNC	Prognostic Reasoning Bulletin, Northeast Pacific Ocean
WTPS 21-25 PHNC	Tropical Cyclone Formation Alert, Southeast Pacific Ocean
WTPS 31-35 PHNC	Tropical Cyclone Warning, Southeast Pacific Ocean

C-1

APPENDIX D

FORMAT FOR NHOP/NWSOP FLIGHT INFORMATION FOR INTERNATIONAL AND DOMESTIC NOTAM ISSUANCE

Flight information shall be sent to the NOTAM office *via facsimile* for dissemination as an International and Domestic NOTAM in the following format (Note: The request is made for a domestic NOTAM which will then automatically makes its way into the international NOTAM system):

Header Request a Domestic NOTAM be Issued

- A. Affected Center(s). This field will include all affected ARTCCs in 3-letter identifier format; e.g., ZNY, ZOA, ZAN. Synoptic track flights will probably utilize more than one ARTCC, and any adjacent ARTCC should be included when the flight track is within 100 miles of the adjacent center's airspace. Flights that are flying in the storm environment will utilize the ARTCC whose airspace is mostly affected.
- B. Start Time (YYMMDDZZZZ). For example, 0006011600. This time would correspond to the entry time on a reconnaissance track or time at the storm fix latitude/longitude.
- C. Ending Time (YYMMDDZZZZ). This would be the completion time of reconnaissance track or the time exiting the storm environment.
- E.* Text. This field is free form and should include the following information: route of flight for the <u>mission portion</u> (latitude/longitude, fixes, airways), type of activity (laser, dropsonde, etc.), frequency/location of deployment, broadcast frequencies, any other pertinent information that may concern other flights. *Include a unit/agency phone number and point of contact for possible questions*.
- F. Lower Altitude (during mission). Use "Surface" since the dropsonde is the "reason" for the NOTAM as much or more so than the aircraft altitude.
- G. Upper Altitude (during mission). For example, FL450.

If only one altitude is to be used, then F and G may be combined. If altitude is going to vary throughout the mission, utilize "see text" and the information can be inserted there and the altitudes may be explained in field E.

* Note that there is no paragraph "D". It is reserved for FAA use.

NOTES:

- 1. Only ICAO approved contractions may be used.
- 2. Using this format will help ensure timely and accurate information dissemination.

APPENDIX E

SAFFIR-SIMPSON HURRICANE SCALE

<u>Saffir/Simpson Hurricane Scale (SSHS)</u>. A scale ranging from one to five based on the hurricane's present intensity. This can be used to give an estimate of the potential property damage and flooding expected along the coast from a hurricane. This scale may be used in public hurricane releases although the SSHS may not be applicable for all geographical areas; e.g., Hawaii and Guam. In practice, sustained surface wind speed (1-minute average) is the parameter that determines the category since storm surge is strongly dependent on the slope of the continental shelf.

- <u>ONE</u>. <u>Winds 74-95 mph (64-82 kts)</u>. No real damage to building structures. Damage primarily to unanchored mobile homes, shrubbery, and trees. Also, some coastal flooding and minor pier damage.
- <u>TWO</u>. <u>Winds 96-110 mph (83-95 kts)</u>. Some roofing material, door, and window damage of buildings. Considerable damage to vegetation and mobile homes. Flooding damages piers, and small craft in unprotected anchorages break moorings.
- <u>THREE</u>. <u>Winds 111-130 mph (96-113 kts)</u>. Some structural damage to small residences and utility buildings with a minor amount of curtainwall failures. Mobile homes are destroyed. Flooding near the coast destroys smaller structures with larger structures damaged by floating debris. Terrain may be flooded well inland.
- <u>FOUR</u>. <u>Winds 131-155 mph (114-135 kts)</u>. More extensive curtainwall failures with some complete roof structure failure on small residences. Major erosion of beach areas. Terrain may be flooded well inland.
- FIVE. Winds greater than 155 mph (>135 kts). Complete roof failure on many residences and industrial buildings. Some complete building failures with small utility buildings blown over or away. Flooding causes major damage to lower floors of all structures near the shoreline. Massive evacuation of residential areas may be required.

Note 1: A "major" hurricane is one that is classified as a Category 3 or higher.

APPENDIX F

OFFICIAL INTERAGENCY AGREEMENTS

The following enclosures are Memorandum of Agreement (MOA) between the Air Force Reserve Command (AFRC) and the National Oceanic and Atmospheric Administration (NOAA), October 12, 2000, and a Letter of Agreement between the AFRC and NOAA Air Operations Center (AOC), August 3, 1993. The purpose of these agreements is to establish policies, principles, and procedures under which the AFRC and NOAA provide aircraft weather reconnaissance and surveillance in support of NOAA's tropical cylone forecast, warning, and research missions.

MEMORANDUM OF AGREEMENT

BETWEEN

THE UNITED STATES AIR FORCE RESERVE COMMAND

AND

THE NATIONAL OCEANIC AND ATMOSPHERIC ADMINISTRATION

PURPOSE: The National Oceanic and Atmospheric Administration (NOAA), an agency of the Department of Commerce, does not have the capability to fully support all operational requirements in support of tropical cyclone and winter storm aerial reconnaissance. This memorandum of agreement establishes policies, principles, and procedures under which the Air Force Reserve Command (AFRC) will provide aircraft weather reconnaissance support to NOAA. NOAA and AFRC enters into this agreement pursuant to its authority under 15 U.S.C. 313.

1. REFERENCES:

- a. National Hurricane Operations Plan (NHOP)
- b. National Winter Storms Operations Plan (NWSOP)
- c. Department of Defense Appropriations Act, 2000
- <u>BACKGROUND</u>: The Air Force Reserve Command (AFRC) maintains 10 WC-130s to meet the Department of Commerce (DOC) aircraft reconnaissance requirements. AFRC will conduct up to five (5) sorties per day in support of NHOP requirements and up to two (2) sorties per day in support of NWSOP requirements. The Department of Defense (DOD), through AFRC, will bear all costs directly attributed to providing aircraft weather reconnaissance support. Support will be limited to the number of AFRC congressionally funded aircraft flying hours per year.
 - a. Total flying hours used to support the weather reconnaissance mission are set annually in the DOD Appropriations Act. The 53rd Weather Reconnaissance Squadron (53 WRS) manages the flying hour program.
 - b. The operational area for AFRC weather reconnaissance includes the Atlantic Ocean, Gulf of Mexico, the Caribbean Sea, and the North Pacific Ocean east of the international date line, as outlined in the NHOP and the NWSOP.
 - c. The 53 WRS will be capable of operating from two (2) deployed locations, as well as from home station, simultaneously, supporting a maximum of five tropical cyclone

sorties per day or two winter storm sorties per day.

3. <u>IMPLEMENTATION</u>: Implementation details are contained in "GENERAL PROVISIONS."

4. GENERAL PROVISIONS:

- a. AFRC agrees:
 - 1) Within the limits of military capability, to meet NOAA's requirements for aerial weather reconnaissance in accordance with the NHOP and NWSOP.
 - 2) To provide at the Tropical Prediction Center/National Hurricane Center (TPC/NHC) the staff and equipment required to support the mission of the Chief, Aerial Reconnaissance Coordination, All Hurricanes (CARCAH). CARCAH provides 24-hour telecon/aircraft SATCOM operational interface between NOAA/TPC/NHC and AFRC/53WRS for NHOP and NWSOP taskings. CARCAH is a subunit of and reports directly to the 53WRS.
- b. NOAA agrees to promptly notify AFRC/53WRS of the requirements for tropical cyclone or winter storm mission taskings in accordance with the NHOP and the NWSOP. Tropical cyclone missions will be tasked by the Director, TPC/NHC. Winter storm missions will be tasked by the Director, National Centers for Environmental Prediction.
- c. AFRC recognizes the obligation to support winter storm operations and associated research projects as delineated by the DOD Appropriations Act and the NWSOP. Support to research projects will be contingent upon aircraft availability.
- 5. <u>MOBILIZATION</u>: In times of national emergency or war, some or all AFRC/53WRS reconnaissance resources may not be available to fulfill DOC/NOAA needs.
- 6. <u>EFFECTIVE AND TERMINATION DATES</u>: This memorandum will become effective on the date signed by the last approving official. The parties will review this memorandum of agreement at least once every three years to determine whether it should be revised, amended, or cancelled. Amendments or revisions to this agreement require the mutual consents of the parties.

7. <u>COORDINATION</u>:

The agency contacts for coordination of the activities under this MOU are:

AOC: CAPT Robert W. Maxson, NOAA, Aircraft Operations Center, DOC, MacDill AFB, Florida; phone: (813) 828-3310 ext. 3001; fax: (813) 828-3266 E-mail Bob.W.Maxson@NOAA.gov

Ms. Julie Robertson, (813) 828-3310 ext. 3010; fax: (813) 828-8923 E-mail Julie.A.Robertson@NOAA.gov

AFRC:

HQ AFRC/DOOX DSN 497-1161; Commercial (228)327-1161

403 WG/XPL SSgt Clarence Hester Jr., Logistics Plans Manager Keesler AFB, MS DSN 597-3521; Commercial (228) 377-3521 Fax DSN 597-4624; Commercial (228) 377-3521 Email: Clarence.Hester@keesler.af.mil

53 WRS Lt Col Dennis L. Price, Director of Operation 817 H Street, Keesler AFB, MS 39534 DSN 597-8510; Commercial (228) 377-8510 Fax DSN 597-1923; Commercial (228) 337-1923 Email: Dennis.Price@keesler.af.mil

8. RESOLUTION OF DISAGREEMENTS

Nothing herein is intended to conflict with current DOC or the NOAA Aircraft Operations Center directives. If the terms of this agreement are inconsistent with existing directives of either of the agencies entering into this agreement, then those portions of this agreement which are determined to be inconsistent shall be invalid, but the remaining terms and conditions not affected by the inconsistency shall remain in full force and effect. At the first opportunity for review of the agreement, all necessary changes will be accomplished either by an amendment to this agreement or by entering into a new agreement, whichever is deemed expedient to the interest of both parties.

Should disagreement arise on the interpretation of the provisions of this agreement, or amendments and/or revisions thereto, that cannot be resolved at the operating level, the area(s) of disagreement shall be stated in writing by each party and presented to the other party for consideration. If agreement on interpretation is not reached within thirty (30) days, the parties shall forward the written presentation of the disagreement to respective higher officials for appropriate resolution.

FOR THE UNITED STATES AIR FORCE RESERVE COMMAND

Date: 200 2000

FOR THE NATIONAL OCEANIC AND ATMOSPHERIC ADMINISTRATION

RWM.5X5m Capt NOAA Date: 10/12/2000

DEPARTMENT OF THE AIR FORCE HEADQUARTERS 403d AIRLIFT WING (AFRES) KEESLER AIR FORCE BASE MISSISSIPPI 39534-5000

LETTER OF AGREEMENT

1. <u>PURPOSE</u>: This Letter of Agreement (LOA) establishes procedures whereby 815th Weather Squadron (815WS) and/or National Oceanic and Atmospheric Administration (NOAA) aircraft can operate within the same general airspace while conducting weather reconnaissance or weather research in a real or suspected tropical disturbance.

2. DEFINITIONS (for purposes of this LOA):

a. WEATHER RECONNAISSANCE and WEATHER RESEARCH will be considered synonymous terms during missions for the purpose of entering airspace defined below as an AREA OF INTEREST.

b. PARTICIPATING AIRCRAFT - those aircraft which operate under the parameters established by the National Hurricane Operations Plan (NHOP). NOAA aircraft will use the callsign "NOAA" such as "NOAA 42" and 815WS aircraft will use the callsign "TEAL" such as "TEAL 14."

c. CONTROLLING AGENCY - Air Traffic Control (ATC) facility issuing clearances to participating aircraft.

d. CARCAH - Chief, Aerial Reconnaissance Coordination, All Hurricanes.

e. AREA OF INTEREST - An area defined by latitude and longitude coordinates as a center point to include all airspace within a 250 nautical mile radius around that point and extending from the surface to 24,000 feet (AGL). Center coordinates are published by CARCAH in the TROPICAL CYCLONE PLAN OF THE DAY (TCPOD), item "E".

f. ALTITUDE CONFLICT - A flight condition during which participating aircraft operate within an AREA OF INTEREST within 2,000 feet (vertical separation) of each other.

g. QUADRANT OF OPERATIONS - Geographic area within the AREA OF INTEREST defined as Northeast, Southeast, Southwest or Northwest from the center coordinates. One-fourth of the AREA OF INTEREST.

3. RESPONSIBILITIES AND PROCEDURES:

a. The 815WS and/or NOAA will be tasked to fly a particular mission by CARCAH, or if not tasked, will advise CARCAH of intent to operate within the AREA OF INTEREST. Such advice should be given CARCAH at least twelve (12) hours before intended take-off and in no case less than three (3) hours before intended takeoff. Such advice shall include number of aircraft scheduled to fly, callsigns, scheduled takeoff times, estimated arrival time in the AREA OF INTEREST, altitudes to be flown, and estimated departure time from the AREA. b. CARCAH will determine if a potential ALTITUDE CONFLICT exists and will advise the 815 WS and NOAA Operations centers and any airborne PARTICI-PATING AIRCRAFT of the altitudes to be flown. PARTICIPATING AIRCRAFT will comply with the provisions of paragraphs 3d and 3e of this LOA to insure safe altitude separation.

c. CARCAH will advise the 815WS and NOAA operations centers whenever more than one PARTICIPATING AIRCRAFT will be in the AREA OF INTEREST at one time. Respective operations centers will advise the affected air crews. If notification by CARCAH occurs less than one hour before takeoff, CARCAH will advise the affected crew(s) by any means available.

d. PARTICIPATING AIRCRAFT crews will comply with the NHOP Chapter 5, AIRCRAFT RECONNAISSANCE. When advised that another PARTICIPATING AIRCRAFT will be operating within the same AREA OF INTEREST, crews will follow procedures in paragraph 5.9.3, AIR-TO-AIR COMMUNICATIONS.

e. PARTICIPATING AIRCRAFT crews will set 29.92 (inches hg) in at least one pressure altimeter. When contact is made with other PARTICIPATING AIR-CRAFT, crews will confirm other aircraft's <u>pressure altitude</u> and geographic position as well as planned QUADRANT OF OPERATIONS and <u>true</u> heading. Crews will not deviate from the briefed QUADRANT and will not fly within 2,000 feet (vertical) of other participants without the concurrence of other PARTICIPAT-ING AIRCRAFT.

f. PARTICIPATING AIRCRAFT experiencing loss of all radio communications will follow standard "LOST COMM" procedures.

4. <u>EFFECTIVE AND TERMINATION DATES</u>: This LOA is effective at 2359 (ZULU) on the date signed by the last approving official and will remain in effect until terminated in writing by either party. Changes to this LOA must be agreed to in writing by both parties.

FOR THE 403d AIRLIFT WING

JOE L. CAMPBELL, Brig Gen, USAFR

JOE/L. CAMPBELL, Brig Gen, USAF

Date 2.9 Jul 23

FOR THE NATIONAL OCEANIC AND ATMOSPHERIC ADMINISTRATION, AIRCRAFT OPERATIONS CENTER

NRIC F.D. MORAN, RADH, NOAA

Director

Date 3 Aug 93

1 Atch Distribution List

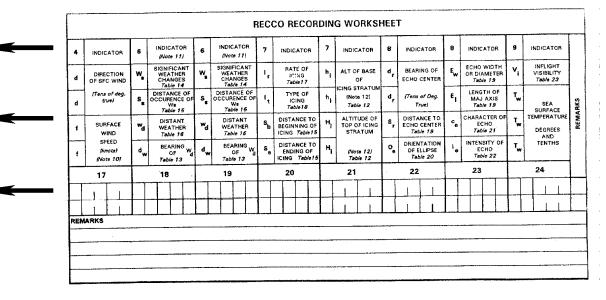
APPENDIX G

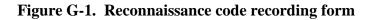
RECCO, HDOB, MINOB, AND TEMP DROP

CODES, TABLES, AND REGULATIONS

DAT	E				ORG	ANIZA	TION				MISSION	DEN	VTIFI	ER						
æ	9		G		1	Y	DAY OF WEEK SUN-1	L	LONGITUDE	h,	PRESSURE		d	WIND DIRECTION AT FLIGHT	т	TEMPERATURE WHOLE O	1	1	NDICATOR	
NUMBER	x	RECCO	G G	TIMI OF OBSERV		٩	OCTANT Table 3	L	DEGREES AND	ha	OF AIRCRAFT REPORTED TO THE		d	LEVEL (Tens of deg. true.)	т	(Note 6)	J	1	INDEX TO MHH Table 9	
-	x	SPECIFYING TYPE OF OBSERVATION	g	(Hours . Minut	os)	L,	LATITUDE	Ľ	TENTHS	ha	NEAREST		f	WIND	Td	DEW POINT D WHOLE C	н		OPOTENTIAL HEIGHT/	:
NOL	x	Table 1	9	(GM	ח	La	DEGREES	8	TURBULENCE Table 4	ďt	TYPE OF WIND Table 6		1	AT FLIGHT LEVEL	т _d	(Note 6)	н		D-VALUE OR SLP PER INDEX j	_
OBSERVATION	9		۱ d	DEW PO INDICA Table	TOR	La	TENTHS	fc	FLIGHT COND Table 3 (Note 5)	da	METHOD OF OBTAINING WIND Table		1	(Knots)	w	PRESENT WEATHER (Note 7 Table 8	н]	(Note 8)	· ·
880		1		2			3		4		5			6		7			8	1
			1		Τ			Г ₁		1										
				11			11			1			1							
REN	ARK	S																		
																		·		

]
IEM	ARKS	<u> </u>		L	A		1h		•	·							1
			<u> </u>		11												
T		\mathbf{h}		1		1 1				1 1			\square	1 1	tT		·····
	9	+	7ai 10	ble 12	┢─	Table 12		12		13		14		15		16	
N,	(Note 9) Table 10	F.		ro P	H,	тор	H,	TOP	N.	(Note 9) Table 10	Ht	TOP Table 12	H,	Top Table 12	H	Table 12	
N	OF CLOUDS	H,	1 .	ITUDE OF	Ht	OF	H,	ALTITUDE OF	N _s	CLOUDS	H,	ALTITUDE OF	H,	OF	H,	ALTITUDE OF TOP	
N _s	AMOUNT	h,		de 12	h.	Table 12	h _s	Table 12	Ν.	AMOUNT	h,	Table 12	h,	Table 12	h.	Table 12	-
* _n	NR OF CLOUD LAYERS (Note 9)	h,	\$ '	ITUDE OF ASE	h _s	ALTITUDE OF BASE	h _s	ALTITUDE OF BASE	ĸ	NR OF CLOUD LAYERS (Note 9)	h _e	ALTITUDE OF BASE	ħ.	ALTITUDE OF BASE	h,	ALTITUDE OF BASE	· ·
1	INDICATOR	c		D TYPE	c	CLOUD TYPE Table 11	C	CLOUD TYPE Table 11	1	INDICATOR	c	CLOUD TYPE Table 11	c	CLOUD TYPE Table 11	c	CLOUD TYPE Table 11	





Reconnaissance code tables Table G-1

TABLE 1 XXX

- Sec One Observation without radar 222 capability 555 Sec Three (intermediate)
- observation with or without radar capability
- 777 Sec One Observation with radar capability

<u>TABLE 2</u> i_d

- 0 No dew point capability/acft below 10,000 meters
- No dew point capability/acft at or 1 above 10,000 meters
- 2 No dew point capability/acft below 10,000 meters and flight IvI temp -50°C or colder
- No dew point capability/acft at or 3 above 10,000 meters and flight |v| temp -50°C or colder
- 4 Dew point capability/acft below 10,000 meters
- 5 Dew point capability/acft at or above 10,000 meters
- Dew point capability/acft below 10,000 6 meters and flight |v| temp 50°C or colder
- 7 Dew point capability/acft at or above 10,000 meters and flight lvl temp -50°C or colder

TABLE 3 Q

0	0°-90°W	Northern
1	90° W - 180°	Northern
2	180° - 90° E	Northern
3	90°-0°E	Northern
4	Not Used	
5	0° - 90° W	Southern
6	90° W - 180°	Southern
7	180° - 90° E	Southern
8	90°-0°E	Southern

TABLE 4 B

- 0 None
- Light turbulence 1
- 2 Moderate turbulence in clear air, infrequent
- 3 Moderate turbulence in clear air, frequent
- 4 Moderate turbulence in cloud, infrequent
- 5 Moderate turbulence in cloud, frequent
- 6 Severe Turbulence in clear air, infrequent
- 7 Severe Turbulence in clear air, frequent
- 8 Severe Turbulence in cloud, infrequent
- Severe Turbulence in cloud, frequent 9

TABLE 5 f_c

- 0 In the clear
- In and out of clouds 8
- 9 In clouds all the time (continuous IMC)
- Impossible to determine due to darkness or other cause

e	G-1. Reconnaissance code t	a
<u>T</u> /	A <u>BLE 6</u> d _t	
0	Spot of Wind	
1	Average wind	
Ì	No wind reported	
т.		
	ABLE 7 d _a	
0	Winds obtained using doppler radar or	
1	inertial systems Winds obtained using other navigation	
1	equipment and/or techniques	
/	Navigator unable to determine or wind	
'	not compatible	
	·	
	A <u>BLE 8</u> w Clear	
0 1	Clear Scattered (trace to 4/8 cloud coverage)	
	Broken (5/8 to 7/8 cloud coverage)	
2 3	Overcast/undercast	
4	Fog, thick dust or haze	
5	Drizzle	
6	Rain (continuous or intermittent precip -	
	from stratiform clouds)	
7	Snow or rain and snow mixed	
8	Shower(s) (continuous or intermittent	
	precip - from cumuliform clouds)	
9	Thunderstorm(s)	
/	Unknown for any cause, including	
	darkness	
	ABLE 9 j	
0	Sea level pressure in whole millibars	
_	(thousands fig if any omitted)	
1	Altitude 200 mb surface in geopotential	
	decameters (thousands fig if any	
2	omitted)	
Z	Altitude 850 mb surface in geopotential meters (thousands fig omitted)	
3	Altitude 700 mb surface in geopotential	
5	meters (thousands fig omitted)	
4	Altitude 500 mb surface in geopotential	
	decameters	
5	Altitude 400 mb surface in geopotential	

- decameters 6 Altitude 300 mb surface in geopotential
- decameters Altitude 250 mb surface in geopotential 7
- decameters (thousands fig if any omitted)
- D Value in geopotential decameters; if 8 negative 500 is added to HHH
- Altitude 925 mb surface in geopotential meters
- No absolute altitude available or geopotential data not within ± 30 meters/4 mb accuracy requirements

TABLE 10 N_s

3

- No additional cloud layers (place holder 0 1 okta or less, but not zero 1
- (1/8 or less sky covered) 2
 - 2 oktas (or 2/8 of sky covered) 3 oktas (or 3/8 of sky covered)
 - 4 oktas (or 4/8 of sky covered)
- 4 5 5 oktas (or 5/8 of sky covered)
- 6 6 oktas (or 6/8 of sky covered) 7
 - 7 oktas or more but not 8 oktas
- 8 8 oktas or sky completely covered
- 9 Sky obscured (place holder)

TABLE 11 C

- Cirrus (Ci) 1
- Cirrocumulus (Cc) 2 Cirrostratus (Cs)
- 3 Altocumulus (Ac)
- Altostratus (As) 4
- 5 Nimbostratus (Ns)
- 6 Stratocumulus (Sc)
- 7 Stratus (St)
- 8 Cumulus (Cu)
- Cumulonimbus (Cb) 9
- Cloud type unknown due to darkness or other analogous phenomena

TABLE 12 heheHthihihiHiHi

- 00 Less than 100 01 100 ft 02 200 ft 03 300 ft etc, etc 4,900 ft 49 5,000 ft 50 51-55 Not used 56 6,000 ft 57 7,000 ft etc, etc 29.000 ft 79 80 30,000 ft 35,000 ft
- 81 82 40,000 ft
- etc, etc
- Greater than 70,000 ft 89
- 11 Unknown

TABLE 13 d_w

0	No report	5 SW
1	NE	6 W
2	E	7 NW
3	SE	8 N
4	S	9 all directions

TABLE 14 W

- No change 0
- Marked wind shift 1
- 2 Beginning or ending or marked turbulence
- 3 Marked temperature change (not with altitude)
- 4 Precipitation begins or ends
- Change in cloud forms 5
- 6 Fog or ice fog bank begins or ends
- 7 Warm front
- 8 Cold Front
- Front, type not specified 9

TABLE 15 SbSeSs

- No report ٥
- 1 Previous position
- 2 Present position
- 3 30 nautical miles
- 60 nautical miles 4
- 90 nautical miles 5 6
- 120 nautical miles
- 7 150 nautical miles
- 180 nautical miles 8
- More than 180 nautical miles 9
- Unknown (not used for S_c)

Table G-1. Reconnaissance code tables (continued)

TABLE 16 w_d

- 0 No report
- 1 Signs of a tropical cyclone
- 2 Ugly threatening sky
- 3 Duststorm or sandstorm
- 4 Fog or ice fog
- 5 Waterspout
- 6 Cirrostratus shield or bank
- 7 Altostratus or altocumulus shield or bank
- 8 Line of heavy cumulus
- 9 Cumulonimbus heads or thunderstorms

TABLE 17 I,

- 7 Light
- 8 Moderate
- 9 Severe
- / Unknown or contrails

TABLE 18 It

0 None

1 Rime ice in clouds

- 2 Clear ice in clouds
- 3 Combination rime and clear ice in clouds
- 4 Rime ice in precipitation
- 5 Clear ice in precipitation
- 6 Combination rime and clear ice in precip
- 7 Frost (icing in clear air)
- 8 Nonpersistent contrails (less than 1/4 nautical miles long)
 9 Persistent contrails

TABLE 19 Sr, Ew, El

- 0 0NM 5 50NM
- 1 10NM 6 60-80NM
- 2 20NM 7 80-100NM
- 3 30NM 8 100-150NM
- 4 40NM 9 Greater than 150NM
 - / Unknown

TABLE 20 Oe

- 0 Circular
- 1 NNE SSW
- 2 NE SW
- 3 ENE WSW
- 4 E W
- 5 ESE WNW
- 6 SE NW 7 SSE - NNW
- 7 SSE NNV
- 8 S N / Unknown
- ,

TABLE 21 ce

- 1 Scattered Area
- 2 Solid Area
- 3 Scattered Line
- 4 Solid Line
- 5 Scattered, all quadrants
- 6 Solid, all quadrants
- / Unknown

TABLE 22 ie

- 2 Weak
- 5 Moderate
- 8 Strong
- / Unknown

TABLE 23 V_i

- 1 Inflight visibility 0 to and including 1 nautical mile
- 2 Inflight visibility greater than 1 and not exceeding 3 nautical miles
 - 3 Inflight visibility greater than 3 nautical miles

RECCO SYMBOLIC FORM

SECTION ONE (MANDATORY)

9XXX9 GGggi_d YQL_aL_aL_aL_oL_oL_oBf_c $h_ah_ah_ad_td_a$

ddfff TTT_dT_dw /jHHH

SECTION TWO (ADDITIONAL)

 $1k_nN_sN_sN_sCh_sh_sH_tH_t$ 4ddff

6W_sS_sW_dd_w 7I_rI_tS_bS_e 7h_ih_iH_iH_i 8d_rd_rS_rO_e

8E_wE_lc_eie 9V_iT_wT_wT_w

SECTION THREE (INTERMEDIATE)

9XXX9 GGggi_d YQL_aL_aL_a $L_{o}L_{o}L_{o}Bf_{c}h_{a}h_{a}h_{a}d_{t}d_{a}$

 $ddfff TTT_dT_dw /jHHH$

G-4

Table G-2. Reconnaissance code regulations

1. At the time of the observation the aircraft observing platform is considered to be located on the axis of a right vertical cylinder with a radius of 30 nautical miles bounded by the earth's surface and the top atmosphere. Present weather, cloud amount and type, turbulence, and other subjective elements are reported as occurring within the cylinder. Flight level winds, temperature, dew point, and geopotential values are sensed or computed and reported as occurring at the center of the observation circle. Radar echoes, significant weather changes, distant weather, and icing are phenomena that may also be observed/reported. Code groups identifying these phenomena may be reported as necessary to adequately describe met conditions observed.

2. The intermediate observation (Section Three) is reported following Section One (or Section Two if appended to Section One) in the order that it was taken.

3. Plain language remarks may be added as appropriate. These remarks follow the last encoded portion of the horizontal or vertical observation and will clearly convey the intended message. Vertical observations will not include meteorological remarks. These remarks must begin with a letter or word-e.g. "FL TEMP" vice "700 MB FL TEMP." The last report plain language remarks are mandatory, i.e., "LAST REPORT. OBS 01 thru 08 to KNHC, OBS 09 and 10 to KBIX."

4. The hundreds digit of longitude is omitted for longitudes from 100° to 180° .

5. Describe conditions along the route of flight actually experienced at flight level by aircraft.

6. TT, T_dT_d . When encoding negative temperatures, 50 is added to the absolute value of the temperature with the hundreds figure, if any, being omitted. A temperature of -52°C is encoded as 02, the distinction between -52°C and 2°C being made from i_d . Missing or unknown temperatures are reported as //. When the dew point is colder than -49.4°C, Code T_dT_d as // and report the actual value as a plain language remark - e.g. "DEW POINT NEG 52°C".

7. When two or more types of w co-exist, the type with the higher code figure will be reported. Code Figure 1, 2 and 3 are reported based on the total cloud amount through a given altitude, above or below the aircraft, and when other figures are inappropriate. The summation principle applies only when two or more cloud types share a given altitude. 8. When j is reported as a /, HHH is encoded as ///.

9. If the number of cloud layers reported exceeds 3, k_n in the first 1-group reports the total number of cloud layers. The second 1-group reports the additional number of layers being reported exclusive of those previously reported. In those cases where a cloud layer(s) is discernible, but a descriptive cloud picture of the observation circle is not possible, use appropriate remarks such as "Clouds Blo" or "As Blo" to indicate the presence of clouds. In such cases, coded entries are not made for group 9. The sequence in which cloud amounts are encoded depends upon type of cloud, cloud base, and vertical extent of the cloud. The cloud with the largest numerical value of cloud type code (C) is reported first, regardless of coverage, base, or vertical extent. Among clouds of the same cloud type code, sharing a common base, the cloud of greatest vertical extent is reported first. The summation principle is not used; each layer is treated as though no other clouds were present. The total amount of clouds through one altitude shared by several clouds will not exceed 8 oktas. Only use code figure 0 as a place holder when you can determine that no additional cloud layers exist. In case of undercast, overcast, etc., use code figure 9 as a placeholder.

10. Due to limitations in the ability to distinguish sea state features representative of wind speeds above 130 knots, surface wind speeds in excess of 130 knots will not be encoded. Wind speeds of 100 to 130 knots inclusive will be encoded by deleting the hundreds figure and adding 50 to dd. For wind speeds above 130 knots, dd is reported without adding 50 and ff is encoded as // with a plain language remark added, i.e., "SFC WIND ABOVE 130 KNOTS."

11. Significant weather changes which have occurred since the last observation along the track are reported for $W_{s.}$

12. When aircraft encounters icing in level flight, the height at which the icing occurred will be reported for h_ih_i . The H_iH_i will be reported as //.

HDOB messages are created automatically by IWRS. Each HDOB consists of 20 lines of HD/HA data. Each HD/HA data line is composed of 30 second averages for each parameter reported, except max wind which is a 10 second average. The highest max wind recorded during the encoding interval is used in the HDOB.

The encoding interval of the HD/HA data lines in the HDOB message is operator adjustable to 30 seconds, 1 minute or 2 minutes. A 30 second encoding interval encodes every HD/HA data line and creates an HDOB every 10 minutes. A 1 minute interval encodes every other HD/HA data line and generates an HDOB every 20 minutes. Likewise, a 2 minute interval encodes every fourth HD/HA data line and generates an HDOB every 40 minutes. Regardless of the encoding interval selected, the highest max wind value since the previous encoded HD/HA data line will be reported in the observation. Samples of each type message is shown below. Each complete message would have 20 data lines.

SXXX50 KNHC 040952

AF967 1017A OPAL HDOB 39

0942.2643N	08846W	03036	5374	127	106	140	136	112	02680	000000000
0943 2641N	08847W	03036	5442	116	116	136	136	120	02612	000000000
0943.2640N	08849W	03065	5521	100	087	140	140	099	02561	000000000
0944 2638N	08850W	03028	5591	087	059	186	160	074	02454	000000000
0944.2637N	08850W	03053	5630	097	028	202	158	036	02440	000000000
0945 2635N	08850W	03059	5647	197	009	218	148	018	02429	000000000

30-second data interval

SXXX50 KNHC 040952

AF967 1017A OPAL HDOB 39

09422644N08844W0303953331350941381360960272400000000009432641N08847W0303654421161161361361200261200000000009442638N08850W0302855910870591861600990245400000000009452635N08850W0305956471970092181480360242900000000009462632N08849W0302856322740522261480670241300000000009472628N08849W03057548827111819413012402587000000000

1-minute data interval

SXXX50 KNHC 040952

AF967 1017A OPAL HDOB 39

09422644N08844W0303953331350941381360960272400000000009442638N08850W0302855910870591861601200245400000000009462632N08849W0302856322740522261480670241300000000009482625N08849W0305053782631131721401240269000000000009502620N08849W0304752682590941421341090279700000000009522614N08849W03044521726207516210809002845000000000

2-minute data interval

Figure G-2. HDOB Description and Sample Messages

HHMM L_aL_ammH L_oL_oL_ommH PPPPP DDDD WWW SSS TTT ddd MMM RRRRR FFFFFFFF

- HHMM: The time of observation in hours and minutes (UTC). A period following HHMM indicates a data time of 30 seconds past the minute.
- L_aL_a mmH: The latitude of the observation in degrees, minutes and hemisphere (N or S).
- $L_{o}L_{o}L_{o}mmH$: The longitude of the observation in degrees, minutes and hemisphere (E or W).
- PPPPP: The pressure altitude in meters.
- DDDD: The absolute value of the D-value in meters (a 5 occupies the thousands place if the D-value is negative. For example, -34m is encoded as 5034.
- WWW: The wind direction in degrees, with 0 being true north, increasing clockwise.
- SSS: The wind speed in knots.
- TTT: The air temperature in degrees and tenths Celsius. The tenths digit is even for temperatures at or above 0°C, odd for temperatures below 0°C.
- ddd: The dew point temperature, encoded the same way as air temperature.
- MMM: The maximum wind speed in knots measured during the minute. This is the peak wind speed averaged over a 10-sec period.
- RRRRR: Radar altitude in meters
- FFFFFFFF: Default status for the MINOB/HDOB data. A "1" indicates the parameter is defaulted (suspect value) or based on a parameter that is defaulted. A "0" indicates the value is not defaulted. The field indicate default for (in order): latitude, longitude, pressure altitude, D-value, wind direction, wind speed, air temperature, dew point, maximum wind speed, radar altimeter.

MinOb messages are created automatically by the NOAA P-3 Research Aircraft Measurement System (RAMS). Each MinOb message contains one or more lines of flight level data. Each line consists of data parameters, averaged over an operator-selected sample interval (common settings are 30 seconds and 1 minute). The time interval for collecting lines in a block before forming a message for transmission is also selectable, typically 10 or 15 minutes. The message length is based on the operator's selection of sample interval and block length, but will never exceed 3300 characters (approximately 50 lines) due to satellite transmission protocol limits.

Each line is terminated with an ASCII <cr><cr><lf> sequence (Hex 0D 0D 0A). The line length is variable, depending on whether the optional Stepped Frequency Microwave Radiometer (SFMR) fields are included (see Table G-4 description). All fields are separated by at least one ASCII blank (Hex 20) as shown in the Table by a _ symbol.

URNT40 KWBC 261950 NOAA3 WX02A BONNIE 194030 3136 07758 6849 +0152 251053 +171 +106 251054 040 005 194100 3138 07758 6847 +0148 247053 +171 +102 249053 040 005 194130 3141 07758 6849 +0146 246053 +166 +106 247053 039 005 194200 3143 07758 6851 +0144 246054 +162 +111 246054 039 004 194230 3145 07758 6849 +0141 246053 +162 +112 246054 999 999 194300 3147 07558 6852 +0134 245053 +160 +114 245053 039 004 194330 3149 07759 6845 +0126 247052 +162 +110 247052 038 000

30-Second Data Interval (with optional SFMR data)

Note: Differences from the Air Force HDOB message include the following:

- Time code includes seconds, rather than a period to show 30-second mark
- Latitude and longitude hemispheres are denoted by a minus sign rather than an alphabetic character (N,S,E,W)
- Pressure altitudes and D-values are in feet
- D-value sign is explicit, rather than coded as a leading '5'
- Temperature and dewpoint signs are explicit, rather than making tenths odd/even
- There is no radar altitude or default status
- There may be SFMR data fields

Figure G-3. MinOb Description and Sample Message

HHMMSS	_L _a L _a L _a mm_L _o L _o L _o mm_PPPPP_±DDDD_WWWSSS_±TTT_±ddd_wwwsss <i>_sss</i> _rrr
HHMMSS	The time of the observation in hours, minutes and seconds (UTC). All averages (except peak wind) are centered around this time.
L _a L _a Lmm	The latitude of the observation in degrees and minutes. A negative number signifies the Southern hemisphere. There may be leading blanks in the degree subfield; the minutes will always be a two digit numeric (zero filled as required).
L _o L _o L _o mm	The longitude of the observation in degrees and minutes. A negative number signifies the Eastern hemisphere. NOTE: This is opposite the normal convention. There may be leading blanks in the degree subfield; minutes will always be a two digit numeric.
PPPPP	The pressure altitude in feet. There may be leading blanks.
±DDDD	The D-value (Geopotential Altitude - Pressure Altitude) in feet. There will always be a leading sign (+ or -) followed by four numeric characters (leading zeros if required)
WWW	The wind direction in degrees, with 0 being true North, increasing clockwise. There will always be three numeric characters, with leading zeros if required.
SSS	The wind speed in knots. There will always be three numeric characters, with leading zeros if required.
±TTT	The air temperature in degrees and tenths Celsius. There will always be a leading sign (+ or -) followed by three numeric characters (leading zeros if required). For example, 5.3 C would be coded +053.
±ddd	The dewpoint temperature, encoded the same way as air temperature.
www	The direction of the peak wind during this interval (30 sec, 1 min, etc.). The peak wind is defined as the maximum 10 second average wind. Format is the same as wind direction above.
SSS	The speed of the peak wind in knots. Format is the same as wind speed above.
<i>SSS</i>	The wind speed at the surface in knots, as measured by the Stepped Frequency Microwave Radiometer (SFMR). This is an optional field new for 1999, and may be omitted depending on the version of software being run. If omitted, the rain rate field will also be omitted, and the <cr><cr><lf>sequence will occur immediately after the peak wind speed field (no trailing blank). When present, there will be three numeric characters, with leading zeros if required. If the SFMR wind can not be calculated during the sample interval, it (and the rain rate) will be coded as 999.</lf></cr></cr>
rrr	The rain rate in mm/hr, as measured by the SFMR. When present (see SFMR wind speed discussion above), there will be three numeric characters, with leading zeros if required. I rain rate can not be calculated it will be coded as 999.

Table G-5. TEMP DROP CODE

EXTRACT FROM: WMO-No. 306 MANUAL ON CODES

FM 37-IX Ext. TEMP DROP - Upper-level pressure, temperature, humidity and wind report from a sonde released by carrier balloons or aircraft. See Figure G-3 for an example TEMP DROP message for tropical cyclone operations.

CODE FORM:

PART A

SECTION 1	$M_iM_iM_jM_j$	YYGGI _d	$99L_aL_aL_a$	$Q_c L_o L_o L_o L_o$	$MMMU_{La}U_{Lo}$
SECTION 2	$99P_{o}P_{o}P_{o}$	$T_o T_o T_a O_o D_o$	$d_o d_o f_o f_o f_o f_o$		

 $P_1P_1h_1h_1h_1 T_1T_1T_{a1}D_1D_1 d_1d_1f_1f_1$

 $P_nP_nh_nh_nh_n T_nT_nT_{an}D_nD_n d_nd_nf_nf_nf_n$

- SECTION 9 51515 (through 59595) Code groups to be developed <u>regionally</u>.
- SECTION 10 61616 (through 69696) Code groups to be developed <u>nationally</u>.

PART A SECTION 1 - IDENTIFICATION AND POSITION

- M_iM_i Identification letters of the report = XX
- M_iM_i Identification letters of the part of the report = AA
- YY Day of the month (GMT). When wind data are included 50 is added to YY.
- GG Actual time of the observation, to the nearest whole hour (GMT).
- I_d Highest mandatory level for which wind is available. 7=700 mb, 5=500 mb, etc. If flight level is above a standard surface, for example 495, report a 5 for 500 mb in the I_d group.

Note the following clarification was approved at the 52d IHC: I_d will specify in hundreds of mb (Part A) or tens of mb (Part C) the highest mandatory isobaric level for which the wind is reported. For example, in Part A, $I_d = 7$ indicates 700 mb, but in Part C, $I_d = 7$ indicates 70 mb. $I_d = 0$ refers to the 1000 mb level. The surface wind group should always be present.

(1) The wind group shall be omitted at all levels above the level specified by I_{d} , except as noted in (3) and (4) below.

(2) The wind group shall be present at all levels at and below the level specified by I_d . At levels below that specified by I_d for which the wind is missing, encode the wind group as "/////."

(3) When the highest mandatory level for which the wind is reported is 250 mb, encode I_d as 2. If other information is available above 250 mb, encode the 200 mb wind group as "////."

(4) When the highest mandatory level for which the wind is reported is 150 mb, encode I_d as 1. If other information is available above 150 mb, encode the 100 mb wind group as "/////."

(5) When no winds are reported for any level, encode I_d as "/," encode the surface wind group as "////," and omit all wind groups above the surface.

- 99 Indicator for data on position follow.
- $L_aL_aL_a$ Latitude, in tenths of a degree.
- Q_c Quadrant of the globe. The earth is divided by the Greenwich meridian and the equator into quadrants. The code figure reported depends on the latitude and longitude of the observation position.
- $L_{o}L_{o}L_{o}L_{o}$ Longitude, in tenths of a degree.
- MMM Marsden square. The number of the marsden square for aircraft position at the time of the observation is reported for MMM. Always report three digits for MMM, with zeros reported for the hundreds and tens digits when required. When an observation is within a depicted 10 degree square, report the number of that square. When on an even 10 degree latitude or longitude circle, the marsden square for MMM is obtained by moving in the direction of larger latitude and/or longitude. EXAMPLE: Assuming a position of 18.1N, 131.4W, MMM is 050; assuming a position of 30.0N, 140.0E, MMM is 130. At the equator or on the prime meridian, report the marsden square compatible with the Q_e reported.
- U_{La} Units digit in the reported latitude.
- U_{Lo} Units digit in the reported longitude.

SECTION 2 - SURFACE AND STANDARD ISOBARIC SURFACES

- 99 Indicator for data for the surface level follow.
- $P_0P_0P_0$ Pressure of specified levels in whole millibars, thousands digits omitted. ($P_0P_0P_0$ is always surface level.)
- P_1P_1 Pressure of standard isobaric surfaces in units of tens of millibars. (1000mbs=00,
- P_nP_n 925mbs=92, 850mbs=85, 700mbs=70, etc.)
- $h_1h_1h_1$ Height of the standard pressure level in geopotential meters or decameters above the surface. Encoded in meters up to but not including 500mbs. Encoded in decameters at and
- $h_n h_n h_n$ above 500mbs omitting, if necessary, the thousands or tens of thousands digits. Add 500to hhh for negative 1000mb heights. Report 1000mb groups as 00/// ///// when surface pressure is less than 950mbs.

$ \begin{array}{c} T_o T_o \\ T_1 T_1 \\ T_n T_n \end{array} $	Tens and units digit of air temperature (not rounded off) in degrees Celsius, at specified levels beginning with surface.
$egin{array}{c} T_{ao} \ T_{al} \ T_{an} \end{array}$	Approximate tenths value and sign (plus or minus) of the air temperature. Even = plus; Odd = minus.
$egin{array}{lll} \mathbf{D}_{o}\mathbf{D}_{o} \ \mathbf{D}_{1}\mathbf{D}_{1} \ \mathbf{D}_{n}\mathbf{D}_{n} \ \mathbf{D}_{n}\mathbf{D}_{n} \end{array}$	Dewpoint depression (with respect to water) at standard isobaric surfaces beginning with surface level. When the depression is 4.9C or less encode the units and tenths digits of the depression. Encode depressions of 5.0C through 5.4C as 50. Encode depressions of 5.5C through 5.9C as 56. Dewpoint depressions of 6.0C and above are encoded in tens and units with 50 added. Dewpoint depressions for relative humidities less than 20% are encoded as 80. When air temperature is below -40C report D_nD_n as two solidi.
$\begin{array}{c} d_{\mathrm{o}}d_{\mathrm{o}}\\ d_{1}d_{1}\\ d_{\mathrm{n}}d_{\mathrm{n}} \end{array}$	True direction from which wind is blowing rounded to nearest 5 degrees. Report hundreds and tens digits. The unit digit (0 or 5) is added to the hundreds digit of wind speed.
$\begin{array}{c} f_o f_o f_o \\ f_1 f_1 f_1 \\ f_n f_n f_n \end{array}$	Wind speed in knots. Hundreds digit is sum of hundreds digit of speed and unit digit of direction, i.e. 295° at <u>1</u> 25 kts encoded as 29 <u>6</u> 25. (Notes 1&2)

NOTE: 1. When flight level is just above a standard surface and in the operator's best meteorological judgement, the winds are representative of the winds at the standard surface, then the operator may encode the standard surface winds using the data from flight level. If the winds are not representative, then encode /////.

2. The wind group relating to the surface level $(d_o d_o f_o f_o f_o)$ will be included in the report; when the corresponding wind data are not available, the group will be encoded/////.

SECTION 3 - DATA FOR TROPOPAUSE LEVELS

- 88 Indicator for data for tropopause level(s) follow.
- $P_tP_tP_t$ Pressure at the tropopause level reported in whole millibars.
- $T_t T_t$ Air temperature in whole degrees Celsius, at the tropopause level.
- T_{at} Approximate tenths value and sign (plus or minus) of the air temperature at the tropopause level.
- $D_t D_t$ Dew point depression at the tropopause level.
- $d_t d_t$ True direction at the tropopause level rounded to nearest 5 degrees. Report hundreds and tens digits. The unit digit (0 or 5) is added to the hundreds digit of wind speed.
- $f_t f_t f_t$ Wind speed in knots. Hundreds digit is sum of hundreds digit of speed and unit digit of direction, i.e. 295° at 125 kts encoded as 29625.
- 88999 Indicator that tropopause data have not been observed.

SECTION 4 - MAXIMUM WIND DATA

- 66 Indicator that data for maximum wind level and for vertical wind shear follow when max wind occurs at flight level.
- 77 Indicator that data for maximum wind level and for vertical wind shear follow when max wind level does not coincide with flight level.
- $P_mP_mP_m$ Pressure at maximum wind level in whole millibars.
- $d_m d_m$ True direction from which wind is blowing at the maximum wind level rounded to nearest 5 degrees. Report hundreds and tens digits. The unit digit (0 or 5) is added to the hundreds digit of wind speed.
- $f_m f_m f_m$ Wind speed in knots. Hundreds digit is sum of hundreds digit of speed and unit digit of direction, i.e. 295° at <u>125</u> kts encoded as 29625.
- 4 Data for vertical wind sheer follow.
- $v_b v_b$ Absolute value of vector difference between max wind and the wind 3000 feet BELOW the level of maximum wind, reported to the nearest knot. Use "//" if missing and 4 group is reported. A vector difference of 99 knots or more is reported with the code figure "99".
- $v_a v_a$ Absolute value of vector difference between max wind and the wind 3000 feet ABOVE the level of maximum wind, reported to the nearest knot. Use"//" if missing and 4 group is reported. A vector difference of 99 knots or more is reported with the code figure "99".
- 77999 Indicator that maximum wind data have not been observed.

SECTION 10 - NATIONAL PRACTICES

61616 Mission identifier followed by the observation number. (e.g., 61616 NOAA9 0403A CLAUDETTE OB 01)

62626 Free form text remarks. These may include the following specific items:

1) Environment of sonde. Specifies whether the sonde was dropped in the eye, eyewall, or rainband region of the storm. For the eyewall, also indicates the approximate azimuth of the drop. Some examples are:

EYE EYEWALL A_dA_dA_d RAINBAND

- 2) Splash location of sonde: SPL $L_aL_aL_aL_aH_aL_oL_oL_oL_oH_o$
- 3) Elevation of last wind report: LST WND $Z_w Z_w Z_w$
- 4) Mean boundary layer wind (mean wind over the 0-500 m layer. At least 50% of this interval must have winds): MBL WND ddfff
- 5) Mean wind over lowest available 150 m of the wind sounding: WL150 ddfff $Z_m Z_m Z_m$
- 6) Mean wind over the entire sounding: DLM WND ddfff $P_b P_b P_b P_t P_t P_t$
- 7) Sea surface temperature (°C): SST $T_sT_sT_s$
- 8) Retransmitted message: REXMT OF OB nn
- 9) Corrected message: CORRECTED RPT
- 10) Last transmission (of any type) for the mission: LAST REPORT TO ssss

where:	
$A_d A_d A_d$	Approximate azimuth of drop location, relative to the storm center, in degrees measured clockwise from north.
dfff	Average wind in the specified layer. True direction rounded to nearest 5 degrees. Report hundreds and tens digit. The unit digit $(0 \text{ or } 5)$ of direction is added to the hundreds digit of wind speed. Wind speed reported in knots. Hundreds digit is the sum of the hundreds digit of speed and unit digit of direction, i.e., 295 deg at 125 kt is encoded as 29625 .
На	Hemisphere for latitude (N or S).
H_o	Hemisphere for longitude (W or E).
$L_a L_a L_a L_a$	Latitude, in hundredths of a degree.
$L_o L_o L_o L_o L_o$, Longitude, in hundredths of a degree.
nn	Observation number of original transmission.
$P_b P_b P_b$	Pressure (in mb, thousands unit omitted) at the bottom of the layer.
$P_t P_t P_t$	Pressure (in mb, thousands unit omitted) at the top of the layer.
SSSS	ICAO identifier for the station receiving the observations (usually KWBC or KNHC).
$T_s T_s T_s$	Sea surface temperature, in tenths of a degree C.
$Z_w Z_w Z w$	Geopotential altitude of the last (lowest) reported wind in the sounding, in meters.
$Z_m Z_m Z_m$	Geopotential altitude of the layer midpoint, in meters.

CODE FORM:

PART B

- SECTION 1 $M_iM_iM_jM_j$ $YYGGa_4$ $99L_aL_aL_a$ $Q_cL_oL_oL_o$ $MMMU_{La}U_{Lo}$
- SECTION 5 $n_o n_o P_o P_o P_o T_o T_o T_{ao} D_o D_o$

 $n_1n_1P_1P_1P_1 - T_1T_1T_{a1}D_1D_1$

 $n_n n_n P_n P_n P_n - T_n T_n T_{an} D_n D_n$

SECTION 6 21212 $n_o n_o P_o P_o P_o d_o d_o f_o f_o f_o$

 $n_1n_1P_1P_1P_1 - d_1d_1f_1f_1f_1$

 $n_n n_n P_n P_n P_n - d_n d_n f_n f_n f_n$

SECTION 7 31313 $s_r r_a r_a s_a s_a$ 8GGgg

SECTION 9	51515 $101A_{df}A_{df}$ or
	$101A_{df} A_{df} 0P_nP_nP'_nP'_n$. or
	$101A_{df} A_{df} P_n P_n h_n h_n h_n$
SECTION 10	61616 Repeat national practice encoded in Part A.

62626 Repeat national practice encoded in Part A.

PART B

SECTION - 1 IDENTIFICATION AND POSITION

 M_iM_i Identification letters of the part of the report = BB.

*a*₄ *Filler figure for last digit of YYGG group. Type of measuring equipment (use "5" for Omega, "8" for GPS)*

All other groups are the same as reported in Part A - Section 1

SECTION 5 - DATA FOR SIGNIFICANT TEMPERATURE AND RELATIVE HUMIDITY LEVELS

- $n_o n_o$ Number of level, starting with surface level. Only surface level will be numbered as "00."
- n_1n_1 When a standard level is also selected as significant, repeat the level in section 5. Encode
- $n_n n_n$ significant levels to indicate missing data as nn///////.

 $P_oP_oP_o$ Pressure at specified levels in whole millibars, beginning with surface.

- $P_1P_1P_1$
- $P_nP_nP_n$

Temperature and humidity data groups are reported in the same manner as the temperature and humidity data in Part A - Section 2.

SECTION 6 - DATA FOR SIGNIFICANT WIND LEVELS

21212 Data for significant levels with respect to wind follow. Wind data groups are reported in the same manner as the wind data in Part A - Section 2.

SECTION 7 - SOUNDING SYSTEM INDICATION

31313	Data on sounding system.
-------	--------------------------

- s_r Identifies solar and infrared radiation correction. Always report as zero--no correction.
- r_ar_a Identifies dropsonde/sounding system used. Always report as "96"--descending radiosonde.
- s_as_a Identifies tracking technique/status of system used. Reported as "00" or "08."
 - "0" Aircraft system has no windfinding capability.

"8" - Automatic satellite navigation.

8 Indicator for time of observation.

GG Actual time of dropsonde launch to the nearest whole hour UTC.

gg Actual time of dropsonde launch in minutes UTC.

SECTION 9 - ADDITIONAL DATA GROUPS

101A_{df} A_{df} Specifications of regional additional data being reported.

0	Group indicator.
P_nP_n	Pressure of specified levels in tens of millibars. (1007 mb=01, 945 mb=95, 726 mb=73).
P' _n P' _n	

 $P_nP_nh_nh_nh_n$ Data reported in the same manner as in Part A - Section 2.

- 51515 Additional data in regional code follow.
- 10166 Geopotential data are doubtful between the following levels, $0P_nP_nP'_nP'_n$. This code figure is used only when geopotential data are doubtful from a level to termination of the descent. NOTE: When radar altimeter is inoperative and surface reference is used, or if the ARWO advises that geopotential platform data is doubtful, a 10166 is reported for the entire run.
- 10167 Temperature data are doubtful between the following levels: $0P_nP_nP'_nP'_n$. This code figure shall be reported when only temperature data are doubtful for a portion of the descent. If a 10167 group is reported a 10166 will also be reported. EXAMPLE: Temperature is doubtful from 540mbs to 510mbs. SLP is 1020mbs. The additional data groups would be: 51515 10166 00251 10167 05451.

10190 Extrapolated altitude data follows:

1. When the sounding begins within 25mbs below a standard surface, the height of the surface is reported in the format 10190 $P_nP_nh_nh_nh_n$. The temperature group is not reported. EXAMPLE: Assume the release was made from 310mbs, and the 300mb height was 966 decameters. The last reported standard level in Part A is the 400mb level. The data for the 300mb level is reported in Part B as 10190 30966. 2. When the sounding does not reach surface but terminates within 25mbs of a standard surface, the height of the standard surface is reported in Part A of the code in standard format and in Part B of the code in the format 10190 $P_nP_nh_nh_n$. EXAMPLE: Assume termination occurred at 980mbs, and the extrapolated height of the 1000mb level was 115 meters. The 1000mb level would be reported in Part A of the code as 00115 ///// and in Part B as 10190 00115.

10191 Extrapolated surface pressure precedes. Extrapolated surface pressure is only reported when the termination occurs between 850mbs and surface. Surface pressure is reported in Part A as $99P_oP_oP_o$ ///// and in Part B as $00P_oP_oP_o$ /////. When surface pressure is extrapolated, the 10191 group is the last additional data group reported in Part B.

FIGURE G-4. EXAMPLE TEMP DROP MESSAGE FOR TROPICAL CYCLONE OPERATIONS

UZNT13 KNHC 152050 XXAA 65218 99299 70682 11598 99000 26213 20552 00500 //// //// 92685 21804 22073 85418 16836 23067 88999 77999 61616 AF980 0810A FLORENCE OB 16 62626 SPL 2996N06812W MBL WND 20565 AEV 20108 DLM WND 21567 00086 6 WL150 20561 075 = XXBB 65218 99299 70682 11598 00000 26213 11924 21804 22860 19030 33850 16836 44842 15041 21212 00000 20552 11990 20564 22969 20568 33931 21568 44920 22576 55908 22069 66866 22570 77842 23066 31313 09608 82044 61616 AF980 0810A FLORENCE OB 16 62626 SPL 2996N06812W MBL WND 20565 AEV 20108 DLM WND 21567 00086 6 WL150 20561 075 =

APPENDIX H

WSR-88D OPERATIONS PLAN FOR TROPICAL CYCLONE EVENTS

The following procedures are used to modify WSR-88D operations in support of the tropical cyclone warning system:

At the Unit Control Position (UCP):

1. Operational mode--precipitation mode. Either VCP 11 (14 elevations in 5 minutes) or VCP 21 (9 elevations in 6 minutes). VCP 21 will cause less wear on antenna gearing, and offers reduced potential for loadshedding. For convection within 80 nm of the radar, VCP 11 offers denser vertical resolution above tilt 5 and is thus preferred for close-in cases and overpasses.

2. Velocity data levels (display levels) for the <u>8-data level products</u> should be set to display hurricane-force winds. Note that default settings, which display a maximum of 64 kt, will be exceeded by even a minimal category one hurricane.

UCP commands:	SE, V	WXMAN1, VE (enter appropriate menu)
then	D , 5	<display 5="" first<="" table="" th=""></display>
then	Μ	(modify Table 5)
		suggested values are -100, -80
then	E	(save edits)
then	D , 7	< now display Table 7
	Μ	(modify Table 7)
		suggested values are -135, -115
then	E	(save edits)

This modifies the 8-level products ONLY. The routine 16-level products are not affected. By entering the negative values above, corresponding positive values are automatically supplied. Table 5 will be used if the velocity increment is 1 kt (0.97 kt or 0.5 m/s) while Table 7 will be used if the velocity increment is increased to 2 kt (1.94 kt or 1 m/s). See paragraph 3 below. *Note: These are good initial settings for pre-event preparedness. As the hurricane comes into radar range, examine the velocities in the eyewall. Settings (as time allows) may be adjusted by 5 or 10 kt increments to produce a clean maximum (a 'bulls-eye') in the area of the velocity maximum. This velocity maximum is usually found on the right side of the eyewall (right side defined as standing behind the hurricane and looking forward along the direction of motion).*

3. If velocities are expected to exceed 124 kt, increase the velocity increment from 1 to 2 kt.

UCP commands:	RD, PR	(turn off auto pulse repetition frequency (PRF))
	V	(display current VCP)
	V, 1.94	(switch velocity measurement increment (VMI) of
		current VCP)
	Ε	(save edits)
	RD, DO, 0	(download modified VCP)
	RD, PR	(turn on auto PRF)

Note: If the velocity increment is 1 kt, Table 5 above applies; if the velocity increment is 2 kt, Table 7 above applies.

- 4. Allow non-associated Principal User Processors (NAPUP) (e.g. TPC/NHC) access to:
 - a. 8-data level Velocity product (product #24).
 - b. 0.54 nm Composite Reflectivity product (product #37).

These may be added to the Generation and Distribution Control list, Adaptation list 'A,' with a 'Y' in the NAPUP column. (Note: SRM, product #56, should already appear with a 'Y' for NAPUP.

UCP commands: then	AD, WXN M, 9 (mo		,		
SLICE -2.0	GEN ARG 1	AUT C 0	AUT STO 1	STO TIM 60 Y (con't)	NA PUP
then	M, 22	(modi	fy line 22)		
SLICE	GEN ARG 1	AUT C 0	AUT STO 1	STO TIM 60 Y	NA PUP
then	E G, R, A G, E (sav	· •	ce current li	st with copy of c	hanges)

5. Make certain that Archive II is active.

6. If range-folding is obscuring velocities beyond about 70-80 nm, shown in extreme cases as a solid purple band surrounding the 'good' velocities, auto-PRF is not working effectively. Consider turning auto PRF off. Auto PRF uses only the 4 highest PRFs (5 through 8). To alleviate the purple band problem and extend the range of usable velocities, set PRF to PRF #4.

UCP commands:	RD, PR (turn off auto PRF)	
	F1	(return to main menu)
	\mathbf{V}	(enter VCP menu)
	S, 94	(set Rmax to 94 nm)
	Ε	(save edits)
then	F1	(return to main menu)
	RD, DO, 0	(down load the modified VCP)

To return to normal: **RD**, **PR** (turn auto PRF back on)

7. Applications terminal, associated PUPs (APUP):

a. <u>Suggested minimum</u> routine product set (RPS) lists follow these instructions. Sites may wish to add Mesocyclone (M), Tornadic Vortex Signature (TVS), Storm Tracking (STI), and Echo Tops (ET) to the list. Storm Relative Velocity products (SRM, SRR) should be generated as One-Time Requests, with storm motion determined by the forecaster. The system software may not be able to produce a useful motion due to the rotation of the tropical cyclone. One-Hour Precip (looped) can also be useful in finding the tropical cyclone center in poorly defined cases.

b. Initiate a local product archive (Archive IV). This will copy the PUP database onto the optical disk for later assessment. This record has proven to be extremely useful even if Archive II is also running and can become crucial if Archive II fails.

Most important here, for <u>both</u> APUPs and NAPUPs, is the <u>8-data level velocity product</u>, and, in the event of velocities exceeding 124 knots, changing the <u>velocity increment from 1 to 2 knots</u>.

The advantage of using the 8-level velocity product is that the location of strong hurricane force winds can be displayed, while leaving the standard 16-level velocity product (-64 kt to +64 kt) for display of surrounding areas. The data resolution (i.e., "width" of the display levels) is maintained to aid identification of mesocyclones which may occur in rainbands.

Note that the key 8-level velocity product and the 0.54 nm composite reflectivity product are <u>not</u> available to non-associated users (e.g. TPC) by <u>default</u>, although some stations may already have granted access. These products can be made available to NAPUPs by inserting them into the Generation and Distribution Control list. Ideally, this amendment to the distribution list would be done in anticipation of an event, so that everything is ready to go should a hurricane approach. Again, local Unit Radar Coordinator approval should be sought as necessary--in advance--so that the change can be made operationally as the need arises.

<u>Additional note</u>: For improved WSR-88D algorithm performance during tropical cyclone events, the Threshold Pattern Vector (TPV) adaptable parameter for the Mesocyclone algorithm should be reduced to improve detection of small diameter features. From the main menu:

UCP commands:	AD, ******, M, ******, M (display the mesoscale adaptable
	parameter menu)
change	TPV (page forward to page 2) to 6
then E	(save edits)

The default Z-R relationship does not perform well in tropical cyclones. Change the default Z-R $(300R^{1.4})$ to the tropical Z-R, $(250R^{1.2})$ to provide better precipitation estimates.

From the main menu:

UCP commands: AD,*****, M, *****, Z (display Z-R parameters) then change CZM to 250 and change CZP to 1.2 then E (save edits)

Table H-1. Suggested minimum WSR-88D RPS lists for tropical cyclones.

Tropical cyclone range > 124 nm

Product	Elevation angle	Data resolution	Data levels
Base Reflectivity	0.5°	1.1 nm	16
	1.5	1.1 nm	16
	0.5	0.54 nm	16
	1.5	0.54 nm	16
	2.4	0.54 nm	16
	3.4	0.54 nm	16
	0.5	0.54	1.6
Base velocity	0.5	0.54 nm	16
	1.5	0.54 nm	16
	2.4	0.54 nm	16
	0.5	0.54 nm	8
Composite			
Reflectivity		0.54 nm	16
VIL, Storm Total Pred	cip		

Tropical cyclone range 62 - 124 nm				
Product	Elevation angle	Data resolution	Data levels	
Base Reflectivity	0.5° 0.5 1.5 2.4 3.4 6.0	1.1 nm 0.54 nm 0.54 nm 0.54 nm 0.54 nm 0.54 nm	16 16 16 16 16 16	
Base velocity	0.5 1.5	0.54 nm 0.54 nm	16 16	
Product	Elevation angle	Data resolution	Data levels	
Base Velocity (con't)	2.4 3.4 0.5	0.54 nm 0.54 nm 0.54 nm	16 16 8	
Composite Reflectivity0.54 nm16VIL, Storm Total Precip16				
Product Base Velocity (con't) Composite Reflectivity	1.5 <u>Elevation angle</u> 2.4 3.4 0.5	0.54 nm Data resolution 0.54 nm 0.54 nm 0.54 nm	16 <u>Data levels</u> 16 16 8	

Tropical cyclone range > 32 - 62 nm

Product	Elevation angle	Data resolution	Data levels	
Base Reflectivity	0.5°	1.1 nm	16	
	0.5	0.54 nm	16	
	1.5	0.54 nm	16	
	2.4	0.54 nm	16	
	4.3	0.54 nm	16	
	6.0	0.54 nm	16	
Base velocity	0.5	0.54/0.27 nm	16	
	1.5	0.54/0.27 nm	16	
	2.4	0.54 nm	16	
	4.3	0.54 nm	16	
	0.5	0.54 nm	8	
Composite				
Reflectivity		0.54 nm	16	
VIL, Storm Total	Precip			

Product	Elevation angle	Data resolution	Data levels	
Base Reflectivity	0.5°	1.1 nm	16	
•	0.5	0.54 nm	16	
	1.5	0.54 nm	16	
	2.4	0.54 nm	16	
	3.4	0.54 nm	16	
	6.0	0.54 nm	16	
	9.9	0.54 nm	16	
Product	Elevation angle	Data resolution	Data levels	
Base velocity	0.5	0.54/0.27/0.13 nm	16	
-	1.5	0.54/0.27 nm	16	
	2.4	0.54 nm	16	
	0.5	0.54 nm	8	
	1.5	0.54 nm	8	
Composite				
Reflectivity		0.54 nm	16	
VIL, Storm Total Precip				

Tropical cyclone range 0 - 32 nm

APPENDIX I

TELEPHONE AND TELETYPE LISTING

DEPARTMENT OF COMMERCE

AGENCY	LOCATION	TTY^1	TELEPHONE
Alternate NHC (NCEP, HPC)	Camp Springs, MD	В	COM 301-763-8201
AOC	Tampa Bay, FL		COM 813-828-3310
CPHC - Forecaster and Warning Desk - Admin - Dir/Coord - Operations	Honolulu, HI	В	COM808-973-5284COM808-973-5270COM808-973-5272FAX808-973-5281
CPHC Satellite Coordinator	Honolulu, HI	В	COM 808-973-5285
NWSO Tiyan, Guam Forecast Warning Desk	Tiyan, Guam		COM 671-471-7398
NDBC - Data Systems Division	SSC, MS		COM 228-688-1720
NESDIS SAB	Camp Springs, MD	В	COM 301-763-8444
NHC	Miami, FL	AB	COM 305-229-4470
TAFB Lead Forecaster (TPC/NHC)	Miami, FL	AB	COM 305-229-4425
Hydrometeorological Prediction Center (HPC)	Camp Springs, MD	В	COM 301-763-8096
NCEP Senior Duty Met (Data QC)	Camp Springs, MD	В	COM 301-763-8298
NWS Hydrometeorological Services Core (Headquarters)	Silver Spring, MD		COM 301-713-1726 FAX 301-713-1598
	INTERDEPARTMENTAL		
OFCM	Silver Spring, MD		COM 301-427-2002 DSN 851-1460

¹ A AWDS

B AWIPS

DEPARTMENT OF DEFENSE

AGENCY	LOCATION	TTY	TELEPHONE
AFWA	Offutt AFB, NE	AB	COM 402-294-2586 DSN 271-2586
CARCAH OLA, 53 WRS	Miami, FL	А	COM 305-229-4474 DSN 434-3420
FACSFAC VACAPES OAC	Oceana, VA		COM 804-433-1233 DSN 433-1233
FACSFAC Roosevelt Roads	Roosevelt Roads, PR		COM 787-865-7007 DSN 831-7007/5202/5203
17 OSS/OSW	Hickam AFB, HI	A DSN	COM 808-449-4127 315-449-4127
325 OSS/OSW (Southeast Air Defense Sector/WE)	Tyndall AFB, FL	А	COM 904-283-2845 DSN 523-2845
Keesler AFB Command Post	Keesler AFB, MS		COM 228-377-4330 DSN 597-4330
NAVLANTMETOCCEN	Norfolk, VA		COM 757-444-7583/7750 DSN 564-7583/7750
JTWC (Weather Monitor)	Pearl Harbor, HI	А	COM808-474-2320COM808-471-3533DSN471-3533
53 WRS/DO	Keesler AFB, MS	А	COM 228-377-2409 DSN 597-2409
53 WRS (Office)	Keesler AFB, MS		COM 228-377-3207 DSN 597-3207
53 WRS (Alternate CARCAH)	Keesler AFB, MS	А	COM 228-377-1939 DSN 597-1939

	ARTCC		ARTCC PHONE DIRECTOR	Ý
	ID	TMO	ADMINISTRATION	AREA MANAGER
ANCHORAGE	ZAN	907-269-1108	907-269-1137	907-269-1103
ALBUQUERQUE	ZAB	505-856-4590	505-856-4500	505-856-4500
CHICAGO	ZAU	708-906-8268	708-906-8220	708-906-8341
BOSTON	ZBW	603-886-7666	603-886-7675	603-886-7635
WASHINGTON	ZDC	703-771-3471	703-771-3440	703-771-3470
DENVER	ZDV	303-651-4246	303-651-4261	303-651-4248
FT. WORTH	ZFW	817-858-7537	817-858-7520	817-858-7503
HOUSTON	ZHU	713-230-5577	713-230-5540	713-230-5560
INDIANAPOLIS	ZID	317-247-2243	317-247-2222	317-247-2242
JACKSONVILLE	ZJX	904-549-1543	904-549-1578	904-549-1537
KANSAS CITY	ZKC	913-791-8505	913-791-8450	913-791-8500
LOS ANGELES	ZLA	805-265-8250	805-265-8200	805-265-8205
SALT LAKE CITY	ZLC	801-320-2581	801-320-2500	801-320-2560
MIAMI	ZMA	305-716-1540	305-716-1500	305-716-1588
MEMPHIS	ZME	901-368-8250	901-368-8103	901-368-8234
MINNEAPOLIS	ZMP	612-463-5116	612-463-5130	612-463-5180
NEW YORK	ZNY	516-468-1010	516-468-1001	516-468-1080
OAKLAND	ZOA	510-745-6332	510-745-6475	510-745-6331
CLEVELAND	ZOB	216-774-0228	216-774-0119	216-774-0226
SEATTLE	ZSE	206-351-3525	206-351-3500	206-351-3520
ATLANTA	ZTL	404-946-7697	404-946-7883	404-946-7622
HONOLULU	HNL	N/A	808-734-6667	
SAN JUAN	SJU		787-253-4567	Note:
TORONTO	YYZ		800-837-3801	TMO - Traffic Management Officer
MONTREAL	YUL		514-636-3289	Area Manager - Watch
MONCTON	YOM		506-851-7381	Supervisor ARTCC - Air Route Traffic
OTTAWA	YOW		613-954-7425	Control Center
WINNIPEG	YWG		203-983-8338	
EDMONTON	YEG		403-890-8397	
GANDER	YQX		709-256-6770	
VANCOUVER	YVR		604-666-6673	

AIR TRAFFIC OPERATIONS ATO-100	COM 202-267-9320
AIR TRAFFIC MANAGEMENT SERVICE AIR TRAFFIC CONTROL SYSTEM COMMAND CENTER - ATO 200	COM 703-904-4401 800-333-4286
HERNDON, VA. CENTRAL ALTITUDE RESERVATION FUNCTION (CARF)	703-904-4427 DSN 725-3331/725-3333
NATIONAL NOTAM CENTER WASHINGTON, D.C.	202-267-3390
ATCSCC NATIONAL OPERATIONS MANAGER (NOM)	703-904-4525/703-904-4953 800-333-4286 MILITARY USE ONLY

CANADIAN OFCF (ARU)

ADMIN HOURS	613-998-6583
TELECONFERENCE	613-954-7425
	613-957-6390
ARU OPS (24 HRS)	613-957-6343
(ATCSCC OF CANADA) 6	13-992-9740
	613-992-7940
	613-992-9751

ARU FAX 613-957-6412

CENTER WEATHER SERVICE UNITS (CWSU) in FAA Coastal Facilities

Boston ARTCC	603-886-7698
New York ARTCC	516-468-1083
Washington ARTCC	703-771-3480
Jacksonville ARTCC	904-549-1839
Miami ARTCC	305-716-1635
Houston ARTCC	713-230-5676
Los Angeles ARTCC	805-265-8258
Oakland ARTCC	510-745-3457
Seattle ARTCC	206-351-3741
Anchorage ARTCC	907-269-1145

APPENDIX J

PHONETIC PRONUNCIATION LISTING

CARIBBEAN BASIN

Abaco Anguilla Antigua Antilles Aruba Azores Bahamas Barahona Barbuda Barranquilla Basse-Terre Bermuda Biloxi Bimini Bonaire Cap Haitien Caracas Caribbean Castries Cayman Charlotte Amalie Cozumel Curacao Dominica Eleuthera Exuma Flores Fort de France Grenada Guadaloupe Guatemala Leeward Maracaibo Maracay Marigot Mayaguez Merida Miami Montego Montserrat Nicaragua Ocho Rios Oranjestad Paramaribo Parguera Pointe-a-Pitre Ponce Port-au-Prince Saba Sao Miguel (Azores) St. Croix St. Lucia Soufriere Surinam Tampico Tela Tobago Yucatan

AB-a-KO ang-GWIL-a an-TEE-gua an-TILL-leez ah-ROO-ba uh-ZOHRZ ba-HAHM-ahs ba-ra-HO-na bar-BOO-dah bahr-rahn-KEE-yah baha-TER ber-MYOO-da bi-LUX-ee BIM-i-ni ba-NAIR kahp ah-ee-SYAN kah-RAH-kahs kar-a-BE-an KAS-tree kay-MAHN SHAR-lot a-MAHL-ye koh-soo-MEL koor-a-SOH dom-i-NEE-ka el-OO-thera ek-SOO-ma FLO-rish for-de-FRAHCS gre-NAY-dah GWAH-deh-loop gwaht-eh-MAH-la LEE-ward mar-a-KYE-boh mah-rah-KYE ma-ree-GOH may-yah-GWAYS MAY-re-thah mye-AM-ee mon-TEE-go mont-se-RAT nik-a-RAH-gwah OH-cho REE-os o-RAHN-yuh-stat par-a-MAR-i-boh par-GWER-a pwan-ta-PEE-tr PON-sa port-oh-PRINS SAH-ba soun ME-gel SAINT croy SAINT LOO-she-a soo-free-AR SOOR-i-nam tam-PEE-ko TAY-lah to-BAY-go yoo-ka-TAN

APPENDIX K

ACRONYMS/ABBREVIATIONS

-A-

AB	Data type header for Tropical Weather Outlook
ADWS	Automatic Digital Weather Switch
AFB	Air Force Base
AFOS	Automation of Field Operations and Services
AFRC	Air Force Reserve Command
AFSATCOM	Air Force Satellite Communications System
AFWA	Air Force Weather Agency
AIM	Airman's Information Manual
AMOS	Automated Meteorological Observing Station
AMSU	Advanced Microwave Sounding Unit
AOC	Aircraft Operations Center (NOAA)
APT	Automatic Picture Transmission
ARGOS	Argos, Inc., a French data collection system
ARSA	Airport Radar Service Area
ARTCC	Air Route Traffic Control Center
ARWO	Aerial Reconnaissance Weather Officer
APUP	Associated Principal User Processor (WSR-88D)
ASDL	Aircraft-to-Satellite Data Link
ATC	Air Traffic Control
ATCSCC	Air Traffic Control System Command Center
AVHRR	Advanced Very High Resolution Radiometer
AWDS	Automated Weather Distribution System
AWIPS	Advanced Weather Interactive Processing System
AWN	Automated Weather Network

-C-

Chief, Aerial Reconnaissance Coordination, All Hurricanes
Central Altitude Reservation Function
Current Intensity
Coastal-Marine Automated Network
Commercial (telephone)
Continental United States
Central Pacific Hurricane Center
degree/degrees Celsius

-D-

DA	Daylight Ascending

DCS	Data Collection System
deg	degree (latitude or longitude)
Det	detachment
DMSP	Defense Meteorological Satellite Program
DOC	Department of Commerce
DOD	Department of Defense
DOT	Department of Transportation
DPTD	departed
DROP	dropsonde/dropwindsonde
DSN	Defense Switched Network (formerly AUTOVON)
DTG	date/time group

-E-

EDT	Eastern Daylight Time
ESA	European Space Agency
ETA	Estimated Time of Arrival
ETD	Estimated Time of Departure

-F-

FAA	Federal Aviation Administration
FACSFAC	Fleet Aerial Control and Surveillance Facility
FCM	Federal Coordinator for Meteorological Services and Supporting
	Research
FCMSSR	Federal Committee for Meteorological Services and Supporting
	Research
FCST	forecast
FCSTR	forecaster
FL	flight level
FLT LVL	flight level
FMH	Federal Meteorological Handbook
FNMOC	Fleet Numerical Meteorology and Oceanography Center (USN)
ft	foot/feet
FTS	Federal Telephone System

-G-

GAC	Global Area Coverage
GOES	Geostationary Operational Environmental Satellite
GMDSS	Global Maritime Distress and Safety System
GMS	Geostationary Meteorological Satellite
GTS	Global Telecommunications System

HA	High Accuracy
HD	High Density
HDOB	High Density Observation
HF	High Frequency
hPa	hectopascal/hectopascals
h	hour/hours
HLS	Hurricane Local Statement
HNL	Honolulu (CPHC)
HPC	Hydrometeorological Prediction Center (NCEP)
HRD	Hurricane Research Division (NOAA/OAR/ERL/AOML)
HRPT	High Resolution Picture Transmission
	-I-
ICAO	International Civil Aviation Organization
ICMSSR	Interdepartmental Committee for Meteorological Services and Supporting Research
ID	identification
IFR	Instrument Flight Rules
INIT	initials
IR	Infrared
IWRS	Improved Weather Reconnaissance System
	-J-
JTWC	Joint Typhoon Warning Center
	-K-
km	kilometer/kilometers
KBIX	ICAO identifier for Keesler AFB, MS
KMIA	ICAO identifier for Miami, FL
KMKC	ICAO identifier for Kansas City, MO WSFO
KNEW	ICAO identifier for New Orleans, LA WSFO
KNHC	ICAO identifier for the Tropical Prediction Center/National
	Hurricane Center, Miami, FL
KSFO	ICAO identifier for San Francisco, CA
kt	knot/knots
KWAL	ICAO identifier for Wallops Island, VA

-H-

-L-

LAC	Local Area Coverage
LF	Light Fine (satellite data terminology)
LI	Long Island
LS	Light Smooth (satellite data terminology)

-M-

m	meter/meters
MANOP	communications header
MAX	maximum
METEOSAT	European Space Agency geostationary meteorological satellite
min/MIN	minute
MINOB	Minute Observation
MOU	Memorandum of Understanding
MPC	Marine Prediction Center (NCEP)
mph	mile/miles per hour
MVMT	movement

-N-

NAPUP NASA NAVLANTMETOCCEN NAVLANTMETOCDET NAVLANTMETOCFAC NAVMETOCCOM NAVMETOCCOM NAVPACMETOCCEN NAVTRAMETOCFAC NCEP NCO NDBC NESDIS NFDC NHC NHOP NLT nm	Non-associated Principal User Processor (WSR-88D) National Aeronautics and Space Administration Naval Atlantic Meteorology and Oceanography Center Naval Atlantic Meteorology and Oceanography Detachment Naval Atlantic Meteorology and Oceanography Facility Naval Meteorology and Oceanography Command <i>Naval Oceanographic Office</i> Naval Pacific Meteorology and Oceanography Center Naval Training Meteorology and Oceanography Facility National Centers for Environmental Prediction (NOAA/NWS) NCEP Central Operations National Data Buoy Center National Environmental Satellite, Data, and Information Service National Flight Data notice to airman Center National Hurricane Center National Hurricane Operations Plan Not Later Than nautical miles
NOAA	National Oceanic and Atmospheric Administration
NOM	National Operations Manager (FAA)
NSC	NOAA Science Center
NSTL	National Space Technology Laboratories (NASA)
NWS	National Weather Service

-0-			
OAC	Oceanic Aircraft Coordinator (USN)		
OB	observation		
OFCM	Office of the Federal Coordinator for Meteorological Services and		
	Supporting Research		
OSDPD	Office of Satellite Data Processing and Distribution (NESDIS)		
OSF	Operational Support Facility (WSR-88D)		
OSS	Operations Support Squadron (USAF)		
	-P-		
PA	Public Affairs		
PANC	ICAO identifier for Anchorage, AK		
PCN	Position Confidence Number		
PHFO	ICAO identifier for Honolulu, HI		
POD	Plan of the Day		
POES	Polar Orbiting Environmental Satellite		
PRF	pulse repetition frequency (WSR-88D)		
	The state of the s		
	-R-		
RECCO	Reconnaissance Code		
RECON	reconnaissance		
REQT	requested		
RPS	routine product set (WSR-88D)		
RSMC	Regional/Specialized Meteorological Center (WMO)		
	-S-		
SAB	Satellite Analysis Branch		
SFC	surface		
SFDF	Satellite Field Distribution Facility		
SLP	Sea Level Pressure		
SSM/I	Special Sensor Microwave Imager (DMSP)		
SSM/T	Special Sensor Microwave Temperature Sounder		
SST	Sea Surface Temperature		
SPC	Storm Prediction Center (NCEP)		
SVD	Supplementary Vortex Data		
	-T-		
TAFB	Tropical Analysis Forecast Branch (TPC)		
TCD	Tropical Cyclone Discussion		
TCPOD	Tropical Cyclone Plan of the Day		
TD	Tropical Depression		
TEMP	temperature		

TEMP TEMP DROP TF TKO TMO T-number TOVS TPC TS TWO	temporary Dropwindsonde Code Thermal Fine takeoff Traffic Management Officer in air route centers and towers Tropical classification number TIROS-N Operational Vertical Sounder Tropical Prediction Center Thermal Smooth Tropical Weather Outlook	
	-U-	
UCP UHF US/U.S. USAF USCG USN UTC	unit control position (WSR-88D) Ultra High Frequency United States United States Air Force United States Coast Guard United States Navy Universal Coordinated Time	
-V-		
VAS VCP VDM VDUC VIS VISSR VISSR VMI VTPR	VISSR Atmospheric Sounder volume coverage pattern (WSR-88D) Vortex Data Message VAS Data Utilization Center Visible Visible and Infrared Spin Scan Radiometer velocity measurement increment (WSR-88D) Vertical Temperature Profile Radiometer	
-W-		
WEFAX WESTPAC WMO WND WO WRS WSS WSD WSFO WSR-88D WT WW	Weather Facsimile Western Pacific World Meteorological Organization wind Data type header for special tropical disturbance statements Weather Reconnaissance Squadron Weather Squadron Wind Speed and Direction (data buoy) Weather Service Forecast Office Weather Surveillance Radar-1988 Doppler Data type header for hurricane bulletins Data type header for subtropical storm bulletins	

		-X-
XMTD	transmitted	
		-Z-
		-7-
Z	Zulu (UTC)	

APPENDIX L

GLOSSARY

-A-

Agency. Any Federal agency or organization participating in the tropical cyclone warning service.

- **Airport Radar Service Area** (ARSA). Regulatory airspace surrounding designated airports wherein ATC provides radar vectoring and sequencing on a full-time basis for all IFR and VFR aircraft. The service provided in an ARSA is called ARSA Service which includes: IFR/IFR-standard IFR separation; IFR/VFR-traffic advisories and conflict resolution; and VFR/VFR-traffic advisories and, as appropriate, safety alert. The Airman's Information Manual (AIM) contains an explanation of ARSA. The ARSA's are depicted on VFR aeronautical charts.
- **Air Traffic Control System Command Center** (ATCSCC). The facility responsible for the realtime command, control, and oversight of air traffic activity within the National Airspace System. The ATCSCC is a 24 hour a day, 7 day a week operation.

Area Manager. Supervisor in charge of air route traffic control center or airport tower, shift to shift.

-C-

- **Center Fix**. The location of the center of a tropical or subtropical cyclone obtained by means other than reconnaissance aircraft penetration. See also Vortex Fix.
- **Controlled Airspace**. An airspace of defined dimensions within which air traffic control service is provided to IFR flights and to VFR flights in accordance with the airspace classification.
 - a. Controlled airspace is a generic term that covers Class A, Class B, Class C, Class D, and Class E airspace.
 - b. Controlled airspace is also that airspace within which all aircraft operators are subject to certain pilot qualifications, operating rules, and equipment requirements in FAR Part 91 (for specific operating requirements, please refer to FAR Part 91). For IFR operations in any class of controlled airspace, a pilot must file an IFR flight plan and receive an appropriate ATC clearance. Each Class B, Class C, and Class D airspace area designated for an airport contains at least one primary airport around which the airspace is designated (for specific designations and descriptions of the airspace classes, please refer to FAR Part 71).
 - c. Controlled airspace in the United States is designated as follows:

CLASS A: Generally, that airspace from 18,000 feet MSL up to and including FL 600, including the airspace overlying the waters within 12 nautical miles of the coast of the 48 contiguous States and Alaska. Unless otherwise authorized, all persons must operate their aircraft under IFR.

CLASS B: Generally, that airspace from the surface to 10,000 feet MSL surrounding the nations's busiest airports in terms of airport operations or passenger enplanements. The configuration of each Class B airspace area is individually tailored and consists of a surface area and two or more layers (some Class B airspaces areas resemble upside-down wedding cakes), and is designed to contain all published instrument procedures once an aircraft enters the airspace. An ATC clearance is required for all aircraft to operate in the area, and all aircraft that are so cleared receive separation services within the airspace. The cloud clearance requirement for VFR operations is "clear of clouds."

CLASS C: Generally, that airspace from the surface to 4,000 feet above the airport elevation (charted in MSL) surrounding those airports that have an operational control tower, are serviced by a radar approach control, and that have a certain number of IFR operations or passenger enplanements. Although the configuration of each Class C area is individually tailored, the airspace usually consists of a surface area with a 5 nautical mile (NM) radius, an outer circle with a 10 NM radius that extends from 1,200 feet to 4,000 feet above the airport elevation and an outer area. Each person must establish two-way radio communications with the ATC facility providing air traffic services prior to entering the airspace and thereafter maintain those communications while within the airspace. VFR aircraft are only separated from IFR aircraft within the airspace. (See OUTER AREA).

CLASS D: Generally, that airspace from the surface to 2,500 feet above the airport elevation (charted in MSL) surrounding those airports that have an operational control tower. The configuration of each Class D airspace area is individually tailored and when instrument procedures are published, the airspace will normally be designed to contain the procedures. Arrival extensions for instrument approach procedures may be Class D or Class E airspace. Unless otherwise authorized, each person must establish two-way radio communications with the ATC facility providing air traffic services prior to entering the airspace and thereafter maintain those communications while in the airspace. No separation services are provided to VFR aircraft.

CLASS E: Generally, if the airspace is not Class A, Class B, Class C, or Class D, and it is controlled airspace, it is Class E airspace. Class E airspace extends upward from either the surface or a designated altitude to the overlying or adjacent controlled airspace. When designated as a surface area, the airspace will be configured to contain all instrument procedures. Also in this class are Federal airways, airspace beginning at either 700 or 1,200 AGL used to transition to/from the terminal or en route environment, en route domestic, and offshore airspace areas designated below 18,000 feet MSL. Unless designated at a lower altitude, Class E airspace begins at 14,500 MSL over the United States, including that airspace overlying the waters within 12 nautical miles of the 48 contiguous States and Alaska, up to, but not including 18,000 MSL, and the airspace above FL 600.

Cyclone. An atmospheric closed circulation rotating counter-clockwise in the Northern Hemisphere.

-E-

- **Eye**. The relatively calm center of the tropical cyclone that is more than one half surrounded by wall cloud.
- **Eye Wall**. An organized band of cumuliform clouds immediately surrounding the center of a tropical cyclone. Eye wall and wall cloud are used synonymously.

-H-

- **High Density/High Accuracy (HD/HA) Data**. Those data provided by automated airborne systems--WP-3s or WC-130s equipped with the Improved Weather Reconnaissance System.
- **Hurricane/Typhoon**. A warm-core tropical cyclone in which the maximum sustained surface wind speed (l-min mean) is 64 kt (74 mph) or more.
- **Hurricane Season**. The portion of the year having a relatively high incidence of hurricanes. The seasons for the specific areas are as follows:

• Atlantic, Caribbean,	
and the Gulf of Mexico	June 1 to November 30
Eastern Pacific	May 15 to November 30

Central Pacific June 1 to November 30

Hurricane Warning Offices. The designated hurricane warning offices follow:

- National Hurricane Center, Miami, Florida
- Central Pacific Hurricane Center, Honolulu, Hawaii

Hurricane Warning. A warning that sustained winds of 64 kt (74 mph) or higher associated with a hurricane are expected in a specified coastal area in 24 hours or less. A hurricane warning can remain in effect when dangerously high water or a combination of dangerously high water and exceptionally high waves continue, even though winds may be less than hurricane force.

Hurricane Watch. An announcement for specific coastal areas that a hurricane or an incipient hurricane condition poses a possible threat, generally within 36 hours.

-I-

ICAO-Controlled Airspace. An airspace of defined dimensions within which air traffic control service is provided to IFR flights and to VFR flights in accordance with the airspace classification. (*Note: Controlled airspace is a generic term which covers Air Traffic Service airspace Classes A, B, C, D, and E*).

Major Hurricane. A "major" hurricane is one that is classified as a Category 3 or higher.

- *Maximum 1-Min Sustained Surface Wind*. When applied to a particular weather system, refers to the highest 1-minute average wind (at an elevation on 10 meters with an unobstructed exposure) associated with that weather system at a particular point in time.
- **Micronesia**. An area defined by the Commonwealth of the Northern Marianas Islands, the Republic of Palau, the Federated States of Micronesia, and the Republic of the Marshall Islands.
- Miles. The term "miles" used in this plan refers to nautical miles (nm) unless otherwise indicated.
- **Mission Identifier**. The nomenclature assigned to tropical and subtropical cyclone aircraft reconnaissance missions for weather data identification. It's an agency-aircraft indicator followed by a Chief, Aerial Reconnaissance Coordination, All Hurricanes (CARCAH) assigned mission-system indicator.

-N-

National Operations Manager. Supervisor in charge of the overall operation of the Air Traffic Control System Command Center.

-P-

Present Movement. The best estimate of the movement of the center of a tropical cyclone at a given time and at a given position. This estimate does not reflect the short-period, small-scale oscillations of the cyclone center.

-R-

- **Reconnaissance Aircraft Sortie**. A flight that meets the requirements of the tropical cyclone plan of the day.
- **Relocated**. A term used in an advisory to indicate that a vector drawn from the preceding advisory position to the latest known position is not necessarily a reasonable representation of the cyclone's movement.

-S-

Storm Surge. An abnormal rise in sea level accompanying a hurricane or other intense storm, and whose height is the difference between the observed level of the sea surface and the level that would have occurred in the absence of the cyclone. Storm surge is usually estimated by subtracting the normal or astronomic tide from the observed storm tide.

- **Storm Tide**. The actual level of sea water resulting from the astronomic tide combined with the storm surge.
- **Subtropical Cyclone**. A low pressure system that develops over subtropical waters that initially has a non-tropical circulation but in which some elements of tropical cyclone cloud structure are present.
- **Subtropical Depression**. A subtropical cyclone in which the maximum sustained surface wind speed (l-min mean) is 33 kt (38 mph) or less.
- **Subtropical Storm**. A subtropical cyclone in which the maximum sustained surface wind speed (1-min mean) is 34 kt (39 mph) or greater.
- **Super Typhoon**. A "super" typhoon is one that is classified as having winds of 130 kts (150 mph) or greater.

Sustained Surface Wind. The 1-minute averaged wind at the 10-meter elevation with an unobstructed exposure.

Synoptic Surveillance (formerly Synoptic Track). Weather reconnaissance mission flown to provide vital meteorological information in data sparse ocean areas as a supplement to existing surface, radar, and satellite data. Synoptic flights better define the upper atmosphere and aid in the prediction of tropical cyclone motion and intensity.

-T-

- **Traffic Management Specialist**. ATCSCC personnel responsible for the active management of traffic throughout the National Airspace System.
- **Tropical Cyclone**. A warm-core, nonfrontal low pressure system of synoptic scale that develops over tropical or subtropical waters and has a definite organized surface circulation.
- **Tropical Cyclone Plan of the Day.** A coordinated mission plan that tasks operational weather reconnaissance requirements during the next 1100 to 1100Z UTC day or as required, describes reconnaissance flights committed to satisfy both operational and research requirements, and identifies possible reconnaissance requirements for the succeeding 24-hour period.
- **Tropical Depression**. A tropical cyclone in which the maximum sustained surface wind speed (1-min mean) is 33 kt (38 mph) or less.
- **Tropical Disturbance**. A discrete tropical weather system of apparently organized convection--generally 100 to 300 mi in diameter--originating in the tropics or subtropics, having a nonfrontal migratory character, and maintaining its identity for 24 hours or more. It may or may not be associated with a detectable perturbation of the wind field.

- **Tropical Storm**. A tropical cyclone in which the maximum sustained surface wind speed (l-min mean) ranges from 34 kt (39 mph) to 63 kt (73 mph).
- **Tropical Storm Warning**. A warning for tropical storm conditions including sustained winds within the range of 39 to 73 mph (34 to 63 kt) that are expected in a specified coastal area within 24 hours or less.
- **Tropical Storm Watch**. An announcement that a tropical storm poses or tropical storm conditions pose a threat to coastal areas generally within 36 hours. A tropical storm watch should normally not be issued if the system is forecast to attain hurricane strength.
- **Tropical Wave**. A trough or cyclonic curvature maximum in the trade-wind easterlies. The wave may reach maximum amplitude in the lower middle troposphere or may be the reflection of an upper tropospheric cold low or equatorial extension of a middle latitude trough.
- **Tropical Weather System**. A designation for one of a series of tropical weather anomalies. As such, it is the basic generic designation, which in successive stages of intensification, may be classified as a tropical disturbance, wave, depression, storm, or hurricane.
- **Typhoon/Hurricane**. A warm-core tropical cyclone in which the maximum sustained surface wind speed (l-min mean) is 64 kt (74 mph) or more.

-U-

Uncontrolled Airspace (Class G Airspace). That portion of the airspace that has not been designated as Class A, Class B, Class C, Class D, or Class E and within which Air Traffic Control has neither the authority nor the responsibility for exercising control over air traffic.

-V-

Vortex Fix. The location of the surface and/or flight level center of a tropical or subtropical cyclone obtained by reconnaissance aircraft penetration. See Center Fix, also.

-W-

Wall Cloud. An organized band of cumuliform clouds immediately surrounding the center of a tropical cyclone. Wall cloud and eye wall are used synonymously.

APPENDIX M

DISTRIBUTION

DEPARTMENT OF COMMERCE

NATIONAL OCEANIC AND ATMOSPHERIC ADMINISTRATION

Administration Office, Aircraft Operations Center (AOC)	20
Assistant Administrator for Satellite and Information Services (E)	2
Director, National Climatic Data Center (E/CC)	2
Chief, Library and Information Services Division (E/OC4)	4
Chief, Satellite Services Division (E/SP2)	1
Chief, Library Division MASC (MC5)	2
Assistant Administrator for Ocean Svcs and Coastal Zone Management (N)	1
Director, Office of Public Affairs, NOAA (PA)	2
Assistant Administrator for Oceanic and Atmospheric Research (R)	1
Director, Environmental Research Laboratories (R/E/FS)	4
Chief, International Programs (R/E/FS7)	2
Director, AOML Hurricane Research Division (R/E/AO)	5
Director, Program Development and Coordination Staff (R/PDC)	2
Assistant Administrator for Weather (W)	1
Director, National Data Buoy Center (W/DB)	6
Director, National Centers for Environmental Prediction (W/NP)	1
Director, Central Operations (W/NP1)	2
Director, Environmental Modeling Center (W/NP2)	1
Deputy Director, Environmental Modeling Center (W/NP2x1)	1
Director, Hydrometeorological Prediction Center (W/NP3)	2
Director, Marine Prediction Center (W/NP4)	2
Director, Tropical Prediction Center (W/NP8)	20
Director, Office of Hydrology (W/OH)	1
Director, Office of Meteorology (W/OM)	1
Chief, International Activities Division (W/IA)	1
Chief, Hydrometeorological Services Core (W/OM12)	20
Director, NWS Eastern Region (W/ER)	50
Director, NWS Central Region (W/CR)	16
Director, NWS Southern Region (W/SR)	56
Director, NWS Western Region (W/WR)	15
Director, NWS Pacific Region (W/PR)	15
NOAA Budget Officer, Office of Management and Budget	1

DEPARTMENT OF DEFENSE

OFFICE OF THE JOINT CHIEFS OF STAFF

Joint Staff/J3/ROD and JRC		2
τ	JNIFIED/SPECIFIED COMMANDS	
USACOM/J335		1
USCENTCOM/J3-W		1
USCINCEUR/J3-OD-WE		1
USFORSCOM/FCJ2-WE		1
USCINCPAC/J316 (ENV.GP)		1
USCINCSO/SCJ3-SWO		1
USTRANSCOM/TCJ3/J4-OW		1
USSOCOM/SOJ3-W		1
USSOUTHCOM		1

DEPARTMENT OF THE AIR FORCE

HQ USAF/XOW	3
HQ ACC/DOW	34
HQ AFMC/DOW	2
HQ AFSPC/DOW	5
HQ AFSOC/DOW	1
HQ AMC/DOW	10
HQ ANGRC/DOSW	48
HQ AOC/XPPD	1
HQ AETC/TTO	2
HQ AETC/DOTW	10
HQ AU/WE	1
HQ AFWA/XO	6
HQ AFCCC/TECH LIBRARY (DOL)	1
HQ PACAF/DOW	6
HQ USSTRATCOM/J-3615	2
HQ USAFE/DOOW	2
15 OSS/OSW	1
45 SPW/XP and SE	4
24 WS/CC	1
45 WS/CC	3
46 WS/CC	2
88 Weather Squadron	1
78 OSS/OSW	1
325 OSS/OSW	1

2
1
2
2

AFRC

HQ USAF/REO	3
HQ AFRC/DOO	2
HQ AFRC/DOT	2
HQ 22AF/DOT/DOTA	2
403 WG/DO	3
53 WRS	75
CARCAH (OL-A 53 WRS)	10

DEPARTMENT OF THE ARMY

HQ Department of the Army/DAMI- POI	2	
Topographic Engineering Center	1	
COE/CEWES-CD-P	1	
607th Weather Squadron	1	

DEPARTMENT OF THE NAVY

Commandant of the Marine Corps (DCS/Aviation)	12
Oceanographer of the Navy	2
NAVMETOCCOM	5
Commanding Officer, NAVOCEANO (N2513)	75
Commanding Officer, NAVLANTMETOCCEN	2
NAVPACMETOCCEN West/JTWC, Guam	2
NAVLANTMETOCFAC Jacksonville	1
NAVTRAMETOCFAC Pensacola	1
CINCLANTFLT (N37)	2
CINCPACFLT (N3WX)	1
COMTHIRDFLT	1
COMFITMATAEWWINGLANT, NAS Oceana, VA	1
Commander, Naval Air Warfare Center, Weapons Division	2
Office of Naval Research (Code 1122MM)	2
NRL, Stennis Space Center, MS	1
NRL, Atmospheric Division, Monterey, CA	2
OPTEVFOR (Code 314)	1
Coastal System Station (Code 05W)	1
AFWTF, Roosevelt Roads, PR	1

DEPARTMENT OF TRANSPORTATION

FEDERAL AVIATION ADMINISTRATION

Air Traffic System Requirements Service ARS-1	1
Air Traffic System Requirements Service/Weather ARW-1	1
Air Traffic Operations ATO-1	3
Air Traffic Operations ATO-110	1
Air Traffic Operations ATO-120	3
Air Traffic Resource Management Program ATX-100/ATX-400	2
Air Traffic Control System Command Center (ATCSCC) ATO-200	9
FAA Regional Air Traffic Division Managers	
AAL-500 Anchorage	1
ACE-500 Kansas City	1
AEA-500 New York	1
AGL-500 Chicago	1
ANE-500 Boston	1
ANM-500 Seattle	1
ASO-500 Atlanta	1
ASW-500 Dallas/Fort Worth	1
AWP-500 Los Angeles	1
Albuquerque ARTCC	2
Atlanta ARTCC	3
Boston ARTCC	3
Honolulu ARTCC	3
Houston ARTCC	3
Jacksonville ARTCC	3
Los Angeles ARTCC	2
Memphis ARTCC	1
Miami ARTCC	3
New York ARTCC	3
Oakland ARTCC	2
San Juan ARTCC	3
Seattle ARTCC	2
Washington ARTCC	2
AMA-500, Oklahoma City, OK	1
AIA-100/AIA-200	3
AOP-4	1
APA-300	3
ARW-100/ARW-200	2
Houston AIFSS	3
Miami (QAS) AIFSS	2
New York AIFSS	1
San Juan AIFSS	2

U.S. COAST GUARD

Commandant, USCG Headquarters (G-NIO)	2
Commandant, USCG (FLAGPLOT)	1
Commander, Atlantic Area, USCG	2
Commander, Pacific Area, USCG	2
Commander, Maintenance and Logistics Command Atlantic	2
Commander, Maintenance and Logistics Command Pacific	1
Commander, First Coast Guard District	1
Commander, Fifth Coast Guard District	2
Commander, (RE) Seventh Coast Guard District	3
Commander, Eighth Coast Guard District	3
Commander, Eleventh Coast Guard District	1
Commander, Fourteenth Coast Guard District	2
Commanding Officer, USCG Air Station, Aquadilla, PR	1
Commanding Officer, USCG Air Station, Atlantic City, NJ	1
Commanding Officer, USCG Air Station, Kapolei, HI	1
Commanding Officer, USCG Air Station, Cape Cod, MA	1
Commanding Officer, USCG Air Station, Clearwater, FL	1
Commanding Officer, USCG Air Station, Corpus Christi, TX	1
Commanding Officer, USCG Air Station, Elizabeth City, NC	1
Commanding Officer, USCG Air Station, Kodiak, AK	1
Commanding Officer, USCG Air Station, McClellan AFB, CA	1
Commanding Officer, USCG Air Station, New Orleans, LA	1
Commanding Officer, USCG Air Station, North Bend, OR	1
Commanding Officer, USCG Air Station, Opa Locka, FL	1
Commanding Officer, USCG Air Station, San Diego, CA	1
Commanding Officer, USCG Air Station, Savannah, GA	1
Commanding Officer, USCG Air Station, Warrenton, OR	1
Commanding Officer, USCG Reserve Training Center	1
DEPARTMENT OF AGRICULTURE	
World Agriculture Outlook Board	1
DEPARTMENT OF ENERGY	
Office of Emergency Management	1
Office of Biological and Environmental Research	1
DEPARTMENT OF INTERIOR	
Bureau of Reclamation, Office of Liaison Engineering and Research	1

Office of Advanced Technology	1
NATIONAL SCIENCE FOUNDATION	
Director, Meteorology Program Director, Atmospheric Sciences Division	1 1
NATIONAL AERONAUTICS AND SPACE ADMINISTRATION	
Goddard Space Flight Center, Code 912 Director, Atmospheric Sciences Division	1 1
FEDERAL EMERGENCY MANAGEMENT AGENCY	
FEMA, Mitigation Directorate FEMA Region I FEMA Region IV	2 1 2
OTHER U.S.	2
General Services Administration, Federal Information Center Congressional Research Service, Library of Congress University of Chicago Library, The Joseph Regenstein Library South Florida Water Management District Natural Hazards Research and Applications Information Center Department of Atmospheric Sciences, Colorado State University Cumberland County Maine Emergency Management Agency Meteorological Services, Inc., Tampa, FL GTE Government Systems Larkin Associates Nash C. Roberts, Jr. Consultants, New Orleans, LA Hurricane and Weather Specialists, Inc., Valrico, FL	1 1 1 1 1 1 1 1 1 1 1 1 1
GOVERNMENT OF CANADA	
Meteorological Operations Division, Canadian Meteorological Centre (AES), Dorval, QU Officer in Charge, METOC Centre, Maritime Command Headquarters, Halifax, NS Base Meteorological Officer, CFB Greenwood, NS Maritime Weather Centre (AES), Bedford NS Atmospheric Environment Service, Downsview, ON Transport Canada, Altitude Reservation Unit Transport Canada, Monkton ACC	1 1 1 1 2 2
UNITED KINGDOM	

DEPARTMENT OF STATE

Assistant Director, Head of Defense Services, Meteorological Office