

NOAA Ocean Observations and Tools for Attributions of Sea Level Changes Along the U.S. East Coast: Ongoing Efforts and Prospective Future

Molly Baringer⁽¹⁾, Gustavo Goni⁽¹⁾, Ricardo Domingues^(2,1), Denis Volkov^(2,1), and William Sweet⁽³⁾

The National Oceanic and Atmospheric Administration (NOAA), along with its national and international bartners, maintains an extensive network of in situ ocean observations that is designed to improve our understanding of ocean variability and its impact on weather, climate, and ecosystems. These observations can also provide critical information on global and regional sea level variability. Some of these observational efforts include, for example, tide gauge stations, XBT Network, Argo Project, Global Drifter Program, and Western Boundary Time Series project. They provide sustained in situ ocean observations that enable extensive research aimed at understanding some of the key drivers of sea level changes along the U.S. East Coast, such as changes in the: (i) upper ocean thermal and saline structure; (ii) Florida Current and Gulf Stream; and (iii) Atlantic Meridional Overturning Circulation (AMOC). Spatial and temporal variability of the Florida Current and Gulf Stream, for example, are known for driving relevant (~20 cm) sea-level changes along the U.S. East Coast on various time-scales. These western boundary currents are continuously monitored using repeated ship-based hydrographic surveys that include XBT, CTD, and LADCP observations, and on a daily record of the Florida Current transport since 1982 based on telephone cables between Florida and the Bahamas. These data enabled identifying recent drives of accelerated with the warming of the upper layer of the Florida Current and Gulf Stream. In order to obtain accurate assessments of sea level changes of attributions to sea level changes in the east coast of the US, plans to expand these efforts include targeted underwater gliders observations with the goal of improving meridional sampling along the Southeast U.S. Coast between the Florida keys (~24.5°N) and North Carolina (~32°N). The proposed targeted observations will be designed to study changes occurring at frequencies higher than the seasonal cycle, which include episodic elevated sea level events and that are dominant along the record. In this presentation, an brief overview of ongoing and future efforts by NOAA in support of monitoring and understanding sea level changes along the U.S. East Coast is also provided.

Ocean Observing System




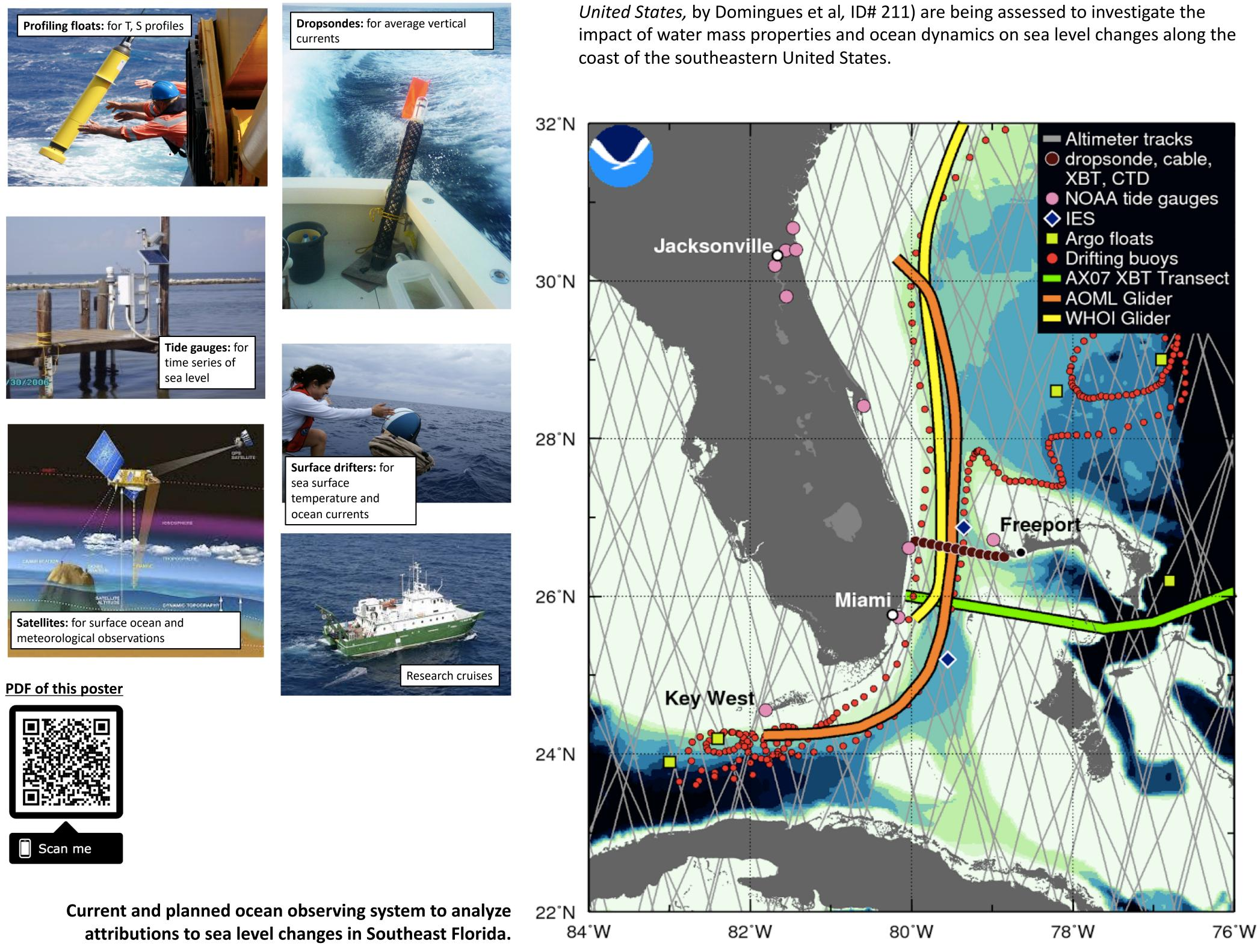
The Florida Current

The Florida Current is the strong oceanic current that flows northward along the eastern coast of Florida carrying warm tropical waters that eventually feed into the Gulf Stream. The Florida Current represents both the western boundary current for the subtropical wind-driven gyre as well as a return pathway for the Thermohaline Overturning Cell, which consists of a slow circulation redistributing the waters of the

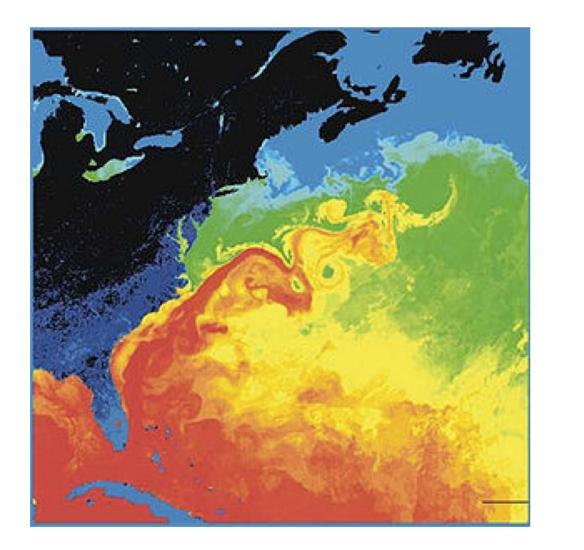
Sea Level and Temperature Changes

Vertical temperature changes across the Florida Current measured using Conductivity Temperature Depth (CTD) and eXpendable BathyThermograph (XBT) observations show more than 1°C average increase during the last 20 years (b), which have produced an average increase in sea level of approximately 4 cm (a). However, these trends exhibit different values during the periods 1993-2010 (2.6

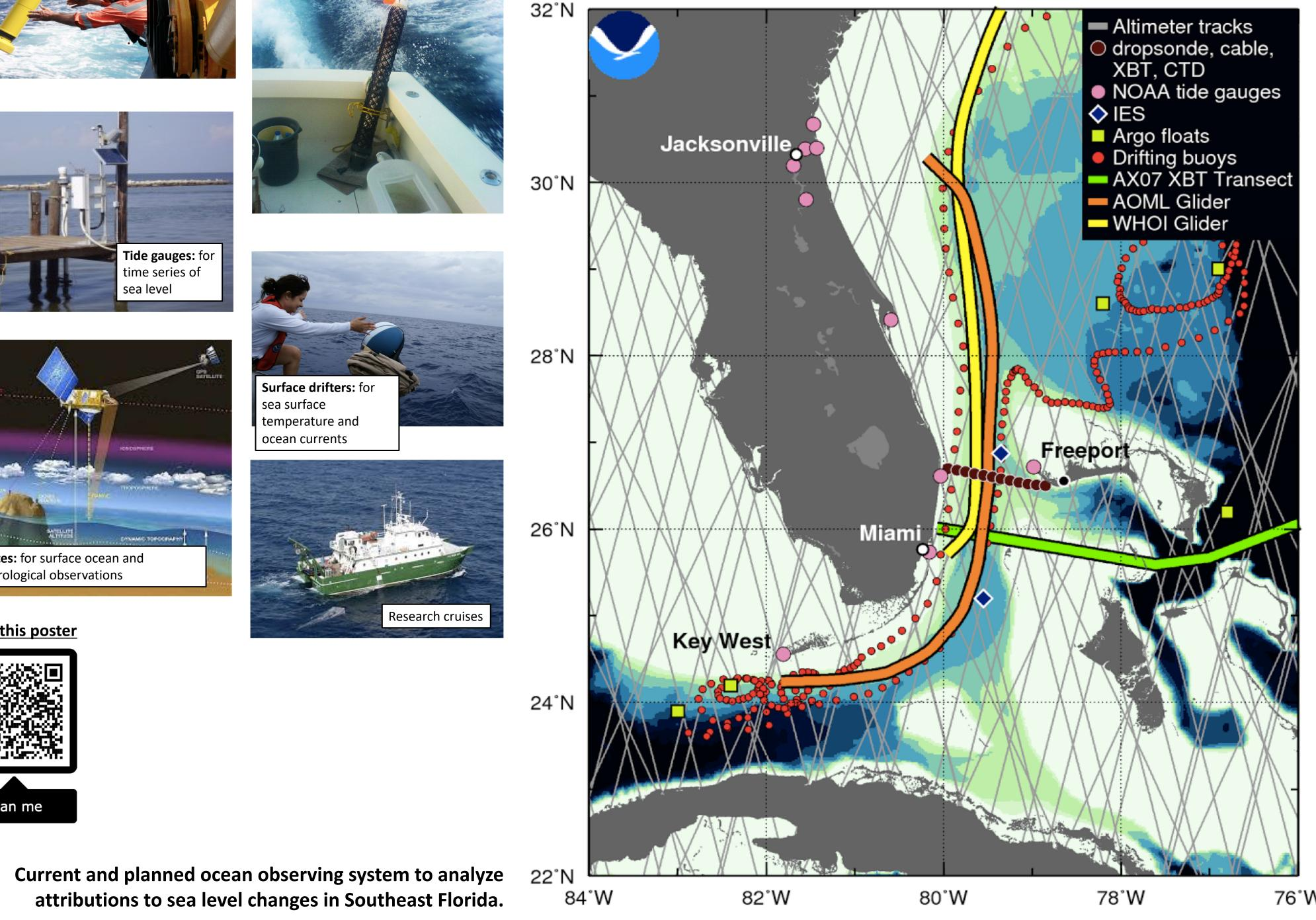




world ocean based on sinking at the high latitudes and upwelling elsewhere.



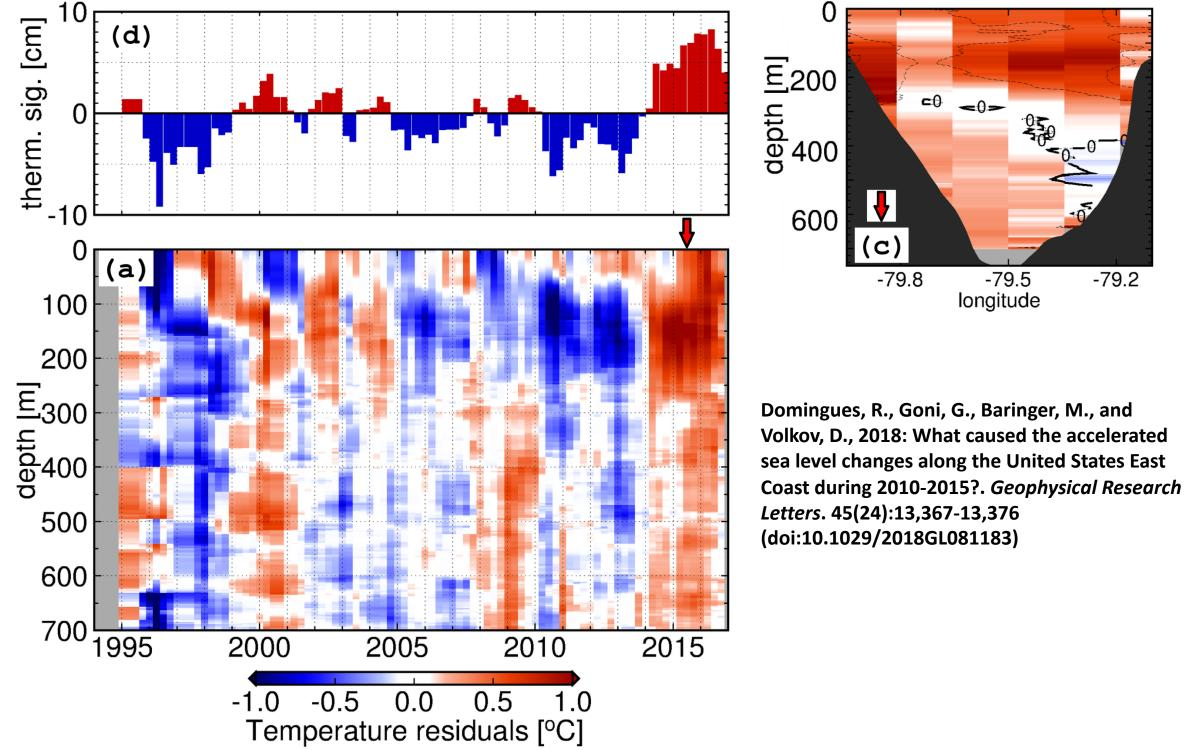
Changes in temperature and intensity of the Florida Current and downstream in the Gulf Stream (see poster *Slowdown of the Gulf Stream*, by M. Baringer et al, ID# 398) and of planetary waves (see poster *Remote sources of Florida Current variability on* seasonal timescales: links with coastal sea-level variability along the east coast of



mm/year) and 2010-2016 (14.9 mm/year). New observations obtained from underwater gliders will help to extend the analysis to a wider range of latitudes and to enhance the temporal resolutions of observations.

-79.2

-79.5 longitude

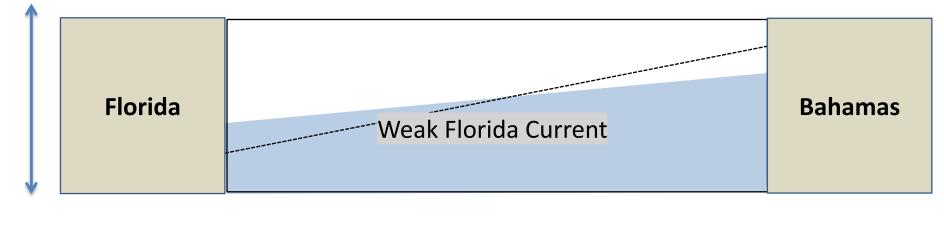


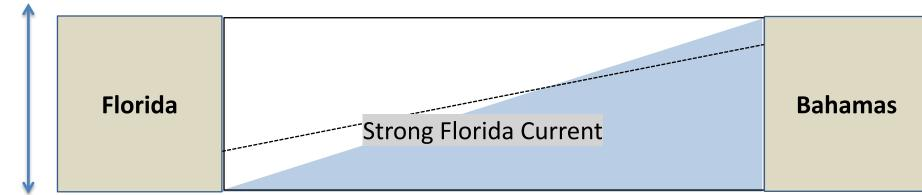
Coastal Sea Level and the Florida Current Flow

The intensity and location of the Florida Current can be determined using a combination of observational data, including CTD, dropsondes, submarine cable, XBTs, underwater gliders, and satellite data. The intense Florida Current flow sustains a sea level difference between Florida and the Bahamas of approximately 1m. A weaker than average Florida Current transport is linked to a smaller difference in sea level between Florida and the Bahamas causing a higher than average sea level along the coast of Florida. Short time fluctuations of the Florida Current transport may have amplitudes as large as 10 Sv. In this current, 1 SV represents approximately 1cm of sea level difference between Florida and the Bahamas.

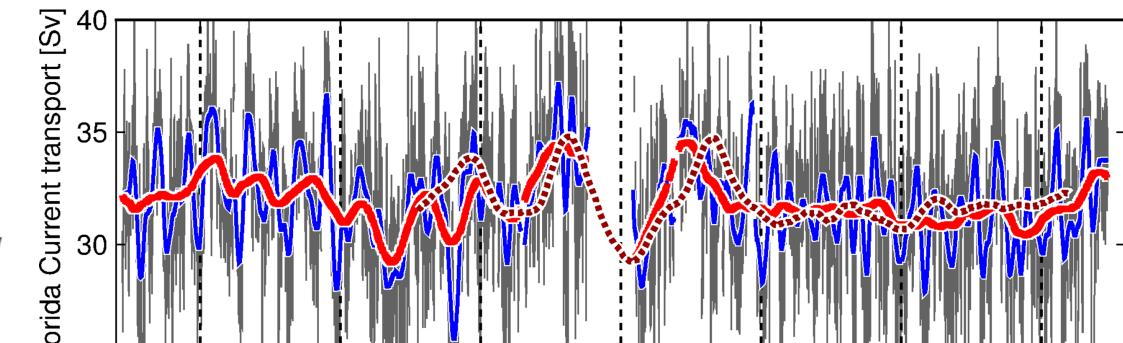
mean sea level

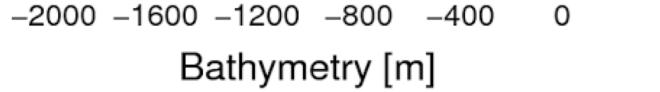
Depth

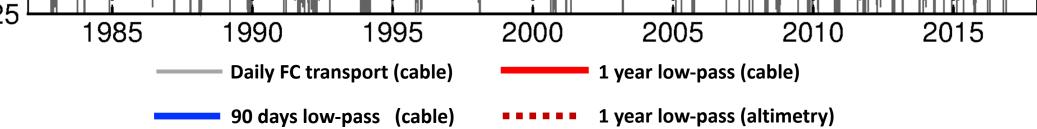




Daily record of the Florida Current flow since 1982







Changes in the Florida Current transport and temperature at 27N as obtained by the current ocean observing system provide critical components of the sea level variability along the South Florida coast.



(1) National Oceanic and Atmospheric Administration, Atlantic Oceanographic and Meteorological Laboratory, Miami, FL 33149; Molly.Baringer@noaa.gov (2) The University of Miami, Cooperative Institute for Marine and Atmospheric Studies, Miami, FL 33149 (3) National Oceanic and Atmospheric Administration, Center for Oceanographic Products and services, Silver Spring, MD