

# NOAA Technical Memorandum OAR-AOML-102/NOS-NCCOS-162

# Integrated Conceptual Ecosystem Model Development for the Southwest Florida Shelf Coastal Marine Ecosystem

MARine Estuarine goal Setting (MARES) for South Florida

Produced by the National Oceanic and Atmospheric Administration in Cooperation with Federal, State, Local, Academic, Non-Government Organizations, and Industry Partners

February 2013

#### **Suggested Citation**

#### **Entire document:**

Nuttle, W.K., and P.J. Fletcher (eds.). 2013. Integrated conceptual ecosystem model development for the Southwest Florida Shelf coastal marine ecosystem. NOAA Technical Memorandum, OAR-AOML-102 and NOS-NCCOS-162. Miami, Florida. 108 pp.

#### For appendices (as an example):

Hitchcock, G.L., C.R. Kelble, J.N. Boyer, P.B. Ortner, and W.K. Nuttle. 2013. Water column. In *Integrated Conceptual Ecosystem Model Development for the Southwest Florida Shelf Coastal Marine Ecosystem*, W.K. Nuttle and P.J. Fletcher (eds.). NOAA Technical Memorandum, OAR-AOML-102 and NOS-NCCOS-162. Miami, Florida. 37-44.

#### Acknowledgments

This paper is a result of research under the MARine and Estuarine goal Setting (MARES) for South Florida Project funded by the National Oceanic and Atmospheric Administration Center for Sponsored Coastal Ocean Research (Coastal Ocean Program), under award NA08OAR4320889 to the University of Miami, NA09NOS4780224 to Nova Southeastern University, NA09NOS4780225 to the University of Massachusetts Amherst, NA09NOS4780226 to the National Audubon Society, NA09NOS4780227 to Florida Gulf Coast University, NA09NOS4780228 to Florida International University, and to the NOAA Atlantic Oceanographic and Meteorological Laboratory. The editors thank Raymond Grizzle for his contributions to the Habitat: Benthic Offshore appendix. The editors also thank Gail Derr of NOAA's Atlantic Oceanographic and Meteorological Laboratory for her support in developing this technical memorandum.

#### **Disclaimer**

NOAA does not approve, recommend, or endorse any proprietary product or material mentioned in this document. No reference shall be made to NOAA or to this document in any advertising or sales promotion which would indicate or imply that NOAA approves, recommends, or endorses any proprietary product or proprietary material herein or which has as its purpose any intent to cause directly or indirectly the advertised product to be used or purchased because of this document. The findings and conclusions in this report are those of the authors and do not necessarily represent the view of the funding agency.



# NOAA Technical Memorandum OAR-AOML-102/NOS-NCCOS-162

# Integrated Conceptual Ecosystem Model Development for the Southwest Florida Shelf Coastal Marine Ecosystem

#### **Subregional Principal Investigators:**

Joseph N. Boyer<sup>1</sup>
Joan A. Browder<sup>2</sup>
Patricia K. Goodman<sup>3</sup>
Gary L. Hitchcock<sup>4</sup>
Thomas N. Lee<sup>4</sup>
Jerome J. Lorenz<sup>5</sup>
Eric C. Milbrandt<sup>6</sup>
Peter B. Ortner<sup>4</sup>
Michael Savarese<sup>3</sup>
G. Lynn Wingard<sup>7</sup>
Aswani K. Volety<sup>3</sup>

#### **Contributing MARES Project Staff:**

Pamela J. Fletcher<sup>8</sup> Felimon C. Gayanilo<sup>4</sup> Grace M. Johns<sup>9</sup> Donna J. Lee<sup>10</sup> Frank E. Marshall<sup>11</sup> William K. Nuttle<sup>12</sup>

- <sup>1</sup> Plymouth State University, Plymouth, New Hampshire
- <sup>2</sup> NOAA/Southeast Fisheries Science Center, Miami, Florida
- <sup>3</sup> Florida Gulf Coast University, Fort Myers, Florida
- <sup>4</sup> University of Miami, Miami, Florida
- <sup>5</sup> National Audubon Society, Tavernier, Florida
- <sup>6</sup> Sanibel-Captiva Conservation Foundation, Sanibel, Florida
- <sup>7</sup> U.S. Geological Survey, Reston, Virginia
- 8 Florida Sea Grant, Gainesville, Florida
- <sup>9</sup> Hazen and Sawyer, Hollywood, Florida
- <sup>10</sup> DJL Environmental Economic Consulting, Honolulu, Hawaii
- <sup>11</sup> Cetacean Logic Foundation, Inc., New Smyrna Beach, Florida
- <sup>12</sup> Eco-Hydrology, Ontario, Canada

#### February 2013

**UNITED STATES DEPARTMENT OF COMMERCE**Dr. Rebecca A. Blank, Acting Secretary

NATIONAL OCEANIC AND ATMOSPHERIC ADMINISTRATION Dr. Kathryn D. Sullivan, Acting Under Secretary of Commerce for Oceans and Atmosphere and Administrator NATIONAL OCEAN SERVICE

Dr. Holly Bamford, Assistant Administrator

OFFICE OF OCEANIC AND ATMOSPHERIC RESEARCH Dr. Robert S. Detrick, Assistant Administrator



#### **Preface**

In a very real sense, the MARine and Estuarine goal Setting (MARES) project is an ambitious sociological experiment. Its overall goal is to "identify the defining characteristics and fundamental regulating processes of a South Florida coastal marine ecosystem that is both sustainable and capable of providing diverse ecosystem services." The approach taken in pursuing this goal is based on the hypothesis that scientists participating in a systematic process of reaching consensus can more directly and effectively contribute to critical decisions being made by policy makers and by natural resource and environmental management agencies. This report is an intermediate product of this consensus-building process.

South Florida is the site of the world's largest and most expensive ecosystem restoration effort: the Comprehensive Everglades Restoration Plan (CERP). While a great many natural system scientists have participated in CERP, it is difficult or impossible to determine whether their contributions have made any difference. Human dimension scientists (economists, sociologists, cultural anthropologists, etc.) have been given only limited opportunity to participate. Moreover, CERP has focused upon the South Florida peninsula itself, not upon the surrounding coastal marine ecosystem. This is despite significant, well documented, deleterious environmental changes occurring in the surrounding coastal ecosystem.

The MARES project is an attempt to make science more relevant to the ecosystem restoration effort in South Florida and to facilitate Ecosystem-Based Management (EBM) in the region's coastal marine ecosystem. The project is funded by the Center for Sponsored Coastal Ocean Research, a program of NOAA's National Ocean Service.

The first step in the MARES process is to convene experts (both natural system and human dimension scientists), stakeholders, and agency representatives for the three subregions of the South Florida coastal marine ecosystem. Each group of experts is charged with drawing their shared

understanding of the fundamental characteristics and processes that regulate and shape the ecosystem into a conceptual diagram (MARES infographic).

The second step is to build upon these diagrams to articulate conceptual ecosystem models that reference the existing scientific knowledge. Development of the conceptual models employs a framework (DPSER: Drivers/Pressures/State/Ecosystem Services/Responses) that explicitly incorporates information about the effects that people have upon and the benefits they gain from the ecosystem. We refer to the conceptual models developed with this approach as Integrated Conceptual Ecosystem Models (ICEMs) because people are treated as an integral part of the ecosystem, in contrast to the conceptual models developed previously for CERP.

The third step in the MARES process is to identify subregional indicators that characterize conditions in the ecosystem, both societal and ecological, and the gaps in our existing knowledge. Identification of these indicators builds on the consensus understanding contained in the ICEMs, which synthesize existing information on the ecosystem.

The indicators being developed by the MARES project are combined into a set of regional indices that can be incorporated into coastal ecosystem score cards. Implementing a score card process, such as has been done for the freshwater wetlands in CERP based upon such a set of indices, would rigorously document trajectories towards (or away from) a sustainable and satisfactory condition. Where specific seemingly critical indices cannot be calculated due to a lack of data, the information gaps identified thereby can be used by science agencies (e.g., NOAA, the National Science Foundation, or U.S. Geological Survey) to prioritize their external and internal allocation of research resources. The ICEMs and indicators organize scientific information about the relationship between people and the environment and the trade-offs that managers face in their decisions.



## **Table of Contents**

Preface	i
Figures and Tables	v
Acronyms	vi
Abstract	vii
Industrial continue	1
Introduction Three Distinct Subregions within the South Florida Coastal Marine Ecosystem	
Oceanographic Processes Connect Subregions	
Building a Foundation for Ecosystem-based Management	
The MARES Model Framework	
The Southwest Florida Shelf	
Physical Setting: Dynamic Geomorphology	
Connectivity	
Human Population	
Collier County	
Lee County	11
The Southwest Florida Shalf Integrated Concentual Ecosystem Model	1.1
The Southwest Florida Shelf Integrated Conceptual Ecosystem Model	
Applying the Model in the SWFS: Altered Freshwater Inflows	
rapplying the Model in the 5 w 15. Intered Treshwater inhows	1 1
Drivers and Pressures: Sources of Change	15
Far-Field Drivers and Pressures: Global Climate Change	15
Ocean Acidification	
Accelerated Sea-Level Rise	16
Increasing Temperature	17
Altered Rainfall and Evaporation	
Frequency and Intensity of Tropical Storms	
Near-Field Drivers and Pressures	
Nutrients	
Altered Freshwater Inflows	
Other Pressures: Invasive Species Introduction	20
State: Key Attributes of the Ecosystem	21
Water Column	
Fish and Shellfish.	
Habitats	
Inshore Flats	
Submerged Aquatic Vegetation	
Oyster Reefs	
Benthic Offshore	
Coastal Wetlands	23

## Table of Contents (continued)

Ecosystem Services: What People Care About	24
Attributes People Care About: Linking State to Ecosystem Services	25
Valuing Ecosystem Services	26
Response: Taking Action	28
Protected Areas	28
Everglades National Park	28
National Wildlife Refuges	29
Florida State Parks	29
Florida State Aquatic Preserves	29
Ecosystem Research and Monitoring	29
Rookery Bay National Estuarine Research Reserve	29
Charlotte Harbor National Estuary Program	30
Hydrologic Restoration	30
Regulation of the Commercial Fishery	30
References	32
Appendices	
Water Column	37
Fish and Shellfish	45
Habitat: Inshore Flats	58
Habitat: Submerged Aquatic Vegetation	65
Habitat: Oyster Reefs	
Habitat: Benthic Offshore	79
Habitat: Coastal Wetlands	86

## **Figures**

1.	Map of the South Florida coastal marine ecosystem and three MARES subregions1
2.	Oceanographic processes in the South Florida coastal marine ecosystem2
3.	The MARES Drivers-Pressures-State-Ecosystem Services-Response (DPSER) model6
4.	The four geomorphologic provinces of the Southwest Florida Shelf
5.	Circulation patterns in the Southwest Florida Shelf region
6.	Population centers in the Southwest Florida Shelf region
7.	Conceptual diagram of the Barrier Islands Province
8.	Conceptual diagram of the Ten Thousand Islands Province
9.	Conceptual diagram of the Everglades Province
10.	Conceptual diagram of the Cape Sable Province
11.	MARES DPSER framework for the Southwest Florida Shelf
12.	Canals affecting freshwater inflow into the Ten Thousand Island Province
13.	Unified southeast Florida sea-level rise projection for regional planning17
14.	Protected natural areas in the Southwest Florida Shelf region
	Tables
1.	Far-field drivers and pressures of greatest importance to the Southwest Florida Shelf16
2.	Near-field drivers and pressures of greatest importance to the Southwest Florida Shelf18
3.	Ecosystem services provided by the South Florida coastal marine ecosystem24
4.	Average annual landings and ex-vessel value, by decade, in Collier and Lee counties31

### **Acronyms**

**CERP** Comprehensive Everglades Restoration Plan

**CHNEP** Charlotte Harbor National Estuary Program

**DPSER** Drivers-Pressures-State-Ecosystem Services-Response

**EBM** Ecosystem-based Management

ΕI Ecosystem Index

**FKNMS** Florida Keys National Marine Sanctuary

FK/DT Florida Keys/Dry Tortugas

**ICEM** Integrated Conceptual Ecosystem Model

**MARES** MARine and Estuarine goal Setting project

National Park Service NPS

NSP Neurotoxic shellfish poisoning

QEI Quantitative Ecosystem Indicator

**RNA** Research Natural Area

SAV Submerged aquatic vegetation

**SEFC** Southeast Florida Coast

**SFCME** South Florida coastal marine ecosystem

**SWFS** Southwest Florida Shelf

**SWIM** Surface Water Improvement and Management

#### **Abstract**

The overall goal of the MARine and Estuarine goal Setting (MARES) project for South Florida is "to reach a science-based consensus about the defining characteristics and fundamental regulating processes of a South Florida coastal marine ecosystem that is both sustainable and capable of providing the diverse ecosystem services upon which our society depends." Through participation in a systematic process of reaching such a consensus, science can contribute more directly and effectively to the critical decisions being made by both policy makers and by natural resource and environmental management agencies. The document that follows briefly describes the MARES project and this systematic process. It then describes in considerable detail the resulting output from the first two steps in the process, the development of conceptual diagrams and an Integrated Conceptual Ecosystem Model (ICEM) for the second subregion to be addressed by MARES, the Southwest Florida Shelf (SWFS). What follows with regard to the SWFS is the input received from more than 60 scientists, agency resource managers, and representatives of environmental organizations beginning with a workshop held August 19-20, 2010 at Florida Gulf Coast University in Fort Myers, Florida.



#### Introduction

The South Florida coastal marine ecosystem (SFCME) comprises the estuaries and coastal waters extending from Charlotte Harbor and the Caloosahatchee Estuary on the west coast, through the Florida Keys, and up the east coast to St. Lucie Inlet. For many who live in the region or visit here, the SFCME defines South Florida. The SFCME is a valuable natural resource that supports a significant portion of the South Florida economy through the goods and services provided by the ecosystem.

The MARine and Estuarine goal Setting (MARES) project develops three types of information that will be useful for managers and stakeholders working to sustain the SFCME and the goods and services it provides. First, conceptual diagrams draw together, in graphical form, the fundamental characteristics and processes that shape and regulate the ecosystem. Second, Integrated Conceptual Ecosystem Models (ICEMs) describe in detail the key ecosystem components and processes and how these are affected by human activities. Third, Quantitative Ecosystem Indicators (QEIs) inform managers and stakeholders on the condition of the SFCME relative to those conditions needed to sustain the ecosystem.

This, the second report of the MARES project, documents the development of a conceptual ecosystem model for the coastal marine waters surrounding the Southwest Florida Shelf (SWFS). The report begins with an overview of the SFCME and an introduction to the key concepts and terminology of the framework used to guide development of the conceptual models, the MARES Drivers-Pressures-State-Ecosystem Services-Response (DPSER) model. Companion reports will document the conceptual models developed to describe the other regions within the SFCME.

# Three Distinct Subregions within the South Florida Coastal Marine Ecosystem

South Florida coastal waters extend around the southern tip of the Florida peninsula from Charlotte Harbor on the west coast to the St. Lucie Inlet on the east coast and contain three distinct, but highly connected coastal regions (Figure 1). The oceanography of these regions varies considerably due to geomorphology and to local and regional oceanographic processes. From west to east, the three coastal subregions are

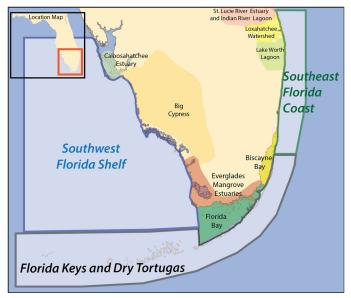


Figure 1. Map of the South Florida coastal marine ecosystem and three MARES subregions.

the Southwest Florida Shelf (SWFS), the Florida Keys/Dry Tortugas (FK/DT), and the Southeast Florida Coast (SEFC). The SFCME also includes two large estuarine embayments—Florida Bay and Biscayne Bay—and several smaller estuarine systems, such as the Caloosahatchee Estuary.

Each subregion exhibits distinct geomorphic and oceanographic characteristics. The SWFS encompasses the broad, shallow shelf from the Caloosahatchee Estuary to the Florida Keys and Dry Tortugas region. Oceanographic conditions here, characterized by long residence time (waters remain in a general location for a period of time) and susceptibility to stratification (waters become arranged in a layered configuration, e.g., hot at the top, cool at the bottom), favor the development of phytoplankton blooms. The FK/DT subregion encompasses the shallow, subtropical waters surrounding the Florida Keys and sits between the SWFS and Gulf of Mexico, to the north, and the energetic Florida Current system offshore to the south. The SEFC subregion is characterized by a relatively narrow shelf formed by the northern extent of the Florida Reef Tract. Eddies carried along the seaward edge of the SEFC subregion by the Florida Current influence conditions over the reef, driving the exchange with surface waters of the Florida Current and with waters upwelled from deeper depths along the shelf edge.

Currently, coastal management programs are administered on scales that are, in general, smaller than these subregions,

rather than at the scale of the total SFCME. Issues of interest for ecosystem management are defined both at the scale of the SFCME in its entirety, essentially surrounding and overlapping with the geographic scope of the South Florida Ecosystem Restoration Task Force, and at smaller legal or jurisdictional boundaries (cities and counties). To support these diverse interests, descriptions of the coastal marine ecosystem occur first at the subregional scale, which recognizes the distinctive character of the ecosystem along the SWFS, surrounding the Florida Keys, and along the SEFC. It is recognized that the MARES DPSER model must encompass a variety of spatial scales to capture the total SFCME.

The MARES project uses the terms "local," "regional," and "global" to distinguish different spatial scales at which

drivers and pressures act on the ecosystem, as well as the scope of management actions. With respect to management, the local scale corresponds to the smallest scale at which management occurs, i.e., at the county level: Monroe, Miami-Dade, Broward, Palm Beach, Martin, Collier, and Lee. The regional scale corresponds to the area that contains the entire SFCME, while the global scale refers to factors arising from causes outside South Florida.

#### **Oceanographic Processes Connect Subregions**

South Florida coastal regions benefit from a regional-scale recirculation pattern formed by the interplay of currents that connect the MARES subregions (Figure 2). The recirculation system has significant influence on maintaining the health,



Figure 2. Oceanographic processes in the South Florida coastal marine ecosystem.

diversity, and abundance of South Florida's valuable coastal marine ecosystems, including seagrass, fish and shellfish, and benthic habitats. The overall pattern of water flow is south along the west Florida coast in the Gulf of Mexico, east through the Florida Straits, and then north along the Southeast Florida Shelf. The recirculation is provided by the combination and merger of four distinct current systems: (1) downstream flow of the the Loop Current and Florida Current offshore of the SWFS and Florida Keys; (2) returning countercurrent flows in the Lower Keys and Dry Tortugas from prevailing westward winds; (3) enhancement of the countercurrent in the Florida Keys from passage of Florida Current cyclonic frontal eddies, which also act to retain particles within interior eddy recirculations; and (4) net southward flow through the SWFS that can return waters to the Florida Keys Atlantic Coastal Zone following northward excursions onto the SWFS from transient wind or eddydriven transports.

Eddies are particularly important to the health and well-being of the marine life and coastal waters of Florida due to the state's location, peninsular shape, and the movement of the Gulf Stream. Ocean eddies are rotating bodies of water that form along the boundaries of major ocean currents. They come in different sizes, shapes, and rotation directions, ranging from large separations of the parent oceanic flows that form into warm or cold core rings several hundred kilometers across to small-scale turbulent vortices that mix fluids across the current boundary.

A continuous stream of eddies move downstream, northward, along the shoreward boundary of the Gulf Stream from the Gulf of Mexico, through the Straits of Florida, and along the southeast U.S. coast up to Cape Hatteras (Lee *et al.*, 1991). These eddies are visible from space as cold, cyclonic rotating water masses interacting with the coastal waters of Florida and the states in the southeastern portion of the U.S. The eddies develop from growing disturbances of the Gulf Stream frontal boundary and are hence termed "frontal eddies."

The cold interior water of the eddies stems from upwelling of deeper, nutrient-rich strata of the Gulf Stream, which provides a basic food supply to support ecosystem development within the eddies and adjacent coastal environments. Circulation within the eddies provides a retention mechanism for newly-spawned larvae which,

combined with the available food supply, enhances the survival and condition of new recruits to the Florida Keys coastal waters and reef communities. For example, larvae spawned in the Dry Tortugas can be spread all along the Florida Keys by the movement and evolution of frontal eddies. The passage of frontal eddies also acts to increase the exchange of coastal waters with offshore waters of the Florida Current and, thereby, helps to maintain the natural water quality of the coastal ecosystems (Lee *et al.*, 2002; Sponaugle *et al.*, 2005; Hitchcock *et al.*, 2005).

The SWFS is the southern domain of the wide, shallow West Florida Shelf. It receives moderate freshwater from small rivers and estuaries and undergoes seasonal stratification in the spring and summer (Weisberg et al., 1996). Currents over the mid to inner shelf are due primarily to wind and tidal forcing that align with the shelf's smooth north-south oriented topography (Mitchum and Sturges, 1982). Outer shelf flows are controlled by the Loop Current and eddies that move downstream along its shoreward boundary and vary considerably on day-to-month time scales. Warm eddies can separate from the Loop Current and move along the Dry Tortugas and Florida Keys Reef Tract. These separations cause instabilities that result in cold (upwelling), cyclonic frontal eddies that can be carried around the Loop Current and into the Straits of Florida and strongly interact with outer shelf waters (Paluszkiewicz et al., 1983; Fratantoni et al., 1998; Hamilton and Lee, 2005; Lee et al., 2002).

Loop Current penetrations into the eastern Gulf of Mexico extend northward, sometimes reaching to the outer shelf off the Mississippi River delta and entraining river water for transport to the Florida Keys (Ortner *et al.*, 1995). Eventually, an extended Loop Current becomes unstable and separates into a large (200-300 km), clockwise rotating warm eddy that leaves a young Loop Current to the south where it turns directly into the Straits of Florida and parallels the Florida Keys. Mean flows over the SWFS appear to be related to the Loop Current and are toward the south, connecting the southwest shelf to the Florida Keys Reef Tract through the passages in the keys island chain.

The FK/DT coastal region has a narrow shelf with a complex shallow reef topography that parallels the north-south (Upper Keys) to east-west (Middle and Lower Keys) curving chain of islands. Coastal waters tend to remain well mixed throughout the year, and there are no significant freshwater

sources. Mid- to inner-shelf currents are primarily toward the west in the Lower Keys, due to prevailing westward (downwelling) winds, and shift to northward currents in the Upper Keys due to winds from the southeast that have a northward component and the close proximity of the northward flowing Florida Current (Lee and Williams, 1999; Lee *et al.*, 2002).

Waters of the SEFC are highly connected to the upstream regions of the FK/DT and SWFS by the strong northward flow along the edge of the Florida Current. The SEFC region consists of a narrow coastal zone stretching north-south 176 km from Biscayne Bay to the St. Lucie Inlet. The portion of the shelf between Miami and Palm Beach counties is unusual in that it is extremely narrow and shallow, varying in width from 1-3 km, with only 30 m water depth at the shelf break. Coastal waters here are bounded by the highly developed shoreline of southeast Florida and the strong northward flowing Florida Current at the shelf break.

The interaction of coastal and inshore waters takes place through seven tidal inlets, plus the wide and shallow "safety valve" opening to Biscayne Bay. Ocean currents play a major role in the transport and exchange of physical, chemical, and biological properties both along and across the shelf. Changes in the water column in the mid- to outer-shelf region are a direct result of the proximity to the powerful, northward flowing Florida Current with its continually evolving stream of onshore/offshore frontal meanders and small (10-30 km), cyclonic, cold-core eddies (Lee, 1975; Lee and Mayer, 1977). Upwelling in the eddy cores causes uplifting of the nutrient supply in the upper mixed layer of the ocean (nutricline) along the continental slope that can penetrate the upper layers of the water column (euphotic zone) and stimulate primary production (Lee et al., 1991).

The proximity of the Florida Current to the shelf break results in strong northward mean flows over the outer shelf ranging from 25-50 cm/sec. Currents near the coast are primarily in the alongshore direction (south-north) and controlled by tides and winds. Mean flows are weak and follow seasonally-averaged winds. Downstream movement of eddies along the outer shelf results in strong interactions between the Florida Current and adjacent shelf waters. Flow and temperature variability within the mid- to outer-shelf regions are dominated by the northward passage of these

frontal eddies, which occur at an average frequency of once per week throughout the year with little seasonal change. Eddy passages normally take one to two days and result in considerable exchange between resident shelf waters that remain on the shelf for a period of time and new Florida Current waters within the eddy. Displacement of shelf waters by eddies at an average weekly interval represents a flushing mechanism and a mean residence time of shelf waters of approximately one week. Nearshore waters lack any significant river discharge and tend to be well mixed throughout the year.

#### Building a Foundation for Ecosystem-Based Management

Ecosystem-based management (EBM) is an adaptive, holistic approach to dealing with the complexity of environmental challenges. Since 2010, implementing EBM has become a guiding directive in the federal management of U.S. coastal resources (Lubchenco and Sutley, 2010). Forging a vision of the ecosystem shared by all, managers and stakeholders, is an essential initial step. The overall goal of the MARES project, to reach a science-based consensus about the defining characteristics and fundamental regulating processes of a sustainable SFCME, addresses this need directly.

The MARES project builds on previous efforts to implement EBM in connection with the hydrological restoration of the Everglades, the vast freshwater wetlands that occupy the central portion of the South Florida peninsula. Work on the Comprehensive Everglades Restoration Plan (CERP) was authorized in 2000, but planning and preparation began in the 1990s. Ogden et al. (2005) developed a set of conceptual ecological models for the ecosystems in the region that are directly affected by CERP. The CERP models have proven instrumental in (1) selection of performance measures and indicators, (2) implementation of regional monitoring plans, and (3) identification of critical research gaps. However, coverage by CERP conceptual models did not include the regional coastal marine ecosystem (i.e., Florida Bay, Biscayne Bay), nor did they specifically include human society and its complex relationship with the environment.

The conceptual models developed by the MARES project extend these efforts geographically, by moving offshore into the coastal marine ecosystem, and conceptually, by explicitly including human society as an integral component of the ecosystem. From an EBM perspective, it is essential to consider social, cultural, and economic factors, in both the research and management context, along with ecological variables (Weinstein, 2009; Cheong, 2008; Turner, 2000; Lubchenco, 1999; Visser, 1999). Few people live in the remaining natural area of the Everglades, and the conceptual models developed for CERP do not explicitly include human activities, such as hunting, fishing, sightseeing, etc., as part of the ecosystem, except as drivers of change in the natural ecosystem. By contrast, most of the 6.5 million people residing in South Florida live near the coast, and many residents and visitors receive benefits from the SFCME resources and services.

The first step in the MARES process is to convene the relevant scientific experts (both natural system and human dimensions), stakeholders, and agency representatives within each subregion and charge them with developing a visual representation of their shared understanding of the fundamental characteristics and processes regulating and shaping the ecosystem. The approach being taken in the MARES project encourages scientists to participate in a systematic, inclusive process of reaching consensus. The process of consensus building avoids the adversarial approach that often hinders the application of scientific information. Through consensus building, scientists can contribute more directly and effectively to the critical decisions being made by policy makers and by natural resource and environmental management agencies (Karl *et al.*, 2007).

The second step is to build upon these diagrams to develop ICEMs. This process is then repeated for each of the three subregions. The ICEMs serve as the basis for synthesizing our scientific knowledge. They also help complete the third and final step to identify subregional indicators, QEIs (both societal and ecological), as well as major knowledge or information gaps. The QEIs are combined into a parsimonious or smaller set of ecosystem indexes (EIs) that can be incorporated into a total system score card of overall coastal ecosystem status. A total system score card can provide information as to the trajectory of the SFCME towards (or away) from a sustainable and satisfactory condition. Individual EIs (or smaller sets of indicators and metrics) may be used by different agencies with specific mandates or responsibilities to make explicit the benefits of (but also the tradeoffs between) alternative management options.

#### The MARES Model Framework

MARES relies upon a specific conceptual framework derived from the economic Driver-Pressures-State-Impacts-Responses (DPSIR) model (Tscherning et al., 2012; OECD, 1993). While DPSIR has been used to inform environmental management (Mangi et al., 2007), it does not explicitly incorporate the benefits that humans derive from the ecosystem. Moreover, *Impacts* imply that the effect of human society upon State is primarily negative and that Responses are warranted only after these impacts occur. MARES concludes this is insufficient for capturing the complex human dimensions of the integrated ecosystem. Efforts have been made to integrate Ecosystem Services and societal benefits into DPSIR models but in a somewhat indirect manner (Atkins et al., 2011). In the MARES DPSER model, human benefits from the environment are represented in the Ecosystem Services element (Figure 3).

Humans are integrated into every element of the DPSER framework, including the effects that people have on the environment and the values that motivate their actions to sustain the regional ecosystem. The first two elements of the model framework, *Drivers* and *Pressures*, describe factors that cause change in the condition of the SWFS marine environment. *State* describes the coastal marine environment in terms of attributes that relate to *Ecosystem Services*. The *Response* element of the DPSER model framework describes decisions and actions people take to sustain or increase the *Ecosystem Services* they value. Therefore, the *Response* element introduces the notion of feedback and control into the DPSER model's representation of the integrated ecosystem and embodies the concept of EBM.

The DPSER model provides a framework for organizing social science and natural science information in a format that brings to light the relationship between humans and the environment. The managers can use information assembled by the DPSER model to set priorities and to support management decisions by examining tradeoffs among the relationships between people and the environment. Identifying the "attributes that people care about" addresses the questions of "Who cares?" and "What do they gain or lose from changes in the state of the natural resources and environmental attributes?" "Attributes people care about" are a subset of the attributes used to characterize and define the elements of *Ecosystem Services* and *State*. They serve

as a link between *Ecosystem Services* and the *State* of the marine environment. *Ecosystem Services* may be evaluated objectively and ranked using techniques developed by resource economists (Farber *et al.*, 2006).

Ecosystem Services are the benefits that people derive from the environment (Farber et al., 2006; Yoskowitz et al., 2010). In assembling information about a marine ecosystem subregion, the MARES project team is asked to consider two questions: "What are the attributes of the coastal marine environment that people care about?" and "Who enjoys the benefits and who suffers the costs when there are changes in ecological attributes?" These questions help avoid the necessity of setting economic benefits to people and benefits to the environment in opposition. People do depend on the State of the coastal marine environment and its natural resources for their well-being. People are not

only a *Pressure* on the environment; they also act to enhance the environment and the benefits that it provides. Goals may compete, but recognizing the dual roles that people play in the ecosystem should assist managers in balancing competing goals by making tradeoffs explicit.

Ecosystem Services have a value that can be measured by human dimension scientists that MARES measures in both economic and non-economic terms. Knowing the values that people place upon Ecosystem Services informs decisions that involve tradeoffs between environmental and other societal objectives and between competing objectives. Assessing the value of Ecosystem Services in monetary or economic terms allows a ready comparison with other sources of benefit (Farber et al., 2006). When economic value is difficult to assess or not relevant to the problem, other metrics and approaches are available (Wegner and Pascual, 2011).

#### Marine and Estuarine Goal Setting for South Florida DPSER Model

Drivers - Pressures - State - Ecosystem Services - Response

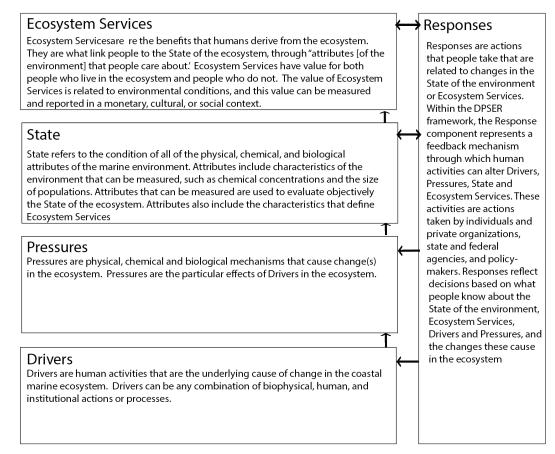


Figure 3. The MARES Drivers-Pressures-State-Ecosystem Services-Response (DPSER) model.

Economic values for recreational activities in the Florida Keys were estimated by Leeworthy and Bowker (1997) using a simple model of the economics of natural resource and environmental change. This model shows how actual and perceived changes in environmental attributes and ecosystem services can change the demand for and economic value of outdoor recreation and tourism. Economic values include market and nonmarket values received by users (those participating in recreation activities) and non-users.

Large scale natural resource projects are typically informed by benefit cost analysis in evaluating management alternatives. It is also recognized that there is a suite of values that can influence decision making, e.g., ethical, cultural, and other considerations such as equity, sustainability, and ecological stewardship (Costanza and Folke, 1997). An equity analysis of management alternatives will examine who receives the benefits and who pays the costs, and then make an assessment of whether or not it is fair. Sustainability and stewardship analyses focus on the intertemporal distribution of those services. Cultural and ethical considerations may place constraints on acceptable management decisions (Farber *et al.*, 2006).

State refers to the condition of the coastal marine environment that includes all of the physical, chemical, and biological components of the system. The State of the ecosystem is defined, operationally, by attributes. Attributes are a parsimonious subset of all the descriptive characteristics of an environment that represent its overall condition (Ogden et al., 2005). Attributes are measurable and are used to evaluate the ecosystem, e.g., an abundance and diversity of fish found on coral reefs can illustrate the habitat is healthy.

Drivers can be any combination of biophysical, human, and institutional actions or processes. Drivers are human activities that are the underlying cause of change in the coastal marine ecosystem and reflect human needs. Pressures are the particular manifestations of Drivers within the ecosystem. Pressures are physical, chemical, and biological mechanisms that directly or proximally cause change in the ecosystem. As such, there is an inherent hierarchical scale between ultimate drivers, which are the expression of human needs and desires to direct Pressures on the ecosystem. For example, human population growth leads to increased energy requirements that are met through the burning of

fossil fuels. The burning of fossil fuels leads to the emission of carbon dioxide (CO<sub>2</sub>) into the atmosphere, which is transferred to the ocean, producing ocean acidification that has a direct *Pressure* on the ecosystem.

Within the DPSER framework, Response encompasses human actions motivated either by changes in the condition in the environment (State) or in the Ecosystem Services provided. Actions that have the effect of altering Drivers, Pressures, or State of the ecosystem introduce a mechanism for feedback into the system and, therefore, the possibility of control. Response includes activities for gathering information, decision making, and program implementation that are conducted by agencies charged with making policies and implementing management actions that affect the SWFS regional ecosystem. Additionally, changes in attitudes and perceptions of the environment by individuals and related changes in behavior that, while less purposeful than the activities of management agencies, can have a large effect on the Drivers and Pressures acting on the ecosystem are also included.

#### The Southwest Florida Shelf

#### **Physical Setting: Dynamic Geomorphology**

The southwest Florida coastal marine ecosystem lies along an expanse of low-lying coast that begins in Fort Myers and stretches south for about 125 miles (200 km) to Cape Sable, which marks the entrance to Florida Bay. Shallow coastal waters extend west for 150-180 miles (250-300 km) over the broad Florida Shelf. Geomorphic evolution of the southwest Florida coast and shelf is affected over the long term by relative rates of sea-level rise and sedimentation and over the short term by the prevailing sedimentologic processes and patterns of watershed hydrology. The present geomorphology reflects a north-to-south variation in the short-term factors during a period of relatively stable, slow sea-level rise. Four discrete geomorphologic provinces can be recognized along this section of coast. These are, from north to south: (1) Barrier Islands Province; (2) Ten Thousand Islands Province; (3) Everglades Province; and (4) Cape Sable Province (Figure 4).

The Barrier Islands Province extends south to Cape Romano, just south of Marco Island, where the longshore drift, which

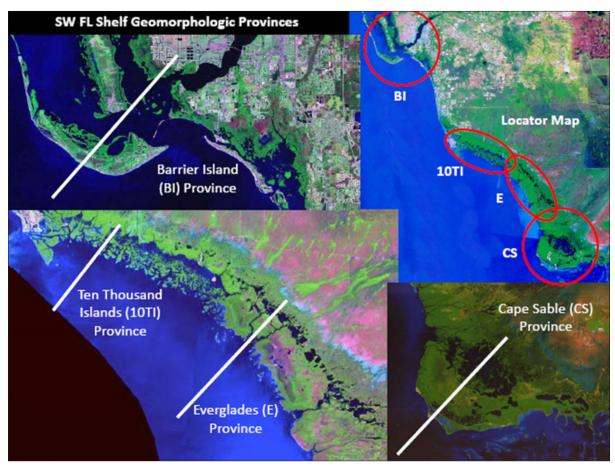


Figure 4. Four geomorphologic provinces of the Southwest Florida Shelf region: (1) Barrier Islands Province (upper left); (2) Ten Thousand Islands Province (lower left); (3) Everglades Province (lower left); and (4) Cape Sable Province (lower right).

carries quartz-dominated sand southward, separates from the shore. Shoreface sediments in this province are a mix of quartz sands and carbonate shell gravel; shell gravels become progressively richer relative to quartz sands toward the south or down-drift direction as longshore sediment supplies wane (Scholl, 1963). Environments associated with barrier islands include back-barrier mangrove forests and, occasionally, salt marshes, tidal flats, and flood tidal deltas landward of between-barrier inlets. The inner shelf's energy is focused on the seaward side of the barrier islands to create wave-influenced beaches and bars. Barrier islands serve to increase the residence time of freshwater in the back-barrier bays and wetlands and, by reducing wave and storm energy in their lee, create a suite of back-barrier environments not otherwise realized in an open coastal setting.

Coastal geomorphology of the Ten Thousand Island Province is a product of oyster reef development. These mangrove-forested islands assume a thin, irregular, anastomosing geometry because they mimic the shape of the precursor oyster reefs upon which they are established. These islands are a product of the last 3200 years of late Holocene history when sea-level rise was less than 10 cm per century (Wanless et al., 1994). These islands have caused the coast to prograde through this 3200-year history. The islands located more seaward (i.e., outer islands) are older and, consequently, more robust than those located closer to the inner bay margins (Parkinson, 1989). The existence of these islands serves to trap freshwater in a fashion similar to barrier islands, and a productive estuarine environment thrives landward of the Gullivan Bay margin. Current rates of sea-level rise average 34 cm per century globally (Church and White, 2006). Accelerated sea-level rise, however, will ultimately lead to Ten Thousand Island instability and eventual loss, creating a more open coast.

The Everglades Province begins abruptly just southeast of Everglades City. The geomorphology is characterized by

numerous large islands separated from the mainland by inner bays. Several tidal rivers (e.g., Chatham, Lostman's, Harney, and Broad rivers) connect the inner bays to the coast. Hoye (2009) has demonstrated that the Everglades Province's inner bays are degradational features, formed through the loss and deflation of peatlands. This contrasts greatly with the origin of the Ten Thousand Islands' inner bays which are constructional, rather than degradational features. The structure of the Everglades Province generates a unique mosaic of habitats, compared with the Ten Thousand Islands Province. Tidal mixing with marine water in the inner bays is more restricted, and these bays receive greater volumes of freshwater from slough-way sheet flow. Oyster reefs are absent or rare within the inner bays, yet can be prolific on the outer coast adjacent to river mouths. Seaward of the outer margin, expansive mud and sand flats exist. These are attributed to storm ebb-flow deposition following hurricane passage (Perlmutter, 1982; Risi et al., 1995; Tedesco et al., 1995).

The southernmost geomorphic region is the Cape Sable Province. Overall, Cape Sable Province's origin is similar to the Everglades Province, but here wetland degradation inshore of the coastal margin has progressed further to generate the larger bays. Oyster reef to mangrove-island progradation is absent here; even the river mouths lack prolific oyster reef development, presumably due to the greater influx of freshwater. Whitewater and Oyster bays are the two largest features that define the inshore geomorphology. Whitewater Bay's scalloped perimeter suggests a wetland peat degradational origin similar to what has been proposed for the inner bays in the Everglades Province. The mosaic of habitats in the Cape Sable Province is similar to what is seen in the Everglades Province. The inner bays are more expansive and generally lack oyster reef development. A lagoon (i.e., marine waters trapped behind the coastal ridge) sits between the inner bay and the outer coastal margin.

#### Connectivity

Circulation patterns within South Florida coastal waters maintain the vitality and variety of the ecosystem, but they also provide a conduit for the input of pollutants from remote upstream regions (see Figure 2). The SWFS subregion includes the southern extreme of the West Florida Shelf as it merges with the Florida Keys. Thus, this region is highly influenced by the processes occurring on the West Florida Shelf, such as strong synoptic wind forcing, seasonal changes in wind forcing, Loop Current excursions into the northeast Gulf of Mexico, and river discharge and stratification. The importance of the connection between this region and remote sources of pollutants was reiterated during the Deepwater Horizon oil spill in 2010.

Recirculating current systems link the different subregions of the South Florida coastal ecosystem and form an effective retention zone for locally-spawned larvae. Retention in countercurrents and eddies provide the larval pathways and opportunities for recruitment from local, regional, and Gulf-wide sources. Trajectories of near-surface drifters deployed in the Shark River discharge plume show that there are three common pathways that connect the entire South Florida coastal system (Figure 5).

The two primary pathways are either to the southeast and through the passages of the Middle Keys, which is most common during winter and spring, or southwest to the Dry Tortugas, which is most common during the fall.

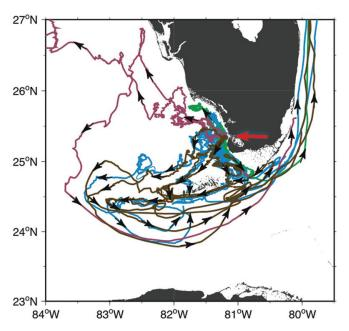


Figure 5. Circulation patterns link the Southwest Florida Shelf to local and regional waters. Shown here are the pathways of satellitetracked surface drifters deployed in the Shark River discharge plume (red arrow) from September 1994-February 2000. The lines show seasonal pathways of flow: winter is blue; spring is green; summer is lavender; and fall is brown.

Advective time scales to reach the Keys coastal zone are one to two months for these routes. The third pathway is to the northwest in the summer and eventual entrainment by the Loop Current, followed by transport to the Dry Tortugas. This exchange route takes place over a three- to six-month time period. After drifters reach the Keys coastal zone, they tend to either recirculate in coastal eddies and wind-driven countercurrents for periods of one to three months, or become entrained in the Florida Current and removed from the coastal system.

The southeastward mean flow connecting the two shelf regions provides the source water for western Florida Bay and entrains the freshwater outflows from the Everglades and through the Ten Thousand Islands. The magnitude of this mean southeast flow is about 100-200 times larger than the freshwater outflow from the Everglades, which results in a low-salinity band that is trapped along the coast of the Ten Thousand Islands and extends to the southeast into western Florida Bay. Thus, the sustainability of ecosystems in South Florida waters is dependent on water management policies of the entire region, as well as those of upstream regions in the eastern Gulf of Mexico.

Low-salinity intrusions into South Florida coastal regions from southward transport down the SWFS and entrainment along the Florida Current front show the region to be significantly linked to remote regions of the eastern Gulf of Mexico. Although the physical mechanisms providing the linkages are not well understood, the most likely causes are the Loop Current and its influence on shelf circulation (Hetland *et al.*, 1999).

The variability of local circulation patterns is highly dependent on synoptic-scale winds. The strongest subtidal currents are in the alongshore (north-south) direction and are a direct barotropic response to alongshore winds. Seasonal changes in wind forcing also produce seasonal differences in the strength and variability of the currents, with greater current amplitudes in winter following cold front passages and weaker currents in summer. There is also a seasonal pattern in the upper layer currents which are more southward in the winter, spring, and fall, changing to northward in the summer with a shift of summer winds to the southeast. The lower layer currents are more persistent toward the south throughout the year.

#### **Human Population**

South Florida experienced a rapid change in economic and demographic factors within the last century. Florida was the only U.S. state to grow from a population of less than one million at the start of the 20th century to a population of over 10 million by the century's end (Hobbs and Stoops, 2002). Most of this population growth occurred in the five southern counties adjacent to coral reefs (Palm Beach, Broward, Miami-Dade, Monroe, and Collier). In 2030, southeast Florida is anticipated to have a population of 8.5 million, 2.4 million more than today (South Florida Economic Forecasting Partnership, 2006). The population size of South Florida influences many regional- and local-scale drivers like coastal development, agriculture, wastewater, fishing, and boating.

Human population and development along the SWFS coast is restricted to the the coastal zones of Collier and Lee counties, which are in the northern half of the subregion, i.e., in the area described previously as the Barrier Islands Province (Figure 6). Southwest Florida was sparsely populated until completion of the Tamiami Trail (U.S. Route 41) in 1928, which provided reliable road access from Tampa Bay to Miami. Retirement income is the single



Figure 6. Population centers in southwest Florida (Bureau of Census, 2010).

largest component of the region's economic base. Tourism is the next largest component of the economy; the population increases by 30 percent during the winter. Agriculture is the third largest component of the economy. Until the recent economic downturn, this was one of the fastest growing areas in Florida.

#### **Collier County**

Collier County is on the southwest coast of Florida, bordering the Gulf of Mexico with Naples as its largest city. In 2010, the county had 321,520 residents. Eleven percent of county residents live in the three incorporated municipalities: Everglades City, Marco Island, and Naples. Over the last ten years, the population in this county grew by 28 percent. The University of Florida, Bureau of Economic Research projects the county's population will reach 330,700 by 2015.

#### Lee County

Lee County is on the southwest coast of Florida, bordering the Gulf of Mexico with Cape Coral as it largest city. In 2010, the county had 618,754 residents. Forty-four percent of county residents live in the five incorporated municipalities:

Bonita Springs, Cape Coral, Fort Myers, Fort Myers Beach, and Sanibel. Over the last ten years, the population in this county grew by 40 percent. The University of Florida, Bureau of Economic Research projects the county's population will reach 625,500 by 2015.

# The Southwest Florida Shelf Integrated Conceptual Ecosystem Model

#### **Conceptual Diagram: Picturing the Ecosystem**

The first step in the systematic MARES process is to develop conceptual diagrams (here a series of cross-section infographics) of the geographic provinces, the processes operating upon them, and the factors affecting their condition (Figures 7-10). The SWFS ecosystem consists of benthic offshore habitats, inshore flats, coastal wetlands, oyster reefs, and submerged aquatic vegetation (SAV), as well as the overlying water column and the fish and shellfish that move among these habitats (see appendices for more information). Degradation of habitats is a major concern in the SWFS because it reduces ecosystem services that

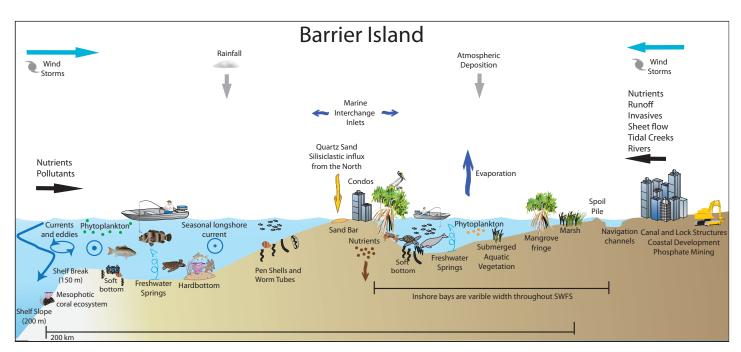


Figure 7. Conceptual diagram of the Southwest Florida Shelf Barrier Islands Province ecosystem, processes operating upon it, and factors affecting its condition.

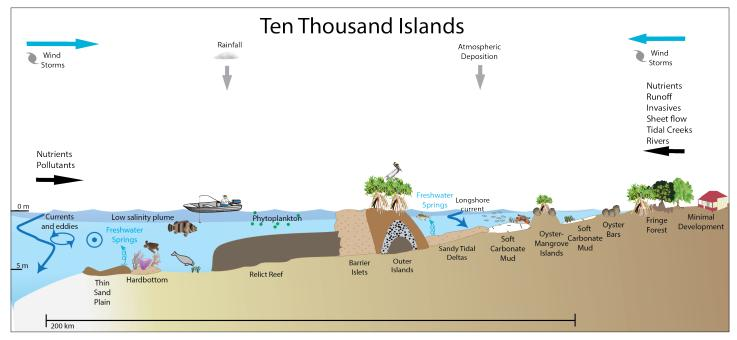


Figure 8. Conceptual diagram of the Southwest Florida Shelf Ten Thousand Islands Province ecosystem, processes operating upon it, and factors affecting its condition.

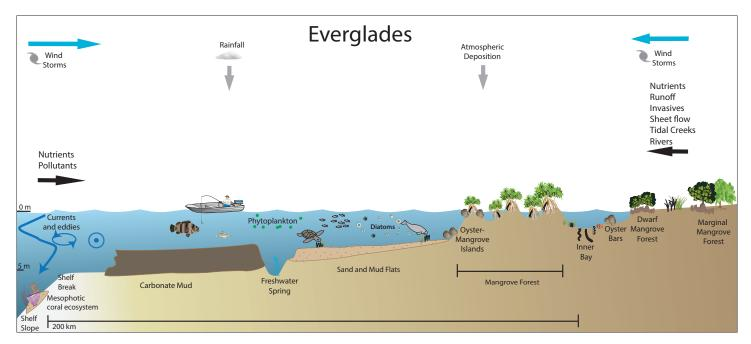


Figure 9. Conceptual diagram of the Southwest Florida Shelf Everglades Province ecosystem, processes operating upon it, and factors affecting its condition.

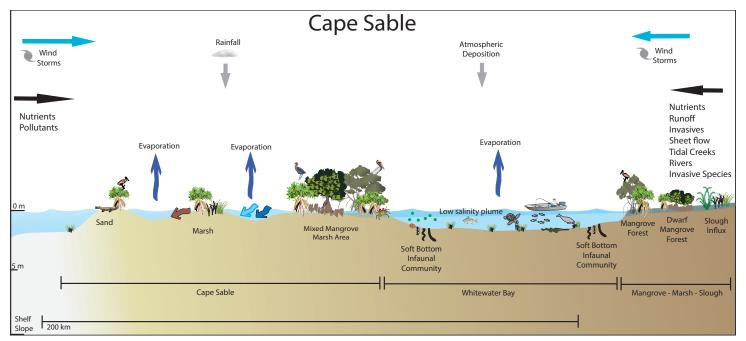


Figure 10. Conceptual diagram of the Southwest Florida Shelf Cape Sable Province ecosystem, processes operating upon it, and factors affecting its condition.

residents rely upon, including recreational and commercial fishing and tourism. Local factors that affect the ecosystem and its services are altered freshwater flows, fishing, tourism, and land-use changes that alter sediment and toxin loading. Regional factors that affect the ecosystem include nutrient inputs to the water column, while global factors include increasing water temperatures. Application of the DPSER framework leads to construction of narratives of the processes that sustain and change the ecosystem based on elements identified in the conceptual diagram (Figure 11).

## Applying the Model in the Southwest Florida Shelf: Altered Freshwater Inflows

To illustrate how elements of the MARES DPSER model can be used to organize and analyze an ecosystem management issue in the SWFS, consider the issue of altered freshwater inflows, which are the focus of a number of management activities. In this case, the *Drivers* of change in the coastal marine ecosystem are regional water management in South Florida and wetland drainage for housing development near the southwest coast. Major concerns related to regional water management focus on the use of the Caloosahatchee

Estuary as an artificial outlet from Lake Okeechobee and the use of the lake as a reservoir for regional water supply. The effects of local development are illustrated by efforts to drain the now-defunct Golden Gates Estates development, which involved construction of the Faka-Union Canal (Figure 12). In both cases, the resulting changes to the quantity, quality, timing, and distribution of freshwater inflow represent the *Pressures* acting on the coastal marine ecosystem.

These *Pressures* cause a change in the *State* of the ecosystem, most directly on conditions in the water column. In both cases, the major effect of altered inflow has been to exacerbate extreme flows. Inflow to the Caloosahatchee Estuary fluctuates between extremely high flow and no flow. Construction of the Faka-Union Canal has had the effect of collecting and focusing freshwater inflow from wetland discharge in the vicinity of the canal outlet while reducing freshwater inflow in adjacent areas of the coast. Changes in freshwater inflow alter salinity patterns and the availability of nutrients, particularly in nearshore waters.

These changes, in turn, alter the distribution and quality of wetland and benthic habitats and the *Ecosystem Services* they provide. For example, both oyster reefs and SAV beds

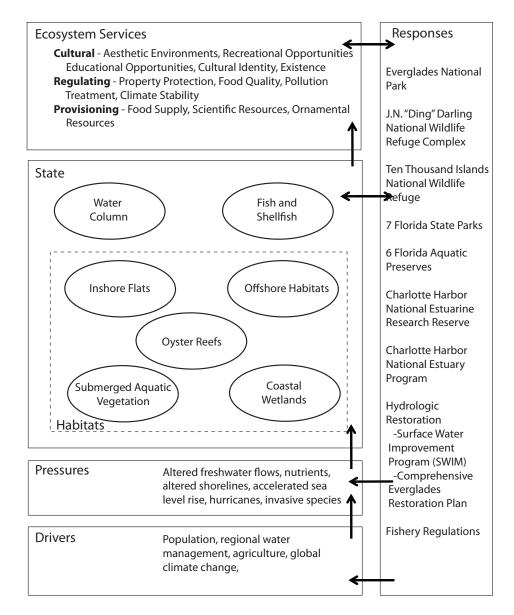


Figure 11. MARES Drivers-Pressures-Ecosystem Services-Response framework for the Southwest Florida Shelf subregion.

are sensitive to changes in salinity and nutrients in the water column, and both serve as nursery and feeding habitats that support commercial and recreational fisheries in the region. Freshwater discharge from Lake Okeechobee is a factor in the development of harmful algal blooms that directly affect people's enjoyment of coastal waters.

In *Response* to interest to maintain and improve these *Ecosystem Services*, water managers have initiated various efforts to mitigate the adverse effects of altered freshwater inflow. In the area of the Faka-Union Canal, there are efforts

to restore more natural hydrologic conditions in the drained wetlands and redistribute flows to the coast. In the case of managing inflows into the Caloosahatchee Estuary, water managers must weigh the impacts and benefits in the coastal marine ecosystem against competing impacts and benefits in other parts of the South Florida region that are now also tied to Lake Okeechobee. Here, the management *Response* includes efforts to monitor changes in conditions in the estuary and coastal waters and better document and evaluate the impacts of changes in freshwater inflows.

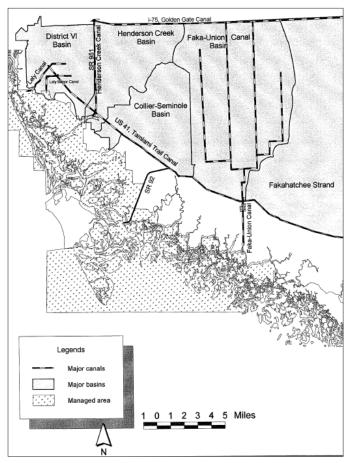


Figure 12. Canals affecting freshwater inflow into the Ten Thousand Island Province (from Rookery Bay management plan).

## Drivers and Pressures: Sources of Change

It is useful to distinguish between *Pressures* arising from far-field causes and those arising from near-field causes. The distinction between far-field and near-field *Pressures* has practical implications in deciding how to respond to the resulting changes in the ecosystem. Far-field *Pressures* alter environmental conditions at the boundary of the ecosystem, and their effects propagate throughout the ecosystem. Far-field *Pressures* of concern in the SWFS region include pressures related to climate change and pollution from freshwater runoff into the Gulf of Mexico from distant sources like the Mississippi River. Near-field *Pressures* are generated internally, and their effect varies in intensity across the ecosystem. Near-field *Pressures* of concern include altered freshwater flows generated from within South Florida and nutrient runoff from agriculture and coastal

communities in the region. Concern is growing over the impact of the lionfish, a recently arrived invasive species, on native fisheries.

# Far-Field Drivers and Pressures: Global Climate Change

Although far-field factors are outside of the realm of management control within the SWFS, it is important that the general public and decision makers are aware of their influence to better understand the impact of management actions against the broader suite of Pressures acting upon the ecosystem (Table 1). Global processes that influence the SWFS will be particularly difficult to manage given that global treaty agreements or global behavioral changes are required for a response that can effectively mitigate the pressure. The most prevalent global driver that produces direct impacts in the SWFS is climate change resulting from the rising concentration of CO, in the atmosphere. Longterm changes caused by ocean acidification, sea-level rise, sea surface temperature, rainfall, and hurricane severity and frequency are expected to occur as a result. South Florida, with its low elevation, high coastal population density, and unique ecosystems, including the Everglades and coastal wetlands, will likely be dramatically affected by these changes. It remains to be seen just how, and to what extent, the salinity, water quality, and coastal circulation of South Florida's coastal waters, bays, and estuaries will be affected by global climate change.

#### Ocean Acidification

Increasing concentrations of CO<sub>2</sub> in the atmosphere and the ocean affect the chemistry of ocean waters. Roughly 30 percent of the anthropogenically-released CO<sub>2</sub> has been absorbed by the global oceans (Feely *et al.*, 2004). Increased concentration of CO<sub>2</sub> lowers the pH of seawater, making it more acidic and decreasing the saturation state of aragonite. This makes it more difficult for marine organisms like corals to build and support their skeletal structures (Kleypas *et al.*, 2006; Manzello *et al.*, 2007). This potential impact on corals deserves significant attention in the Florida Keys because they are such an important contributor to the economy (Johns *et al.*, 2001). Increased concentrations of CO<sub>2</sub> and HCO3<sup>-</sup> (bicarbonate) also increase seagrass production (Hall-Spencer *et al.*, 2008), leaf photosynthetic rates

(Zimmerman *et al.*, 1997), and plant reproductive output (Palacios and Zimmerman, 2007). Moreover, acidification will occur relatively slowly, allowing some organisms to adapt. Because the interactions among different ecosystem components are complex (Hendriks *et al.*, 2010), it is not yet clear what effects acidification will have on the coastal marine ecosystem of South Florida.

#### Accelerated Sea-Level Rise

The SWFS is situated at a low elevation and is vulnerable to sea-level rise in the United States. The IPCC 2007 projections for sea-level rise range from 20-60 cm during the 21st century; however, these rates do not include factors such as ice sheet flow dynamics that could significantly increase the rate. The more recent *Copenhagen Report* (Allison *et al.*, 2009) states that the IPCC (2007) report underestimated

sea-level rise and that it may be as much as twice what has been projected. "For unmitigated emissions [sea-level rise] may well exceed 1 meter" by 2100, with an upper limit at approximately 2 meters (Allison *et al.*, 2009).

The Southeast Florida Regional Climate Change Compact (2011) counties have developed a consensus trajectory for sea level through 2060 (Figure 13). The consensus sea level projections are based on "(1) global and local sea level measurements which document an accelerating rate of sealevel rise, (2) the preponderance of scientific evidence that recent land-based ice loss is increasing, and (3) global climate models that conclude the rate of sea-level rise will continue to accelerate." The projected trajectory is enveloped by an upper and lower rate projection, reflecting the underlying scientific uncertainties. Sea level in South Florida is projected to rise one foot above the 2010 reference level, relative to land surface, sometime between 2040 and 2070. A two-foot

Table 1. Far-field drivers and pressures of greatest importance to the Southwest Florida Shelf.

Driver: Climate Change	Pressure: All pressures that arise from increasing CO <sub>2</sub>
Ocean acidification	
Sea-level rise	
Increasing water and air temperature	
Altered regional rainfall and evaporation patterns	
Changes in tropical storm intensity, duration, and/or frequency	
Driver: Water-Based Activities:	Pressure: Recreation, fishing, tourism, commerce/shipping
Fishing	Commercial, recreational, and subsistence

Driver: Water-Based Activities:	Pressure: Recreation, fishing, tourism, commerce/shipping
Fishing	Commercial, recreational, and subsistence
Marine debris	Ghost traps, fishing line, waste
Contaminant releases	Marine spills, pathogen shedding, disease transport
Driver: Land-Based Activities:	Pressure: Tourism, agriculture, shelter, water management, waste management, and human population
Changes in freshwater inflow	Quality (nutrient loading, contaminants), quantity, timing, or distribution
Contaminant releases	Septic tanks, fertilizers, industrial waste, construction debris, manufacturing, and industrial pollutants (e.g., mercury from coal plants)

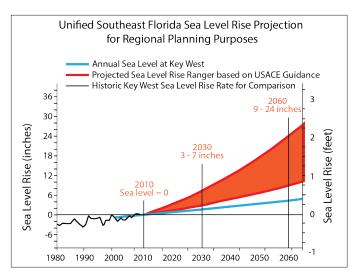


Figure 13. Unified southeast Florida sea-level rise projection for regional planning (Southeast Florida Regional Climate Change Compact, 2011; calculations courtesy of K. Esterson, U.S. Army Corps of Engineers).

rise is considered possible by 2060. By 2060, it is expected that the rate of sea-level rise will have increased to between 2 and 6 inches per decade. Sea level rose at an average rate of 0.88 inches per decade between 1913 and 1999.

The global phenomenon of climate change and sea-level rise will alter the relative position of sea level, tides, and currents along the SWFS. The geomorphology of the extensive shallow water, including numerous mangrove islands, reflect the influence of a stable regime of slowly rising sea level (average rate of 4 cm/100 years) during the past ~3200 years (Wanless et al., 1994, 2000). Since about 1930, the relative rate of sea-level rise has increased substantially, averaging 30-40 cm/100 years (Wanless et al., 1994). As a result, significant changes have occurred in the coastal systems, including increased erosion and saltwater encroachment. Continuation of this rate will push marine water far into freshwater environments, resulting in a substantial loss of freshwater wetlands (on mainland South Florida) and diminished groundwater resources. An important aspect of sea-level rise for the SWFS is that this will also push storm surge from storms further inshore.

Unless matched by a compensating increase in sediment accretion, the acceleration of sea-level rise will alter the balance between these two processes that has prevailed in recent times. The result will be potentially rapid changes in the geomorphology of the coast. Over decadal and centennial

time scales, a high rate of sea level rise increases the tidal prism. Intertidal flats may become subtidal; subtidal flats may deepen and experience lower ambient light levels and greater frequencies or intensities of hypoxia. With deepening comes a concomitant change in sedimentary character, with substrates becoming finer grained and more mud rich. Oyster reefs become less productive with increasing subtidal depth and can effectively "drown" and disappear; such phenomena have been documented in Holocene sediment cores. Mangrove-forested islands can also drown when the rate of the sea-level rise exceeds the rate of peat production.

Accelerated sea-level rise and the resulting change in shoreline morphology also affects the distribution of salinities within the estuaries and, therefore, the position of the salinity gradient and ecotones. Shifts in salinity affect an organism's ability to osmoregulate and can cause physiologic stress and mortality. Changes in the salinity gradient not only shift the biogeographic distribution of organisms, but may also place appropriate salinities in what is otherwise a less hospitable habitat due to other environmental conditions. For example, the incursion of higher salinity water within estuaries of the Ten Thousand Islands has placed the most productive waters for oyster growth and reproduction within the river channels, rather than the inner bays. River channels have much less accommodation space for oyster reef development than inner bays, and river channel substrates are generally too mobile to permit oyster settlement and survival.

#### **Increasing Temperature**

Climate forecasts predict an increase in summer air temperatures of between 2-4°C and an increase in winter air temperatures by 3°C over the next century. Warmer temperatures will be accompanied by changes in rainfall and the frequency and intensity of storms (IPCC, 2007). Within the Gulf of Mexico, a 2-3°C temperature increase is predicted based upon IPCC scenarios and downscaled global climate circulation models (Liu *et al.*, 2000). These changes in temperature will have a significant impact on the biota of the SWFS.

#### **Altered Rainfall and Evaporation**

The net effect that global climate change will have on rainfall and evaporation in South Florida is uncertain. The IPCC (2007) report indicates that there will be a likely decrease

in precipitation over subtropical land regions and increased evaporation rates (Allison *et al.*, 2009). However, increased temperatures are also associated with an increase in the frequency of thunderstorms, particularly in the tropics and southeastern United States (Trap *et al.*, 2007; Aumann *et al.*, 2008). Thunderstorms are the major source of rainfall during the summer wet season in South Florida. In addition to rainfall, thunderstorms play a role in fire generation in south Florida (Gunderson and Synder, 1994).

#### Frequency and Intensity of Tropical Storms

The IPCC Summary Report for Policymakers (2007, p. 12) states that "it is likely that future tropical cyclones (typhoons and hurricanes) will become more intense, with larger peak wind speeds and heavier precipitation associated with ongoing increases of tropical SSTs" [sea surface temperatures]. The Copenhagen Report (Allison *et al.*, 2009) discusses evidence that hurricane activity has increased over the past decade, and the number of number of category 4 and 5 hurricanes has also increased globally. An increase in tropical storms promises increased rainfall over land and increased mixing of shallow

surface waters of the Florida Shelf during the passage of these storms (e.g., Ortner *et al.*, 1984). The passage of intense storms can resuspend sediments and reduce the transparency of the water column (e.g., Chen *et al.*, 2009), resulting in a potential reduction in pelagic primary production in coastal waters. The combination of wind and storm surges have caused substantial die-off in the mangrove forests of the southwest coast (Smith *et al.*, 1994, 2009; Wanless *et al.*, 1994) with a number of related effects including increased erosion due to an uprooting of trees, increases in carbon and nutrients released into the waters, and repopulation of denuded areas by invasive species.

#### **Near-Field Drivers and Pressures**

Near-field *Drivers* and *Pressures* relate to the high rate of population growth and development occurring in Collier and Lee counties, which affect the coastal marine ecosystem directly through changes to the shoreline and indirectly through degradation of water quality and altered freshwater inflows (Charlotte Harbor National Estuary Program, 2008), Table 2. Water quality is affected by nutrient loads and

Table 2. Near-field drivers and pressures of greatest importance to the Southwest Florida Shelf.

Water-Based Activities:	Recreation, fishing, tourism, commerce/shipping
Fishing	Commercial, recreational, and subsistence
Groundings	Benthic habitat/community destruction, propeller scars, anchor damage
Dredging	Damage to bottom benthic habitat/community destruction, sedimentation, and altered circulation
Marine debris	Ghost traps, fishing line, waste
Noise	Boating, military, oil exploration, and drilling
Invasive species	For example, lionfish
Contaminant releases	Marine spills, pathogen shedding, disease transport
Land-Based Activities:	Tourism, agriculture, shelter, water management, waste management
Alteration of shorelines	Shoreline hardening, increased impermeable surface area, loss of wetlands, dredging
Changes in freshwater inflow	Quality (nutrient loading, contaminants), quantity, timing, or distribution
Contaminant releases	Septic tanks, fertilizers, industrial waste, construction debris, manufacturing and industrial pollutants (e.g., mercury from coal plants)

pollutants carried in runoff from developed and agricultural areas, in discharge from septic tanks and waste treatment plants, and deposition from the atmosphere. Development alters the hydrological functioning of wetlands locally, and water management for the South Florida region has altered the flow regime of rivers in the region. These hydrologic changes alter the amount, timing, and location of freshwater inflow to estuaries and inshore areas of the coastal marine ecosystem. This, in turn, affects the salinity of inshore waters and the many species of plants and animals that are sensitive to salinity.

#### **Nutrients**

Eutrophication of coastal waters, resulting from increased nutrient loads, can increase the occurrence of harmful algal blooms. The link between coastal eutrophication and harmful algal blooms has not been made definitively for the SWFS region (Walsh *et al.*, 2009; Vargo, 2009); however, eutrophication has been demonstrated to enhance the development of harmful algal blooms in other regions (cf., Anderson *et al.*, 2008).

Several sources contribute nutrients to the water column of the SWFS, including nutrient loading from freshwater inflows, nutrients released from benthic communities, and the intrusion of bottom waters from the Gulf of Mexico Loop Current. Estuaries are a major source of nutrients, in both dissolved inorganic and organic forms, that support primary production near the shore (Vargo et al., 2008). In particular, dissolved organic forms of nitrogen are the major form of this essential nutrient in the rivers that flow into the SWFS coastal waters (McPherson and Miller, 1990). Further offshore, nitrogen and phosphorus enter the shelf ecosystem from upwelling of subsurface waters in the Loop Current (Walsh et al., 2006). Additional biological inputs occur from the nitrogen-fixing cyanobacteria Trichodesmium spp., which often blooms in summer in response to the seasonal input of iron from atmospheric dust transported westward from the Sahara (Walsh and Steidinger, 2001). When Trichodesmium spp. bloom, they release measurable quantities of dissolved organic nitrogen that subsequently supports primary production in the water column. Direct atmospheric inputs of nitrogen also occur through wet and dry deposition in the eastern Gulf of Mexico (Paerl et al., 2002). In total, these sources can support dense algal blooms on the SWFS, although no individual nutrient source is apparently sufficient to maintain prolonged bloom events (Vargo *et al.*, 2008; Vargo, 2009).

#### **Altered Freshwater Inflows**

The balance between saltwater influx from the marine systems and freshwater flow from the terrestrial systems is what defines the transitions within any coastal wetland environment. Landscape alterations and water management practices that change natural flow patterns are one of the primary drivers in coastal ecosystems (Davis et al., 2005; Sklar and Browder, 1998). Changes in flow cause a cascade of changes to other key physical components of the ecosystems, including water depth, salinity, nutrients, and dissolved oxygen, which cause changes in biological components such as productivity, community structure, and species composition (Sklar and Browder, 1998). Diverting or limiting water flow affects the sediments carried by the rivers, which affects the supply of raw materials needed to maintain or build up the coast, and the nutrients to promote plant growth, critical factors that enable the coastal wetlands to keep pace with rising sea levels (Sklar and Browder, 1998). Altered freshwater flow patterns also have damaging consequences for eastern oysters (Crassostrea virginica) and, therefore, the entire oyster reef ecosystem (Volety et al., 2009).

Freshwater is over discharged into some estuaries (e.g., Faka Union Bay in the Ten Thousand Islands and the Caloosahatchee River in the Barrier Islands Province), and the magnitude of freshwater releases can be extreme, causing freshets that can unduly stress faunas and floras. In other estuaries, freshwater sheetflow is interrupted because of drainage canal networks that redirect freshwater to one bay. This phenomenon has been particularly devastating to the bays west of Faka Union Bay in the Ten Thousand Islands which, as a result, have anomalously high salinities. The timing of freshwater delivery is also of importance. Freshets during times of spawning or larval recruitment can obviate an entire year's reproductive effort.

Freshwater inflows to the Caloosahatchee Estuary have been modified by construction of an artificial outlet from Lake Okeechobee into the Caloosahatchee River. Freshwater diversion into the Caloosahatchee Estuary is controlled by the Franklin Lock and Dam (S-79). The flow of water from the lake into the river is managed as part of efforts to

control water levels in the lake. Freshwater release can be of great magnitude and result in dramatic fluctuations between near-marine salinity and freshwater. At low flow times, a salinity wedge threatens the upper limits of tolerance of the tape grass (Vallisneria americana) communities found in the upper Caloosahatchee Estuary. At the other extreme, dramatic freshwater discharge can lower salinities in San Carlos Bay to levels deleterious to seagrasses. Natural cycles of precipitation and the resulting increases and decreases in salinity do not always follow wet season (June through October) and dry season patterns (November through May) in the river downstream from the dam (Kraemer et al., 1999).

The quantity, timing, and distribution of freshwater inflow to Faka Union Bay and adjacent areas of the Ten Thousand Islands changed substantially with construction of a system of canals to drain the Golden Gate Estates development (Figure 12). Originally, the bay received freshwater inflow from the Wood River, a small natural tributary of Picayune Strand. The Faka Union Canal watershed now includes Southern Golden Gate Estates (SGGE, site of the present Picayune Strand Restoration Project, located between U.S. Highway 75 and State Road 41) and part of Northern Golden Gate Estates (NGGE), which lies north of U.S.Highway 75.

Popowski et al. (2004) provides the following summary of the resulting changes. Faka Union Canal discharge records measured at the gauging station located upstream from the outfall weir are available starting in 1969. The average discharges for the period of record are 115 cubic feet per second (cfs) during the dry season (November through May) and 460 cfs during the wet season (June through October) (SFWMD, 1996). An extreme discharge of 3,200 cfs occurred right after the canals were built. Flows exceeding 2000 cfs have occurred in recent years (i.e., 1995 and 1999) (District DBHydro database).

The canal system greatly increases the inflow of freshwater into Faka Union Bay at the expense of inflow to other nearby areas. Inflows are increased during the wet season and decreased during the dry. As a result, the transition between wet season flow and dry season flow has become more abrupt, and the natural seasonal difference flows accentuated. The canal system diverted surface and groundwater flow from Fakahatchee Bay, which lies directly east of Faka Union Bay and downstream from Fakahatchee Strand. The diversion reduced both wet season and dry season flows to the larger bay, although Fakahatchee Bay was influenced by low-salinity water entering from Faka Union Bay through a direct connection between the two bays. The canal system and associated road system also diverted surface and groundwater away from the small rivers and bays immediately west of Faka Union Bay, including Pumpkin River and Pumpkin Bay. Both spatial and temporal changes in salinity patterns occurred as a result of changes in freshwater inflow regimes (Popowski et al., 2004).

In the southwest coastal area of the Everglades, the altered freshwater regime has altered the hydroperiods and delivers relatively high nitrogen loads, stimulating productivity and leading to the invasion of opportunistic native plants and invasive exotics (Sklar and Browder, 1998). Childers et al. (2006) found that reduced freshwater flow was associated with higher total phosphorus from marine sources in the Shark River Slough mangrove estuaries. The volume of flow is also critical to productivity. There is an optimum flow level, below which nutrient deficiencies and soil oxidation can occur and above which abrasive flows and waterlogging of the wetlands can occur (Sklar and Browder, 1998).

#### Other Pressures: Invasive Species Introduction

The animal trade industry has resulted in the release of numerous non-native species to South Florida, including the marine ecosystem of the Florida Keys. One example is the spread of lionfish, Pterois volitans, that now inhabit the Bahamas and the east coast of the United States, including the Florida Keys National Marine Sanctuary (Whitfield et al., 2002, 2007). These predatory fish have been reported to kill 1.44 native fish per hour on average in nearby Bahamian coral reefs (Cote and Maljkovic, 2010). In fact, this high predation rate has resulted in a reduction of native fish recruitment by an average of 79 percent in reefs with P. volitans (Albins and Hixon, 2008).

## **State: Key Attributes of the Ecosystem**

The State of the ecosystem is defined, operationally, by attributes. Attributes are a parsimonious subset of all descriptive characteristics of an environment that represent its overall condition (Ogden et al., 2005). The marine waters of the Florida Keys support an ecologically-diverse environment, which can be divided into five components to better describe its defining attributes and underlying processes: (1) water column; (2) fish and shellfish; and five habitat communities: (3) inshore flats; (4) submerged aquatic vegetation; (5) oyster reefs; (6) benthic offshore; and (7) coastal wetlands. State submodels for each are provided as appendices to this report.

#### **Water Column**

The water column encompasses the physical, chemical, and biological characteristics of the water column, including benthic sediment, phytoplankton, and zooplankton suspended in the water column. Water quality on the SWFS is affected by the biogeochemical processes that regulate the cycling and concentration of particulate and dissolved materials in the water column. A diverse set of sources and sinks for these constituents occur at the boundaries of the shelf waters and include bottom sediments, the contiguous oceanic waters of the Gulf of Mexico, and the riverine inflows along the west Florida coast. The spatial gradients in dissolved and particulate matter are mainly from higher levels at the coast to lower levels in offshore waters, with maximum concentrations of dissolved and particulate materials near the coastal inflows and estuaries. The constituents are modified through biogeochemical cycling in both the water column and the sediments. Residence times of dissolved and particulate matter on the Florida Shelf can be on the order of weeks to months, as the flow regime constrains surface waters onshore of a convergent boundary at mid-shelf (Yang et al., 1999). Thus, two of the ecosystem attributes that people care about, harmful algal blooms dominated by the toxic dinoflagellate Karenia brevis (Steidinger et al., 1998) and "blackwater" events (Hu et al., 2003), can be retained on the inner shelf for periods of weeks to months.

#### Fish and Shellfish

The fish and macroinvertebrate fauna of the Ten Thousand Islands support both recreational and commercial fishing. The short list of target species inshore includes snook, tarpon, red drum, spotted seatrout, pompano, and sharks. Offshore, the principal target species are snapper, grouper, cobia, permit, barracuda, king and Spanish mackerels, and more sharks. Inshore are many other fish that provide good opportunities for anglers, as well as a myriad of smaller fish that serve as bait for fishermen and the prey of fishing targets. The first category includes spotted and sand seatrout, sheepshead porgy, and hardhead catfish. Browder et al. (1986) documented at least 79 fish species and 70 macroinvertebrate species that fit the lower and middle levels of the faunal food web. Dominant fish were bay anchovy, yellowfin menhaden, scaled sardine, striped anchovy, pinfish, and silver perch. Shirley et al. (2005) listed as dominants spotfin mojarra, silver jenny, fringed flounder, pigfish, and blackcheeked tonguefish. Pink shrimp were among the numerically dominant species in Shirley et al. (2005), and the total catch of pink shrimp was of similar magnitude in a 1972 trawl study of Fakahatchee and Faka Union bays by Carter et al. (1973). Pink shrimp were the second most abundant decapod, following caridean shrimp in abundance, in Browder et al. (1986). Species composition changes seasonally and varies by bay system (Shirley et al., 2005).

Several species of special concern are a part of the aquatic fauna of the Ten Thousand Islands. Southwest Florida is the last stronghold for the endangered smalltooth sawfish, and 619,013 acres of the combined Ten Thousand Islands and Everglades regions have been declared critical habitat for this species. Waters of the Ten Thousand Islands are also important habitat for the goliath grouper, once an important fishery species. The West Indian manatee is another major endangered species living in the Ten Thousand Islands. Kemp's Ridley, green, leatherback, and Atlantic loggerhead sea turtles are other listed endangered species for which the Ten Thousand Islands are an important habitat.

#### **Habitats**

#### **Inshore Flats**

Inshore flats are defined as flat bottom, sub- or intertidal habitats that lack an epifaunal oyster or sea grass community and are located inside the outer coastal margin. The two most significant environmental characteristics that control the communities of infauna and epifauna on a flat are the height of the substrate relative to mean sea level and the sedimentary consistency of the substrate. The distinguishing characteristics of relative water depth with respect to mean sea level and the sedimentary substrate composition are used to define inshore flat habitat types: habitats may be subtidal or intertidal; subtidal substrates may be composed of sand and mud or mud; and intertidal substrates are composed of sand. Additionally, intertidal sand flats occur as one of two varieties that are distinguished by the relative stability and residence time of the sands. Storm tidal deltas form on the inside edges of the outer and inner bays landward of tidal inlets. During storm flood tides, sands are transported landward and deposited on these deltas (ebb flood deltas may also occur seaward, but tend to be ephemeral, as the sands deposited in these features are quickly remobilized and transported away; El-Ashry and Wanless, 1965). Consequently, storm tidal deltas remain stable between storm and extreme tidal events. Intertidal sand flats also occur as beach aprons on the bayside of islands. These structures are influenced by waves and by tidal cycle fluctuations.

#### Submerged Aquatic Vegetation (SAV)

SAV, for the purpose of this conceptual model, includes the vascular underwater plants that live in estuarine and nearshore coastal waters. SAV beds are primarily comprised of three seagrasses: turtle grass (Thalassia testudinum), manatee grass (Syringodium filiforme), and Cuban shoal grass (Halodule wrightii). Seagrass beds are extensive in the shallow Gulf waters south of Cape Romano. Marine seagrasses that occur in the Ten Thousand Islands include the three species already mentioned and two Halophila species, star grass (H. engelmannii) and paddle grass (H. decipiens). In areas of low salinity, such as near the mouth of freshwater rivers and creeks, widgeon grass (Ruppia maritima) can be found. *Ruppia* is generally found in waters of 25 ppt or less; however, it can tolerate a wide range of salinities from fresh to 32 ppt. As a result, the distribution and abundance of Ruppia can vary seasonally. Tape grass (V. americana) is the dominant SAV in the upper Caloosahatchee Estuary and occurs in well-defined beds in shallow water.

#### **Oyster Reefs**

Oysters, Crassostrea virginica, are natural components of estuaries along the eastern seaboard of the United States, as well as the estuaries in the Gulf of Mexico, and were once abundant in the estuaries of southwest and southeast Florida (RECOVER, 2007). Along the southwest Florida coast, oysters exist within the estuarine and coastal areas as extensive reefs or isolated clusters or are attached to prop roots of red mangroves, often extending out at the base of mangroves. Oyster reef development occurred along the southwest Florida coast over the last 3500 years, with reef development having a significant impact on coastal geomorphology. As reefs become emergent at low tide, they become the centers for red mangrove propagule settlement, and reefs transform into mangrove-forested islands. These islands entrap freshwater and predispose the region to estuarine conditions (Parkinson, 1989; Wohlpart, 2007). In the present day, oyster reefs are extensive along the Charlotte Harbor to the Ten Thousand Islands, with reef development decreasing southeast of Chatam River towards Everglades National Park (Savarese et al., 2004; Volety et al., 2009). In estuaries north of Lostman's and Broad rivers, oysters are also found on the prop-roots of red mangroves fringing the inner bays. In most of the estuaries, the extent of oyster reef coverage ranges between 5-20 acres (Volety and Savarese, 2001; Savarese et al., 2004; Volety et al., 2009).

#### Benthic Offshore

The "live bottom" and other benthic offshore habitats on the continental shelf support the biological diversity of the SWFS region, although the connectivity to inshore estuarine areas and to the Florida Keys is not well understood. Commercially valuable fish and invertebrate species (e.g., red drum, pink shrimp, stone crab) use the shelf and estuaries for part of their life cycle and depend on benthic habitats in the Gulf of Mexico. Benthic offshore habitats are thought to be the source of shells that are a characteristic feature of beaches in the region, especially on Sanibel Island.

Benthic offshore habitats in southwest Florida include hardbottom communities with a diverse epibiota that includes hard and soft corals, macroalgae, and is used by abundant populations of fish species. The hardbottom areas are typically at intermediate depths where limestone outcroppings occur. A thin veneer of overlying sand, when combined with storms and waves, can cause scouring and dislodging of epibiota and transport to barrier island beaches. The shallow depths are colonized by pen shells and quartz sands with shells and other mollusks, such as fighting conchs (Butrycon spp.) and calico scallops (Argopectin sp.). Deeper depths contain low relief limestone with barrel sponges interspersed with areas of crushed shell and carbonate sediments and occasional Halophila decipiens, especially in the Cape Sable Province and northwestern Florida Bay.

There are many attributes of benthic offshore habitats that people care about. In the Barrier Islands Province, beaches are popular shelling destinations. The benthic offshore habitats are the source of the shells, which are transported to the barrier islands during tropical storms and cold fronts. Changes affecting the productive offshore habitats or delivery could threaten the tourism economy. In Lee County, tourism employs one out of every five people, with over five million visitors per year generating over \$3 billion in economic revenues (http://www.leevcb.com/statistics/ index.php). Commercially valuable fish and invertebrate species (e.g., red drum, pink shrimp, stone crab) use the shelf and estuaries for part of their life cycle and depend on the offshore benthic habitats.

#### Coastal Wetlands

Within the context of the SWFS ICEM, coastal wetlands are defined as the saltwater zone landward of the coastal margin, which includes the marshes, flats, and mangroves and the intermittent creeks, channels, and rivulets that flow through these areas. The coastal wetlands form a critical ecotone at the boundary between freshwater and marine environments, making them particularly vulnerable to impacts from sea-level rise and changes in intensity and frequency of coastal storms. The IPCC (IPCC, 2007) has identified coastal mangroves and salt marshes as environments that "are likely to be especially affected by climate change" due to "multiple stresses" associated with changing climatic patterns. The four provinces of the southwest coast differ in the nature and extent of their coastal wetlands habitat. The Barrier Islands are predominantly marshes, whereas the region from Ten Thousand Islands south to Cape Sable is described by Davis et al. (2005) as "a brackish water ecotone of coastal bays and lakes, mangrove and buttonwood forests, salt marshes, tidal creeks, and upland hammocks." Around Cape Sable and Whitewater Bay, the dwarf mangrove forests are found. The southwest coastal zone includes more than 148,263 acres of mangroves (Smith et al., 1994) and 54,800 acres of salt marshes. NOAA's Coastal Wetlands Inventory (Field et al., 1991) lists the Ten Thousand Islands as having the largest extent of coastal wetlands of any estuarine drainage in the continental United States (2,165,000 acres).

The coastal wetlands of the FSWS region are highly productive in small demersal fishes and invertebrates (Heald et al., 1984; Lorenz, 1999) that, during relatively low water periods, become highly exploited by water bird species (Lorenz et al., 2002; Odum et al., 1982; Ogden, 1994; Powell, 1987) and game fish (Odum et al., 1982; Odum and Heald, 1975). These wetlands also provide critical nesting habitat for water birds (Kushlan and Frohring, 1986; Ogden, 1994) and nursery habitat for fishery species (Ashton and Eggleston, 2008; Comp and Seaman, 1985; Lewis et al., 1988; Manson et al., 2005). In addition, these wetlands enhance the fish biomass on nearby seagrass beds (Manson et al., 2005; Thayer and Chester, 1989), and oysters have been found to assimilate mangrove organic material (Surge et al., 2003; Cannicci et al., 2008), thereby playing a role in seagrass and oyster reef ecosystems. Furthermore, organic export from mangrove forests provides nutrients to surrounding ecosystems (Lugo and Snedaker, 1974; Odum and Heald, 1975; Twilley, 1985, 1988; Nixon, 1980) but mangrove forests, depending on the type, can also sequester nutrients and act as a wastewater filter (Ewel et al., 1998), thereby playing a role in water quality as well.

# **Ecosystem Services: What People Care About**

Ecosystem Services are the benefits that humans derive from the ecosystem. They are what link people to the State of the ecosystem, through "attributes [of the environment] that people care about." Ecosystem Services have value for people who live in the ecosystem and people who do not. The value of Ecosystem Services is related to environmental conditions, and this value can be measured and reported in a monetary, cultural, or social context.

The MARES project identifies 12 distinct *Ecosystem Services* provided by the SFCME (Table 3). These can be categorized as cultural, regulating, and provisioning services, following the approach taken in the Millennium

Ecosystem Assessment project (cf., Farber *et al.*, 2006). In this context, cultural services and goods are defined as the non-material benefits obtained from ecosystems such as spiritual and religious, recreation and ecotourism, aesthetic, inspirational, educational, sense of place, and cultural heritage. Provisioning services and goods are products obtained from ecosystems such as food, fresh water, fiber, biochemicals, and genetic resources. Regulating services and goods are benefits obtained from regulation of ecosystem processes such as climate regulation, disease regulation, water regulation, water purification, and pollination.

The importance of ecosystem services that support recreation and tourism in the SWFS region cannot be overstated. Florida leads the nation as the number one destination for saltwater fishing. Recreational boating is also a very popular

#### Table 3. Ecosystem services provided by the South Florida coastal marine ecosystem.

#### Cultural

Aesthetic and Existence—Provide aesthetic quality of aquatic and terrestrial environments (visual, olfactory, and auditory), therapeutic benefits, pristine wilderness for future generations.

Recreation—Provide suitable environment/setting for beach activities and other marine activities such as fishing, diving, snorkeling, motor and non-motor boating.

Science and Education—Provide a living laboratory for formal and informal education and for scientific research.

Cultural Amenity—Support a maritime way of life, sense of place, maritime tradition, spiritual experience.

#### **Provisioning**

Food/Fisheries—Provide safe-to-eat seafood.

Ornamental Resources—Provide materials for jewelry, fashion, aquaria, etc.

Medicinal/Biotechnology Resources—Provide natural materials and substances for inventions and cures.

#### Regulating

Hazard Moderation—Moderate to extreme environmental events (i.e., mitigation of waves and storm surge in the case of hurricanes).

Waste Treatment—Retain storm water, remove nutrients, contaminants, and sediment from water, and dampen noise. etc.

Climate Regulation—Moderate temperature and influence/control other processes such as wind, precipitation, and evaporation.

Atmospheric Regulation—Exchange carbon dioxide, oxygen, mercury, etc.

Biological Interactions—Regulate species interactions to maintain beneficial functions such as seed dispersal, pest/invasive control, herbivory, etc.

activity. In 2009, Lee and Collier counties had 67,098 registered recreational boats (Florida Fish and Wildlife Conservation Commission, 2010). This is about one boat for every 11 residents, compared with a statewide average of one boat for every 18 residents (Sidman et al., 2009). An economic study of Florida's beaches was compiled with data from 2003 and revealed that over 80 percent of all tourists to southwest Florida visited local beaches (Murley et al., 2003). The annual value of recreational saltwater fishing was estimated at \$5.6 billion, statewide, in 2000 (Morgan et al., 2010). In 1995, all tourism and recreation activities, including saltwater fishing, had an annual value of almost \$2 billion just in the area covered by the Charlotte Harbor National Estuary Program (Hazen and Sawyer, 1998). This area is at the northernmost extent of the SWFS region. Comparable figures are not yet available for the much larger remaining portion of the region.

### **Attributes People Care About: Linking State to Ecosystem Services**

Ecosystem Services refer to attributes of the coastal marine environment. The value of Ecosystem Services derives from the attributes that people care about. The set of "attributes that people care about" combines the idea of "attribute," as a characteristic that reflects the overall condition of the environment, with people's expectations and/or what they consider to be good. "Attributes that people care about" are difficult to define quantitatively compared with environmental parameters that can be simply and directly measured. Nonetheless, they are essential aspects of the benefits that people obtain from the environment and are often directly related to readily-measured parameters.

In general, people care about the sustainability of the coastal marine ecosystem. A sustainable ecosystem is required as the home to particular species that people are interested in, such as sport fish, marine birds, and large animals like sea turtles, dolphins, and mantees that people find engaging and interesting to watch in their native habitat. The attribute of sustainability requires a well-functioning, whole ecosystem in which all elements are healthy and functioning well, e.g., the water column, fish and shellfish populations, coastal wetlands, oyster reefs, seagrasses, and other benthic communities. Fish make use of the entire mosaic of benthic habitats over their life spans. In turn, the communities of organisms responsible for maintaining these habitats require just the right combination of characteristics in the water column, i.e., temperature, salinity, clarity, and nutrient concentrations, to thrive.

In the SWFS region, people are particularly concerned with threats to the quality of inshore and coastal waters. Characteristics of the water column, like clarity and cleanliness, i.e., the general absence of objectionable odor, nuisance, or disease-causing organisms, contributes to the aesthetic appeal of the coastal marine environment as a whole. Water quality is a factor in the main attributes of the coastal marine environment that people care about: the quality of the beaches, the enjoyment of other activities on the water, and the safety of seafood. Red tides, i.e., harmful algal blooms, occur on the SWFS almost every year (Steidinger et al., 1998). In three of the last five years, bloom initiation has occurred in the nearshore coastal waters adjacent to Fort Myers. The Florida Department of Agriculture surveys seafood for health risks related to red tides, and shellfish beds are closed when concentrations of the concentration of Karenia brevis, the toxic dinoflagellate responsible for neurotoxic shellfish poisoning (NSP), get too high. Consumers are also concerned about the effects of pollution on the safety of seafood. A recent reduction in seafood consumption in response to the Deepwater Horizon oil spill of 2010 illustrates how perceived effects of pollutants can alter people's attitudes regarding seafood safety.

People care about the size and health of fish and shelfish populations and about maintaining a variety of species in the ecosystem. People care most of all about the species that support fisheries—for this area, the tarpon, snook, red drum, pompano, snappers, groupers, and other large sport fish, as well as pink shrimp and stone crabs. Additionally, most fishermen understand the importance of a diverse and abundant prey base to support their principal species of interest. People also can connect good fishing to productive, relatively undisturbed nursery habitat for fishery species and their prey. Commercial fisheries in the Ten Thousand Islands are focused on blue crab inshore and pink shrimp, stone crab, snapper, and grouper offshore. The two major shrimp trawling grounds are offshore near the Dry Tortugas and near Sanibel-Captiva. Shrimp trawling also occurs in waters where there is an absence of reefs between the two main areas.

The Ten Thousand Islands area provides important habitat for endangered species, two fish species, one marine mammal, and five turtle species that are endangered, threatened, or otherwise of special concern. The threatened wood stork, Mycteria americana, also forages in the Ten Thousand Islands (Browder, 1984).

People care about benthic habitats. The intertidal and shallow water areas of inshore flats serve as feeding grounds for fish and marine birds. Healthy SAV communities provide food and habitat for ecologically and economically important aquatic organisms, such as redfish, pink shrimp, and blue crab. SAV grazers include blue crabs (Callinectes sapidis) (Zieman, 1982), invertebrates (Lodge, 1991; Newman, 1991), fish (Agami and Waisel, 1988), and the endangered West Indian manatee (Trichechus manatus) (Koelsch and Pitchford, 1998).

Oyster reefs support diverse fish populations, crustaceans, and other invertebrates; they mitigate coastal erosion and boat wakes; provide critical nursery and food habitat for recreationally- and commercially-important species; act as a natural filter for phytoplankton, detritus, bacteria, and contaminants in the water column; and sequester carbon in their shell. The "live bottom" and other benthic offshore habitats on the continental shelf are thought to be the source of the shells that make up the beaches in the region and contribute to people's enjoyment of them.

People care about coastal wetlands because they provide tremendous functional, economic, and ecologic value including: (1) shoreline stabilization and storm protection; (2) flood protection; (3) water quality improvement through the filtering of nutrients; (4) critical habitat for wildlife and marine organisms, including threatened and endangered species, in at least some stage of their life cycles; and (5) aesthetic, educational, sport, and tourist value (Field et al., 1991; Odum et al., 1982). Mangroves provide critical habitat in the life cycle of many important commercial and recreational fishes as both shelter and detritus-based food sources (Estevez, 1998; Heald et al., 1984; Lugo and Snedaker, 1974; Odum et al., 1982). Salt marshes also serve as important nursery and feeding grounds for estuarine animals (Montague and Wiegert, 1990). Coastal food webs are supported by the regional movement of organic matter from coastal marshes to the estuarine and marine systems (Nixon, 1980). Important

species include oysters, blue crabs, Caribbean spiny lobsters, pink shrimp, snook, mullet, menhaden, red drum, spotted sea trout, snapper, tarpon, ladyfish, jacks, and others (Odum et al., 1982). The characteristic plant species of the coastal wetlands form critical habitat for a number of vertebrate and invertebrate species (Odum et al., 1982), including seven species and four subspecies listed by U.S. Fish and Wildlife Service as endangered, threatened, or of concern (Odum and McIvor, 1990).

### **Valuing Ecosystem Services**

Use and non-use values and avoided costs can be estimated and used in cost-benefit analyses of management actions deemed necessary to protect the quality of the environment. For example, recreational boating is a popular activity in southwest Florida, where it is one of the principal means by which people use the coastal marine environment (Sidman et al., 2009). Recreational boating, recreational fishing, other related water activities, and support activities onshore generate economic benefits for the region worth several billion dollars per year (cf. Hazen and Sawyer, 1998). This economic benefit depends critically on the quality of the SWFS coastal marine environment that people travel to enjoy. It also depends on facilities to provide large numbers of people with access to the water, such as boat ramps, marinas, roads, bridges, and dredged channels. Providing these facilities necessarily alters the marine environment, which often conflicts with the objective to maintain the self-sustaining, natural marine ecosystem that people value.

Ecosystem Services that have a supportive function within the ecosystem, such as biodiversity, nutrient cycling, and soil formation, have an indirect, less commonly understood relationship to people's welfare. Evaluating these services is problematic with valuation techniques that require direct expressions of value. In these circumstances, it may be necessary to construct values indirectly, by tying services to things people directly value. Non-monetizing methods do not require a connection between values and money, but still provide information about relative values, equivalencies, or rankings. The equivalencies and relative ranking methodologies can be used to weigh changes in ecological services resulting from management decisions.

A simple conceptual model of the economics of natural resource and environmental change is provided in Leeworthy and Bowker (1997). This model shows how actual and perceived changes in environmental attributes and ecosystem services can change the demand for and economic value of outdoor recreation and tourism. Economic values include market and nonmarket values received by users (those participating in recreation activities) and non users.

Market values are (1) the expenditures made by users to participate in a recreation activity such as fishing, and (2) the dollar value of commercial fish and shellfish purchases. Non-market values are those values that are not directly observable in a market and include the use value of a recreation activity such as fishing that is the net of the expenditures made to participate in the activity and the non-use value of ecosystem services. Non-use values, also referred to as passive economic use value, is a person's willingness to pay to know that a resource is protected in a certain condition even though the person never plans to directly use the resource. Specific names for non-use values reflect a person's motive for the value. Existence value is the willingness to pay to know that the ecosystem exists in a certain condition. Bequest value is the willingness to pay to leave the ecosystem in a certain condition for future generations.

Another important value is the economic contribution of the ecosystem as it is enjoyed for recreation and to produce goods such as fish and shellfish harvests. Economic contribution is the impact of an ecosystem on recreation expenditures and fish and shellfish purchases including the multiplier effect as this money moves through the local, regional, and state economies of the United States. This economic contribution includes the value of production (output), income, employment, and tax revenues generated in local, regional, state, and U.S. economies.

While benefit-cost analysis using these economic values is an important criterion for measuring the impacts of management alternatives on social welfare, other considerations, including equity, sustainability, ecological stewardship, and cultural and ethical values, are also important to consider in the decision-making process (Costanza and Folke, 1997). Equity analysis requires an estimation of who receives the benefits and who pays the costs of management alternatives. Sustainability and stewardship analyses focus on the intertemporal distribution of those services. Cultural and ethical considerations may place constraints on acceptable management decisions (Farber et al., 2006).

In addition to the benefits related to recreational boating mentioned above, the SWFS coastal marine ecosystem provides *Ecosystem Services* for wildlife-viewing opportunities; nutrient regulation and filtration; coastal erosion and storm protection; and carbon sequestration.

Wildlife viewing activities contributed approximately \$3.1 billion in retail sales to the Florida economy in 2006 with a total estimated economic effect of \$5.2 billion (Southwick and Allen, 2008). It is estimated that the region has close to 2000 species of birds, fish, mammals, and other animals (Estevez, 1998). Viewing this diverse wildlife enhances the visitor experience for all tourists, even those who did not travel specifically to view wildlife. Bird watching constitutes one of the largest wildlife-viewing activities (Carver, 2009), and the coastal wetlands and mangrove forests of the southwest coast provide prime opportunities for viewing the diverse community of birds and other animals that utilize the habitat (Estevez, 1998; Montague and Wiegert, 1990; Odum et al., 1982). According to Carver (2009), waterfowl and birds of prey are the largest categories of birds watched away from the home, and these types of birds are abundant in the southwest coastal marshes. In addition, numerous species of birds use the wetlands as wintering or stopover sites during their annual migration (Odum et al., 1982).

Mangroves and coastal marsh systems generally act as filters or traps for a number of elements, including nitrogen, phosphorus, trace elements, and heavy metals through combined interaction of the plants themselves, the soils, and the organisms that live there (Odum and McIvor, 1990; Estevez, 1998; Sklar and Browder, 1998). These elements may be stored in the wetlands for many years. This filtration reduces the amount of nutrients and potential pollutants entering the estuaries and marine system via runoff (Estevez, 1998; Sklar and Browder, 1998).

Mangroves and coastal marshes are a natural barrier to shoreline erosion because the plants trap, hold, and stabilize sediments (Carlton, 1974; Estevez, 1998; Montague and Wiegert, 1990; Odum et al., 1982). In addition, they mitigate the impact of waves and storm surges, providing protection to inland areas (Badola and Hussain, 2005; Montague and Wiegert, 1990; Odum *et al.*, 1982). Barbier *et al.* (2008), in a worldwide study, found that mangroves protected coastal communities from tropical storms up to 5 km inland and that there was an exponential decrease in wave height with increasing mangrove distance inland from the shoreline. For salt marshes, they found a four-fold decrease in wave height with increasing distance inland (Barbier *et al.*, 2008).

Coastal wetlands provide globally important carbon reservoirs. It has been estimated that the litter fall in fringing mangrove swamps of South Florida ranges between 1.86 and 12.98 metric tons ha $^{-1}$  yr $^{-1}$  (Twilley  $\it et al., 1986$ ). These environments sequester more carbon per unit area (210 g CO $_2$  m $^{-2}$  yr $^{-1}$ ) than freshwater marshes and peatlands (20-30 g CO $_2$  m $^{-2}$  yr $^{-1}$ ) and release less methane gas because of the abundant presence of sulfates (Chmura  $\it et al., 2003$ ).

Overall, very little recent research has been conducted to estimate the value of the SWFS' ecosystem services. The most notable research related to the SWFS, the *Regional Socioeconomic Artificial Reef Project*, was conducted by Florida Sea Grant for the West Coast Inland Navigation District (Swett *et al.*, 2011).

The only other relatively recent study of socioeconomic values of some of the ecosystem services for part of the SWFS was conducted by Hazen and Sawyer for the Charlotte Harbor National Estuary Program (CHNEP) in 1998. The report is entitled Estimated Economic Value of Resources (Hazen and Sawyer, 1998). This study concluded that the estimated consumer surplus associated with waterbased recreation activities, including fishing and non-use wetland values in the CHNEP study area that includes the coastal and surface water resources of Charlotte, Lee, Sarasota, and Polk counties, was \$3.8 billion in 1998. This value does not include the expenditures made to participate in the recreation activities, which is part of the total value of water-based recreation to users. This study is still cited in CHNEP documents, in particular, the 2009 Comprehensive Southwest Florida/Charlotte Harbor Climate Change Vulnerability Assessment prepared by the Southwest Florida Regional Planning Council and the CHNEP (Technical Report 09-3).

# **Response: Taking Action**

The *Response* element of the MARES DPSER model encompasses the activities for gathering information, decision making, and implementation by agencies charged with making policies and taking actions to manage the coastal marine environment. *Responses* also include changes in attitudes and perceptions of the environment and related changes in individual behavior that, while perhaps less purposeful than the activities of management agencies, can have a large effect on *Drivers* and *Pressures*. Actions that have the effect of altering *Drivers*, *Pressures*, or the *State* of the ecosystem introduce a mechanism for feedback and, thus, the possibility of control.

#### **Protected Areas**

### **Everglades National Park**

Coordinated efforts to preserve the Florida Everglades as wilderness started early in the 20th century with the creation of protected areas (Figure 14). In 1916, Royal Palm State Park, located around the Royal Palm hammock about halfway between Florida City and Flamingo on the old Ingram Highway, was designated. Everglades National Park grew from this nucleus to enclose most of its current extent when dedicated in 1947. Goals for management of the park are to set aside a permanent wilderness, preserving essential



Figure 14. Protected natural areas in the Southwest Florida Shelf region.

primitive conditions including the natural abundance, diversity, behavior, and ecological integrity of the unique flora and fauna. This was the first national park dedicated for its biologic diversity. Establishment of Everglades National Park protected the southern half of the coast along the SWFS region from the direct effects of coastal development.

#### National Wildlife Refuges

### J.N. "Ding" Darling National Wildlife Refuge Complex:

The J.N. "Ding" Darling National Wildlife Refuge complex in Lee County consists of the Darling Refuge, located on Sanibel Island, and the nearby Caloosahatchee, Island Bay, Matlacha, and Pine Island National Wildlife refuges. The Darling Refuge was established in 1976 and encompasses 5200 acres of undeveloped mangrove forest. The refuge complex is managed to provide wildlife habitat, with special attention to providing habitat needed by the spring and fall migration of shorebirds.

Ten Thousand Islands National Wildlife Refuge: The Ten Thousand Islands National Wildlife Refuge in Collier County is located at the northern extend of the Ten Thousand Islands Province. The 35,000-acre refuge was established in 1996, and it surrounds the town of Marco Island and includes the Rookery Bay National Estuarine Research Reserve. Approximately two-thirds of the reserve is mangrove forest. The landscape in the remaining portion of the reserve is brackish marsh interspersed by ponds and hammocks of oak, cabbage palm, and tropical hardwoods. The refuge provides a habitat for endangered and threatened species, including the West Indies manatee, bald eagle, peregrin falcon, wood stork, and the Atlantic loggerhead, green, and Kemp's Ridley turtles.

#### Florida State Parks

Florida's system of state parks was established in 1925 to preserve areas of natural beauty, historical sites, and memorials. Beginning in the 1970s, the emphasis shifted to implementing natural systems management aimed at restoring and maintaining natural biological communities and processes while also providing for public access and use of the parks. The SWFS region includes the following Florida state parks:

- Barefoot Beach State Preserve
- Cayo Costa State Park
- Charlotte Harbor Preserve State Park
- Delnor-Wiggins Pass State Park
- Estero Bay Preserve State Park
- Mound Key Archeological State Park
- Stump Pass Beach State Park

### Florida State Aquatic Preserves

Florida's system of aquatic preserves was established in 1975 for the purpose of preserving the aesthetic, biological, and scientific values of the protected areas for the enjoyment of future generations. Some of the preserves along the southwest coast were established prior to this date. Aquatic preserves protect submerged lands that provide critical nursery and feeding habitat needed to support coastal fisheries and marine wading birds. Aquatic preserves also protect areas of cultural value, archaeological and historic sites, and provide opportunities for recreation, e.g., swimming, fishing, and boating. The SWFS region includes the following aquatic preserves.

- Cape-Romano-Ten Thousand Islands Aquatic Preserve
- Estero Bay Aquatic Preserve
- Mattacha Pass Aquatic Preserve
- Gasparilla Sound-Charlotte Harbor Aquatic Preserve
- Cape Haze Aquatic Preserve
- Pine Island Sound Aquatic Preserve

### **Ecosystem Research and Monitoring**

#### Rookery Bay National Estuarine Research Reserve

The Rookery Bay National Estuarine Research Reserve in Collier County is located at the northern extent of the Ten Thousand Islands Province. The reserve encompasses 110,000 acres of mangrove forest, upland and estuarine, and inshore coastal waters surrounding the town of Marco Island. The Florida Department of Environmental Protection and

NOAA jointly manage research at the reserve. The goal is to provide information needed in management decisions for ecosystem restoration and coastal management, education, and outreach to promote coastal stewardship.

#### Charlotte Harbor National Estuary Program

The Charlotte Harbor National Estuary Program coordinates management activities to improve water quality and ecological integrity of the Greater Charlotte Harbor estuarine system. The geographic area covered by this program, 4,700 square miles, encompasses the estuarine waters of Charlotte Harbor, Lemon Bay, and Estero Bay, and the watersheds of three large rivers: the Myakka, Peace, and Caloosahatchee. The governing management council for the program represents citizens, non-profit groups, and the state and federal agencies responsible for environmental management in the area.

### **Hydrologic Restoration**

The Southwest Florida Water Management District and the South Florida Water Management District implement Florida state water policy through various programs. Ongoing programs that affect the SWFS coastal marine ecosystem include the Lower Charlotte Harbor Surface Water Improvement and Management (SWIM) Plan, the Caloosahatchee River minimum flows and levels criteria, and the Picayune Strand restoration project.

The Lower Charlotte Harbor SWIM plan implements a watershed-based approach to protect the estuarine and nearshore waters of Charlotte Harbor from impacts of point and non-point source pollution and the resulting loss of aquatic habitats. The plan outlines initiatives related to mitigating sources of pollution, restoring a more natural hydrologic regime for freshwater inflows by managing stormwater, implementing a watershed master plan, and protecting and restoring SAV and shellfish habitats in the estuary.

The Caloosahatchee River minimum flows and levels criteria prescribe minimum flows that must be maintained in the Caloosahatchee River during drought to avoid significant harm to the ecology of the river and estuary. Flows in the Caloosahatchee River are controlled by regulating discharge from Lake Okeechobee through the S-79 structure,

upstream from Fort Myers. It is recognized that setting minimum flows alone does not suffice to avoid significant ecological harm to the river and estuary. Maximum flow criteria are also being considered in implementing a regional water supply plan, which includes setting a maximum water level for Lake Okeechobee.

The Picayne Strand restoration project is a component of CERP, the cooperative effort led by the South Florida Water Management District and the U.S. Army Corps of Engineers to restore a more natural hydrologic regime in the remaining portion of the Florida Everglades. Restoring the hydrology of the Everglades benefits the coastal marine environment impacted by altered freshwater inflows. The Picayune Strand project seeks to reverse hydrologic changes on a large tract of land in Collier County that was drained for development. The restoration project is plugging the drainage canals. This will increase groundwater recharge, reduce the large, unnatural inflows into the downstream estuaries, and improve estuarine water quality.

### Regulation of the Commercial Fishery

The story of fisheries activity in Collier and Lee counties is one of moving from unregulated fisheries to overfishing and subsequent management with regulations. This story is written in the landings data, which show the effects of changes in fisheries management. Fishery landings data maintained by the National Marine Fisheries Service, Southeast Fisheries Science Center, in collaboration with the Florida Fish and Wildlife Conservation Commission, started in 1962 and are ongoing. The landings data show the highest landings in the earliest years of the fishery, a gradual decline in response to a fished stock, and a more abrupt decline when regulations went into effect (Table 4).

Different species have dominated the landings almost by decades. In offshore fishing, mackerel was king in the 1970s before the fishery was declared seriously overfished in the 1980s, and a series of state and federal regulations gradually were set in place. Pink shrimp, caught on both Tortugas and Sanibel grounds, became king of offshore landings in Lee County. Red grouper and other snapper and grouper species became a prominent part of the landings from the SWFS in the mid 1980s. These species declined, however, when gear restrictions and other regulations were imposed on both state and federal waters in the mid 1990s. The use of bottom

Table 4. Average annual landings and ex-vessel value, by decade, in Collier and Lee counties.

Year	<u>Collier</u>		<u>Lee</u>	
	Pounds	Dollars	Pounds	Dollars
1962-1970*	7,030,288	856,439	17,210,931	4,270,830
1971-1980	4,977,514	1,983,576	16,381,833	10,516,951
1981-1990	4,694,588	5,319,458	13,139,891	15,136,392
1991-2000	4,095,861	6,869,130	10,520,219	17,372,006
2001-2010	1,940,075	5,042,877	6,259,558	11,097,070

<sup>\*</sup>The first year of the decade is missing from the first period 1962-1970.

trawls for catching reef fish species was prohibited, and fish traps were banned in 2005.

Silver mullet was the major fishery species in inshore waters in both Collier and Lee counties until the monofilament gillnet was banned for use in most fishing operations in state waters by Constitutional amendment and became effective statewide in 2003. Mullet dominated landings records in both Collier and Lee counties in the first four decades of the record, almost always accounting for more than 2 million pounds annually in Collier County landings and 4 million pounds annually in Lee County landings. The gillnet ban affected not only mullet landings, but also commercial catches of other inshore species such as spotted seatrout, pompano, and crevalle jack. These species are still caught in southwest Florida, but on a smaller scale.

Based on both landings and value averaged for the past 10 years, stone crab claws, taken from offshore waters, are the leading fishery product in Collier County today. Other major species in offshore landings in Collier County are king, cero, and Spanish mackerel (combined landings), pompano, sharks of various species, and Caribbean spiny lobster. Striped mullet (marketed as flesh and roe) and blue crab are the major species harvested from inshore waters and landed in Collier County today. Averaged for the past 10 years, these species alone make up more than 96 percent of the ex-vessel landings value in Collier County, i.e., \$1,871,261.

Pink shrimp is the major fishery species landed in Lee County, making up 51 percent of landings as food shrimp, followed by red grouper and stone crab claws offshore and striped mullet (marketed as flesh and roe) and blue crab inshore. Other species contributing the most to Lee County landings are tenpounders, brown shrimp (probably brought into the region from the northen Gulf of Mexico by migrating shrimp vessels), shrimp harvested as bait, rock shrimp, pompano, mojarras, and crevalle jack. Together, the above species make up slightly more than 95 percent of Lee County landings. With a few other species of higher value (i.e., gag and black grouper, Atlantic littleneck and middleneck clams, king and cero mackerel, and pinfish), they make up almost 98 percent of Lee County landings value.

While total landings decreased by decade, ex-vessel values increased through the next to last decade (1991-2000) in both Collier and Lee counties (Table 4). Decreases in landings of stone crab claws, blue crab, striped mullet, king and cero mackerel, and red grouper appear to be the reason for the decrease in Collier landings in the last decade. A large reduction in red grouper landings, a slight reduction in blue crab landings, and a decrease in the average price of shrimp appear to be the main reasons for the decline in ex-vessel fishery value in Lee County in the last decade (2001-2010).

# References

- Agami, M., and Y. Waisel. 1988. The role of fish in distribution and germination of seeds of the submerged macrophytes *Najas marina L*. and *Ruppia maritima L*. Oecologia, 76:83-88.
- Albins, M.A., and M.A. Hixon. 2008. Invasive Indo-Pacific lionfish Pterois volitans reduce recruitment of Atlantic coral reef fishes. Marine Ecology Progress Series, 367:233-238.
- Allison, I., N.L. Bindoff, R.A. Bindschadler, P.M. Cox, N. de Noblet, M.H. England, J.E. Francis, N. Gruber, A.M. Haywood, D.J. Karoly, G. Kaser, C. Le Quéré, T.M. Lenton, M.E. Mann, B.I. McNeil, A.J. Pitman, S. Rahmstorf, E. Rignot, H.J. Schellnhuber, S.H. Schneider, S.C. Sherwood, R.C.J. Somerville, K. Steffen, E.J. Steig, M. Visbeck, and A.J. Weaver. 2009. *The Copenhagen Diagnosis, 2009: Updating the World on the Latest Climate Science.* The University of New South Wales Climate Change Research Centre (CCRC), Sydney, Australia, 60 pp.
- Anderson, D.M., J.M. Burkholder, W.P. Cochlan, P.M. Glibert, C.J. Gobler, C.A. Heil, R.M. Kudela, M.L. Parsons, J.E.J. Rensel, D.W. Townsend, V.L. Trainer, and G.A. Vargo. 2008. Harmful algal blooms and eutrophication: Examining linkages from selected coastal regions of the United States. Harmful Algae, 8(1):39-53.
- Ashton, D.C., and D.B. Eggleston. 2008. Juvenile fish densities in Florida Keys mangroves correlate with landscape characteristics. Marine Ecology Progress Series, 362:233-243.
- Atkins, J.P., D. Burdon, M. Elliott, and A.J. Gregory. 2011. Management of the marine environment: Integrating ecosystem services and societal benefits with the DPSIR framework in a systems approach. Marine Pollution Bulletin, 62:215-226 (doi:10.1016/j.marpolbul.2010.12.012).
- Aumann, H.H., A. Ruzmaikin, and J. Teixeira. 2008. Frequency of severe storms and global warming. Geophysical Research Letters, 35:L19805 (doi: 10.1029/2008GL034562), 4 pp.
- Badola, R., and S.A. Hussain. 2005. Valuing ecosystem functions: An empirical study on the storm protection function of Bhitarkanika mangrove ecosystem, India. Environmental Conservation, 32:85-92.
- Barbier, E.B., E.W. Koch, and B.R. Silliman. 2008. Coastal ecosystem-based management with nonlinear ecological function and values. Science, 319:321-323.
- Browder, J.A. 1984. Wood stork feeding areas in southwest Florida. Florida Field Naturalist, 12:81-96.
- Browder, J.A., A. Dragovich, J. Tashiro, E. Coleman-Duffie, C. Foltz, and J. Zweifel. 1986. A comparison of biological abundances in three adjacent bay systems downstream from the Golden Gate Estates canal system. NOAA Technical Memorandum, NMFS-SEFC-185, 26 pp.
- Bureau of Census. 2010. Available from http://www.bebr.ufl.edu/content/census-population-counts-county-and-city-florida-2000-2010-new).
- Cannicci, S., D. Burrows, S. Fratini, T.J. Smith, III, J. Offenberg, and F. Dahdouh-Guebas. 2008. Faunal impact on vegetation structure and ecosystem function in mangrove forests: A review. Aquatic Botony, 89(2):186-200.
- Carlton, J.M. 1974. Land-building and stabilization by mangroves. Environmental Conservation, 1:285-294.

- Carter, M.R., L.A. Burns, T.R. Cavinder, K.R. Dugger, P.L. Fore, D.B. Hicks, H.L. Revells, and T.W. Schmidt. 1973. Ecosystems analysis of the Big Cypress swamp and estuaries. U.S. Environmental Protection Agency, Region IV, Atlanta GA, Report EPA 904/9-74-002.
- Carver, E. 2009. Birding in the United States: A demographic and economic analysis. Addendum to the 2006 National Survey of Fishing, Hunting, and Wildlife Associated Recreation. U.S. Fish and Wildlife Service, Report No. 2006-4.
- Charlotte Harbor National Estuary Program. 2008. The Comprehensive Conservation and Management Plan. Adopted by the CHNEP Policy Committee on April 13, 2000 and updated March 24, 2008. Charlotte Harbor National Estuary Program, Fort Myers, FL.
- Chen, S., W. Huang, H. Wang, and D. Li. 2009. Remote sensing assessment of sediment resuspension during Hurricane Frances in Apalachicola Bay, USA. Remote Sensing of Environment, 113:2670-2681.
- Cheong, S. 2008. A new direction in coastal management. Marine Policy, 32:1090-1093.
- Childers, D.L., J.N. Boyer, S.E. Davis, C.J. Madden, D.T. Rudnick, and F.H. Sklar. 2006. Relating precipitation and water management to nutrient concentrations in the oligotrophic "upside-down" estuaries of the Florida Everglades. Limnology and Oceanography, 51:602-616.
- Chmura, G.L., S.C. Anisfeld, D.R. Cahoon, and J.C. Lynch. 2003. Global carbon sequestration in tidal saline wetland soils. Global Biogeochemical Cycles, 17:22-1 to 22-12.
- Church, J.A., and N.J. White. 2006. A 20th century acceleration in global sea-level rise. Geophysical Research Letters, 33:L01602 (doi:10.1029/2005GL024826), 4 pp.
- Comp, G.S., and W. Seaman, Jr. 1985. Estuarine habitat and fishery resources of Florida. In *Florida Aquatic Habitat and Fishery Resources*, W. Seaman, Jr. (ed.). Florida Chapter of the American Fisheries Society, Eustis, FL, 337-435.
- Costanza, R., and C. Folke. 1997. Valuing ecosystem services with efficiency, fairness, and sustainability as goals. In *Nature's Services: Societal Dependence on Natural Ecosystems*, G. Daily (ed.). Island Press, Washington, DC, 392 pp.
- Cote, I.M., and A. Maljkovic. 2010. Predation rates of Indo-Pacific lionfish on Bahamian coral reefs. Marine Ecology Progress Series, 404:219-225.
- Davis, S.M., D.L. Childers, J.J. Lorenz, H.R. Wanless, and T.E. Hopkins. 2005. A conceptual model of ecological interactions in the mangrove estuaries of the Florida Everglades. Wetlands, 25(4):832-842.
- El-Ashry, M.T., and H.R. Wanless. 1965. Birth and early growth of a tidal delta. The Journal of Geology, 73(2):404-406.
- Estevez, E. 1998. The story of the greater Charlotte Harbor watershed. Charlotte Harbor National Estuary Program, Fort Myers, FL, 144 pp.
- Ewel, K.C., R.R. Twilley, and J.E. Ong. 1998. Different kinds of mangrove forests provide different goods and services. Global Ecology and Biogeography Letters, 7:83-94.

- Farber, S., R. Costanza, D.L. Childers, J. Erickson, K. Gross, M. Grove, C.S. Hopkinson, J. Kahn, S. Pincetl, A. Troy, P. Warren, and M. Wilson. 2006. Linking ecology and economics for ecosystem management. Bioscience, 56:121-133.
- Feely, R.A., C.L. Sabine, K. Lee, W. Berelson, J. Kleypas, V.J. Fabry, and F.J. Millero. 2004. Impact of anthropogenic CO, on the CaCO, system in the oceans. Science, 305:362-366.
- Field, D.W., A.J. Reyer, P.V. Genovese, and B.D. Shearer. 1991. Coastal wetlands of the United States: An accounting of a valuable national resource. NOAA Special Report, 59 pp.
- Florida Fish and Wildlife Conservation Commission. 2010. Boating accidents statistical report (available at http://myfwc.com/media/ 1406840/2010\_boating\_statbook\_final1.pdf).
- Fratantoni, P.S., T.N. Lee, G. Podesta, and F. Muller-Karger. 1998. The influence of Loop Current perturbations on the formation and evolution of Tortugas eddies in the southern Straits of Florida. Journal of Geophysical Research, 103(C11):24,759-24,779.
- Gunderson, L.H., and J.R. Snyder. 1994. Fire patterns in the southern Everglades. In Everglades: The Ecosystem and Its Restoration, S.M. Davis and J.C. Ogden (eds.). St. Lucie Press, Boca Raton, FL, 291-305.
- Hall-Spencer, J.M., R. Rodolfo-Metalpa, S. Martin, E. Ransome, M. Fine, S.M. Turner, S.J. Rowley, D. Tedesco, and M. Buia. 2008. Volcanic carbon dioxide vents show ecosystem effects of ocean acidification. Nature, 454:96-99.
- Hamilton, P., and T.N. Lee. 2005. Eddies and jets over the slope of the northeast Gulf of Mexico. In Circulation in the Gulf of Mexico: Observations and Models, W. Sturges and A. Lugo-Fernandez (eds.). Geophysical Monograph Series, AGU, Washington, DC, 161:123-142 (doi:10.1029/161GM010).
- Hazen and Sawyer. 1998. Estimated economic value of resources. Report prepared for the Charlotte Harbor National Estuary Program, North Fort Myers, FL, March 5, 1998.
- Heald, E.J., W.E. Odum, and D.C. Tabb. 1984. Mangroves in the estuarine food chain. In Environments of South Florida Present and Past II, P.J. Gleason (ed.). Miami Geological Society, Coral Gables, FL, 149-156.
- Hendriks, I.E., C.M. Duarte, and M. Álvarez. 2010. Vulnerability of marine biodiversity to ocean acidification: A meta-analysis. Estuarine, Coastal and Shelf Science, 86(2):157-164.
- Hetland, R.D., Y. Hsueh, R. Leben, and P.P. Niiler. 1999. A Loop Currentinduced jet along the edge of the West Florida Shelf. Geophysical Research Letters, 26:2239-2242.
- Hitchcock, G.L., T.N. Lee, P.B. Ortner, S. Cummings, C. Kelble, and E. Williams. 2005. Property fields in a Tortugas eddy in the southern Straits of Florida. Deep-Sea Research, Part I, 52(12):2195-2213.
- Hobbs, F., and N. Stoops. 2002. Demographic trends in the 20th century, U.S. Census Bureau, Census 2000 Special Reports, Series CENSR-4. U.S. Government Printing Office, Washington, DC (available at www. census.gov/prod/2002pubs/CENSR-4.pdf) (Accessed 02 Jan 2012).

- Hoye, B.R. 2009. Holocene history of the coastal geomorphology of Everglades National Park: The roles of reef development, tidal pond formation, and sea-level rise. M.S. Thesis, Florida Gulf Coast University, Ft. Myers, FL, 210 pp.
- Hu, C., K.E. Hackett, M.K. Callahan, S. Andréfouët, J.L. Wheaton, J.W. Porter, and F.E. Muller-Karger. 2003. The 2002 ocean color anomaly in the Florida Bight: A cause of local coral reef decline. Geophysical Research Letters, 30:1151 (doi:10.1029/2002GL016479), 4 pp.
- IPCC (Intergovernmental Panel on Climate Change). 2007. Summary for Policymakers. In Climate Change 2007: The Physical Science Basis. Contribution of Working Group I to the Fourth Assessment Report of the Intergovernmental Panel on Climate Change (IPCC AR4), S. Solomon, D. Qin, M. Manning, Z. Chen, M. Marquis, K.B. Averyt, M. Tignor, and H.L. Miller (eds.). Cambridge University Press, Cambridge, UK and New York, NY, 996 pp.
- Johns, G.M., V.R. Leeworthy, F.W. Bell, and M.A. Bonn. 2001. Socioeconomic study of reefs in southeast Florida. Broward County Environmental Protection Department, Final Report, Technical Report No. 01-10 (available at http://www.dep.state.fl.us/coastal/ programs/coral/pub/Reef\_Valuation\_DadeBrowardPBMonroe2001. pdf) (Accessed 17 April 2012).
- Karl, H.A., L.E. Susskind, and K.H. Wallace. 2007. A dialogue, not a diatribe: Effective integration of science and policy through joint fact finding. Environment, 49(1):20-34.
- Kleypas, J.A., R.A. Feely, V.J. Fabry, C. Langdon, C.L. Sabine, and L.L. Robbins. 2006. Impacts of ocean acidification on coral reefs and other marine calcifiers: A guide for future research. Report of a workshop sponsored by NSF, NOAA, and the U.S. Geological Survey. St. Petersburg, FL, 88 pp.
- Koelsch, J.K., and T.D. Pitchford. 1998. Florida manatee (Trichechus manatus latirostris) in Charlotte Harbor. Proceedings, 1997 Charlotte Harbor Public Conference and Technical Symposium, S.F. Treat (ed.). Charlotte Harbor National Estuary Program, Technical Report No. 98-02, 171-185.
- Kraemer, G.P., R.H. Chamberlain, P.H. Doering, A.D. Steinman, and M.D. Hanisak. 1999. Physiological responses of Vallisneria americana transplants along a salinity gradient in the Caloosahatchee Estuary (SW Florida). Estuaries, 22:138-148.
- Kushlan, J.A., and P.C. Frohring. 1986. The history of the southern Florida wood stork population. Wilson Bulletin, 98(3):368-386.
- Lee, T.N. 1975. Florida Current spin-off eddies. Deep-Sea Research, 22(11):753-763.
- Lee, T.N., and D.A. Mayer. 1977. Low-frequency current variability and spin-off eddies on the shelf off southeast Florida. Journal of Marine Research, 35(1):193-220.
- Lee, T.N., and E. Williams. 1999. Mean distribution and seasonal variability of coastal currents and temperature in the Florida Keys with implications for larval recruitment. Bulletin of Marine Science, 64(1):35-56.

- Lee, T.N., J.A. Yoder, and L.P. Atkinson. 1991. Gulf Stream frontal eddy influence on productivity of the southeast U.S. continental shelf. Journal of Geophysical Research, 96:22,191-22,205.
- Lee, T.N., E. Williams, E. Johns, D. Wilson, and N.P. Smith. 2002. Transport processes linking south Florida coastal ecosystems. In The Everglades, Florida Bay, and Coral Reefs of the Florida Keys: An Ecosystem Sourcebook, J. W. Porter and K.G. Porter (eds.). CRC Press, Boca Raton, FL, 309-342.
- Leeworthy, V.R., and J.M. Bowker. 1997. Non-market economic user values of the Florida Keys/Key West: Linking the economy and environment of Florida Keys/Florida Bay. National Oceanic and Atmospheric Administration, United States Department of Agriculture, Forest Service.
- Lewis, R.R., R.G. Gilmore, D.W. Crewz, and W.E. Odum. 1988. Mangrove habitat and fishery resources of Florida. In Florida Aquatic Habitat and Fishery Resources, Florida Chapter of the American Fisheries Society, Eustis, FL, 281-336.
- Liu, Z., J. Kutzbach, and L. Wu. 2000. Modeling climate shift of El Niño variability in the Holocene. Geophysical Research Letters, 27(15):2265-2268 (doi:10.1029/2000GL011452).
- Lodge, D.M. 1991. Herbivory on freshwater macrophytes. Aquatic Botany, 41:195-224.
- Lorenz, J.J. 1999. The response of fishes to physicochemical changes in the mangroves of northeast Florida Bay. Estuaries, 22:500-517.
- Lorenz, J.J., J.C. Ogden, R.D. Bjork, and G.V.N. Powell. 2002. Nesting patterns of roseate spoonbills in Florida Bay 1935-1999: Implications of landscape scale anthropogenic impacts. In The Everglades, Florida Bay, and Coral Reefs of the Florida Keys: An Ecosystem Sourcebook, J.W. Porter and K.G. Porter (eds.). CRC Press, Boca Raton, FL, 563-606.
- Lubchenco, J. 1999. Entering the century of the environment: A new social contract for science. Science, 279:491-497.
- Lubchenco, J., and N. Sutley. 2010. Proposed U.S. Policy for ocean, coast, and Great Lakes stewardship. Science, 328:1485-1486.
- Lugo, A.E., and S.C. Snedaker. 1974. The ecology of mangroves. Annual Review Ecological Systematics, 5:39-63.
- Mangi, S.C., C.M. Roberts, and L.D. Rodwell. 2007. Reef fisheries management in Kenya: Preliminary approach using the Driver-Pressure-State-Impacts-Response (DPSIR) scheme of indicators. Ocean Coastal Management, 50:463-480.
- Manson, F.J., N.R. Loneragen, G.A. Skilleter, and S.R. Phinn. 2005. An evaluation of the evidence for linkages between mangroves and fisheries: A synthesis of the literature and identifications of research directions. Oceanography and Marine Biology: An Annual Review, 43:485-515.
- Manzello, D.P., J.A. Kleypas, D.A. Budd, C.M. Eakin, P.W. Glynn, and C. Langdon. 2007. Poorly cemented coral reefs of the eastern tropical Pacific: Possible insights into reef development in a high-CO2 world. Proceedings of the National Academy of Sciences USA, 105(30):10,450-10,455.

- McPherson, B.F., and R.L. Miller. 1990. Nutrient distribution and variability in the Charlotte Harbor estuarine system, Florida. Water Research Bulletin, 26:67-80.
- Mitchum, G.T., and W. Sturges. 1982. Wind-driven currents on the West Florida Shelf. Journal of Physical Oceanography, 12:1310-1317.
- Montague, C.L., and R.G. Wiegert. 1990. Salt Marshes. In Ecosystems of Florida, R.L. Myers and J.J. Ewel (eds.). University of Central Florida Press, Orlando, FL, 481-516.
- Morgan, K.L., S.L. Larkin, and C. A. Adams. 2010. Red tides and participation in marine-based activities: Estimating the response of southwest Florida residents. Harmful Algae, 9(3):333-341.
- Murley, J.F., L. Alpert, M.J. Matthews, C. Bryk, B. Woods, and A. Grooms. 2003. Economics of Florida's beaches: The impact of beach restoration. Florida Atlantic University, Catanese Center for Urban and Environmental Solutions, 141 pp.
- Newman, R.M. 1991. Herbivory and detritivory on freshwater macrophytes by invertebrates: A review. Journal of the North American Benthological Society, 10(2):89-114.
- Nixon, S.W. 1980. Between coastal marshes and coastal waters: A review of twenty years of speculation and research on the role of salt marshes in estuarine productivity and water chemistry. In Estuarine and Wetland Processes, P. Hamilton and K. MacDonald (eds.). Plenum Press, New York, 437-525.
- Odum, W.E., and E.J. Heald. 1975. The detritus-based food web of an estuarine mangrove community. In Estuarine Research, L.E. Cronin (ed.). Academic Press, New York, 265-286.
- Odum, W.E., and C.C. McIvor. 1990. Mangroves. In Ecosystems of Florida, R.L. Myers and J.J. Ewel (eds). University of Central Florida Press, Orlando, FL, 517-548.
- Odum, W.C., C.C. McIvor, and T.J. Smith, III. 1982. The ecology of mangroves of South Florida: A community profile. U.S. Fish and Wildlife Service, Office of Biological Services, FES/OBS-81-24.
- OECD (Organisation for Economic Development and Cooperation). 1993. Core set of indicators for environmental performance reviews. Environment Monograph, No. 83, Paris (Accessed 17 April 2012).
- Ogden, J.C. 1994. A comparison of wading bird nesting colony dynamics (1931-1946 and 1974-1989) as an indication of ecosystem conditions in the southern Everglades. In Everglades, the Ecosystem and Its Restoration, S.M. Davis and J.C. Ogden (eds.). St. Lucie Press, Boca Raton, FL, 533-570.
- Ogden, J.C., S.M. Davis, K.J. Jacobs, T. Barnes, and H.E. Fling. 2005. The use of conceptual ecological models to guide ecosystem restoration in South Florida. Wetlands, 25:795-809.
- Ortner, P.B., R.L. Ferguson, S.R. Piotrowicz, L. Chesal, G.A. Berberian, and A.V. Palumbo. 1984. Biological consequences of hydrographic and atmospheric advection within the Gulf Loop Intrusion. Deep-Sea Research, 31:1101-1120.
- Ortner, P.B., T.N. Lee, P.J. Milne, R.G. Zika, M.E. Clarke, G.P. Podesta, P.K. Swart, P.A. Tester, L.P. Atkinson, and W.R. Johnson. 1995. Mississippi River flood waters that reached the Gulf Stream. Journal of Geophysical Research, 100(C7):13,595-13,601.

- Paerl, H.W., R.L. Dennis, and D.R. Whitall. 2002. Atmospheric deposition of nitrogen: Implications for nutrient over-enrichment of coastal waters. Estuaries, 25:677-693.
- Palacios, S.L., and R.C. Zimmerman. 2007. Response of eelgrass Zostera marina to CO enrichment: Possible impacts of climate change and potential for remediation of coastal habitats. Marine Ecology Progress Series, 344:1-13.
- Paluszkiewicz, T., L.P. Atkinson, E.S. Posmentier, and C.R. McClain. 1983. Observations of a Loop Current frontal eddy intrusion onto the West Florida Shelf. Journal of Geophysical Research, 88(C14):9639-9651 (doi:10.1029/JC088iC14p09639).
- Parkinson, R.W. 1989. Decelerating Holocene sea-level rise and its influence on southwest Florida coastal evolution; a transgressive/ regressive stratigraphy. Journal of Sedimentary Petrology, 59(6): 960-972.
- Perlmutter, M.A. 1982. The recognition and reconstruction of storm sedimentation [unpubl. Ph.D. dissert.]. University of Miami.
- Popowski, R., J.A. Browder, M. Shirley, and M. Savarese. 2004. Hydrological and ecological performance measures and targets for the Faka Union canal and bay. Final Draft Performance Measures: Faka Union Canal. U.S. Fish and Wildlife Service, Technical Document, 22 pp.
- Powell, G.V.N. 1987. Habitat use by wading birds in a subtropical estuary: Implications of hydrography. Auk, 104:740-749.
- RECOVER (Restoration Coordination and Verification). 2007. Development and application of Comprehensive Everglades Restoration Plan system-wide performance measures. South Florida Water Management District, West Palm Beach, FL and U.S. Army Corps of Engineers, Jacksonville District, Jacksonville, FL, October 12, 2007 (available at http://www.evergladesplan.org/pm/recover/ perf\_systemwide.aspx).
- Risi, J.A., H.R. Wanless, L.P. Tedesco, and S. Gelsanliter. 1995. Catastrophic sedimentation from Hurricane Andrew along the southwest Florida coast. Journal of Coastal Research, S1(21):83-102.
- Savarese, M., A. Volety, and S.G. Tolley. 2004. Oyster health and habitat quality in Fakahatchee Estuary: Establishing a baseline performance for Ten Thousand Islands estuarine restoration. South Florida Water Management District, Technical Report, 27 pp.
- Scholl, D.W. 1963. Sedimentation in modern coastal swamps, southwestern Florida. Bulletin of the American Association of Petroleum Geologists, 47(8):1581-1603.
- SFWMD (South Florida Water Management District). 1996. Hydrological restoration of Southern Golden Gates Estates. Final Report, Big Cypress Basin Board, 206 pp.
- Shirley, M., P. O'Donnell, V. McGee, and T. Jones. 2005. Nekton species composition as a biological indicator of altered freshwater inflow into estuaries. In Estuarine Indicators, S.A. Bortone (ed.). CRC Press, Boca Raton, FL, 351-364.
- Sidman, C., T. Fik, R. Swett, B. Sargent, S. Fann, and D. Fann. 2009. A recreational boating characterization for Collier County. Florida Sea Grant, University of Florida, Gainesville, FL, Report TP 168.

- Sklar, F.H., and J.A. Browder. 1998. Coastal environmental impacts brought about by alterations to freshwater flow in the Gulf of Mexico. Environmental Management, 22:547-562.
- Smith, T.J., III, M.B. Robblee, H.R. Wanless, and T.W. Doyle. 1994. Mangroves, hurricanes, and lightning strikes. Bioscience, 44:256-262.
- Smith, T.J., III, G.H. Anderson, K. Balentine, G. Tiling, G.A. Ward, and K.R.T. Whelan. 2009. Cumulative impacts of hurricanes on Florida mangrove ecosystems: Sediment deposition, storm surges, and vegetation. Wetlands, 29:24-34.
- Southeast Florida Regional Climate Change Compact. 2011. Available at www.broward.org/NATURALRESOURCES/CLIMATECHANGE/ Pages/SoutheastFloridaRegionalClimateCompact.aspx (Accessed 10 November 2011).
- South Florida Economic Forecasting Paternship. 2006. Available at http://www.sfrpc.com/remi.htm (Accessed 17 April 2012).
- Southwick, R., and T. Allen. 2008. The 2006 economic benefits of wildlife viewing recreation in Florida. Report to the Florida Fish and Wildlife Conservation Commission. Available from: http://myfwc. com/media/131044/WldlfViewing\_economics\_report.pdf. (Accessed 02 Jan 2012).
- Sponaugle, S., T.N. Lee, V. Kourafalou, and D. Pinkard. 2005. Florida Current frontal eddies and the settlement of coral reef fishes. Limnology and Oceanography, 50(4):1033-1048.
- Steidinger, K.A., G.A. Vargo, P.A. Tester, and C.R. Tomas. 1998. Bloom dynamics and physiology of Gymnodinium breve with emphasis on the Gulf of Mexico. In Physiological Ecology of Harmful Algal Blooms, D. M. Anderson, A.D. Cembella, and G.M. Hallegraeff (eds.). Springer-Verlag, Berlin, 133-153.
- Surge, D.M., K.C. Lohmann, and G.A. Goodfriend. 2003. Reconstructing estuarine conditions: Oyster shells as recorders of environmental change, southwest Florida. Estuarine, Coastal and Shelf Science, 57(5-6):737-756.
- Swett, R.A., C. Adams, S. Larkin, A.W. Hodges, and T.J. Stevens. 2011. Economic impacts of artificial reefs for six southwest Florida counties. Florida Sea Grant TP-178 (available at http://nsgl.gso.uri.edu/flsgp/ flsgps11002.pdf).
- Tedesco, L.P., H.R. Wanless, L.A. Scusa, J.A. Risi, and S. Gelsanliter. 1995. Impact of Hurricane Andrew on south Florida's sandy coastlines: Impact of Hurricane Andrew on the coastal zones of Florida and Louisiana, 22-26 August 1992. Journal of Coastal Research, Special Issue 21:59-82.
- Thayer, G.W., and A.J. Chester. 1989. Distribution and abundance of fishes among basin and channel habitats in Florida Bay. Bulletin of Marine Science, 44:200-219.
- Trap, R.J., N.S. Diffenbaugh, H.E. Brooks, M.E. Baldwin, E.D. Robinson, and J.S. Pal. 2007. Changes in severe thunderstorm environment frequency during the 21st century caused by anthropogenically enhanced global radiative forcing. Proceedings of the National Academy of Sciences USA, 104:19,719-19,723.

- Tscherning, K., K. Helming, B. Krippner, S. Sieber, and S. Gomez y Paloma. 2012. Does research applying the DPSIR framework support decision making. Land Use Policy, 29:102-110.
- Turner, R.K. 2000. Integrating natural and socio-economic science in coastal management. Journal of Marine Systems, 25:447-460.
- Twilley, R.R. 1985. The exchange of organic carbon in basin mangrove forests in a southwest Florida estuary. Estuarine, Coastal and Shelf Science, 20:543-557.
- Twilley, R.R. 1988. Coupling of mangroves to the productivity of estuarine and coastal waters. In *Coastal-Offshore Ecosystem Interactions*, B.O. Jansson (ed.). Springer-Verlag, Germany, 155-180.
- Twilley, R.W., A.E. Lugo, and C. Patterson-Zucca. 1986. Litter production and turnover in basin mangrove forests in southwest Florida. Ecology, 67:670-683.
- Vargo, G.A. 2009. A brief summary of the physiology and ecology of Karenia brevis red tides on the West Florida Shelf and of hypotheses posed for their initiation, growth, maintenance, and termination. Harmful Algae, 8:573-584.
- Vargo, G.A., C.A. Heil, K.A. Fanning, L.K. Dixon, M.B. Neely, K.A. Lester, D. Ault, S. Murasko, J.A. Havens, J.J. Walsh, and S. Bell. 2008. Nutrient availability in support of *Karenia brevis* blooms on the central West Florida Shelf: What keeps *Karenia* blooming? Continental Shelf Research, 28:73-98.
- Visser, L. 1999. Coastal zone management from the social scientific perspective. Journal of Coastal Conservation, 5:145-148.
- Volety, A.K., and M. Savarese. 2001. Oysters as indicators of ecosystem health: Determining the impacts of watershed alterations and implications for restoration. Final Report submitted to National Fish and Wildlife Foundation, South Florida Water Management District (Big Cypress Basin), and Florida Gulf Coast University Foundation, 104 pp.
- Volety, A.K., M. Savarese, B. Hoye, and A.N. Loh. 2009. Landscape pattern: Present and past distribution of oysters in South Florida coastal complex (Whitewater Bay/Oyster Bay/Shark to Robert's Rivers). South Florida Water Management District, Technical Report, 105 pp. + 46 figs.
- Walsh, J.J., and K.A. Steidinger. 2001. Saharan dust and Florida red tides: The cyanophyte connection. Journal of Geophysical Research, 106:11,597-11,612.
- Walsh, J.J., J.K. Jolliff, B.P. Darrow, J.M. Lenes, S.P. Milroy, D.A. Dieterle, K.L. Carder, F.R. Chen, G.A. Vargo, R.H. Weisberg, K.A. Fanning, F.E. Muller-Karger, K.A. Steidinger, C.A. Heil, C.R. Tomas, J.S. Prospero, T.N. Lee, G.J. Kirkpatrick, T.E. Whitledge, D.A. Stockwell, T.A. Villareal, A.E. Jochens, and P.S. Bontempi. 2006. Red tides in the Gulf of Mexico: Where, when and why? Journal of Geophysical Research, 111:11,003-11,039.

- Walsh, J.J., R.H. Weisberg, J.M. Lenes, F.R. Chen, D.A. Dieterle, L. Zheng, K.L. Carder, G.A. Vargo, J.A. Havens, E. Peebles, D.J. Hollander, R. He, C. Heil, B. Mahmoudi, and J. H. Landsberg. 2009. Isotopic evidence for dead fish maintenance of Florida red tides, with implications for coastal fisheries over both source regions of the West Florida Shelf and within downstream waters of the South Atlantic Bight. Progress in Oceanography, 70:51-73 (doi:10.1015/j. pocean.2008.12.005).
- Wanless, H.R., R.W. Parkinson, and L.P. Tedesco. 1994. Sea level control on stability of Everglades wetlands. In *Everglades: The Ecosystem and Its Restoration*, S.M. Davis and J.C. Ogden (eds.). St. Lucie Press, Boca Raton, FL, 199-224.
- Wanless, H.R., P. Oleck, L.P. Tedesco, and B.E. Hall. 2000. The next 100 years of evolution of the Greater Everglades ecosystem in response to anticipated sea level rise: Nature, extent, and causes. Greater Everglades Ecosystem Restoration Science Conference, Abstracts, 174-176.
- Wegner, G., and U. Pascual. 2011. Cost-benefit analysis in the context of ecosystem services for human well-being: A multidisciplinary critique. Global Environmental Change, 21:492-504.
- Weinstein, M.P. 2009. The road ahead: The sustainability transition and coastal research. Estuaries and Coasts, 32:1044-1053.
- Weisberg, R.H., B.D. Black, and H. Yang. 1996. Seasonal modulation of the West Florida Shelf circulation. Geophysical Research Letters, 23:2247-2250.
- Whitfield, P.E., T. Gardner, S.P. Vives, M.R. Gilligan, W.R. Courtenay, G.C. Ray, and J.A. Hare. 2002. Biological invasion of the Indo-Pacific lionfish, *Pterois volitans*, along the Atlantic coast of North America. Marine Ecology Progress Series, 235:289-297.
- Whitfield, P.E., J.A. Hare, A.W. David, S.L. Harter, R.C. Munoz, and C.M. Addison. 2007. Abundance estimates of the Indo-Pacific lionfish *Pterois volitans*/miles complex in the western North Atlantic. Biological Invasions, 9:53-64.
- Wohlpart, S.L. 2007. The development of estuarine systems in Southwest Florida: A perspective from the Late Holocene history of oyster reef development. Master's thesis, Gulf Coast University, Fort Myers, FL, 160 pp.
- Yang, H., R.H. Weisberg, P.P. Niiler, W. Sturges, and W. Johnson. 1999. Lagrangian circulation and the forbidden zone on the west Florida shelf. Continental Shelf Research, 19:1221-1245.
- Yoskowitz, D., C. Santos, B. Allee, C. Carollo, J. Henderson, S. Jordan, and J. Ritchie. 2010. Proceedings of the Gulf of Mexico Ecosystem Services Workshop: Bay St. Louis, Mississippi, June 16-18, 2010. Harte Research Institute for Gulf of Mexico Studies. Texas A&M University-Corpus Christi, 16 pp.
- Zieman, J.C. 1982. The ecology of seagrasses of South Florida: A community profile. U.S. Fish and Wildlife Service, Office of Biological Services, FWS/OBS-82-85.
- Zimmerman, R.C., D.G. Kohrs, S.L. Steller, and R.S. Alberte. 1997. Impacts of CO2 enrichment on productivity and light requirements of eelgrass. Plant Physiology, 115(2):599-607.

# **Water Column**

Gary L. Hitchcock
University of Miami/Rosenstiel School of Marine and Atmospheric Science

Christopher R. Kelble
NOAA/Atlantic Oceanographic and Meteorological Laboratory

Joseph N. Boyer
Center for the Environment/Plymouth State University

Peter B. Ortner
University of Miami/Cooperative Institute for Marine and Atmospheric Studies

William K. Nuttle Eco-Hydrology

#### In a nutshell:

- The quality of coastal marine waters determines the primary productivity of the ecosystem that is available to support populations of fish and shellfish.
- Conditions in the water column affect the quality of beaches for tourism, the safety of seafood, and the availability of habitat needed by several endangered species.
- Circulation patterns on the SWFS limit exchange and favor the development of algal blooms and their retention in nearshore waters for periods of weeks to months.
- Inputs of nutrients related to agriculture and development might be responsible for increasing
  the occurrence of harmful algal blooms in marine waters; however, this is a topic of debate
  among scientists.

The water column of the SWFS reflects the inflow of freshwater from the Florida peninsula, the physical processes that control surface circulation, and the complex biogeochemical processes that influence the cycling and concentration of particulate and dissolved materials. The geographical limits of the domain of interest extend from the inner low-salinity waters adjacent to the coast to the outer boundary of shelf waters set by a barrier to lateral mixing known as the "forbidden zone" (Yang et al., 1999; Olascoaga et al., 2006). The southern boundary includes the waters offshore of the Ten Thousand Islands while the northern boundary is offshore of Charlotte Harbor. A diverse set of sources and sinks of the dissolved and particulate constituents

in the water column occur at the boundaries of these shelf waters and include bottom sediments, the contiguous oceanic waters of the Gulf of Mexico, and the riverine inflows along the west Florida coast. The organisms included in this model encompass plankton (phytoplankton, zooplankton, bacteria, and other "decomposers") but exclude the benthos and larger living resources such as invertebrates and fish. These larger organisms are incorporated into the fisheries submodel for the SWFS.

There are persistent offshore spatial gradients in physical properties (salinity) and the dissolved and particulate materials from the coast to outer shelf waters, with maximum

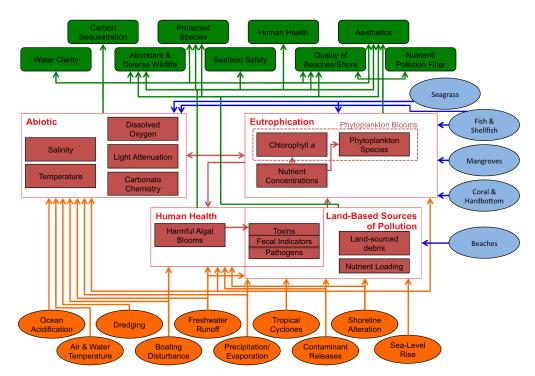
concentrations of dissolved and particulate materials near the coastal inflows and estuaries. The constituents are modified through biogeochemical cycling in both the water column and the sediments. Residence times of dissolved and particulate matter on the shelf can be on the order of weeks to months as the flow regime constrains surface waters onshore of the convergent boundary at mid-shelf (Yang *et al.*, 1999). Thus, two of the ecosystem attributes that people care about, harmful algal blooms dominated by the toxic dinoflagellate *Karenia brevis* (Steidinger *et al.*, 1998) and "blackwater" events (Hu *et al.*, 2003), can be retained on the inner shelf and influence water quality for periods of weeks to months.

# Role in Ecosystem: The Water Column Linkages to Water Quality and Fisheries

The spatial distribution and abundance of pelagic and benthic primary producers are critical components of the SWFS ecosystem. The magnitude of primary production determines the quantity of organic matter available to support higher trophic levels. The surface waters of the West Florida

Shelf are oligotrophic, except for the nearshore regions in which freshwater discharge delivers nutrients in river plumes that are derived from natural and anthropogenic sources. Pelagic fish are dependent upon sufficient phytoplankton production for organic matter, but are also influenced by the species that are present. The highest levels of pelagic primary production (fish and shellfish) on the West Florida Shelf occur in blooms of the dinoflagellate Karenia brevis (Vargo et al., 1987), a harmful algal species that producers brevetoxins. However, when these toxins accumulate in shellfish, or in the flesh of finfish, they result in Neurotoxic Shellfish poisoning (NSP) due to their neurotoxic properties (Watkins et al., 2008). Consumption of fish with brevetoxins can result in the deaths of birds, fish, and marine mammals. Additionally, the release of brevetoxins in the atmosphere can lead to respiratory distress with symptoms that result in treatment within hospital emergency rooms (Hoagland et al., 2009). The magnitude of nutrients required to support these blooms, as well as other pelagic primary producers, is an active area of research with societal implications.

Water quality also is a function of water clarity. The quantity and quality (spectral composition) of irradiance that penetrates the water column determines the magnitude of benthic primary production. Benthic primary producers



Water column submodel diagram for the Southwest Florida Shelf.

include seagrass and the microphytobenthos; these organisms contribute to total ecosystem production in the mid and northern segments of the West Florida Shelf (Gattuso et al., 2006). However, the magnitude of primary production in benthic versus pelagic environments is not well documented for the SWFS. Given the results of model experiments for shelf waters off Tampa Bay (Darrow et al., 2003), it is likely that benthic primary production is potentially equivalent to that in the water column. Nutrient inputs influence the distribution of primary production, for enhanced pelagic primary production can reduce the available light energy reaching the benthos. If phytoplankton growth is stimulated by enhanced nutrient delivery from freshwater sources, the magnitude of benthic primary production can decrease as light becomes limiting for photosynthesis on the bottom.

# **Attributes People Care About**

The water column of the SWFS plays a major role in the attributes that people care about. The ecosystem services provided by the pelagic ecosystem are strongly linked to the water column. Among these attributes are:

- Harmful algal blooms
- Beach quality
- Water clarity
- Protected species
- Seafood safety

### **Harmful Algal Blooms**

Harmful algal blooms occur on the SWFS almost every year (Steidinger et al., 1998). Bloom initiation can occur offshore in subsurface waters below the thermocline. Cells adapted to low light conditions are transported eastward, towards the coast, in the bottom waters in response to forcing by prevailing winds. The highest cell concentrations develop nearshore adjacent to the coastal salinity fronts in response to a combination of physical, chemical, and biological processes (Walsh et al., 2006). In three of the last five years (2007-2011), bloom initiation has occurred in the nearshore coastal waters adjacent to Fort Myers. Blooms were subsequently transported north by alongshore currents that responded to forcing by prevailing winds. Eventually the blooms declined, with remnants of *K. brevis* populations near Fort Myers.

Declining blooms can be exported from the SWFS. In the late fall or early winter, currents can transport the remnant populations south to the Florida Keys and eventually carry K. brevis to offshore waters (Walsh et al., 2009; Olascoaga et al., 2006). When the cells are transported offshore, they can be exported to the Florida Current and eventually be advected around the Florida Keys to the East Florida Shelf (Murphy et al., 1975). Periodically, harmful algal blooms dominated by Karenia spp. develop along the southeast Florida coast and infrequently develop as far north as Cape Hatteras (Tester et al., 1991).

### **Beach Quality**

Tourism is the main source of income in southwest Florida, and beach quality is a major determinant of tourist visits to the area, as well as the quality of their vacation experience. An economic study of Florida's beaches was compiled with data from 2003 and revealed that over 80 percent of all tourists to southwest Florida visited local beaches (Murley et al., 2006). Income from tourism in southwest Florida, from Charlotte to Sarasota counties, exceeded \$15 billion, with approximately half from direct spending. If beach quality degrades, visits to beaches rapidly decline for both local inhabitants and tourists.

### **Water Clarity**

The clarity of the water column is determined by the particulate and dissolved constituents. The oligotrophic nature of the water column implies that throughout much of the year the water is highly transparent. However, inputs of terrestrial dissolved organic matter and nutrients alter water clarity on the SWFS through the direct contribution of colored dissolved materials and the stimulation of phytoplankton growth (Bissett et al., 2005). These constituents can degrade the transmission of light through surface waters and alter water clarity. Phytoplankton booms, including harmful algal blooms, are one of the features that the public identifies as responsible for altering water clarity.

### **Protected Species**

The SWFS is one of the major regions in which manatees overwinter. In 2009, the Florida Fish and Wildlife Conservation Commission reported that there were >2400 manatees in the nearshore waters of the southwest coast, with an approximately equal number along the east coast of Florida. Many of the overwintering mammals reside near Fort Myers, particularly the Florida Power and Light power plant. When the mammals are in coastal waters, they are prone to injury from power boats. Additionally, manatees suffer when harmful algal blooms occur. A bloom of Karenia brevis killed over 50 mantees in 1996 (Bossart et al., 1998), with an additional mortality event, at reduced numbers, in 2000 (Bossart, 2001). Turtles are also found in the coastal waters of the SWFS, with nesting beaches for loggerheads in Naples and Bonita Springs beaches from May to October. The most endangered sea turtle in the world, the Kemp's Ridley, nests in the Ten Thousand Islands region and Charlotte Harbor. Radio satellite tracking studies of a few of these turtles have found that when adults migrate into coastal waters, they can remain within Florida's water throughout the year (http://www.conservancy.org/page. aspx?pid=585).

#### **Seafood Safety**

Floridians consume about 40 pounds of seafood per person annually, about twice the average per capita consumption in the United States (Degner et al., 1994). Consumers are concerned about the safety of seafood, and a recent reduction in seafood following the Deepwater Horizon oil spill in 2010 illustrates how perceived effects of pollutants can alter public attitudes regarding seafood safety. The Florida Department of Agriculture surveys seafood for health risks. On the southwest Florida coast, this monitoring includes sampling the ambient seawater concentration of Karenia brevis, the toxic dinoflagellate responsible for NSP with symptoms of diarrhea, nausea, and vomiting. Shellfish beds are closed when cell concentrations reach 5,000 cells liter-1. This management policy has been effective, with typically one to five cases diagnosed during blooms (Watkins et al., 2008).

# **Quantifiable Attributes**

#### **Nutrient Concentrations**

Nutrient and dissolved organic matter concentrations decrease from the coast to offshore waters along the southwest Florida coast. Nutrients are altered on the shelf as primary production incorporates inorganic forms into organic matter, which are subsequently recycled through decomposers, predominantly bacteria, to inorganic nitrogen and phosphorus. Rates of nutrient cycling have been assessed for both nitrogen and phosphorus in conjunction with algal blooms, particularly in the region between Charlotte Harbor and Tampa Bay, as summarized by Vargo et al. (2008). The anthropogenic contribution of nutrients to coastal waters has been hypothesized to enhance the frequency of harmful algal blooms along the SWFS (Brand and Compton, 2007), although the extent of the linkage between development and bloom occurrence is under debate (Vargo, 2009; Walsh et al., 2009).

The nearshore distribution of salinity reflects the winddriven circulation and input of freshwater from rivers. Liu and Weisberg (2007) mapped the salinity distribution across the shelf off Tampa Bay and Sarasota. The seasonal pattern of salinity along the coast revealed low salinities (<35.9) shoreward of the 30-m isobath in summer, with higher salinities (>36) present in winter. During the winter, the inner shelf currents are to the southeast and upwelling is favorable, while in summer downwelling occurs with currents to the northwest. Sutton et al. (2001) similarly found that lowest salinities were shoreward of the 30-m isobath in the midwest Florida Shelf.

In the southern region of the SWFS, the gradients in the concentrations of nitrogen and phosphorus (Rudnick et al., 1999) and silica (Jurado et al., 2007) have been assessed with regard to the alongshore flux from rivers to western Florida Bay. Quantifying the nutrient flux from the SWFS to western Florida Bay is important to accurately monitor the effects of Everglades restoration efforts on productivity of the bay and surface waters of the adjacent shelf (National Research Council, 2008).

### **Chromophoric Dissolved Organic Matter**

The cycling of organic matter in the surface waters of the SWFS has been evaluated in the context of the contribution of chromophoric (colored) dissolved organic matter (CDOM) to inorganic carbon inputs (Clark *et al.*, 2004). Terrestrial sources of CDOM are decomposed in the upper water column by a combination of physical (photodegradation), biological (microbial decomposition), and chemical processes as fresher waters are mixed with saltier waters on the shelf. The most refractory matter remains in the water column as more labile material is degraded. This material contributes to the high extinction coefficients (low visibility) associated with blackwater events that originate from freshwater sources and propagate across the SWFS.

### **Phytoplankton Blooms**

While harmful algal blooms are of major concern on the SWFS, other non-toxic species also create dense populations of high algal biomass in surface waters. Diatoms are a beneficial food source for many marine organisms, including benthic invertebrates, and are frequently present at bloom concentrations on the SWFS. Nutrient quality and quantity appear to regulate the dominant phytoplankton taxa present along the SWFS. Under conditions of low riverine inputs, northern waters have relatively low inorganic nitrogen concentrations in conjunction with cyanobacteria and dinoflagellate-dominated communities. In mid-shelf waters (Sanibel to Shark River), the nitrogen:phosphorus ratios are near that required to support plankton growth with cyanobacteria dominating. In southern waters (south of Shark River), diatoms can dominate under phosphorusdepleted conditions (Heil et al., 2007).

Diatoms require silica in contrast to other phytoplankton taxa that lack frustules, the external siliceous "covering" of diatoms. The silica input to the SWFS from rivers (Juardo *et al.*, 2007) and potentially from groundwater (Brand, 2002) favor the growth of diatoms on the southern SWFS. Centric diatom blooms have developed in nearshore waters adjacent to Charlotte Harbor (McPherson *et al.*, 1990), the SWFS adjacent to the Ten Thousand Islands (Jurado *et al.*, 2007), and in the shallow regions of western Florida (Phlips and Badylak, 1996). These blooms are advected south along the shelf in the fall, creating winter diatom blooms in western Florida Bay.

#### **Toxins**

The toxic nature of Karena brevis blooms results from the production of a suite of polyether neurotoxins that are collectively termed brevetoxins. These high molecularweight compounds can accumulate in shellfish and, when consumed in sufficient concentrations, produce symptoms (gastric distress) termed NSP (Watkins et al., 2008). The toxins can also be transferred across the air-sea interface and then aerosolized. When the aerosolized brevetoxins are inhaled by beachgoers, they produce symptoms of rhinorrhea, coughing, and severe bronchoconstriction (Kirkpatrick et al., 2004). The resulting costs associated with toxic blooms are estimated to range from 0.5 to 4 million dollars annually in visits to hospital emergency rooms in Sarasota County, Florida (Hoagland et al., 2009). Medical costs associated with K. brevis-related respiratory illness are undoubtedly much higher for the entire west Florida coast.

# **Drivers of Change in the Southwest Florida Shelf**

# **Development**

The coastal counties of southwest Florida have experienced rapid population growth during recent decades. Between 2000 and 2008, for example, the population of Sarasota and Collier counties increased at a rate at, or exceeding, 10 percent. This increase has been hypothesized to have resulted in enhanced nutrient discharge to the coastal waters of the SWFS and an increase in the occurrence of harmful algal blooms (e.g., Brand and Compton, 2007). Eutrophication has been demonstrated to enhance development of harmful algal blooms in other regions (Anderson *et al.*, 2008), although the specific linkage between coastal eutrophication and harmful algal bloom occurrence on the West Florida Shelf is in debate (Walsh *et al.*, 2009; Vargo, 2009).

### **Climate Change**

The increase in surface temperature of marine surface waters associated with the anthropogenic input of carbon dioxide to the atmosphere has several potential effects on marine ecosystems. The impact of an alteration in the carbon dioxide system in seawater will affect marine organisms that produce calcium carbonate as aragonite in skeletal

structures (Andersson and Gledhill, 2011). The impact of this effect on the SWFS could potentially be in the species composition of the benthic community, although there have been no studies to address this. A second potential impact of climate change could be in a species shift in the pelagic communities, particularly in the species composition of phytoplankton. Changes in land runoff due to modification of the hydrologic cycle, coupled with altered inputs of nutrients and a warming of surface waters, have been proposed to result in changes in species in phytoplankton taxa (Paerl and Scott, 2010; Hallegraeff, 2010).

### **Nutrient Loading**

Several sources contribute nutrients to the water column of the West Florida Shelf, including rivers, benthic communities, and bottom intrusions that originate from onshore flows from the Gulf of Mexico Loop Current. Considerable effort has been devoted to quantify the nitrogen and phosphorus inputs from these sources as they support harmful algal blooms on the SWFS. Estuaries are a major source of nutrients, in both dissolved inorganic and organic forms, that support primary production near the shore (Vargo et al., 2008). In particular, dissolved organic forms of nitrogen are the major form of this essential nutrient in the rivers that flow into the West Florida Shelf coastal waters (McPherson and Miller, 1990).

Further offshore, nitrogen and phosphorus enter the shelf ecosystem from upwelling of subsurface waters in the Loop Current (Walsh et al., 2006). Additional biological inputs occur from the nitrogen-fixing cyanobacteria Trichodesmium sp., which often blooms in summer in response to the seasonal input of iron from atmospheric dust transported westward from the Sahara (Walsh and Steidinger, 2001). When Trichodesmium sp. blooms, they release measurable quantities of dissolved organic nitrogen that subsequently supports primary production in the water column. Direct atmospheric inputs of nitrogen also occur through wet and dry deposition in the eastern Gulf of Mexico (Paerl et al., 2002). In total, these sources can support dense algal blooms on the West Florida Shelf, although no individual nutrient source is sufficient to maintain prolonged bloom events (Vargo et al., 2008).

### **Tropical Cyclones**

Tropical cyclones occur almost annually in the Gulf of Mexico. These event-scale features can rapidly transit through the West Floria Shelf in mid to late summer. Mixing is greatly enhanced during the passage of these storms, and surface waters can be destratified with nutrients introduced into the surface layer (e.g., Ortner et al., 1984). Primary production is enhanced in the wake of intense storms, although this effect is primarily observed in oceanic waters seaward of the shelf break (Chen et al., 2009). In nearshore waters, the passage of intense storms can resuspend sediments and reduce the transparency of the water column (e.g., Chen et al., 2009), resulting in a potential reduction in pelagic primary production in coastal waters.

# References

Anderson, D.M., J.M. Burkholder, W.P. Cochlan, P.M. Gilbert, C.J. Gobler, C.A. Heil, R. Kudela, M.L. Parsons, J.E. Rensel, D.W. Townsend, V.L. Trainer, and G.A. Vargo. 2008. Harmful algal blooms and eutrophication: Examining linkages from selected coastal regions of the United States. Harmful Algae, 8:39-53.

Andersson, A.J., and D. Gledhill. 2011. Ocean acidification and coral reefs: Effects on breakdown, dissolution, and net ecosystem calcification. Annual Reviews of Marine Science, 5:321-348 (doi:10.1146/annurevmarine-121211-172241).

Bissett, W.P., R. Arnone, S. DeBra, D.A. Dieterle, D. Dye, G.J. Kirkpatrick, O.M. Schofield, and G.A. Vargo. 2005. Predicting the optical properties of the West Florida Shelf: Resolving the potential impacts of a terrestrial boundary condition on the distribution of colored dissolved and particulate matter. Marine Chemistry, 95:199-233.

Bossart, G.D. 2001. Manatees. In: CRC Handbook of Marine Mammal Medicine, 2nd edition, L.A. Dierauf and F.M.D. Gulland (eds.). CRC Press, Boca Raton, FL, 939-960.

Bossart, G.D., D.G. Baden, R.Y. Ewing, B. Roberts, and S.D. Wight. 1998. Brevetoxicosis in manatees (Trichechus manatus latirostris) from the 1996 epizootic: Gross, histologic and immunohistochemical features. Toxicologic Pathology, 26:276-282.

Brand, L.E. 2002. The transport of terrestrial nutrients to south Florida coastal waters. In The Everglades, Florida Bay, and Coral Reefs of the Florida Keys: An Ecosystem Sourcebook, J.W. Porter and K.G. Porter (eds.). CRC Press, Boca Raton, FL, 361-413.

Brand, L.E., and A. Compton. 2007. Long-term increase in Karenia brevis abundance along the southwest Florida coast. Harmful Algae, 6:232-252.

- Chen, S., W. Huang, H. Wang, and D. Li. 2009. Remote sensing assessment of sediment resuspension during Hurricane Frances in Apalachicola Bay, USA. Remote Sensing of the Environment, 113:2670-2681.
- Clark, C.D., W.T. Hiscock, F.J. Millero, G. Hitchcock, L. Brand, W.L. Miller, L. Ziolkowski, R.F. Chen, and R.G. Zika. 2004. CDOM distribution and CO2 production on the Southwest Florida Shelf. Marine Chemistry, 89:145-167.
- Darrow, B.P., J.J. Walsh, G.A. Vargo, R.T. Masserini, K.A. Fanning, and J.-Z. Zhang. 2003. A simulation study of the growth of benthic microalgae following the decline of a surface phytoplankton bloom. Continental Shelf Research, 23(14-15):1265-1283.
- Degner, R.L., C.M. Adams, S.D. Moss, and S.K. Mack. 1994. Per capita fish and shellfish consumption in Florida. Industry Report 94-2. Florida Agricultural Research Center, Institute of Food and Agricultural Sciences, University of Florida, Gainesville, FL, 80 pp.
- Gattuso, J.P., B. Gentili, C.M. Duarte, J.A. Kleypas, J.J. Middelburg, and D. Antoine. 2006. Light availability in the coastal ocean: Impact on the distribution of benthic photosynthetic organisms and their contribution to primary production. Biogeosciences, 3:489-513.
- Hallegraeff, G.M. 2010. Ocean climate change, phytoplankton community responses, and harmful algal blooms: A formidable predictive challenge. Journal of Phycology, 46(2):220-235.
- Heil, C.A., M. Revilla, P.M. Glibert, and S. Murasko. 2007. Nutrient quality drives phytoplankton community composition on the West Florida Shelf. Limnology and Oceanography, 52:1067-1078.
- Hoagland, P., D. Jin, L.Y. Polansky, B. Kirkpatrick, G. Kirkpatrick, L.E. Fleming, A. Reich, S.M. Watson, S.G. Ullmann, and L.C. Backer. 2009. The costs of respiratory illnesses arising from Florida Gulf coast *Karenia brevis* blooms. Environmental Health Perspectives, 117(8):1239-1243.
- Hu, C., K.E. Hackett, M.K. Callahan, S. Andréfouët, J.L. Wheaton, J.W. Porter, and F.E. Muller-Karger. 2003. The 2002 ocean color anomaly in the Florida Bight: A cause of local coral reef decline. Geophysical Research Letters, 30(3):1151 (doi:10.1029/2002GL016479), 4 pp.
- Hu, C., F.E. Muller-Karger, G.A. Vargo, M.B. Neely, and E. Johns. 2004. Linkages between coastal runoff and the Florida Keys ecosystem: A study of a dark plume event. Geophysical Research Letters, 31(15):L15307 (doi:10.1029/2004GL020382), 4 pp.
- Jurado, J.L., G.L. Hitchcock, and P.B. Ortner. 2007. Seasonal variability in nutrient and phytoplankton distributions on the southwest Florida inner shelf. Bulletin of Marine Science, 80:21-43.
- Kirkpatrick, B., L.E. Fleming, D. Squicciarini, L.C. Backer, R. Clark, W. Abraham, J. Benson, Y.S. Cheng, D. Johnson, R. Pierce, J. Zias, G.D. Bossart, and D.G. Baden. 2004. Literature review of Florida red tide: Implications for human health effects. Harmful Algae, 3:99-115.
- Liu, Y., and R.H. Weisberg. 2007. Ocean currents and sea surface heights estimated across the West Florida Shelf. Journal of Physical Oceanography, 37:1697-1713.
- McPherson, B.F., and R.L. Miller. 1990. Nutrient distribution and variability in the Charlotte Harbor estuarine system, Florida. Journal of the American Water Research Association, 26(1):67-80.

- McPherson, B.F., R.T. Montgomery, and E.E. Emmons. 1990. Phytoplankton productivity and biomass in the Charlotte Harbor estuarine system, Florida. Journal of the American Water Resources Association, 26(5):787-800.
- Murley, J.F., L. Alpert, M.J. Matthews, C. Bryk, B. Woods, and A. Grooms. 2003. Economics of Florida's beaches: The impact of beach restoration. Florida Atlantic University, Catanese Center for Urban and Environmental Solutions, 141 pp.
- Murphy, E.B., K.A. Steidinger, B.S. Roberts, J. Williams, and J.W. Jolley. 1975. An explanation for the Florida east coast *Gymnodinium breve* red tide of November 1972. Limnology and Oceanography, 20:481-486.
- National Research Council. 2008. Progress Toward Restoring the Everglades: The Second Biennial Review. The National Academic Press, Washington, DC, 340 pp.
- Olascoaga, M.J., I. Rypina, M.G. Brown, F.J. Beron-Vera, H. Kocak, L.E. Brand, G.R. Halliwell, and L.K. Shay. 2006. Persistent transport barrier on the West Florida Shelf. Geophysical Research Letters, 33:L22603 (doi:10.1029/2006GL027800), 5 pp.
- Ortner, P.B., R.L. Ferguson, S.R. Piotrowicz, L. Chesal, G.A. Berberian, and A.V. Palumbo. 1984. Biological consequences of hydrographic and atmospheric advection within the Gulf Loop Intrusion. Deep-Sea Research, 31:1101-1120.
- Paerl, H.W., and J.T. Scott. 2010. Throwing fuel on the fire: Synergistic effects of excessive nitrogen inputs and global climate change on harmful algal blooms. Environmental Science and Technology, 44:7756-7758.
- Paerl, H.W., R.L. Dennis, and D.R. Whitall. 2002. Atmospheric deposition of nitrogen: Implications for nutrient over-enrichment of coastal waters. Estuaries, 25:677-693.
- Phlips, E.J., and S. Badylak. 1996. Spatial variability in phytoplankton standing crop and composition in a shallow inner-shelf lagoon, Florida Bay, Florida. Bulletin of Marine Science, 58(1):203-216.
- Rudnick, D.T., Z. Chen, D.L. Childers, J.N. Boyer, and T.D. Fontaine, III. 1999. Phosphorus and nitrogen inputs to Florida Bay: The Importance of the Everglades watershed. Estuaries, 22:398-416.
- Steidinger, K.A., G.A. Vargo, P.A. Tester, and C.R. Tomas. 1998. Bloom dynamics and physiology of *Gymnodinium breve* with emphasis on the Gulf of Mexico. In *Physiological Ecology of Harmful Algal Blooms*, D.M. Anderson, A.D. Cembella, and G.M. Hallegraeff (eds.). Springer-Verlag, Berlin, 133-153.
- Sutton, T., T. Hopkins, A. Remsen, and S. Burghart. 2001. Multisensor sampling of pelagic ecosystem variables in a coastal environment to estimate zooplankton grazing impact. Continental Shelf Research, 21:69-887.
- Tester, P.A., R.P. Stump, F.M. Vukovich, P.K. Fowler, and J.T. Turner. 1991. An expatriate red tide bloom: Transport, distribution, and persistence. Limnology and Oceanography, 6:1053-1061.
- Vargo, G.A. 2009. A brief summary of the physioloogy and ecology of Karenia brevis Davis (G. Hansen and Moestrup comb. nov.) red tides on the West Florida Shelf and of hypotheses posed for their initiation, growth, maintenance, and termination. Harmful Algae, 8(4):573-584.

- Vargo, G.A., K.L. Carder, W. Gregg, E. Shanley, C. Heil, K.A. Steidinger, and K.D. Haddad. 1987. The potential contribution of primary production by red tides to the West Florida Shelf ecosystem. Limnology and Oceanography, 32(3):762-767.
- Vargo, G.A., C.A. Heil, K.A. Fanning, L.K. Dixon, M.B. Neely, K.A. Lester, D. Ault, S. Murasko, J.A. Havens, J.J. Walsh, and S. Bell. 2008. Nutrient availability in support of *Karenia brevis* blooms on the central West Florida Shelf: What keeps *Karenia* blooming? Continental Shelf Research, 28:73-98.
- Walsh, J.J., and K.A. Steidinger. 2001. Saharan dust and Florida red tides: The cyanophyte connection. Journal of Geophysical Research, 106:11,597-11,612.
- Walsh, J.J., J.K. Jolliff, B.P. Darrow, J.M. Lenes, S.P. Milroy, D.A. Dieterle, K.L. Carder, F.R. Chen, G.A. Vargo, R.H. Weisberg, K.A. Fanning, F.E. Muller-Karger, K.A. Steidinger, C.A. Heil, C.R. Tomas, J.S. Prospero, T.N. Lee, G.J. Kirkpatrick, T.E. Whitledge, D.A. Stockwell, T.A. Villareal, A.E. Jochens, and P.S. Bontempi. 2006. Red tides in the Gulf of Mexico: Where, when, and why? Journal of Geophysical Research, 111:11,003-11,039.
- Walsh, J.J., R.H. Weisberg, J.M. Lenes, F.R. Chen, D.A. Dieterle, L. Zheng, K.L. Carder, G.A. Vargo, J.A. Havens, E. Peebles, D.J. Hollander, R. He, C. Heil, B. Mahmoudi, and J.H. Landsberg. 2009. Isotopic evidence for dead fish maintenance of Florida red tides, with implications for coastal fisheries over both source regions of the West Florida Shelf and within downstream waters of the South Atlantic Bight. Progress in Oceanography, 70:51-73 (doi:10.1015/j. pocean.2008.12.005).
- Watkins, S.M., A. Reich, L.E. Fleming, and R. Hammond. 2008. Neurotoxic shellfish poisoning. Marine Drugs, 6:431-455.
- Yang, H., R.H. Weisberg, P.P. Niiler, W. Sturges, and W. Johnson. 1999. Lagrangian circulation and the forbidden zone on the West Florida Shelf. Continental Shelf Research, 19(9):1221-1245.

# Fish and Shellfish: Fish, Shrimp, and Crabs

Joan A. Browder National Marine Fisheries Service/Southeast Fisheries Science Center

#### In a nutshell

- · The SWFS region provides essential habitat for many kinds of fish, shellfish, and marine animals, including the endangered smalltooth sawfish, goliath grouper, bonnethead, blacktip, lemon and nursery sharks, the Kemp's ridley, green, leatherback, and Atlantic loggerhead sea turtles, and the West Indian manatee.
- The fish and shellfish resources of this region support valuable recreational and commercial fisheries.
- Freshwater inflow to the coast influences salinity, temperature, turbidity, nutrient concentrations, and other conditions that are important to the animals that depend on inshore habitat for food and as nursery areas.
- · Water management practices adopted to promote expansion of agriculture and urban development throughout the South Florida region have altered the quantity, quality, timing, and distribution of freshwater inflows to the southwest Florida coast.

# **Define Resource**

The fishery resources of the SWFS are highly valued and protected to various degrees by the Ten Thousand Islands National Wildlife Refuge, Rookery Bay National Estuarine Research Reserve, Fakahatchee State Park, and Everglades National Park. The fish and macroinvertebrate fauna of the Ten Thousand Islands support both recreational and commercial fishing. The short list of target species inshore includes snook, tarpon, red drum, spotted seatrout, pompano, and sharks. Offshore, the principal target species are snapper, grouper, cobia, permit, barracuda, king and Spanish mackerels, and more sharks.

The Ten Thousand Islands area west of Chokoloskee consists of a series of inner open water areas, called bays, separated from the Gulf of Mexico by a broader area of small mangrove islands surrounded by shallow water. The wetlands that grade into the bays from the uplands are covered primarily with red mangrove. Mangrove-lined passes connect the inner bays and inter-island areas with the Gulf of Mexico, except immediately south of Cape Romano where a large shallow open-water outer bay, Gullivan Bay, lies between the islands and the Gulf of Mexico. The easternmost and largest of the inner bays is Fakahatchee Bay, which historically received the natural freshwater discharge of East River and the Fakahatchee River, both of which are tributaries of Fakahatchee Strand and the Okaloacoochee Slough, a major natural shallow-water freshwater-flow system.

The principal sport fishing targets represent a small component of the fish and shellfish of Ten Thousand Islands waters. Inshore are many other fish that provide good opportunities for anglers, as well as a myriad of smaller fish that serve as bait for anglers and the prey of fishing targets. The first category includes spotted and sand seatrout, sheepshead porgy, and hardhead catfish. In a two-year trawl study of Faka Union, Fakahatchee, and Pumpkin bays, Browder et al. (1986) documented at least 79 fish species and 70 macroinvertebrate species that fit the lower and middle levels of the faunal food web. Dominant fish were bay anchovy, yellowfin menhaden, scaled sardine, striped anchovy, pinfish, and silver perch. In a later three-year study of Faka Union and Fakahatchee bays and Henderson Creek, Shirley et al. (2005) listed as dominants spotfin mojarra, silver jenny, fringed flounder, pigfish, and blackcheeked tonguefish. Pink shrimp were among the numerically-dominant species in Shirley et al. (2005), and the total catch of pink shrimp was of similar magnitude in a 1972 trawl study of Fakahatchee and Faka Union bays by Carter et al. (1973). Pink shrimp were the second most abundant decapod, following caridean shrimp in abundance, in Browder et al. (1986). Species composition changes seasonally and varies by bay system (Shirley et al., 2005).

Several species of special concern are a part of the aquatic fauna of this region. Southwest Florida is the last stronghold for the endangered smalltooth sawfish, and 619,013 acres of the combined Ten Thousand Islands and Everglades regions have been declared critical habitat for this species. Such designation requires "consultation" on permits and public works plans that might affect the habitat. Waters of the Ten Thousand Islands are also important habitat for the goliath grouper, once an important fishery species. The species was declared "economically overfished" in the early 1990s and placed off limits for fishing ever since. The West Indian manatee is another major endangered species living in the Ten Thousand Islands. Kemp's Ridley, green, leatherback, and Atlantic loggerhead sea turtles are other listed endangered species for which the Ten Thousand Islands are important habitat. These waters also provide nursery habitat for several species of sharks (Patrick Donnell, Mote Marine Laboratory, personal communication), including bonnethead, blacktip, lemon, and nursey sharks.

# **Role in Ecosystem**

The Ten Thousand Islands are an important nursery area for many recreational and commercial species, including some harvested offshore. The Ten Thousand Islands waters are also habitat for resident species that spend their entire life

cycle inshore and other species that use the Ten Thousand Islands as nursery grounds. The typical pattern for the latter is offshore spawning, followed by immigration of early life stages to inshore Ten Thousand Islands waters. There are many variations on this pattern. Spawning areas for some are near the outer SWFS; whereas other species spawn just outside the passes, and their eggs are carried inshore on currents. Some species occasionally found in the Ten Thousand Islands are not necessarily totally dependent upon these waters at any particular life history stage but take advantage of the productive and sheltered habitat they provide.

A combination of dynamic and structural features distinguish the habitat of fish and macroinvertebrates. Dynamic features include salinity ranges, nutrient gradients, and other factors that shift around and expand and contract with freshwater inflow and the tide. Structural habitat is fixed in space and associated with the bottom or the shoreline. In the Ten Thousand Islands, three of the most important types of structural habitat—mangrove prop root, seagrass, and oyster bar—are provided by living, or once living, organisms. Such habitat enhances feeding opportunities and provides protection from predators for many species. Habitat needs of individual species may be more specific within each habitat type. For example, mangrove prop root habitat may be tidal creek, edge of a bay, backwater side of an island, or the faster currents of passes, any one of which may be the preferred habitat of a species.

Predation is an important governing factor in ecosystems. By preying on other organisms, fish species operating at several trophic levels create pressures that influence ecosystem structure and function in many ways (Sih et al., 1998), even affecting primary producers, including phytoplankton, epiphyton, and seagrasses. Because in even the simplest cases, fish are players in food webs, not food chains, a change in the abundance of one species can have reverberating consequences. The generally high productivity of estuaries attracts predators. The habitat structure in estuaries provides a counterbalance by providing prey with places to hide. Nevertheless, food supply probably is not limiting to the larger estuarine predators. The role of predation can be better understood by briefly describing some of our upper trophic level predators and some major prey items.

#### **Red Drum**

Red drum spawn in the fall (i.e., mid-August through early November) at the mouths of passes, and larvae settle out along the bayshore and then migrate toward low salinity backwater areas, including tidal creeks (Jannke, 1971; Peters and McMichael, 1987). Juvenile red drum gradually move back into the bay with increased size and age. Adults are found in more open waters, except at spawning time, when they move to the mouths of passes. According to Peters and McMichael (1987), red drum prey on copepods as larvae, shifting to mysids once they are >8 mm long and then to caridean and penaeid shrimps (including pink shrimp) when they are >75 mm long. Juveniles >90 mm long eat crabs and fish. Red drum are among the many mobile species that occur in association with oyster reefs.

#### Snook

The common snook is another important sport fish species of the Ten Thousand Islands. Carter et al. (1973) report that the main food items of juvenile snook in the Ten Thousand Islands, by volume, were fish (81 percent), shrimp (16 percent), and crab (2 percent). Dominant prey fish species were poeciliids, cyprinodonts, and atherinids. Younger juveniles ate a mix of zooplankton, fish, and palaemonid shrimp (Carter et al., 1973). Other sport and commercial species found in tidal streams of the Ten Thousand Islands by Carter et al. (1973) were spotted searout (Cynoscion nebulosus), gray snapper (Lutjanus griseus), crevalle jack, sheepshead, striped mullet, pinfish, and striped mojarra.

#### **Tarpon**

The tarpon is an internationally renowned big game fish of southwest Florida. It is esteemed for its stamina, strength, and leaping prowness (Zale and Merrifield, 1989). Like many other fish found in southwest Florida estuaries, this species spawns offshore. Sexual maturity is attained at a total length of about 120 cm. Fecundity of a 2-m long female was estimated at 12.2 million eggs. The diet of tarpon changes through life. Stage 1 tarpon absorb nutrients integumentarily from seawater. Stages II and III feed on zooplankton. Juvenile tarpon progressively increase the size of their prey as they grow, feeding initially on insects, crabs, and grass shrimps of the genus Palaemonetes, and small fishes in the families Poeciliidae and Cyprinidonidae. Adult

tarpon capture larger midwater fish prey, such as mullets, hardhead catfish, Atlantic needlefish, and sardines, as well as shrimp and crabs, which they swallow whole. The closely related lady fish has a similar life history and diet in younger stages but, due to its smaller adult size, does not advance to the larger prey. Although abundant, it is not a targeted sport fish.

### **Goliath Grouper**

The Ten Thousand Islands are a recognized important juvenile nursery habitat for goliath grouper and the center of their distribution (Koening et al., 2007). This species is the largest grouper in the western North Atlantic. It is found from nearshore waters out to depths of 70 m. The larvae settle in Florida estuaries in the fall, and the young are found along mangrove-lined creeks and tidal passes from settlement size up to about 1 meter long and an age of 6 or 7 years (Koenig et al., 2007).

#### **Sharks**

The Ten Thousand Islands are an important nursery habitat for sharks. The bull shark is the most numerous shark in Faka Union Bay. It is capable of withstanding low salinities for long periods and moves freely between marine salinities and freshwater. Low salinities may exclude other shark species from entering Faka Union Bay during the wet season. Bonnethead sharks inhabit the Ten Thousand Islands throughout their lives, from neonate stage to adult. Blacktip sharks use the Ten Thousand Islands during their neonate, young of the year, and immature stages. Lemon sharks use the area in their young of the year and immature stages. Nurse sharks are found there in their immature stage.

#### **Smalltooth Sawfish**

Coastal mangrove estuaries between Charlotte Harbor and Florida Bay are recognized as premium nursery habitat for the U.S. distinct endangered population of smalltooth sawfish and have been declared "critical habitat" for this species by the National Marine Fisheries Service (effective October 2, 2009, Federal Register, Vol. 74, No. 169, pp. 45,353-45,377). This tropical estuarine elasmobranch has a circumtropical distribution. The U.S. population suffered decline and range constriction in the early to mid 1900s and is now restricted to peninsular Florida. Individuals are 80 cm in total length at birth and can grow to 540 cm or greater. Rapid juvenile growth occurs during the first two years from birth. Age at maturity is estimated at 10-20 years, after reaching a total length of 340 cm. Bycatch in various commercial and recreational fisheries is viewed as the primary reason for the decline. They are found very close to shore on muddy and sandy bottoms, often in sheltered bays, on shallow banks, and in estuaries or river mouths, but habitat use is complex and varies by life history stage. Adults are opportunistic feeders and forage on a variety of fish and crustacean species. Juveniles are especially vulnerable to predation and starvation. Their preferred habitat is less than 1 meter in depth.

### **Pink Shrimp**

The pink shrimp, basis of a multimillion dollar fishery in South Florida, is also a principal prey of sport fish and other predators in the Ten Thousand Islands. The pink shrimp spawns offshore and enters South Florida nursery areas such as the estuaries of the Ten Thousand Islands to spend its juvenile life, growing rapidly to late juveniles and young adults and then returning to offshore spawning areas and fishing grounds. Pink shrimp is the documented prey of gray snapper and spotted seatrout (Hettler, 1989). Caridean shrimp, occurring as several species in the Ten Thousand Islands, all smaller than pink shrimp, also serve as prey for many species, including pink shrimp. In complex food webs leading from mangrove and seagrass detritus and planktonic and epiphytic algae (Odum and Heald, 1972; Fry et al., 1999), any one species is supporting symbiotically, competing with, or feeding many others.

# **Attributes People Care About**

People care most of all about the species that support fisheries—for this area, the tarpon, snook, red drum, pompano, snappers, groupers, and other large sport fish, as well as pink shrimp and stone crabs. Additionally, most fishermen understand the importance of a diverse and abundant prey base to support their principal species of interest. People also can connect good fishing to productive, relatively undisturbed nursery habitat for fishery species and their prey.

Fishing is a major objective of Florida visitors whose destination is southwest Florida. The Ten Thousand Islands, the Charlotte Harbor-Caloosahatchee River area, and the SWFS are renowned fishing trip destinations. The spectacular wilderness atmosphere and teeming waters make fishing a major tourist attraction. The labyrinth of inner bays, passes, and outside waters that make up much of the Ten Thousand Islands attract backcountry-fishing enthusiasts from all over the world. Recreational fishing on the SWFS is also popular. Legal-size snapper and grouper can be found offshore over hardbottom areas in waters 40-50 feet deep or more, where gray and lane snapper are mixed with red grouper.

Recreational fishing in the Ten Thousand Islands area includes guide boat fishing, tournament fishing, and fishing from private vessels (Browder et al., 1981). Backcountry fishing guides provide valuable expertise on what, where, and when to fish. Guides experienced with the geography of the area easily navigate the many confusing passes, interisland channels, back bays, and tidal creeks, where the newcomer to the area can easily become lost. Tournaments such as the Red Snook Charity Tournament and other tournaments announced periodically on the internet by fishing clubs, or by sport fishing magazines, attract many sports fishing participants to the Ten Thousand Islands. Several tournaments that draw sportfishing visitors are organized each year.

The principal targets of inshore sport fishing are tarpon and snook, but spotted seatrout and red drum are also popular. Other species that help make the inshore trip satisfying are sheepshead, pinfish, and mojarras. Sharks are caught recreationally both inshore and offshore. The paying passenger industry is made up of independent captains who operate out of communities with hotels and resorts and also have websites. Clients hear about the fishing opportunities and guides from family and friends who have fished in South Florida. Recreational fishing activity is augmented by visitors that bring their own boats and local recreational fishers.

Commercial fishing is a traditional source of income in southwest Florida. Fishing history is written in the landings data collected since 1962. Different species have dominated the landings almost by decade. In offshore fishing, mackerel was king in the 1970s before the fishery was declared seriously overfished in the 1980s and a series of state and federal regulations gradually were set in place. Pink shrimp, caught on both Dry Tortugas and Sanibel grounds, dominated offshore landings in Lee County. Red grouper and other snapper and grouper species became a prominent part of landings from the SWFS in the mid 1980s, but declined when gear restrictions and other regulations were imposed in both state and federal waters. The use of bottom longlines for catching reef fish species was prohibited inside 20 fathoms in the mid 1990s. Fish trap bans reached Collier and Lee counties in 2007.

Striped mullet was the major fishery species in inshore waters in both Collier and Lee counties until the monofilament gillnet was banned for most fishing operations in state waters by Constitutional amendment and became effective statewide in 1995. Mullet dominated landings records in both Collier and Lee counties in the first four decades of the record, usually accounting for more than two million pounds landed annually in Collier County and four million pounds landed annually in Lee County (compiled from records maintained by NOAA's National Marine Fisheries Service, Miami, FL). The gillnet ban affected not only mullet landings but also commercial catches of other inshore species such as spotted seatrout, pompano, and crevalle jack, which are still caught in southwest Florida, but on a smaller scale.

Based on both landings and value, averaged for the past 10 years, stone crab claws, taken from offshore waters, are the leading fishery product in Collier County today. Other major species in offshore landings in Collier County are king, cero, and Spanish mackerel (combined landings), pompano, sharks (various species), and spiny lobster. Striped mullet (marketed as flesh and roe) and blue crab are the major species harvested from inshore waters and landed in Collier County today. Averaged for the past 10 years, these species alone make up more than 96 percent of ex-vessel landings value in Collier County, i.e., \$1,871,261 (compiled from records maintained by NOAA's National Marine Fisheries Service, Miami, FL).

Pink shrimp is the major fishery species landed in Lee County, making up 51 percent of landings as food shrimp, followed by red grouper and stone crab claws offshore and striped mullet (marketed as flesh and roe) and blue crab Commercial fisheries in the Ten Thousand Islands are focused on blue crab inshore and pink shrimp, stone crab, snapper, and grouper offshore. Other species such as pompano and king mackerel also are caught offshore. The two major shrimp trawling grounds are offshore near the Dry Tortugas and near Sanibel-Captiva. Shrimp trawling also occurs in shelf waters between the two main grounds wherever reefs are not present.

inshore (compiled from records maintained by NOAA's National Marine Fisheries Service, Miami, FL). Other species contributing the most to Lee County landings are tenpounders, brown shrimp (probably brought into the region from the northern Gulf of Mexico by migrating shrimp vessels), shrimp harvested as bait, rock shrimp, pompano, mojarras, and crevalle jack. Together, the above species make up slightly more than 95 percent of Lee County landings. Pinfish and a few other species of higher value (i.e., gag and black grouper, Atlantic littleneck and middleneck clams, king and cero mackerel, and pinfish), make up another 3 percent of Lee County landings value.

The passage of the Endangered Species Act and the Critical Habitat component of the Magnuson-Stevens Fishery Conservation and Management Act suggests that people care about species that are imperiled. The Ten Thousand Islands area provides important habitat for at least two fish species (smalltooth sawfish and goliath grouper), one marine mammal (West Indian manatee), and five turtle species (green, loggerhead, Kemp's Ridley, hawksbill, and leatherback) that are endangered, threatened, or otherwise of special concern. The threatened wood stork, Mycteria americana, also forages in the Ten Thousand Islands (Browder, 1984).

# **Attributes We Can Measure**

Fishery landings and catch per unit of effort (CPUE) data may provide the best long-term measure of the biological productivity and well-being of southwest coast estuaries and offshore waters. Although landings data can be affected by changes in regulations, CPUE data are less affected by such changes, as long as the same gear are operating. Landings data for some species have been collected in Lee and Collier counties since 1962. Other species were gradually added to the record, and landings data have been collected for most species since at least the 1980s. Effort data (trip, days fished, or hours fished) are available with dressed weight for a few species since 1990. Red grouper, king mackerel and, possibly, cobia, appear to be the only major species with continuous annual landings and effort recorded from 1990 through 2011. The king mackerel landed in Lee and Collier counties probably were landed between Key West and the Dry Tortugas. Cobia and red grouper are better associated with the southwest Florida area, and CPUE of red grouper, in particular, might be a good indicator of habitat quality of the SWFS.

Although changes in fishery management affect landings data for certain periods, which would differ by species, annual landings data for certain species and certain periods clear of new regulatory actions could provide a view of change over time in the habitat value of the southwest coastal area. For example, landings of striped mullet from 1996 to the present and blue crab landings, possibly from the earliest records to the present, might provide good measures of estuarine habitat quality. Landings of stone crab claws might provide a good index of habitat quality of the SWFS.

The fish community in the Ten Thousand Islands has been sampled repeatedly in the past with fisheries independent sampling by otter or roller trawls, and estimates of relative abundance and density are available from some of the studies (Yokel, 1975; Carter et al., 1973; Shirley et al., 2005). Shirley et al. (2005) focused on community composition and emphasized the importance of looking at differences in community metrics. The smaller species of the lower to middle trophic levels were the principal species caught in the trawls.

Eklund (2005) proposed goliath grouper abundance as a performance measure for the reestablishment of more natural flow patterns to the Ten Thousand Islands through CERP's Picayune Strand Hydrologic Restoration Project. Because of the relationships she found between goliath grouper abundance and habitat factors, Eklund (2005) decided that the giant fish integrated the effects of habitat change that affected many other fish species. Her multiple regression model, based on four characteristics of riverine habitat, explained 92 percent of the variation in goliath grouper sampling CPUE. She noted that only when averaged over the entire sampling year and all parts of the river sampled, rather than over short stretches of space and time, was goliath grouper CPUE related to the four abiotic factors.

# Sources of Change

The flow of freshwater to estuaries of the Ten Thousand Islands has been radically altered by upstream water management. The case of the estuaries downstream from Fakahatchee Strand and Picayune Strand provides a major example. Other systems that have been affected include Chokoloskee Bay, affected by channelization of the Barron River, Rookery Bay, affected by the channelization of Henderson Creek, and Naples Bay, affected by canal discharges into Gordon River. Our focus is on the system downstream from Fakahatchee and Picayune strands because of the substantial research that has centered on these areas.

Faka Union Bay, immediately west of Fakahatchee Bay, which originally received freshwater inflow from the Wood River, a small natural tributary of Picayune Strand, now receives the discharge of a major drainage canal system that originally was known as the "Golden Gate Estates" canal system. The Faka Union Canal watershed now includes Southern Golden Gate Estates (SGGE, site of the present Picayune Strand Restoration Project, located between U.S. Highway 75 and State Road 41) and part of Northern Golden Gate Estates (NGGE), which lies north of U.S. Highway 75.

The total watershed directly affected by the canal system originally encompassed an area of about 234 square miles (606 square kilometers) (Black, Crow, and Eidsness, Inc., 1974, cited in the SGGE Conceptual Plan 1996, also Wang and Browder, 1986). Another estimate, 189 square miles (490 square kilometers), was given in the Hydrologic Restoration of SGGE Conceptual Plan, South Florida Water Management District (1996) and SGGE Project Management Plan (USACE/SFWMD, 2001) and SGGE Environmental Assessment (USACE/SFWMD, 2001). The Gordon River, which discharges into Naples Bay, is the other outlet of this extensive canal system.

The Gulf American Corporation (GAC) began construction of the roads and canals in the 1960s and completed the system, consisting of 279 miles of roads and 48 miles of canals, in the early 1970s. The canal system consists primarily of four north-south aligned major canals: Miller Canal, Merritt Canal, Faka Union Canal, and Prairie Creek Canal. The other three canals join Faka Union Canal in the southern part of Picayune Strand, north of State Road 41. Faka Union Canal continues south to discharge across a fixed weir immediately north of the Tamiami Canal at State Road 41. The Faka Union Canal continues south under State Road 41 to discharge directly into Faka Union Bay. The Faka Union Canal directly interrupted flow to the Wood River. By lowering the groundwater in the vicinity, it also affected flows to rivers east and west of Faka Union Canal.

Management of the canal during and after the GAC went bankrupt in 1978 determined the extent to which the canal system affected the hydrology of the area. After GAC left the area, the canal system was first managed by Collier County and then by the Big Cypress Basin Board of the South Florida Water Management District. The departure of water levels in Prairie Creek Canal, the easternmost canal in the system, from water levels in a well 2.5 miles east into Fakahatchee Strand (distant site) was used by Starnes and Duever (2011) to describe four hydrologic periods since 1987, when water level recorders were placed in wells along a transect running east from Prairie Creek Canal across Fakahatchee Strand. Plotted departures in water level illustrate how changes in the management of the canal system were reflected in water levels. The first period, 1987 to 1992, when there was a lack of weed management in the canals, may have captured conditions for much of the previous 20 years; it showed wide seasonal fluctuations (i.e., wet season-dry season) in water level differences between the two points. During 1983 to 1997, aquatic weed control in the canals stabilized extreme departures in water levels between the two points. Then, from about 1998 to 2003, a control structure was added to Prairie Creek Canal and wide fluctuations in departures between water levels returned. Finally, beginning about 2005, when Prairie Creek Canal was plugged in the first phase of the Picayune Hydrologic Restoration Project, the water levels in the canal departed less from the distant site and even matched it during some wet seasons, when water levels at both sites were above land surface.

#### **Changes in Freshwater Flow to Downstream Bays**

The quantity, timing, and distribution of freshwater inflow to the bay systems of the Ten Thousand Islands were changed substantially by the canal system. The canal system greatly increases the inflow of freshwater into Faka Union Bay during the wet season, decreases dry season flow, and increases the number of dry season days without any flow. The transition between wet season flow and dry season flow became more abrupt, and the natural seasonal difference in flows was accentuated. The canal system also affected other bays. It diverted surface and groundwater flow from Fakahatchee Bay, which lies directly east of Faka Union Bay and downstream from Fakahatchee Strand. The diversion reduced both wet season and dry season flow to the larger bay, although Fakahatchee Bay was influenced by low-salinity water entering from Faka Union Bay through a direct connection between the two bays. The canal system and associated road system also diverted surface and groundwater away from the small rivers and bays immediately west of Faka Union Bay, including Pumpkin River and Pumpkin Bay.

Popowski *et al.* (2004) provide the following summary. Faka Union Canal discharge records measured at the gauging station located upstream from the outfall weir are available starting in 1969. The average discharges for the period of record are 115 cubic feet per second (cfs) during the dry season (November through May) and 460 cfs during the wet season (June through October) (South Florida Water Management District, 1996). An extreme discharge of 3,200 cfs occurred shortly after the canals were built. Flows exceeding 2000 cfs occurred more recently (i.e., 1995 and 1999) (data from A. Nath, Big Cypress Basin Board).

### **Pressures Linked to Changes**

Freshwater inflow affects many environmental conditions in the downstream estuary (Figure 1). It establishes salinity gradients, temperature gradients, and gradients in turbidity and nutrients. Furthermore, it affects both vertical and horizontal circulation, which affect, among other things,

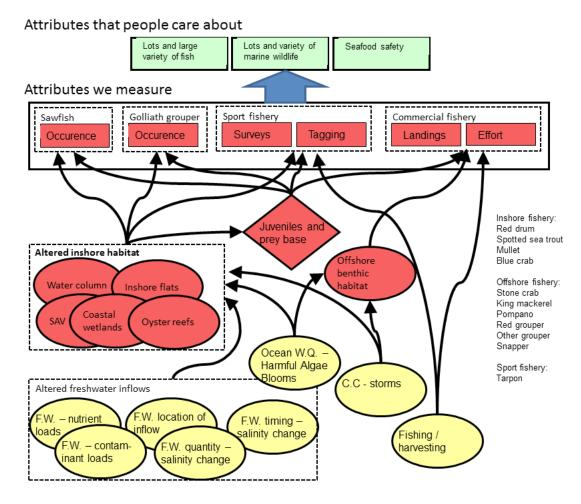


Figure 1. Fish and shellfish submodel diagram for the Southwest Florida Shelf subregion.

particle (and ichthyoplankton) transport and concentrations of dissolved gases, especially oxygen.

Since salinity and circulation are features of estuarine animal habitat, the habitat of fish, crabs, and shrimp was changed. Studies of changes in both faunal habitat and the fauna have focused on comparing Faka Union Bay with other nearby bays thought to have been less impacted by the canal system than Faka Union Bay, which receives the direct discharge of the canal system. While it has become clear that these other bays also have been impacted, the comparisons are still useful.

Most studies of the biological effects of changes in freshwater inflow in the Ten Thousand Islands have focused on the effect on fishes of changes in salinity patterns. Salinity is one dynamic dimension of fish habitat. Dissolved oxygen is another dynamic dimension. Relatively fixed features that determine fish habitat include bottom contours. bottom vegetation, shoreline configuration, and shoreline vegetation. Optimum habitat for any one species occurs where favorable salinity and favorable bottom or shoreline features overlap. Ideally, the salinity gradient provides favorable habitat somewhere in the estuary for a spectrum of fauna with different salinity requirements. Changes in freshwater inflow from the natural pattern can shift salinity zones to areas of less than favorable bottom or shoreline habitat and constrict salinity zones so that fewer species and fewer individuals within species can be accommodated with the salinity they need (Browder and Moore, 1981).

### **Changes in Salinity**

Examination of three years of 30-min-interval salinity data for Faka Union Bay and a reference site in Fakahatchee Bay/

Fakahatchee River collected by the Rookery Bay Natural Estuarine Research Reserve indicates both spatial and temporal changes in salinity patterns as a result of changes in freshwater inflow regimes (Popowski et al., 2004). Shirley et al. (2005) summarized salinity data from faunal studies conducted over several decades (early 1970s, early 1980s, and early 2000s) and noted that salinity in Faka Union Bay was, on average, 6-10 units lower than salinity in the other bays during the three periods.

Wang and Browder (1985, 1986) developed a hydrodynamic model of Faka Union and Fakahatchee bays that showed qualitatively and quantitatively how salinity zones shifted and zonal areas changed as a function of magnitude of freshwater inflow. Faunal models based on data from Browder et al. (1986) were used to show the effect on faunal abundance of changes in salinity-band area under different freshwater inflows (Browder and Wang, 1987). In a later study, Wang and Browder (2004) used their hydrodynamic model and updated faunal models from their earlier work to show that faunal abundance was substantially higher under freshwater flow regimes mimicking the natural pattern. The natural pattern for the same period was approximated by a natural-system version of the hydrologic model used to approximate the hydrologic function of the area (MIKE SHE hydrological model, as described in USACE/SFWMD, 2004). In model simulations, the "Tentatively Selected Plan" for the Picayune Hydrologic Restoration Project showed high faunal abundance similar to that of the natural system.

Both Eklund (2005) and Shirley et al. (2005) quantified salinity variation in their work, proposing that the rate of change in salinity rather than salinity, per se, was an important factor influencing fish well-being and abundance. In a regression relationship with goliath grouper sampling CPUE, Eklund (2005) found that salinity change was one of four factors explaining variation in CPUE. The more important factors were bathymetric complexity, proportion of the shoreline eroded, and proportion of measured time that dissolved oxygen concentration was less than 2 ppm.

## **Changes in Dissolved Oxygen Concentrations**

Eklund (2005) found that the waterways she sampled differed in the percent of time that measured dissolved oxygen concentrations were below 2 ppm. The upper parts of the Pumpkin and Wood rivers always had minimum

dissolved oxygen concentrations less than 0.35 ppm, and their middle sections had minimum dissolved oxygen concentrations less than 1, except toward the end of the wet season. Not only was grouper CPUE negatively correlated with the period of measured time that conditions were anoxic, but also crabs and catfish caught in sampling traps in the rivers with the greatest percent of time anoxic were always dead. Noting the disparity in goliath grouper CPUE among the six natural flow-ways, Eklund (2005) concluded that the rivers that were connected to upstream water sources were the productive ones because freshwater flow provided circulation that reduced the frequency and duration of anoxic events.

### **Changes in Physical Habitat**

Changes in the freshwater inputs to the many small bays of Ten Thousand Islands led to changes in physical features of the rivers and estuaries. Eklund (2005), examining habitat factors that influenced the abundance of goliath grouper in six small rivers and three canals of the Ten Thousand Islands, documented differences in habitat structure among waterways. Some had substantial bathymetric variation compared to others, and some had a high proportion of shoreline that was eroded away below the surface, creating an overhang. Canals and small rivers did not separate cleanly based on these differences. In fact, one canal, which she referred to as 92 East (based on its relation to State Road 92), had the second highest proportion of eroded shoreline, 59 percent (second only to Little Wood River, 70 percent), whereas some of the creeks had almost none. While all of the canals had relatively flat bathymetry, a few of the rivers did also. Loss of freshwater flow from their headwaters due to construction of the Faka Union canal system may have prevented bank erosion in some of the small rivers, making them less suitable goliath grouper habitat. Faka Union Canal was poor grouper habitat on three counts—high salinity variability, lack of eroded shoreline, and lack of bathymetric complexity—but had good dissolved oxygen concentrations because of its freshwater inflow.

The eroded banks of mangrove shorelines provide prized habitat for many species. Large numbers of goliath grouper, gag grouper, snook, and gray snapper have been seen in these overhangs (Eklund, 2005). Rocky depressions provide another type of habitat for these species. The overhangs, in particular, are rich with small fish and other small prey

(Eklund, 2005). Therefore, an absence of such features may reduce the abundance of other fauna in addition to goliath grouper.

### **Changes in Bottom Vegetation**

SAV may be a component of another part of this overall report; however, it is mentioned here because it is an important aspect of fish habitat and because observations were available from fish studies. Observations from several faunal studies (Carter et al., 1973; Yokel, 1975; Browder et al., 1986) suggest that the seagrass cover in Faka Union Bay and other nearby bays declined substantially since the early 1970s post Faka Union Canal construction. Based on quantitative information in Carter et al. (1973), we calculate that SAV average dry weight in about 1972 measured 44.61 kg/ha in Faka Union Bay, compared to 51 kg/ha in Fakahatchee Bay. Yokel (1975) also found substantial amounts of seagrass in Fakahatchee Bay. However, Browder et al. (1986), conducting trawl sampling in the area 10 years later, found little seagrass in either Faka Union or Fakahatchee bays. Their qualitative analysis of the associated seagrass bycatch in trawl collections suggested there was more seagrass in Pumpkin Bay than the other two bays. Colby et al. (1985) reported no seagrass bycatch in 97 percent of their trawl collections in nine bays of the Ten Thousand Islands, including Faka Union and Fakahatchee. According to Popowski et al. (2004), seagrasses associated with open water habitat are not extensive in the Faka Union Bay region but are locally abundant in the shallow waters off the outermost islands along the Gulf edge of the Ten Thousand Islands. Seagrass beds are extensive in the shallow water of Gullivan Bay south of Cape Romano. Popowski et al. (2004) surmised that "frequent freshets and long periods of extreme low salinity may have contributed to loss of seagrass in Faka Union and Fakahatchee bays."

#### **Change in Oyster Reef Habitat**

Intertidal and submerged oyster reefs form another type of bottom habitat important to fish, crabs, and shrimp, many of which settle out of the plankton onto the reef at early life

stages. The Ten Thousand Islands have an extensive amount of oyster reefs. Over 300 macrofauna species can live in or associated with oyster beds, and over 40 species may live in a single oyster bed (Wells, 1961).

Small crabs and shrimp of many species live in the crevices between oyster shells. The skillet fish (Gobiesox strumosus), which was abundant in ichthyoplankton catches but rarely caught in trawls (Browder et al., 1986, 1988) is an oyster reef associate. Red drum, an important sport fish species in the Ten Thousand Islands, is a commonly recognized inhabitat of oyster reef areas.

### Change in Area of Overlap of Favorable Physical and **Dynamic Habitat Features**

The overlap of favorable salinities with favorable structural features creates the optimum habitat for a given species (Browder and Moore, 1981) or, in some cases, a given life stage within a species. Freshwater inflow provides a salinity range in which favorable salinities overlap with beneficial structural habitat to create optimal habitat for a number of species.

Favorable habitat relates not only to the salinity at any given place and time but also to the rate of change in salinity from one place to another (which affects habitat area) and one time to another, which affects the ability of the organism to maintain osmotic stability (e.g., Serafy et al., 1997, regarding fish). Eklund (2005) found that, in general, canals had higher rates of salinity change than creeks and rivers, but there were exceptions. For example, 92 Canal East had a rate of change more typical of creeks and rivers, whereas Blackwater River and Royal Palm River had relatively high rates of salinity change.

Dissolved oxygen concentrations represent another dynamic dimension of faunal habitat. Eklund (2005) found that dissolved oxygen concentrations on the annual and river scale affected goliath grouper sampling CPUE and size. Dissolved oxygen concentrations at the time and place where sampling traps were set killed species such as crabs and catfish that were caught.

# Status and Trends: Changes in Fish, Shrimp, and Crabs

Fishery statistics can reflect changes in the quality of fishery habitat. Several indicators based on fisheries were proposed in the Attributes We Can Measure section. Figures 2 and 3 show the CPUE of the red grouper handline fishery from 1990 through 2011 and Lee County stone crab landings and value from 1962 to 2011.

There are no before-canal studies of Faka Union Bay; however, several investigators have compared fish communities in Faka Union Bay and nearby less-impacted bays to approximate the difference between pre- and post-drainage Faka Union Bay fish communities. The results of the studies agreed that relative abundance of fish, shrimp, and crabs in Faka Union Bay was lower overall than in comparative systems. Carter *et al.* (1973) found that the

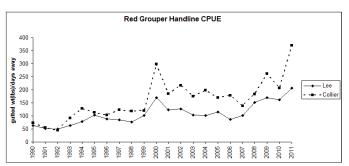


Figure 2. Long-term trend in red grouper catch per unit effort in Lee and Collier counties.

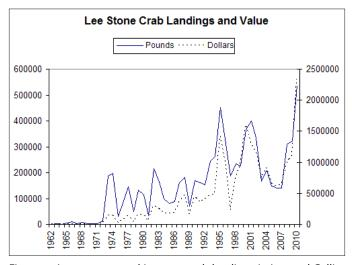


Figure 3. Long-term trend in stone crab landings in Lee and Collier counties.

abundance of trawl-caught fish was greater in Fakahatchee Bay than in Faka Union Bay. Browder et al. (1986) found that five of the 10 dominant trawl-caught fish species were significantly more abundant in Pumpkin Bay than in Faka Union Bay, and four of these 10 species were significantly more abundant in Pumpkin Bay than in Fakahatchee Bay. The six dominant trawl-caught macroinvertebrate species (including pink shrimp and blue crab) differed in abundance even more markedly between Faka Union Bay and one or both of the other two bays. Colby et al. (1985), in a comparison of forage fish communities in Faka Union Bay (Strata I) to that of eight nearby bays to the east (Strata II) and the west (Strata III), found that relative fish densities were lower in Faka Union Bay than in comparable habitats in the other bays in 11 out of 12 cases. Furthermore, they noted that, with the onset of the rainy season, fish densities declined and the decline was greatest in Faka Union Bay (83 percent, versus 70 percent, and 50 percent).

Shirley et al. (2005) summarized the fish species caught in earlier studies, noting that Carter et al. (1973) employed seines, surface trawls, and otter trawls, and both surface and otter trawls were used by Colby et al. (1985) and Browder et al. (1986). Fish species listed as dominants in one or more of these studies included bay anchovy (Anchoa mitchilli), pinfish (Lagodon rhomboides), silver jenny (Eucinostomus gula), pigfish (Orthopristis chrysoptera), silver perch (Bairdiella chrysoura), yellowfin menhaden (Brevoortia smithi), and scaled sardine (Harengula jaguana). Use of seines and surface trawls led to the greater number of species ordinarily found in the upper water column rather than demersally (e.g., bay anchovy, yellowfin menhaden).

Based on ordination analysis, Colby *et al.* (1985) concluded that most of the dominant species had salinity optima at intermediate to high salinities rather than low salinities. Colby *et al.* (1985) decided that salinity was not the only factor that depressed fish abundance in Faka Union Bay because fish abundance was lower there in May 1983 when salinities were comparable in all estuaries. Perhaps changes in bottom vegetation were responsible for the differences.

Both Browder *et al.* (1986) and Colby *et al.* (1985) commented that Faka Union Bay did not have a unique fish community but only lower densities of the same species found in the other bays. Apparently, when the habitat of these species in Faka Union Bay became more constricted,

they did not disappear to be replaced by other species as the dominants—fish abundance simply declined overall.

Shirley et al. (2005) noted that the previous studies had focused on determining differences in abundance rather than differences in community structure. Shirley et al. (2005) used multivariate analysis techniques to explore differences community characteristics between Fakahatchee Bay, considered to be the reference estuary, and the two disturbed estuaries, Faka Union Bay and Henderson Creek. They divided the study period into eight segments: early dry, late dry, early wet, and late wet in each year. Based on an analysis of similarities, they concluded that Fakahatchee Bay species composition was significantly different from species composition in the other two estuaries during all seasons except the late wet season. Overall, in one season or another, 34 unique species contributed most to the species composition differences between the reference estuary and the estuaries with altered freshwater inflow. More than 75 percent of these species were in greater abundance in the reference estuary, Fakahatchee Bay. Carter et al. (1973) found a greater diversity, as well as a greater abundance of fish, in Fakahatchee Bay compared to Faka Union Bay.

The changes in freshwater flow to the estuaries of the Ten Thousand Islands may have affected gamefish species, as typified by snook. Carter et al. (1973) found that tidal streams were a major nursery area for young snook. Shallow brackish stream habitats provided young snook with an abundant supply of small forage organisms, flowing water, low salinities, favorable water temperatures, and a general absence of larger piscivorous predators. Presumably, habitat for young snook would shrink where the flow of freshwater is diverted from creeks to canals. Any diminishment of principal prey species might also affect young snook.

# **Topics of Scientific Debate and Uncertainty**

Uncertainty exists about the effects of Picayune Hydrologic Restoration on estuaries, despite studies suggesting negative effects of the canal system on not only Faka Union Bay but all the other bays in the area, including Fakahatchee Bay to the east and bays from Pumpkin Bay to Royal Palm Bay to the west.

Uncertainty exists over the effect of hydrologic restoration of Picayune Strand on the future invasions of downstream estuaries by Mayan cichlids, lionfish, and other invasive exotic species.

# **Acknowledgments**

David Gloeckner, National Marine Fisheries Service (NMFS), Miami, Florida, provided the fishery data from which summaries were compiled for this report. Tom Herbert, NMFS Port Agent, Ft. Myers, answered many questions from the author and helped her characterize the southwest Florida fisheries.

# References

- Black, Crow, and Eidsness, Inc. 1974. Hydrologic study of the Gulf American Corporation. Canal Network, Gainesville, FL. Project No. 449-73-53.
- Browder, J.A. 1984. Wood stork feeding areas in southwest Florida. Florida Field Naturalist, 12:81-96.
- Browder, J.A., and D. Moore. 1981. A new approach to determining the quantitative relationship between fishery production and the flow of freshwater to estuaries. Proceedings, National Symposium on Fresh Water Inflow to Estuaries, San Antonio, TX, September 1980, 403-430.
- Browder, J.A., and J.D. Wang. 1987. Modeling water management effects on marine resource abundances in Faka Union Bay, Florida. Proceedings, Symposium on the Ecology and Conservation of Wetlands of the Usmacinta and Grijalva Delta, Villahermosa, Tabasco, Mexico, February 2-6, 1987, 21 pp.
- Browder, J.A., J.C. Davis, and E. Sullivan. 1981. Paying passenger recreational fisheries of the Florida Gulf coast and Keys. Marine Fisheries Review, 43(8):12-20.
- Browder, J.A., A. Dragovich, J. Tashiro, E. Coleman-Duffie, C. Foltz, and J. Zweifel. 1986. A comparison of biological abundances in three adjacent bay systems downstream from the Golden Gate Estates canal system. NOAA Technical Memorandum, NMFS-SEFC-185, 26 pp.
- Browder, J.A., J. Tashiro, E. Coleman-Duffie, and A. Rosenthal. 1988. Comparison of ichthyoplankton migration rates into three bay systems of the Ten Thousand Islands affected by the Golden Gate Estates canal system. Final Report to South Florida Water Management District, Contract #156-M88-0172-A3.
- Carter, M.R., L.A. Burns, T.R. Cavender, K.R. Dugger, P.L. Fore, D.B. Hicks, H.L. Revells, and T.W. Schmidt. 1973. Ecosystem analysis of the Big Cypress swamp and estuaries. U.S. Environmental Protection Agency, Region IV, Atlanta, GA, Report EPA 904/9-74-002.

- Colby, D.R., G.W. Thayer, W.F. Hettler, and D.S. Peters. 1985. A comparison of forage fish communities in relation to habitat parameters in Faka Union Bay, Florida and eight collateral bays during the wet season. NOAA Technical Memorandum, NMFS-SEFC-162, 87 pp.
- Eklund, A.M. 2005. Habitat affinities of juvenile goliath grouper to assess estuarine conditions. In *Estuarine Indicators*, S.A. Bortone (ed.). CRC Press, Boca Raton, FL, 393-407.
- Fry, B., P.L. Mumford, and M.B. Robblee. 1999. Stable isotope studies of pink shrimp (*Farfantepenaeus duorarum Burkenroad*) migrations on the southwest Florida Shelf. Bulletin of Marine Science, 65:419-430.
- Hettler, W.F., Jr. 1989. Food habits of juveniles of spotted seatrout and gray snapper in western Florida Bay. Bulletin of Marine Science, 44:155-162.
- Jannke, T.E. 1971. Abundance of young sciaenid fishes in Everglades National Park, Florida, in relation to season and other variables. University of Miami Sea Grant Program, Sea Grant Technical Bulletin, 11:1-128.
- Koenig, C.C., F.C. Coleman, A.M. Eklund, J. Schull, and J. Ueland. 2007. Mangroves as essential fish habitat for goliath grouper (*Epinephelus itajara*). Bulletin of Marine Science, 80(3):567-586.
- Odum, W.E., and E.H. Heald. 1972. Trophic analyses of estuarine mangrove community. Bulletin of Marine Science, 22:671-738.
- Peters, K.M., and R.H. McMichael, Jr. 1987. Early life history of the red drum, *Sciaenops ocellatus (Pisces: Sciaenidae*), in Tampa Bay, Florida. Estuaries, 10:92-107.
- Popowski, R., J.A. Browder, M. Shirley, and M. Savarese. 2004. Hydrological and ecological performance measures and targets for the Faka Union canal and bay. Final Draft Performance Measures: Faka Union Canal. U.S. Fish and Wildlife Service, Technical Document, 22 pp.
- Serafy, J.E., K.C. Lindeman, T.E. Hopkins, and J.S. Ault. 1997. Effects of freshwater canal discharge on fish assemblages in a subtropical bay: Field and laboratory observations. Marine Ecology Progress Series, 160:161-172.
- SFWMD (South Florida Water Management District). 1996. Hydrological restoration of Southern Golden Gates Estates. Final Report, Big Cypress Basin Board, 206 pp.
- Shirley, M., P. O'Donnell, V. McGee, and T. Jones. 2005. Nekton species composition as a biological indicator of altered freshwater inflow into estuaries. In *Estuarine Indicators*, S.A. Bortone (ed.). CRC Press, Boca Raton, FL, 351-364.
- Sih, A., G. Englund, and D. Wooster. 1998. Emergent impacts of multiple predators on prey. Trends in Ecology and Evolution, 13:350-355.

- Starnes, J., and M. Duever. 2011. Picayune Strand Restoration Project: Lessons learned. Presentation at the March 24, 2011 RECOVER Leadership Group (RLG) meeting. South Florida Water Management District, Ft. Myers.
- USACE/SFWMD. 2001. Southern Golden Gates Estates hydrologic restoration plan. Central and Southern Florida Project. Comprehensive Everglades Restoration Plan. Final Draft, U.S. Army Corps of Engineers, Jacksonville District, Jacksonville, FL and South Florida Water Management District, Big Cypress Basin, Naples, FL, 130 pp. (available at http://etdmdl.com/pdfs/I-75-Interchange-at-Everglades-Blvd-Dispute-Resolution/Documents/6%20-%20CERP%20 Project%20Management%20Plan%20SGGE%20Hydrologic%20 Restoration%20Project.pdf).
- USACE/SFWMD. 2004. Picayune Strand Final Project Implementation Report and EIS. Appendix A, Hydrologic and Hydraulics. U.S. Army Corps of Engineers, Jacksonville District, Jacksonville, FL, and South Florida Water Management District, Ft. Myers, FL.
- Wang, J.D., and J.A. Browder. 1985. Canal discharge impacts on Faka Union Bay. In *Hydraulics and Hydrology in the Small Computer Age*, W.R. Waldrop (ed.). American Society of Civil Engineers, New York, Volume 1, 141-146.
- Wang, J.D., and J.A. Browder. 1986. Simulation of salinity distributions in Faka Union Bay in relation to freshwater inputs. Final Report, U.S. Army Corps of Engineers, Jacksonville District on Agreement AJPD/MOA-84-1. NOAA/National Marine Fisheries Service/Southeast Fisheries Science Center, Miami, FL, Volume 1, 30 pp.
- Wang, J., and J.A. Browder. 2004. Simulation and analysis of monthly salinity patterns resulting from alternative configurations of the Golden Gate Estates Restoration Project. Final report to the South Florida Water Management District on Agreement C-13401-A01. NOAA/National Marine Fisheries Service/Southeast Fisheries Science Center, Miami, FL, 13 pp.
- Wells, H.W. 1961. The fauna of oyster beds with special reference to the salinity factor. Ecological Monographs, 31:239-266.
- Yokel, B.J. 1975. A comparison of animal abundance and distribution in similar habitat in Rookery Bay, Marco Island, and Fakahatchee on the southwest coast of Florida. Preliminary Report, The Conservation Foundation, Washington, DC.
- Zale, A.V., and S.G. Merrifield. 1989. Species profiles: Life histories and environmental requirements of coastal fishes and invertebrates (south Florida): Ladyfish and tarpon. U.S. Fish and Wildlife Service, Biological Report 82(11.104)/U.S. Army Corps of Engineers, TR EL-82-4, 17 pp.

# **Habitats: Inshore Flats**

# Michael Savarese Florida Gulf Coast University

#### In a nutshell

- · Subtidal and intertidal sand and mud flats serve as habitat to a diverse assemblage of infaunal and epifaunal organisms and provide shoreline protection against erosion and storms, sustenance through food web connections to foraging birds and finfishes, and carbon sequestration and organic degradation.
- · Through these connections, inshore flats help to support commercial and sport fisheries, preserve endangered species, provide shoreline protection, and contribute to the aesthetics of the coast.
- · The drivers with greatest significance to the coast are climate change, water management, and coastal development.
- · Altered freshwater inflow is the most serious and immediate pressure requiring attention along the SWFS.

Four habitat types are recognized for the Inshore Flats submodel: (1) siliciclastic or carbonate subtidal mud flats (subtidal soft bottom); (2) siliciclastic subtidal sand/mud flats (subtidal firm bottom); (3) intertidal tidal deltas (intertidal firm bottom); and (4) intertidal sand shoreline fringe (intertidal firm bottom). All four habitat types are found among the four geomorphologic provinces: Barrier Islands, Ten Thousand Islands, Everglades, and Cape Sable. Subtidal flats composed of sand and mud or mud are ubiquitous throughout the system. The distribution of intertidal deltas varies, however. Tidal deltas tend to be large and most active within the Barrier Islands Province. Here, inlets between barrier islands experience swift tidal currents, and the coast's position relative to Gulf-crossing tropical storms mobilizes and deposits deltaic sediments with greatest frequency. The Everglades Province has narrow rivers separating the inner bays from the open coast; strong tidal currents through these channels generate large deltas. Tidal deltas exist within the outer and inner bays of the Ten Thousand Islands, but the more open construction of the

coast less effectively focuses tidal currents to generate large deltas. Finally, Whitewater and Oyster bays, located within the Cape Sable Province, are almost completely isolated from open water. Tidal deltas here are inconsequential. Intertidal shoreline fringe is found in all four provinces, but fringe is best developed in the Barrier Islands and Ten Thousand Islands provinces where accommodation area on the backside of islands is great.

Inshore flats are defined as flat bottom, sub- or intertidal habitats that lack an epifaunal oyster or seagrass community and are located inside the outer coastal margin. The two most significant environmental characteristics that control a flat's infauna and epifauna are: the height of the substrate relative to mean sea level and the sedimentary consistency of the substrate. The position relative to mean sea level dictates whether the habitat is emergent in air for part of a tidal cycle (i.e., intertidal) or how deep within the subtidal zone the benthos sits. This latter characteristic controls other physical water quality measures, like dissolved oxygen and

the frequency and duration of hypoxia events, and ambient light level, which is affected by depth of light penetration. Firmness of the substrate affects the capacity to support an epifauna—preventing the sinking of an organism in the substrate—and the burrowing behavior of the infauna. Substrates that consist of sand and sand mixed with mud (mud is an admixture of clay- and silt-sized particles) tend to be firm, supporting an epifauna, and typically have high sediment porosity and permeability leading to well oxygenated interstitial fluids that can support a diverse and deeply penetrating infauna. Muds may be incompetent and not support a shelly epifauna (De Deckere et al., 2001) and often have low porosity and permeability, prohibiting the existence of an extensive infauna (Sanders, 1958; Rhoads and Morse, 1971; Rhoads and Germano, 1982).

The composition of the sediment can vary. Sand-sized material is most commonly composed of quartz that is either derived from offshore-longshore drift, which is then moved landward due to storm and tidal activity (Tanner et al., 1963; Perlmutter, 1982; Davis et al., 1993) or, less commonly, from downstream transport from the watershed. Less commonly, the coarser sediment is composed of calcium carbonate shell fragments (Scholl, 1963; Sussko, 1989). Mud may be composed of phyllosilicate clays, carbonate, or finely disseminated organics. Phyllosilicates are the rarest of the three and are derived from upstream in the watershed as weathering products of silicate minerals within older sediments or sedimentary rocks. Carbonate mud is biogenically produced either in the estuary itself, in marine sediments that are transported upstream by storms or tides, or in freshwater and brackish water marshes (marls produced by algal and microbial communities; Browder et al., 1991; Merz, 1992) that are moved to the estuary by sheet or channel flow. Finally, organics can be derived in situ or be transported in from upstream. Intertidal flats are invariably dominated by quartz sand-sized grains. Wave influences, regardless of the limited fetch in inshore settings, are energetic enough to prohibit the deposition of mudsized grains.

The distinguishing characteristics that define inshore flat habitat types are relative water depth with respect to mean sea level and the sedimentary substrate composition: habitats may be subtidal or intertidal; subtidal substrates may be composed of sand and mud or mud; and intertidal

substrates are composed of sand. Additionally, intertidal sand flats occur as one of two varieties that are distinguished by the relative stability and residence time of the sands. Storm tidal deltas form on the inside edges of the outer and inner bays landward of tidal inlets. During storm flood, tides sands are transported landward and deposited on these deltas. (Ebb flood deltas may also occur seaward but tend to be ephemeral, as the sands deposited in these features are quickly remobilized and transported away; see Reinson [1979] for general description of tidal deltas.) Consequently, storm tidal deltas remain stable between storm and extreme tidal events. Intertidal sand flats also occur as beach aprons on the bayside of islands. These structures are influenced by waves and by tidal cycle fluctuations.

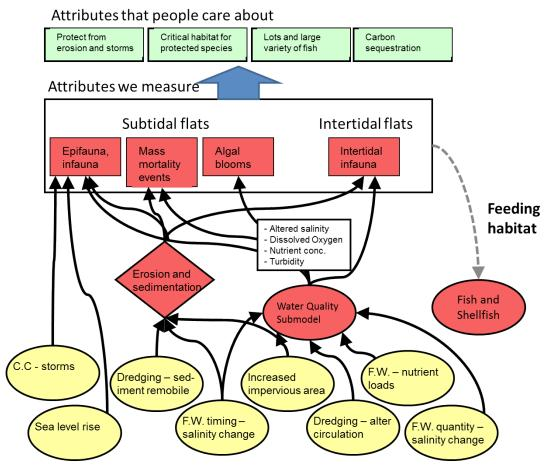
# **Attributes People Care About**

### **Critical Habitat for Protected Species**

Intertidal mudflats are highly productive ecosystems that are often poorly acknowledged (Erftemeijer and Lewis, 1999; Dittman, 2002). Infaunas and epifaunas have been described for a number of regions in Florida and the eastern Gulf of Mexico coast (Lyons and Collard, 1974; Culter, 1988; Posey et al., 1998; Brooks et al., 2004, 2006). Intertidal flats serve as habitat for foraging wading birds, and many of these are protected or listed species (Quammen, 1984; Ogden, 1994; Erwin, 1996). Exposed mud and sand flats provide sustenance from the available infauna and epifaunal invertebrates; invertebrate densities can exceed 10,000 individuals per m2 (Barnes et al., 1997). Intertidal, when submerged, and subtidal flats serve as critical grazing and predation habitat for finfish, many of which are protected.

### Abundance and Large Variety of Fish

Similarly, inshore flats serve as feeding habitat for a large variety of fish species, regardless of their protected status. Many of these fish species are benthic feeders and prey upon epifaunal invertebrates. Sand and muddy substrates in southwest Florida support a diverse invertebrate infauna (Hooks et al., 1976; Phillips et al., 1990; Dawes et al., 1995). Certain fish (e.g., skates and rays) are specialized to feed on shallow burrowing invertebrates (Howard et al., 1977; Smith and Merriner, 1985).



Inshore flats submodel diagram for the Southwest Florida Shelf.

### **Protection from Erosion and Storms**

Intertidal flats are commonly found adjacent to the leeward shorelines of barrier and outer coastal islands. Depth gradients are often slight, thereby creating a wide protective shallow fringe to an island's lee shoreline. Though storm erosion is typically more impactful on an island's windward face, tidal surge and wave fetch can be great on the backside. The intertidal flats, therefore, do provide an erosion buffer for back-barrier wetlands. Additionally, mangrove forests commonly prograde onto adjacent intertidal flats, making these paralic environments important buffers for mangrove forest development (Alongi, 2008).

#### **Carbon Sequestration (Burial of Organic Carbon)**

Inshore flat sediments, particularly those dominated by muds, are typically rich in organic carbon. Organics settle from suspension either independently or attached to claysize detrital sediments, accumulate on the estuarine seafloor, and can be quickly buried (Bridgham et al., 2006; Howe et al., 2009; Sanders et al., 2010). Because sediments are rarely well oxygenated below a few centimeters of the substrate, these organics have greater likelihood of becoming buried. Over geologic time during intervals of relative sea-level rise, shorelines transgress and organic-rich muds remain buried, increasing the likelihood of long-term carbon storage.

# **Drivers and Pressures**

Of the lengthy list of drivers affecting southwest Florida, those of greatest significance for inshore flats are: (1) climate change; (2) water management practices; and (3) urban development. Climate influences manifest themselves as ecosystem pressures from changes in storm intensity and frequency and from sea-level rise. Water management practices generate pressures associated with the changes in the quantity and timing of delivery of freshwater, and in the delivery of nutrients. Finally, urban development influences hydrology by increasing impervious area on land and through channel dredging in the estuaries. Each of these pressures will be considered separately.

### **Climate Change – Storms**

One of the predictions of global warming is an increase in intensity and perhaps frequency of tropical storms (Webster et al., 2005; Oouchi et al., 2006). Hurricanes generate extreme tidal surges and deepen wavebase; this influences the transport, deposition, and erosion of sediment. Storm deltas are activated; overwash can occur on barrier islands to build overwash fans, thereby affecting the back-barrier marshes and aprons (e.g., Donnelly et al., 2004; Wang and Horwitz, 2007); and mangrove fringe forests can be backstepped through erosion to enlarge inner and outer bays to create new subtidal mud and sand flats (e.g., Risi et al., 1995; Baldwin et al., 2001). Because flood storm tides are typically more energetic than ebb storm tides, traction- and suspended-transported sediments are redistributed with net transport shoreward. Coarser materials (sand and shell gravels) are moved inshore, while muds, which are capable of remaining in suspension during less-energetic flows, are transported and eventually deposited offshore (Davis et al., 1989). Consequently, storm tidal deltas of the inner and outer bays tend to build, and muds are deposited on the broad shelf of the Gulf of Mexico and Gullivan Bay.

#### **Sea-Level Rise**

Sea-level rise influences the coast through two mechanisms. The net effect of the combined rates of sea-level rise and sedimentation influence coastal geomorphology (see "Physical Setting: Dynamic Geomorphology" section, page 8), and sea-level rise alters the distribution of salinities within the estuaries and, therefore, the position of the salinity gradient and ecotones.

Over decadal and centennial time scales, the high rate of sealevel rise relative to the rate of sedimentation will eventually cause an environment to become deeper. Intertidal flats may become subtidal; subtidal flats may deepen and experience lower ambient light levels and greater frequencies or intensities of hypoxia. With deepening comes a concomitant change in sedimentary character, with substrates becoming finer grained and more mud-rich. Oyster reefs become less productive with increasing subtidal depth and can effectively "drown" and disappear; such phenomena have been documented in Holocene sediment cores (Bratton *et al.*, 2003; Wohlpart *et al.*, 2007). Mangrove-forested islands can also drown when the rate of sea-level rise exceeds the rate of production (Ellison and Stoddart, 1991).

Shifts in salinity affect an organism's abilities to osmoregulate and can cause physiologic stress and mortality. Changes in the salinity gradient due to sea-level rise not only shift the biogeographic distribution of organisms, but may also place appropriate salinities in what is otherwise a less hospitable habitat due to other environmental conditions. For example, the incursion of higher salinity water within estuaries of the Ten Thousand Islands has placed the most productive waters for oyster growth and reproduction within the river channels, rather than the inner bays. River channels have much less accommodation space for oyster reef development than inner bays, and river channel substrates are generally too mobile to permit oyster settlement and survival (Savarese ane Volety, 2001; Savarese *et al.*, 2003).

### Altered Freshwater Inflow - Quantity and Timing

The alteration of freshwater inflow due to water management practices is perhaps the most serious and immediate pressure requiring attention along the SWFS. Freshwater is overdischarged into some estuaries (e.g., Faka Union Bay in the Ten Thousand Islands [US ACOE, 2004]; Caloosahatchee River in the Barrier Islands Province [Chamberlain and Doering, 1998]); the magnitude of freshwater releases can be extreme, causing freshets that can unduly stress faunas and floras (Doering et al., 2002; Barnes, 2005). In other estuaries, freshwater sheetflow is interrupted because of drainage canal networks that redirect freshwater to one bay. This phenomenon has been particularly devastating to the bays west of Faka Union Bay in the Ten Thousand Islands which, as a result, have anomalously high salinities (Savarese and Volety, 2001; Savarese et al., 2003; Tolley et al., 2005). The timing of freshwater delivery is also of importance. Freshets during times of spawning or larval recruitment can obviate an entire year's reproductive effort.

Increases in freshwater delivery to the estuary can also affect sedimentation rate. The suspended sediment load is

amplified when freshwater flow increases. If the suspended load becomes extreme, benthic communities can become smothered and mass mortality can occur.

### Channel Dredging - Altered Circulation and **Sediment Remobilization**

The dredging and maintenance of channels effectively reduces tidal friction, thereby allowing easier transport of marine and freshwater during tidal cycles and times of freshwater runoff (Bray, 2008). Consequently, channels further influence the quantity and timing of freshwater delivery, which can alter the distribution of salinities in the estuary. Swifter tidal flows are more competent and carry greater sediment loads. This may alter the deposition and erosion of sediments on inshore flats.

### **Increased Impervious Area**

An increase in the impervious area of a watershed effectively increases runoff and the delivery of freshwater to an estuary which, in turn, can increase the sediment load. Pervious surfaces, alternatively, promote groundwater recharge and reduce the volume of runoff (Arnold and Gibbons, 1996).

### Altered Freshwater Inflow - Nutrients

Freshwater can become enriched in nutrients by the excessive use of fertilizers within a watershed. The resulting principal effects can be numerous. Eutrophification can lead to algal blooms which may further result in decreased concentrations of dissolved oxygen, hypoxia, and anoxia events both in the water column and within the benthic pore waters, and a reduction in light transmission to the substrate (Heisler et al., 2008; Anderson et al., 2008).

### **Attributes We Can Measure**

The taxonomic diversity and abundance of species are appropriate measures for the monitoring of ecosystem services of subtidal sand and mud flats. Unfortunately, these are monitoring efforts that are rarely pursued.

#### **Subtidal Flats**

Changes in epifauna and infauna. Seasonal sampling of the infauna and epifauna, to reflect wet and dry season variability, of a collection of flats spanning an estuary's salinity gradient should be used to monitor the productivity of this habitat type over time as other studies have demonstrated that significant intra-annual variability can exist (Trueblood et al., 1994; Shen et al., 2006). A variety of benthic indices has been established whose effectiveness has been established (Borja et al., 2008). A biologist with expertise in invertebrate zoology and ecology and with a familiarity with the local fauna and field sampling methodology would be required.

Monitoring mass mortality events. The frequency and intensity of mass mortality events is symptomatic of more influential regional drivers of ecosystem change. Mass mortality is most often caused by hypoxia events, and these are most often related to harmful algal blooms. Mass mortality of epifauna is more readily observed; regular monitoring visits to a subtidal flat will reveal extensive dieoffs. Infaunal mass mortality is more fleeting, however. Nonetheless, by undertaking a life versus death assemblage comparison of infauna (Kidwell, 2007; Agobian, 2010), in association with the regular monitoring described above, events that devastate an infauna can be observed (no life assemblage present in an infaunal sample).

Monitoring algal blooms. The monitoring of harmful algal blooms and their geographic and temporal patterns should be a component of the management of all southwest Florida's estuaries. Practices for measuring this attribute are found among the other ICEM submodels.

#### **Intertidal Flats**

Changes in infauna. Procedures and expertise required to monitor the infauna on intertidal flats (i.e., epifauna on intertidally exposed flats is ephemeral) are identical to what is needed for subtidal flats.

### References

- Agobian, J.N. 2010. The impact of water management practices in the Caloosahatchee River: Mollusk assemblages as indicators of environmental change. Unpublished M.S. thesis, Florida Gulf Coast University, 92 pp.
- Alongi, D.M. 2008. Mangrove forests: Resilience, protection from tsunamis, and responses to global climate change. Estuarine, Coastal and Shelf Science, 76:1-13.
- Anderson, D.M., J.M. Burkholder, W.P. Cochlan, P.M. Glibert, C.J. Gobler, C.A. Heil, R.M. Kudela, M.L. Parsons, J.E.J. Rensel, D.W. Townsend, V.L. Trainer, and G.A. Vargo. 2008. Harmful algal blooms and eutrophication: Examining linkages from selected coastal regions of the United States. Harmful Algae, 8:39-53.
- Arnold, C.L., and C.J. Gibbons. 1996. Impervious surface coverage: The emergence of a key environmental indicator. Journal of the American Planning Association, 62(2):243-258.
- Baldwin, A., M. Egnotovich, M. Ford, and W. Platt. 2001. Regeneration in fringe mangrove forests damaged by Hurricane Andrew. Plant Ecology, 157:149-162.
- Barnes, R.S., P. Bradley, M. Calado, F. Demirayak, P. Doody, H. Granja, N. Hecker, R.E. Randall, C.J. Smit, A. Teixeira, J. Walmsley, D. Huggett, and K. Norris. 1997. Coastal habitats. In *Habitats for Birds in Europe: A Conservation Strategy for the Wider Environment*, G.M. Tucker and M.I. Evans (eds.). Cambridge, UK, Birdlife International (Birdlife Conservation Series No. 6), 93-123.
- Barnes, T. 2005. Caloosahatchee Estuary conceptual ecological model. Wetlands, 25(4):884-897.
- Borja, A., D. Dauer, R. Diaz, R.J. Llanso, I. Muxika, J.G. Rodriguez, and L. Schaffner. 2008. Assessing estuarine benthic quality conditions in Chesapeake Bay: A comparison of three indices. Ecological Indicators, 8(4):395-403.
- Bratton, J.F., S.M. Colman, E.R. Thieler, and R.R. Seal. 2003. Birth of the modern Chesapeake Bay estuary between 7.4 and 8.2 ka and implications for global sea-level rise. Geo-Marine Letters, 22:88-197.
- Bray, R.N. (ed.) 2008. *Environmental Aspects of Dredging*. Taylor and Francis, London, 380 pp.
- Bridgham, S.D., J.P. Megonigal, J.K. Keller, N.B. Bliss, and C. Trettin. 2006. The carbon balance of North American wetlands. Wetlands, 26(4):889-916.
- Brooks, R.A., S.S. Bell, C.N. Purdy, and K.J. Sulak. 2004. Literature synopsis of the benthic fauna resources in potential outer continental shelf sand mining areas. USGS Scientific Investigation Report 2004-5198.
- Brooks, R.A., C.N. Purdy, S.S. Bell, and K.L. Sulak. 2006. The benthic community of the eastern U.S. continental shelf: A literature synopsis of benthic faunal resources. Coastal Shelf Research, 26:804-818.
- Browder, J.A., P.J. Gleason, and D.R. Swift. 1991. Periphyton in the Everglades: Spatial variation, environmental correlates, and ecological implications. Proceedings, Everglades Symposium, Key Largo, Florida, S. Davis and J. Ogden (eds.).

- Chamberlain, R.H., and P.H. Doering. 1998. Preliminary estimate of optimum freshwater inflow to the Caloosahatchee Estuary: A resource-based approach. Proceedings, Charlotte Harbor Public Conference and Technical Symposium. Charlotte Harbor National Estuary Program, Florida.
- Culter, J.K. 1988. Evaluation of hardbottom and adjacent soft bottom macrofaunal communities in the vicinity of the Tampa Bay material ocean disposal site 4. U.S. Environmental Protection Agency, Contract No. 68-03-3319. Mote Marine Laboratory, Technical Report No. 125, 68 pp. and appendices.
- Davis, R.A. Jr., S.C. Knowles, and M.J. Bland. 1989. Role of hurricanes in the Holocene stratigraphy of estuaries: Examples from the Gulf coast of Florida. Journal of Sedimentary Petrology, 59(6):1052-1061.
- Davis, R.A., Jr., J. Klay, and P. Jewell. 1993. Sedimentology and stratigraphy of tidal sand ridges southwest Florida inner shelf. Journal of Sedimentary Petrology, 63(1):91-104.
- Dawes, C.J., S.S. Bell, R.A. Davis, Jr., E.D. McCoy, H.R. Mushinsky, and J.L. Simon. 1995. Initial effects of Hurricane Andrew on the shoreline habitats of southwestern Florida. Journal of Coastal Research, SI21:103-110.
- De Deckere, E.M.G.T., T.J. Tolhurst, and J.F.C. de Brouwer. 2001. Destabilization of cohesive intertidal sediments by infauna. Estuarine, Coastal and Shelf Science, 53(5):665-669.
- Dittman, S. 2002. Benthic fauna in tropical tidal flats: A comparative perspective. Wetlands Ecology and Management, 10(3):189-195.
- Doering, P.H., R.H. Chamberlain, and D.E. Haunert. 2002. Using submerged aquatic vegetation to establish minimum and maximum freshwater inflows to the Caloosahatchee Estuary. Estuaries, 25(6B):1343-1354.
- Donnelly, J.P., J. Butler, S. Roll, M. Wengren, and T. Webb, III. 2004. A backbarrier overwash record of intense storms from Brigantine, New Jersey. Marine Geology, 210(1-4):107-121.
- Ellison, J.C., and D.R. Stoddart. 1991. Mangrove ecosystem collapse during predicted sea-level rise: Holocene analogues and implications. Journal of Coastal Research, 7(1):151-165.
- Erftemeijer, P.L.A., and R.R. Lewis, III. 1999. Planting mangroves on intertidal mudflats: Habitat restoration or habitat conversion? Paper presented at the ECOTONE-VIII Seminar "Enhancing Coastal Ecosystem Restoration for the 21st Century," Ranong and Phuket, May 23-28, 1999.
- Erwin, R.M. 1996. Dependence of waterbirds and shorebirds on shallow-water habitats in the mid-Atlantic coastal region: An ecological profile and management recommendations. Estuaries, 19(2A):213-219.
- Heisler, J., P.M. Glibert, J.M. Burkholder, D.M. Anderson, W. Cochlan,
  W.C. Dennison, Q. Dortch, C.J. Gobler, C.A. Heil, E. Humphries, A.
  Lewitus, R. Magnien, H.G. Marshall, K. Sellner, D.A. Stockwell, D.K.
  Stoecker, and M. Suddleson. 2008. Eutrophication and harmful algal
  blooms: A scientific consensus. Harmful Algae, 8(1):3-13.
- Hooks, T.A., K.L. Heck, Jr., and R.J. Livingston. 1976. An inshore marine invertebrate community: Structure and habitat associations in the northeastern Gulf of Mexico. Bulletin of Marine Science, 26(1): 99-109.

- Howard, J.D., T.V. Mayou, and R.W. Heard. 1977. Biogenic sedimentary structures formed by rays. Journal of Sedimentary Research, 47: 339-346.
- Howe, A.J., J.F. Rodriquez, and P.M. Saco. 2009. Surface elevation and carbon sequestration in disturbed and undisturbed wetland soils of the Hunter Estuary, southeast Australia. Estuarine, Coastal and Shelf Science, 84(1):75-83.
- Kidwell, S.M. 2007. Discordance between living and death assemblages as evidence for anthropogenic ecological change. Proceedings of the National Academies of Sciences, 104(45):17,701-17,706.
- Lyons, W.G., and S.B. Collard. 1974. Benthic invertebrate communities of the eastern Gulf of Mexico. Proceedings, Marine Environmental Implications of Offshore Drilling in the Eastern Gulf of Mexico, January 31-February 2, 1974, St. Petersburg, FL. State University System of Florida Institute of Oceanography, 157-166.
- Merz, M.U.E. 1992. The biology of carbonate precipitation by cyanobacteria. Facies, 26(1):81-102.
- Ogden, J.C. 1994. A comparison of wading bird nesting colony dynamics (1931-1946 and 1974-1989) as an indication of ecosystem conditions in the southern Everglades. In Everglades: The Ecosystem and Its Restoration, S. Davis and J.C. Ogden (eds.). St. Lucie Press, Boca Raton, FL, 533-570.
- Oouchi, K., J. Yoshimura, H. Yoshimura, R. Mizuta, S. Kusunoki, and A. Noda. 2006. Tropical cyclone climatology in a global-warming climate as simulated in a 20 km-mesh global atmospheric model: Frequency and wind intensity analyses. Journal of the Meteorological Society of Japan, 84(2):259-276.
- Perlmutter, M.A. 1982. The recognition and reconstruction of storm sedimentation in the nearshore, southwest Florida. Ph.D. Dissertation, University of Miami, Miami, FL, 230 pp.
- Phillips, N.W., D.A. Gettleson, and K.D. Spring. 1990. Benthic biological studies of the Southwest Florida Shelf. American Zoologist, 30(1):65-75.
- Posey, M.H., T.D. Alphin, S. Banner, F. Vose, and W. Lindberg. 1998. Temporal variability, diversity, and guild structure of a benthic community in the northeastern Gulf of Mexico. Bulletin of Marine Science, 63:143-155.
- Quammen, M.L. 1984. Predation by shorebirds, fish, and crabs on invertebrates in intertidal mudflats: An experimental test. Ecology, 65(2):529-537.
- Reinson, G.E. 1979. Facies models 14: Barrier island systems. Geoscience Canada, 6(2):51-68.
- Rhoads, D.C., and J.W. Morse. 1971. Evolutionary and ecologic significance of oxygen-deficient marine basins. Lethaia, 4(4):413-428.
- Rhoads, D.C., and J.D. Germano. 1982. Characterization of organismsediment relations using sediment profile imaging: An efficient method for remote ecological monitoring of the seafloor (remote system). Marine Ecology Progress Series, 8:115-128.
- Rhoads, D.C., and J.W. Morse. 1971. Evolutionary and ecologic significance of oxygen-deficient marine basins. Lethaia, 4(4):413-428.

- Risi, J.A., H.R. Wanless, L.P. Tedesco, and S. Gelsanliter. 1995. Catastrophic sedimentation from Hurricane Andrew along the southwest Florida coast. Journal of Coastal Research, S1(21):83-102.
- Sanders, H. 1958. Benthic studies in Buzzards Bay. I. Animal-sediment relationships. Limnology and Oceanography, 3(3):245-258.
- Sanders, C.J., J.M. Smoak, A.S. Naidu, L.M. Sanders, and S.R. Patchineelam. 2010. Organic carbon burial in a mangrove forest, margin, and intertidal mud flat. Estuarine, Coastal and Shelf Science, 90(3):168-172.
- Savarese, M., and A. Volety. 2001. Oysters as indicators of ecosystem health: Determining the impacts of watershed alteration and implications for restoration. South Florida Water Management District, Technical Report, 105 pp.
- Savarese, M., A. Volety, and G. Tolley. 2003. Influence of watershed alteration on oyster health and oyster-reef habitat: Management implications for the Faka-Union and Estero bays. South Florida Water Management District, Technical Report, 49 pp. + 35 figures.
- Scholl, D.W. 1963. Sedimentation in modern coastal swamps, southwestern Florida. Bulletin of the American Association of Petroleum Geologists, 47(8):1581-1603.
- Shen, P.-P., H. Zhou, H.-Y. Lai, and J.-D. Gu. 2006. Benthic infaunal composition and distribution at an intertidal wetland mudflat. Water, Air, and Soil Pollution: Focus, 6(5-6):575-581.
- Smith, J.W., and J.V. Merriner. 1985. Food habits and feeding behavior of the cownose ray, Rhinoptera bonasus, in lower Chesapeake Bay. Estuaries, 8(3):305-310.
- Sussko, R.J. 1989. Sedimentology of the siliciclastic to carbonate transition on the southwest Florida inner shelf. M.S. Thesis, University of South Florida, Tampa, FL, 166 pp.
- Tanner, W.F., R.G. Evans, and C.W. Holmes. 1963. Low-energy coast near Cape Romano, Florida. Journal of Sedimentary Petrology, 33(3):713-722.
- Tolley, S.G., A.K. Volety, and M. Savarese. 2005. Influence of salinity on the habitat use of oyster reefs in three southwest Florida estuaries. Journal of Shellfish Research, 24(1):127-137.
- Trueblood, D.D., E.D. Gallagher, and D.M. Gould. 1994. Three stages of seasonal succession on the Savin Hill Cove mudflat, Boston Harbor. Limnology and Oceanography, 39(6):1440-1454.
- USACOE (U.S. Army Corps of Engineers). 2004. Comprehensive Everglades Restoration Plan: Picayune Strand Restoration [formally the South Golden Gate Estates Ecosystem Restoration]. Final Integrated Project Implementation Report and Environmental Impact Statement, 488 pp. + 764 pp. (appendices).
- Wang, P., and M.H. Horwitz. 2007. Erosional and depositional characteristics of regional overwash deposits caused by multiple hurricanes. Sedimentology, 54:545-564.
- Webster, P.J., G.J. Holland, J.A. Curry, and H.R. Chang. 2005. Changes in tropical cyclone number, duration, and intensity in a warming environment. Science, 309:1844-1846.
- Wohlpart, S.L., M. Savarese, and D. Surge. 2007. The development of estuarine systems in southwest Florida: A perspective from the late Holocene history of oyster reef development. Geological Society of America, Abstracts with Programs, 39(6):182.

# **Habitat: Submerged Aquatic Vegetation**

Patricia K.Goodman Florida Gulf Coast University

### In a nutshell

· Summary statements go here.

#### Attributes that people care about Lots and large Protect from Critical habitat for Natural filter / variety of fish erosion and storms protected species nutrient regulation Attributes we measure Plant mor-Density Max Area **Species** phology depth covered compos. **Nursery Nutrient** habitat Reprod., uptake growth and survival Salinity Plankton, and turbidity thresholds Fish and Water Quality F.W. – nutrient Submodel loads Contaminant C.C - storms spills F.W. timing-Stormwater Dredging - sed-F.W. quantity runoff iment remobile salinity change

Submerged aquatic vegetation submodel diagram for the Southwest Florida Shelf.

# **Habitat: Oyster Reefs**

### Aswani K. Volety Florida Gulf Coast University

#### In a nutshell:

- · Oyster reefs provide a habitat for over 300 species, including fish and invertebrates, and play a major role in improving water quality and clarity via their filtration capacity, thereby removing phytoplankton, detritus, contaminants, and bacteria.
- · People value oyster reefs as a place to find a large number and variety of fish. Oyster reefs stabilize sediments, protect against boat wakes, and provide a critical habitat for larval stages of fish and crustaceans. They also play a role as sentinels in contaminant monitoring.
- · The damage to reefs from overharvesting, dredging, sedimentation, and altered freshwater inflows into the estuarine system can lead to a complete loss of oyster reefs in heavily-affected areas.
- Watershed alteration resulting from increasing human development and changes in salinity and contaminants has been implicated in the loss of oyster reefs in many areas of the world, including southwest Florida.

Eastern oysters, Crassostrea virginica, are natural components of estuaries along the eastern seaboard of the U.S., as well as the estuaries in the Gulf of Mexico, and were once abundant in the estuaries of southwest and southeast Florida (RECOVER, 2007). In the Caloosahatchee, Loxahatchee, Lake Worth, and St. Lucie estuaries (northern estuaries of the Everglades), oysters have been identified as a valued ecosystem component (Chamberlain and Doering, 1998a,b). The eastern oyster once supported a Native American subsistence fishery prior to and during early European colonization of North America (Quitmyer and Massaro, 1999) and today continues to be an important economic and ecological resource to coastal inhabitants (Ingle and Smith, 1949; Coen et al., 1999; Gutierrez et al., 2003). Along the southwest Florida coast, oysters exist within the estuarine and coastal areas as extensive reefs or isolated clusters or are attached to prop roots of red mangroves, often extending out at the base of mangroves (Figure 1).

The historical coastal complex of South Florida was distinctly estuarine with freshwater discharging through natural channels, as sheet flow across coastal wetlands and ground water flow, as general pore seepage, and as individual artesian springs emerging from karst pipes. As a result, conditions were favorable for the oyster to flourish and build small to extensive oyster banks and bars. In a few areas on the southwest coast, new oyster growths have shifted further inland along channels and interior bays. Oysters have an even greater temporal and spatial impact to south and southwest Florida because of the sedimentation associated with their reef development. Oyster reef development occurred along the southwest Florida coast over the last 3500 years, with reef development having a significant impact on coastal geomorphology. As reefs become emergent at low tide, they become the centers for red mangrove propagule settlement, and reefs transform into mangrove-forested islands. These islands entrap freshwater and predispose the



Figure 1. Oyster reefs beds in the Southwest Florida Shelf ecosystem.

region to estuarine conditions (Parkinson, 1989; Wohlpart, 2007). In the present day, oyster reefs are extensive along the Charlotte Harbor to the Ten Thousand Islands, with reef development decreasing southeast of Chatam River towards Everglades National Park (Savarese *et al.*, 2004; Volety *et al.*, 2009). In estuaries north of Lostman's and Broad rivers, oysters are also found on the prop-roots of red mangroves fringing the inner bays. In most of the estuaries, oyster reef coverage ranges between 5-20 acres (Volety and Savarese, 2001; Savarese *et al.*, 2004; Volety *et al.*, 2009).

# **Ecological Role of Oyster Reefs**

### **Secondary Habitat and Trophic Transfer**

Oysters provide habitat for other estuarine species that have significant recreational and commercial value. Grabowski and Peterson (2007) estimated that an acre of oyster reef sanctuary will result in ~\$40,000 in additional value of commercial finfish and crustacean fisheries. Oysters are also ecologically important: they improve water quality by filtering particles from the water and serve as prey and habitat for many other animals (Coen *et al.*, 1999). For

example, oyster reefs have been identified as essential fish habitat for resident and transient species (Breitburg, 1999; Coen *et al.*, 1999). Wells (1961) collected 303 different species that utilized oyster reefs and segregating species that used the reef primarily as shelter from those that depend on the reef for food. These organisms are then consumed by finfish and crustacean species that may be recreationally or commercially valuable (Grabowski *et al.*, 2005; Grabowski and Peterson, 2007).

Harding and Mann (2001) found that transient generalist fishes do not rely exclusively on oyster reef habitats; therefore, it may not be appropriate to identify oyster reefs as essential fish habitat for these opportunistic fishes. According to the Magnuson-Stevens Fishery Conservation and Management Act, essential fish habitat is defined as "those waters and substrate necessary to fish for spawning, breeding, feeding, or growth to maturity" and fish is defined as "finfish, mollusks, crustaceans, and all other forms of marine animal and plant life other than marine mammals and birds" (USDOC, 1997). In general, oyster reefs provide habitat and shelter for many estuarine species (Zimmerman *et al.*, 1989; Myers and Ewel, 1990; Breitburg, 1999), especially during periods of hypoxia (Lenihan *et al.*, 2001). Harding and Mann (2001)

suggested that oyster reefs may provide a higher diversity and availability of food or a greater amount of higher quality food compared to other habitats. Oyster reefs restored on mudflats have higher juvenile fish abundances compared to reefs restored in vegetated areas that could potentially cause an increase in fish productivity in an estuary (Grabowski et al., 2005). The reefs can also be called essential fish habitat for oysters themselves, especially when reef height and quality and quantity of interstitial spaces for recruiting oysters are considered (Coen et al., 1999). Both of these characteristics increase the recruitment, growth, and survival of oysters on reefs (Coen et al., 1999).

Several species of fishes have been identified as oyster reef residents and include the naked goby (Gobiosoma bosc), Florida blenny (Chasmodes saburrae), striped blenny (Chasmodes bosquianus), feather blenny (Hypsoblennius hentz), skilletfish (Gobiesox strumosus), gulf toadfish (Opsanus beta), and oyster toadfish (Opsanus tau) (Zimmerman et al., 1989; Wenner et al., 1996; Breitburg, 1999; Coen et al., 1999; Lenihan et al., 2001; Tolley and Volety, 2005; Tolley et al., 2006). These fishes use the oyster reef as a spawning and feeding habitat and as shelter from predators. Resident oyster reef fishes typically feed on benthic invertebrates such as amphipods, mud crabs, and grass shrimp but can also prey on benthic fishes (Breitburg, 1999; Lenihan et al., 2001). The naked goby, striped blenny, and skilletfish attach their eggs to the insides of recently dead, clean, articulated oyster shells, and the oyster toadfish attaches its eggs to the underside of consolidated oyster shells (Breitburg, 1999; Coen et al., 1999). Resident reef fishes have been observed to swim quickly into the shell matrix of the oyster reef in the presence of a predatory fish or due to the sudden movement of a diver instead of swimming along the substrate surface or up into the water column (Coen et al., 1999).

Many transient fish species have been found on oyster reefs, and several are recreationally or commercially valuable, including Atlantic menhaden (Brevoortia tyrannus), tautog (Tautoga onitis), striped bass (Morone saxatilis), and Spanish mackerel (Scomberomorus maculatus) (Breitburg, 1999; Harding and Mann, 2001; Lenihan et al., 2001). Atlantic croaker (Micropogonias undulatus), Atlantic menhaden, bluefish (Pomatomus saltatrix), and striped bass are all found in greater abundances near oyster reefs compared to habitats such as sand bars (Harding and Mann, 2001). Many transient species, including speckled seatrout (Cynoscion nebulosus), weakfish (Cynoscion regalis), southern flounder (Paralichthys lethostigma), and Spanish mackerel have been found to eat reef resident fish species (Lenihan et al., 2001). Striped bass frequent reefs to feed on the benthic fishes (e.g., naked gobies) and crabs found in and around dead and live oysters (Breitburg, 1999; Harding and Mann, 2001). Juvenile striped bass also feed on naked goby larvae, one of the most abundant fish larvae in Chesapeake Bay tributaries during the summer (Breitburg, 1999). Other species of fish that feed on benthic invertebrates found on oyster reefs include spot (Leiostomus xanthurus) and black drum (Pogonias cromis) (Breitburg, 1999).

Fish are not the only species that utilize oyster reefs as habitat. Several species of decapod crustaceans are found on oyster reefs: Petrolisthes armatus, Panopeus spp., Eurypanopeus depressus, Menippe mercenaria, Alpheus heterochaelis, and Palaemonetes pugio (Zimmerman et al., 1989; Wenner et al., 1996; Coen et al., 1999; Luckenbach et al., 2005; Tolley and Volety, 2005; Tolley et al., 2005, 2006). The xanthid crab (Panopeus herbstii) is a predator of the eastern oyster and is generally found along the boundaries of oyster reefs (McDermott, 1960; McDonald, 1982). In contrast, the flatback mud crab (E. depressus) is an omnivore that uses the narrow spaces between dead shells and living oysters as shelter from predation and to avoid dessication (Grant and McDonald, 1979; McDonald, 1982). The porcelain crab (P. armatus) is also abundant in oyster clusters and among dead articulated shells, reaching up into the water column perched atop oyster clusters to filter feed (Caine, 1975; Tolley and Volety, 2005). Penaeid and caridean shrimp such as grass shrimp (Palaemonetes sp.) are also frequently found on oyster reefs and serve as an important trophic link in both detrital and higher food webs (Coen et al., 1999). Grass shrimp also probably use the reef to avoid predators (Posey et al., 1999). In addition, many organisms use the oyster reef in varying ways. Benthic reef invertebrates, such as amphipods, are food for crabs and shrimp that then are eaten by resident and transient fish species. The oyster reef is also used as shelter by species such as resident mud crabs and grass shrimp that use the spaces in and around oysters to avoid predation.

In a comprehensive study, using carbon and nitrogen isotopes, Abeels (2010) examined the trophic transfer from the water column to various organisms in an oyster reef ecosystem. The organic matter sources, amphipods, and

worms are at the lowest level and are consumed by oysters, resident crabs, shrimp, and fishes. The oysters, crabs, and shrimp are then consumed by other resident crabs and fish species. Transient fish species such as Lutjanus spp. come to the reef to feed on the resident crab, shrimp, and fish species. In a separate study, Wasno et al. (2009) investigated the trophic transfer from within the oyster reef community to 12 species of predatory fish. While the species of fish varied with season, the diet of fish caught during the wet and dry seasons did not differ significantly. Prey species belonging to the decapod crustaceans (Eurypanopeus depressus, Panopeus spp., and Xanthidae spp.) that are almost exclusive to oyster reefs occurred in the majority of stomachs and contributed to >43 percent of the relative importance index. Combined, results from both of these studies illustrate the importance of oyster reefs not only in oyster reefs serving as a habitat, but also in trophic transfer and secondary production.

#### **Filtration**

Oysters filter tremendous amounts of water while feeding (Newell, 1988). By filtering water column particulates, nutrients, sediment, and phytoplankton, oyster reefs increase light penetration to deeper layers, thus promoting the growth of SAV and, via denitrification, reduce anthropogenic nitrogen and minimize impacts of eutrophication (Grabowski and Peterson, 2007; Newell, 2004; Newell et al., 2002). For example, the decline in oyster populations in the estuaries along the eastern seaboard has coincided with increases in nutrient loading and a decrease in water quality (Paerl et al., 1998). This has resulted in ecosystem perturbations such as hypoxia and food webs dominated by microbes, phytoplankton, and nuisance pelagic species such as jellyfish (Breitberg, 1992; Jackson et al., 2001; Lenihan and Peterson, 1998; Paerl et al., 1998; Ulanowicz and Tuttle, 1992). Experiments have also indicated that oysters, through their filtration, increased light penetration by consuming algal production and increasing microphytobenthos (Dame et al., 1989; Porter et al., 2004). Field studies have demonstrated that oysters in North Carolina decreased chlorphyll-a levels in the water column by 10-25 percent and fecal coliform bacteria by 45 percent (Cressman et al., 2003). Increased nutrient loading and/or turbidity is extremely detrimental to SAV habitats. For example, nitrogen loading of 30 Kg N ha<sup>-1</sup> yr<sup>-1</sup> resulted in a decrease of 80-96 percent loss in

SAV coverage in Waquoit Bay, Massachusetts. A 20 percent reduction in seagrass coverage in Chesapeake Bay resulted in an annual loss of \$1-4 million of fishery value annually (Kahn and Kemp, 1985). In addition, a study by National Research Council (2004) estimated that a 20 percent improvement in water quality along the western shore of Maryland was worth \$188 million for shore beach users, \$26 million for recreational boaters, and \$8 million for striped bass fishermen.

### Mitigation of Wave Activity and Carbon Sequestration

In addition to providing habitat and secondary production, oyster reefs, with their calcareous shells and three-dimensional structure, also attenuate wave action and reduce erosion, thereby protecting other valuable habitats such as mangroves, sea grasses, and marshes in the estuarine environment (Henderson and O'Neil, 2003; Meyer et al., 1997). Oyster reefs also promote sedimentation and, therefore, benefits the growth of SAVs. Additionally, oysters also sequester CO. from the water column via formation of calcium carbonate shells and, thus, potentially reduce the concentration of greenhouse gases (Peterson and Lipcius, 2003).

#### **Environmental Sentinels**

Sedentary, benthic filter-feeding organisms, such as oysters, clams, and mussels, given their enormous filtration capacity, are particularly effective in taking up hydrocarbons via filtration and ingestion and are, therefore, susceptible to the negative effects of these contaminants. For this reason, bivalve mollusks, such as oysters and mussels, are used worldwide as sentinel organisms in coastal environments to examine trends of contaminant levels, as well as ecological impairment (NOAA Status and Trends Program; O'Connor and Laurenstein, 2006).

## **Attributes People Care About**

Oyster reefs in the SWFS support attributes of the marine environment that people care about. These attributes are directly related to ecosystem services provided by the southwest Florida coastal and marine ecosystem:

- Diverse fish, crustaceans, and other invertebrate populations
- Coastal erosion and boat wake mitigation
- Critical nursery and food habitat for recreationally- and commercially-important species
- Natural filter for phytoplankton, detritus, bacteria, and contaminants, resulting in enhanced water clarity and increased water quality
- Carbon sequestration

# Diverse Fish, Crustaceans, and Other Invertebrate Populations

Oyster reefs are important locations for recreational fisherman in southwest Florida. For example, a recent study

by Wasno *et al.* (2009) showed that fish such as sheepshead, snook, redfish, catfish, snapper, etc., obtain 43 percent of their diet (relative importance index) from four crustacean species that only live within an oyster reef. Live oyster reefs have higher diversity and species richness compared to reefs with dead oysters or no oysters (Tolley and Volety, 2005) and harbor a tremendous diversity of organisms (Grabowski and Peterson, 2007; Wells, 1961). Oyster reefs and adjoining seagrass beds and/or mangrove areas are commonly targeted by recreational fishermen and fishing guides in southwest Florida.

### **Coastal Erosion and Protection Against Boat Wakes**

By reducing wave height, current velocities, and sediment resuspension, oyster reefs protect sea grasses and mangroves from erosion, saving these valued ecosystem communities.

#### Attributes that people care about Lots and large Protect from Critical habitat for Natural filter / variety of fish erosion and storms protected species nutrient regulation Attributes we measure Habitat Reef Density & Condition Larval/ use structure cover index spat #'s **Filtration** Reprod. Sedimentation growth and surviva Predation **Feeding** Plankton (inc Red tides habitat Salinity Fish and Water Column Shellfish Submodel Contaminant C.C - storms spills F.W. timing-F.W. – nutrient Stormwater Dredging - sed-F.W. quantity salinity change iment remobile

Oyster reef submodel diagram for the Southwest Florida Shelf.

The reduction in turbidity, sedimentation, and erosion not only aids the ecology, but also has economic benefit derived from these habitats. Similar to sea grasses, oyster reefs are self perpetuating and require little or no time or expense in maintaining them.

#### **Natural Filtration**

The biggest and most important benefit of oyster reefs to an ecosystem is their tremendous filtration capacity. According to Newell (1988), individual oysters filter 4-40 L/h. This filtration removes detritus, phytoplankton, contaminants, and bacteria, resulting in greater light penetration, thus promoting the growth of seagrasses and benthic microalgae. Sequestration of nitrogen via removal of organic matter from the water column also decreases impacts of eutrophication and promotes denitrification.

### **Carbon Sequestration**

Oysters secrete calcium carbonate shells from seawater, thereby removing  $\mathrm{CO}_2$  from the water column (and thus atmosphere) and contributing to a reduction in greenhouse gases. The shells are insoluble and, thus, form a carbon sink in the coastal and estuarine realms.

### **Attributes We Can Measure**

Given the ecological and economic benefits of oyster reefs, monitoring of oyster reefs by various local, state, and federal agencies has been in place for many years. In southwest Florida, a monitoring program to support the Comprehensive Everglades Restoration Plan (CERP) includes monitoring of oyster responses (RECOVER, 2007). Typical oyster responses that are measured include:

- Spatial extent
- Living density
- Larval recruitment
- Growth and survival of juvenile oysters
- Intensity and prevalence of diseases
- Reproductive condition

### **Spatial Extent**

Along the southwest Florida estuaries and coast, the distribution and coverage of oyster reefs is influenced by salinity, substrate and food availability, larval recruitment, as well as the timing and duration of freshwater inflows into the estuaries (Volety, 2008; Volety *et al.*, 2009). Recent decades have witnessed declining oyster populations throughout the world. For example, Beck *et al.* (2011) estimated that oyster reefs are at less than 10 percent of their prior abundance and that ~85 percent of oyster reefs have been lost globally. Such decreases have coincided with decreases in water quality and clarity (Newell *et al.*, 1988). Some of the main reasons for declines in oyster reef abundance and distribution include diseases (Burreson and Ragone-Calvo, 1996; Soniat, 1996; Volety *et al.*, 2000), overharvesting, dredging, altered watershed, and salinity (Volety *et al.*, 2009).

### **Living Density**

The density of living oysters varies between estuaries (100-4000+ oysters/square meter). Live oyster density, an indirect measure of reef productivity, also varies considerably along an estuarine salinity gradient and in response to various stressors that affect oyster growth and survival. Patterns attributable to human alterations in freshwater flow were detected previously in the Blackwater and Faka Union estuaries in the Ten Thousand Islands (Volety and Savarese, 2001; Volety, 2007). Similarly, oyster-living density varies with yearly freshwater inflows in the Caloosahatchee Estuary (Volety et al., 2010). Since salinity has profound influence on spat recruitment, predation, survival, and fecundity (Volety et al., 2009, 2010), differences in the living density of oysters between estuaries is not surprising. In addition to salinity, depending on the amount of freshwater that flows into the estuaries due to regulatory freshwater releases and/ or watershed runoff, this may result in physical flushing of larvae to downstream locations, where substrate may be limited. For this reason, for relatively unaltered estuaries, the focus of oyster reef development occurs at mid-estuary, where salinity and food conditions tend to be favorable for oysters (Volety and Savarese, 2001; Savarese and Volety, 2008; Volety et al., 2010).

#### **Larval Recruitment**

Oyster spat recruitment is typically monitored using old adult oyster shells strung together by a weighted galvanized wire or settling plates made of calcium carbonate cement and deployed at a sampling location. Oyster spat settlement is monitored monthly by counting the number of spat settled on the underside of strung shells (or plate), and spat settlement is expressed as the number of spat settled per oyster shell per month. Oysters reproduce during late spring-early fall in southwest Florida, and monitoring of spat recruitment is typically conducted between the months of May and October in southwest Florida estuaries (Volety, 2008; Volety et al., 2009; Volety et al., 2010). Since oyster reproduction and spat recruitment are influenced by salinity, temperature, food availability, and substrate quality, any environmental perturbations will negatively impact spat recruitment and survival and, hence, next year's class of oysters, resulting in poor living density of oyster during subsequent years.

### **Growth and Survival of Juvenile Oysters**

Juvenile oysters grow at a faster rate than adult oysters and, thus, make excellent indicators to measure the role of water quality on the survival and growth of oysters (Volety et al., 2010). Juvenile survival and growth is influenced by salinity, temperature, food quality and quantity, predators, and dissolved oxygen (Shumway, 1996). Higher salinities typically attract more predators and disease and, thus, oysters are more susceptible to predation and mortality (White and Wilson, 1996). To discriminate between growth and survival of juvenile oysters due to water quality and/or predation, juvenile oysters are deployed in open and closed bags and their survival and growth monitored (Volety et al., 2010). The responses of juvenile oysters placed in closed wire-mesh bags indicate growth and/or mortality due to water quality; responses of oysters in open cages denote growth and/or mortality due to predation and water quality, thus giving us an estimation of the role of predation in these estuaries. These results are extremely useful in modeling or estimating oyster populations at various salinity and inflow regimes. This method was successfully employed by Volety et al. (2003) in the Caloosahatchee River and estuary and by Volety and Savarese (2001) in the Ten Thousand Islands. Adult oysters normally occur at salinities between 10 and 30‰, but they tolerate salinities of ~2 to 40‰ (Gunter and Geyer, 1955). Occasional, short pulses of freshwater inflow can greatly benefit oyster populations by reducing predator (e.g., oyster drill, whelk) and parasite (e.g., *Perkinsus marinus*) impacts (Owen, 1953), but excessive freshwater inflow may kill entire populations of oysters (Gunter, 1953; Schlesselman, 1955; MacKenzie, 1977; Volety *et al.*, 2003; Volety *et al.*, 2010; Bergquist *et al.*, 2006). Therefore, controlled freshwater releases could be used in adaptive management to mitigate disease and predation pressure on oysters.

### **Intensity and Prevalence of Disease**

For nearly 50 years, eastern oyster populations along the east and Gulf coasts of the United States have been ravaged by the highly pathogenic protozoan parasite, Perkinsus marinus (aka Dermo; Mackin, 1962; Andrews and Hewatt, 1957; Andrews, 1988; Burreson and Ragone-Calvo, 1996; Soniat, 1996). Higher salinities and temperatures significantly enhance P. marinus infections in oysters (Andrews, 1988; Burreson and Ragone-Calvo, 1996; Chu and Volety, 1997; Soniat, 1996; Volety et al., 2003, 2009). The presence and intensity of the disease organism is typically assayed using Ray's fluid thioglycollate medium technique (Ray, 1954; Volety et al., 2000; Volety et al., 2003, 2009). Samples of gill and digestive diverticulum are incubated in the medium for four to five days. P. marinus meronts enlarge in the medium and stain blue-black with Lugol's iodine, allowing for visual identification under a microscope. Prevalence of infection is calculated as the percentage of infected oysters (Mackin, 1962). The intensity of infection is recorded using a modified Mackin scale (Mackin, 1962) in which 0 = no infection, 1 = light, 2 = light-moderate, 3 = moderate, 4 = moderate-heavy, and 5 = heavy.

Temperature and salinity profoundly influence the disease susceptibility of oysters, with higher temperatures and salinities resulting in a higher prevalence and intensity of *P. marinus* infections (Chu and Volety, 1997; Soniat, 1996; La Peyre *et al.*, 2003; Volety, 2008; Volety *et al.*, 2009). This trend has been confirmed in other southwest Florida estuaries, including those in the Ten Thousand Islands (Volety and Savarese, 2001; Savarese and Volety, 2008).

Oysters with infections above moderate levels quickly die out if temperatures and salinities remain high. Given that >80 percent of infected oysters can encounter mortality (Andrews, 1988), the impact of salinity on the survival of adult oysters cannot be underestimated. During warmer months (summer-fall), southwest Florida estuaries experience heavy rainfall and watershed runoff, as well as regulatory freshwater releases that depress salinities. During winter, when temperatures are cooler, there is little or no rainfall or watershed runoff, resulting in high salinities and, at times, hypersaline conditions within the estuary. The antagonistic effects of high temperature/low salinity (summer), and low temperature/high salinity (winter) keeps disease in check at low to moderate levels; however, in the absence of freshwater releases during winter, salinities become high and oysters are prone to disease, as well as predation. Similarly, if high volumes of freshwater are released, especially for extended periods (>1-2 weeks), salinities tend to be depressed, resulting not only in mitigation of the parasite and predators, but also in increased mortality of larval, juvenile, and adult oysters.

### **Reproductive Condition**

The reproductive condition is used to estimate fecundity or the potential of oysters to engage in normal reproductive activity (or lack thereof). Histological analysis is typically used to examine gonadal state and reproductive potential of oysters and gametogenic stage identified under a microscope according to Fisher et al. (1996) and the International Mussel Watch Program (1980). Gonadal portions of the sections were examined by light microscopy to determine gender and gonadal condition. This method has been previously used successfully to identify reproductive patterns of oysters in southwest Florida estuaries (Volety and Savarese, 2001; Volety et al., 2003) and to recommend alteration of inflow patterns to ensure survival of oyster spat during the reproductive season.

It appears that oysters in the Caloosahatchee Estuary continuously spawn from April to October, a result corroborated by changes in the condition index and spat recruitment at various sampling locations (Volety et al., 2010). This trend contrasts with that of oysters from the northeastern United States (Shumway, 1996) and Chesapeake Bay (Southworth et al., 2005), where reproduction of oysters is limited to a few months in the

summer (August-September). This reproductive trend of oysters in southwest Florida estuaries has significant management implications. For example, minimizing large freshwater releases during summer-fall, when oysters are spawning in the estuary, would result in favorable salinity conditions and larval retention within the estuary, resulting in higher recruitment and possibly higher adult densities in subsequent months. Due to high freshwater flows during summer months, larvae are flushed to downstream locations where substrate may not be available. High spat recruitment at downstream locations due to flushing activity may not be beneficial to the system as a whole, as higher salinity conditions at these locations attract predators and diseases (Shumway, 1996; White and Wilson, 1996; Volety, 2007; Volety et al., 2009), resulting in mortality. Decreasing the duration and magnitude of high flows during summer (wet) and releasing base flows during winter (dry) will minimize extreme salinity fluctuations that are detrimental to oysters.

### **Drivers of Change in Oyster Reefs**

Pressures are the direct cause of change in the ecosystem. The source of pressures affecting oyster reefs beds in the SWFS area, on a local scale, include coastal development and freshwater inflows into the estuaries due to regulatory releases and/or watershed runoff, increased sedimentation, input of excessive nutrients, and contaminants. On a more regional or global scale, pressures result from regional inputs of nutrients, which contribute to a general increase in nutrient concentrations in the coastal ocean, climate change, and the effects of rising carbon dioxide concentrations on ocean water chemistry. These pressures have a tremendous impact on the development of oyster larvae and the formation/dissolution of calcium carbonate shell under low acidic conditions.

### **Coastal Development**

Local-scale alterations in the watershed from coastal/ watershed development results in run-off of nutrient- and contaminant-laden sediment into rivers and estuaries. This contributes to the development of macroalgae and harmful algal blooms. Blooms smother the oyster beds and deplete oxygen when they decompose and negatively impact oysters and their early life stages with biotoxin production (Leverone et al., 2006, 2007). Contaminants also negatively impact oysters by increasing disease susceptibility and survival (Chu and Hale, 1994). Dredging and filling of coastal areas for navigation and utilization of shell in construction also depletes suitable substrate and negatively affects oyster reef development.

### **Climate Change and Sea-Level Rise**

Carbon dioxide levels in the atmosphere have been rising since the beginning of the Industrial Revolution. Present day atmospheric CO2 concentrations of 385 ppm represent a nearly 30 percent increase over pre-industrial values, with concentrations forecast to surpass 700 ppm by the end of the century (IPCC, 2007). These increases in CO<sub>2</sub> concentrations are believed to cause increases in atmospheric and oceanic temperatures, changes in the carbonate chemistry of seawater and widespread melting of snow and ice, and rising sea levels (IPCC, 2007). Recent studies have shown that the CO, trends anticipated by the IPCC (2007) study can have significant impacts on the calcification rates and physiology of planktonic and benthic organisms, including shellfish (Fabry et al., 2008). In fact, the impact of acidic waters on bivalves has been investigated since the 1940s (Loosanoff and Tommers, 1947). More recently, reduced CO<sub>2</sub> levels have been shown to decrease calcification (Gazeau et al., 2007; Kurihara et al., 2009; Miller et al., 2009), reduce shell growth (Berge et al., 2006; Michaelidis et al., 2005), and increase mortality (Talmage and Gobler, 2009) in different species and life stages of marine bivalves.

### **Mechanisms of Change in Oyster Reefs**

The principal threats to oyster reefs in the SWFS mostly occur through four pathways: watershed development and input of nutrients and contaminants; freshwater runoff from the watershed and regulatory freshwater releases; increased sedimentation; and dredging and removal of substrate required for larval settlement and reef growth.

## **Oyster Reef Status and Trends**

Anecdotal evidence, as well as archived photographic evidence, suggests that the coverage of oyster reefs in southwest Florida has drastically decreased. Current coverage of oyster reefs in the Caloosahatchee Estuary-Ten Thousand

Islands is about 0.1-1 percent of the accommodation space (as defined by the area where salinity is favorable for oyster growth). Healthy estuaries along the Gulf of Mexico have oyster reef coverage of about 1-5 percent accommodation space (RECOVER, 2009; Volety et al., unpublished results). The situation along the southwest Florida coast follows a general decline in oysters worldwide. Oyster reefs are at less than 10 percent of their prior abundance in most bays and ecoregions. It has been estimated that there is an 85 percent loss of oyster reef ecosystems globally (Beck et al., 2011). Most of the loss is due to timing, duration, and quantity of freshwater inflows into the estuaries, as well as increased sedimentation and contaminants resulting from watershed runoff. With a reduction and redirection of freshwater Everglades discharge (along with many other changes to the coastal wetlands), many of these historical oyster bars and banks have been lost.

# **Topics of Scientific Debate and Uncertainty**

While the relationship between salinity and P. marinus prevalence and intensity has been well established through laboratory (Chu and Volety, 1997; La Peyre et al., 2003) and field studies (Burreson and Ragone-Calvo, 1996; Soniat, 1996), the importance of duration, frequency, and magnitude of freshwater inflows into estuaries and how they influence P. marinus infections is not clear. In addition, the role of freshwater inflows on the early life stages of oysters is unclear and is necessary for managing freshwater inflows into southwest Florida estuaries. While it has been shown that contaminants affect immune responses (Anderson, 1993; Pipe and Coles, 1995), energy reserves (Capuzzo, 1996), and exacerbates *P. marinus* infections in oysters (Chu and Hale, 1994; Anderson et al., 1996), their effects on the early life stages and, especially, on the F-2 generation is unclear. Similarly, the effects of harmful algal blooms on the survival and metamorphosis of early life stages of oysters and long-term reproductive impacts on oysters are unclear. Recent studies investigating the effect of elevated CO, levels under scenarios of predicted global climate change have yielded contrasting results depending on the species examined. Little or no information exists on the effects of elevated CO<sub>2</sub> levels in seawater, and how it may impact growth and survival of larval oysters is unclear.

### References

- Abeels, H.A. 2010. Trophic transfer and habitat use of oyster *Crassostrea virginica* reefs in southwest Florida using stable isotope anaylsis. Masters' Thesis, Florida Gulf Coast University, Fort Myers, FL, 77 pp.
- Anderson, R.S. 1993. Modulation of nonspecific immunity by environmental stressors. In *Pathobiology of Marine and Estuarine Organisms*, J.A. Couch and J.W. Fournie (eds.). CRC Press, London, 482-510.
- Anderson, R.S., M.A. Unger, and E.M. Burreson. 1996. Enhancement of *Perkinsus marinus* disease progression in TBT exposed oysters (*Crassostrea virginica*). Marine Environmental Research, 42:177-180.
- Andrews, J.D. 1988. Epizootiology of the disease caused by oyster pathogen, *Perkinsus marinus*, and its effects on the oyster industry. American Fisheries Society Special Publication, 18:47-63.
- Andrews J.D., and W.G. Hewatt. 1957. Oyster mortality studies in Virginia, II. The fungus disease caused by *Dermocystidium marinum* in oysters in Chesapeake Bay. Ecological Monographs, 27:1-26.
- Beck, M.W., R.D. Brumbaugh, L. Airoldi, A. Carranza, L.D. Cien, C. Crawford, O. Defeo, G.J. Edgar, B. Hancock, M.C. Kay, H.S. Lenihan, M.W. Luckenbach, C.A. Toropova, G. Zhang, and X. Guo. 2011. Oyster reefs at risk and recommendations for conservation, restoration, and management. BioScience, 61(2):107-116.
- Berge, J.A., B. Bjerkeng, O. Pettersen, M.T. Schaanning, and S. Oxnevad. 2006. Effects of increased seawater concentrations of CO2 on growth of the bivalve *Mytilus edulis L*. Chemosphere, 62(4):681-687.
- Bergquist, D.C., J.A. Hale, P. Baker, and S.M. Baker. 2006. Development of ecosystem indicators for the Suwannee River estuary: Oyster reef habitat quality along a salinity gradient. Estuaries and Coasts, 29:353-360.
- Breitberg, D.L. 1992. Episodic hypoxia in Chesapeake Bay: Interacting effects of recruitment, behavior, and physical disturbance. Ecological Monographs, 59:329-364.
- Breitburg, D.L. 1999. Are three-dimensional structure and healthy oyster populations the key to an ecologically interesting and important fish community? In *Oyster Reef Habitat Restoration: A Synopsis and Synthesis of Approaches*, M.W. Luckenbach, R. Mann, and J.A. Wesson (eds.). Virginia Institute of Marine Science Press, Gloucester Point, VA, 239-250.
- Burreson, E.M., and L.M. Ragone-Calvo. 1996. Epizootiology of *Perkinsus marinus* disease of oysters in Chesapeake Bay with emphasis on data since 1985. Journal of Shellfish Research, 15:17-34.
- Caine, E.A. 1975. Feeding and masticatory structures of selected Anomura (Crustacea). Journal of Experimental Marine Biology and Ecology, 18:277-301.
- Capuzzo, J.M. 1996. The bioaccumulation and biological effects of lipophilic organic contaminants. In *The Eastern Oyster: Crassostrea Virginica*, V.S. Kennedy, R.I.E. Newell, and A.F. Eble (eds). Maryland Sea Grant College Publ., College Park, MD, 539-557.

- Chamberlain, R.H., and P.H. Doering. 1998a. Freshwater inflow to the Caloosahatchee Estuary and the resource-based method for evaluation. Proceedings, Charlotte Harbor Public Conference and Technical Symposium, Technical Report No. 98-02, 81-90.
- Chamberlain, R.H., and P.H. Doering. 1998b. Preliminary estimate of optimum freshwater inflow to the Caloosahatchee Estuary: A resource-based approach. Proceedings, Charlotte Harbor Public Conference and Technical Symposium, Technical Report No. 98-02, 121-130.
- Chu, F.L.E., and R.C. Hale. 1994. Relationship between pollution and susceptibility to infectious disease in eastern oyster, *Crassostrea virginica*. Marine Environmental Research, 38:243-256.
- Chu, F.L.E., and A.K. Volety. 1997. Disease processes of the parasite *Perkinsus marinus* in eastern oyster *Crassostrea virginica*: Minimum dose for infection initiation, and interaction of temperature, salinity, and infective cell dose. Diseases of Aquatic Organisms, 28:61-68.
- Coen, L.D., M.W. Luckenbach, and D.L. Breitburg. 1999. The role of oyster reefs as essential fish habitat: A review of current knowledge and some new perspectives. American Fisheries Society Symposium, 22:438-454.
- Cressman, K.A., M.H. Posey, M.A. Mallin, L.A. Leonard, and T.D. Alphin. 2003. Effects of oyster reefs on water quality in a tidal creek estuary. Journal of Shellfish Research, 22:753-762.
- Dame, R.F., J.D. Spurrier, and T.G. Wolaver. 1989. Carbon, nitrogen, and phosphorus processing by an oyster reef. Journal of Experimental Marine Biology and Ecology, 83:249-256.
- Fabry, V.J., B.A. Seibel, R.A. Feely, and J.C. Orr. 2008. Impacts of ocean acidification on marine fauna and ecosystem processes. ICES Journal of Marine Science, 65(3):414-432.
- Fisher, W.S., J.T. Winstead, L.M. Oliver, H.L. Edminston, and G.O Bailey. 1996. Physiological variability of eastern oysters from Apalachicola Bay, Florida. Journal of Shellfish Research, 15:543-555.
- Gazeau, F., C. Quiblier, J.M. Jansen, J.P. Gattuso, J.J. Middelburg, and C.H.R. Heip. 2007. Impact of elevated CO<sub>2</sub> on shellfish calcification. Geophysical Research Letters, 34:L07603 (doi:10.1029/ 2006GL028554), 5 pp.
- Grabowski, J.H., and C.H. Peterson. 2007. Restoring oyster reefs to recover ecosystem services. In *Ecosystem Engineers*, K. Cuddington, J.E. Byers, W.G. Wilson, and A. Hastings (eds). Elsevier Inc., Burlington, MA, 281-298.
- Grabowski, J.H., A.R. Hughes, D.L. Kimbro, and M.A. Dolan. 2005. How habitat setting influences restored oyster reef communities. Ecology, 86(7):1926-1935.
- Grant, J., and J. McDonald. 1979. Dessication tolerance of *Eurypanopeus depressus* (Smith) (Decapoda: *Xanthidae*) and the exploitation of microhabitat. Estuaries, 2(3):172-177.
- Gunter, G. 1953. The relationship of the Bonnet Carre spillway to oyster beds in Mississippi Sound and the "Louisiana March": With a report on the 1950 opening and a study of beds in the vicinity of the Bohemia spillway and Baptiste Collete Gap. Publication of the Institute of Marine Science, University of Texas, 3(1):17-71.

- Gunter, G., and R.A. Geyer. 1955. Studies of fouling organisms in the northwestern Gulf of Mexico. Publication of the Institute of Marine Science, University of Texas, 4(1):114-116.
- Gutierrez, J.L., C.G. Jones, D.L. Strayer, and O.O. Iribarne. 2003. Mollusks as ecosystem engineers: The role of shell production in aquatic habitats. Oikos, 101:79-90.
- Harding, J.M., and R. Mann. 2001. Oyster reefs as fish habitat: Opportunistic use of restored reefs by transient fishes. Journal of Shellfish Research, 20(3):951-959.
- Henderson, J., and L.J. O'Neil. 2003. Economic values associated with construction of oyster reefs by the Corps of Engineers. EMRRP Technical Notes and Collection (ERDC TN-EMRRP-ER-01), Vicksburg, MS, U.S. Army Corps of Engineer Research and Development Center.
- Ingle, R.M., and F.G.W. Smith. 1949. Oyster culture in Florida. State of Florida Board of Conservation, Educational Series 5, 25 pp.
- International Mussel Watch. 1980. National Academy of Sciences, Washington, DC, 248 pp.
- IPCC (Intergovernmental Panel on Climate Change). 2007. Summary for Policymakers. In Climate Change 2007: The Physical Science Basis. Contribution of Working Group I to the Fourth Assessment Report of the Intergovernmental Panel on Climate Change (IPCC AR4), S. Solomon, D. Qin, M. Manning, Z. Chen, M. Marquis, K.B. Averyt, M. Tignor, and H.L. Miller (eds.). Cambridge University Press, Cambridge, UK and New York, NY, 996 pp.
- Jackson, J.B.C., M.X. Kirby, W.H. Berger, K.A. Bjorndal, L.W. Botsford, B.J. Bourque, R.H. Bradbury, R. Cooke, J. Erlandson, J.A. Estes, T.P. Hughes, S. Kidwell, C.B. Lange, H.S. Lenihan, J.M. Pandolfi, C.H. Peterson, R.S. Steneck, M.J. Tegner, and R.R. Warner. 2001. Historical overfishing and the recent collapse of coastal ecosystems. Science, 293:629-638.
- Kahn, J.R., and W.M. Kemp. 1985. Economic losses associated with the degradation of en ecosystem: The case of submerged aquatic vegetation in Chesapeake Bay. Journal of Environmental Economics and Management, 12:246-263.
- Kurihara, H., T. Asai, S. Kato, and A. Ishimatsu. 2009. Effects of elevated pCO2 on early development in the mussel *Mytilus galloprovincialis*. Aquatic Biology, 4(3):225-233.
- La Peyre, M.K., A.D. Nickens, A.K. Volety, S.G. Tolley, and J.F. La Peyre. 2003. Environmental significance of freshets in reducing *Perkinsus marinus* infection in eastern oysters, *Crassostrea virginica*: Potential management applications. Marine Ecology Progress Series, 248: 165-176.
- Lenihan, H.S., and C.H. Peterson. 1998. How habitat degradation through fishery disturbance enhances impacts of hypoxia on oyster reefs. Ecological Applications, 8:128-140.
- Lenihan, H.S., C.H. Peterson, J.E. Byers, J.H. Grabowski, G.W. Thayer, and D.R. Colby. 2001. Cascading of habitat degradation: Oyster reefs invaded by refugee fishes escaping stress. Ecological Applications, 11(3):764-782.

- Leverone, J.R., N.J. Blake, R.H. Pierce, and S.E. Shumway. 2006. Effects of the dinoflagellate *Karenia brevis* on the larval development in three species of bivalve molluscs from Florida. Toxicon, 48:75-84.
- Leverone, J.R., N.J. Blake, and S.E. Shumway. 2007. Comparative effect of the toxic dinoflagellate *Karenia brevis* on clearance rates in juveniles of four bivalve molluscs from Florida, USA. Toxicon, 49:634-645.
- Loosanoff, V.L., and F.D. Tommers. 1947. Effect of low pH upon rate of water pumping of oysters, *Ostrea virginica*. Anatomical Record, 99(4):668-669.
- Luckenbach, M.W., L.D. Coen, P.G. Ross, Jr., and J.A. Stephen. 2005. Oyster reef habitat restoration: Relationships between oyster abundance and community development based on two studies in Virginia and South Carolina. Journal of Coastal Research, Special Issue, 40:64-78.
- MacKenzie, C.L., Jr. 1977. Development of an aquaculture program for rehabilitation of damaged oyster reefs in Mississippi. Marine Fishery Review, 39(8):1-13.
- Mackin, J.G. 1962. Oyster disease caused by *Dermocystidium marinum* and other microorganisms in Louisiana. Publication of the Institute of Marine Science, University of Texas, 7:132-229.
- McDermott, J. 1960. The predation of oysters and barnacles by crabs of the family *Xanthidae*. Proceedings of the Pennsylvania Academy of Science, 34:199-211.
- McDonald, J. 1982. Divergent life history patterns in the co-occurring intertidal crabs *Panopeus herbstii* and *Eurypanopeus depressus* (Crustacea: Brachyura: Xanthidae). Marine Ecology Progress Series, 8:173-180.
- Meyer, D.L., E.C. Townsend, and G.W. Thayer. 1997. Stabilization and erosion control of oyster cultch for intertidal marsh. Restoration Ecology, 5:93-99.
- Michaelidis, B., C. Ouzounis, A. Paleras, and H.O. Portner. 2005. Effects of long-term moderate hypercapnia on acid-base balance and growth rate in marine mussels *Mytilus galloprovincialis*. Marine Ecology Progress Series, 293:109.
- Miller, A.W., A.C. Reynolds, C. Sobrino, and G.F. Riedel. 2009. Shellfish face uncertain future in high CO<sub>2</sub> world: Influence of acidification on oyster larvae calcification and growth in estuaries. PLoS ONE, 4(5):e5661.
- Myers, R.L., and J.J. Ewel (eds.). 1990. *Ecosystems of Florida*. University of Central Florida Press, 765 pp. (ISBN 0-8130-1012-5).
- National Research Council. 2004. Non-native oysters in the Chesapeake Bay: Committee on the non-native oysters in the Chesapeake Bay. Ocean Studies Board, Division on Earth and Life Studies, Washington, DC, The National Academies Press.
- Newell, R.I.E. 1988. Ecological changes in Chesapeake Bay: Are they the result of overharvesting the eastern oyster (*Crassostrea virginica*). In *Understanding the Estuary: Advances in Chesapeake Bay Research*, M. Lynch (ed.). Chesapeake Research Consortium, Publication 129, 536-546.
- Newell, R.I.E. 2004. Ecosystem influences of natural and cultivated populations of suspension-feeding bivalve molluscs: A review. Journal of Shellfish Research, 23:51-61.

- Newell, R.I.E., J.C. Cornwell, and M.S. Owens. 2002. Influence of simulated bivalve biodeposition and microphytobenthos on sediment nitrogen dynamics: A laboratory study. Limnology and Oceanography, 47(5):1367-1379.
- O'Connor, T., and G.G. Laurenstein. 2006. Trends in chemical concentrations in mussels and oysters collected along the U.S. coast: Update to 2003. Marine Environmental Research, 26:261-285.
- Owen, H.M. 1953. The relationship of high temperature and low rainfall to oyster production in Louisiana. Bulletin of Marine Science, (1): 34-43.
- Paerl, H.W., J.L. Pinckney, J.M. Fear, and B.L. Peierls. 1998. Ecosystem responses to internal and watershed organic matter loading: Consequences for hypoxia in the eutrophying Neuse River Estuary, North Carolina, USA. Marine Ecology Progres Series, 166:17-25.
- Parkinson, R.W. 1989. Decelerating Holocene sea-level rise and its influence on southwest Florida coastal evolution: A transgressive/ regressive stratigraphy. Journal of Sedimentary Petrology, 59(6): 960-972.
- Peterson, C.H., and R.N. Lipcius. 2003. Conceptual progress towards predicting quantitative ecosystem benefits of ecological restorations. Marine Ecology Progress Series, 264:297-307.
- Pipe, R.K., and J.A. Coles. 1995. Environmental contaminants influencing immune function in marine bivalve mollusks. Fish and Shellfish Immunology, 5:581-595.
- Porter, E.T., J.C. Cornwell, and L.P. Sanford. 2004. Effect of oysters Crassostrea virginica and bottom shear velocity on benthic-pelagic coupling and estuarine water quality. Marine Ecology Progress Series, 271:61-75.
- Posey, M.H., T.D. Alphin, C.M. Powell, and E. Townsend. 1999. Use of oyster reefs as habitat for epibenthic fish and decapods. In Oyster Reef Habitat Restoration: A Synopsis and Synthesis of Approaches, M.W. Luckenbach, R. Mann, and J.A. Wesson (eds). Virginia Institute of Marine Science Press, 229-237.
- Quitmyer, I.R., and M. Massaro. 1999. Seasonality and subsistence in a southwest Florida estuary: A faunal analysis of pre-Columbian Useppa. In The Archaeology of Useppa Island, W.H. Marquardt (ed.). Institute of Archaeology and Paleoenvironmental Studies, University of Florida, Gainesville, FL, Monograph No. 3, 99-128.
- Ray, S.M. 1954. Biological studies of *Dermocystidium marinum*. The Rice Institute Pamphlet, Special Issue, 65-76.
- RECOVER (Restoration Coordination and Verification). 2007. Development and application of Comprehensive Everglades Restoration Plan system-wide performance measures. South Florida Water Management District, West Palm Beach, FL and U.S. Army Corps of Engineers, Jacksonville District, Jacksonville, FL, October 12, 2007 (available at http://www.evergladesplan.org/pm/recover/ perf\_systemwide.aspx).
- RECOVER (Restoration Coordination and Verification). 2009. Development and application of Comprehensive Everglades Restoration Plan system-wide performance measures. South Florida Water Management District, West Palm Beach, FL and U.S. Army

- Corps of Engineers, Jacksonville District, Jacksonville, FL, October 12, 2007 (Accessed at http://www.evergladesplan.org/pm/recover/ perf\_systemwide.aspx).
- Savarese, M., and A.K. Volety. 2008. Oyster reef health in Pumpkin and Fakahatchee estuaries: Baseline monitoring for Ten Thousand Islands restoration. South Florida Water Management District, Technical Report, 58 pp.
- Savarese, M., A. Volety, and S.G. Tolley. 2004. Oyster health and habitat quality in Fakahatchee Estuary: Establishing a baseline performance for Ten Thousand Islands estuarine restoration. South Florida Water Management District, Technical Report, 27 pp.
- Schlesselman, G.W. 1955. The gulf coast oyster industry of the United States. Geographical Reviews, 45(4):531-541.
- Shumway, S.E. 1996. Natural environmental factors. In The Eastern Oyster: Crassostrea virginica, V.S. Kennedy, R.I.E. Newell, and A.F. Eble (eds.). Maryland Sea Grant College Publ., College Park, MD, 467-513.
- Soniat, T.M. 1996. Epizootiology of *Perkinsus marinus* disease of eastern oysters in the Gulf of Mexico. Journal of Shellfish Research, 15:35-43.
- Southworth, M., J.M. Harding, and R. Mann. 2005. The status of Virginia's public oyster resource. Virginia Institute of Marine Science,
- Talmage, S.C., and C.J. Gobler. 2009. The effects of elevated carbon dioxide concentrations on the metamorphosis, size, and survival of larval hard clams (Mercenaria mercenaria), bay scallops (Argopecten irradians), and eastern oysters (Crassostrea virginica). Limnology and Oceanography, 54(6):2072-2080.
- Tolley, S.G., and A.K. Volety. 2005. The role of oysters in habitat use of oyster reefs by resident fishes and decapod crustaceans. Journal of Shellfish Research, 24(4):1007-1012.
- Tolley, S.G., A.K. Volety, and M. Savarese. 2005. Influence of salinity on the habitat use of oyster reefs in three southwest Florida estuaries. Journal of Shellfish Research, 24(1):127-137.
- Tolley, S.G., A.K. Volety, M. Savarese, L.D. Walls, C. Linardich, and E.M. Everham, III. 2006. Impacts of salinity and freshwater inflow on oyster-reef communities in southwest Florida. Aquatic Living Resource, 19:371-387.
- Ulanowicz, R.E., and J.H. Tuttle. 1992. The trophic consequences of oyster stock rehabilitation in Chesapeake Bay. Estuaries, 15:298-306.
- USDOC (U.S. Department of Commerce). 1997. Magnuson-Stevens Fishery Conservation and Management Act, as amended through October 11, 1996. NOAA Technical Memorandum, NMFS-F/SPO-23. U.S. Government Printing Office, Washington, DC, 121 pp.
- Volety, A.K. 2007. Caloosahatchee Estuary oyster monitoring and research. Final Report, submitted to the South Florida Water Management District, Contract No. CP040626, 28 pp.
- Volety, A.K. 2008. Effects of salinity, heavy metals, and pesticides on health and physiology of oysters in the Caloosahatchee Estuary. Ecotoxicology. 17:579-590 (doi:10.1007/s10646-008-0242-9).

- Volety, A.K., and M. Savarese. 2001. Oysters as indicators of ecosystem health: Determining the impacts of watershed alterations and implications for restoration. Final Report submitted to National Fish and Wildlife Foundation, South Florida Water Management District (Big Cypress Basin), and Florida Gulf Coast University Foundation, 104 pp.
- Volety, A.K., F.O. Perkins, R. Mann, and P.R. Hershberg. 2000. Progression of diseases caused by the oyster parasites, *Perkinsus marinus* and *Haplosporidium nelsoni*, in *Crassostrea virginica* on constructed artificial reefs. Journal of Shellfish Research, 19:341-347.
- Volety, A.K., S.G. Tolley, and J. Winstead. 2003. Investigations into effects of seasonal and water quality parameters on oysters (*Crassostrea virginica*) and associated fish populations in the Caloosahatchee Estuary. Interpretive Report (Award #C 12412-A 1) submitted to the South Florida Water Management District.
- Volety, A.K., M. Savarese, S.G. Tolley, W. Arnold, P. Sime, P. Goodman, R. Chamberlain, and P.H. Doering. 2009. Eastern oysters (*Crassostrea virginica*) as an indicator for restoration of Everglades' ecosystems. Ecological Indicators, 9(Suppl. 6):S120-S136.
- Volety, A.K., S.G. Tolley, A.N. Loh, and A. Abeels. 2010. Oyster monitoring network for the Caloosahatchee Estuary. Final Report, South Florida Water Management District, Award No. 4600000815, 145 pp.

- Wasno, R.M., A.K. Volety, P.H. Doering, and D. Crean. 2009. The importance of oyster reef community in the diet of predatory fish. American Society of Limnology and Oceanography, Nice, France.
- White, M.E., and E.A. Wilson. 1996. Predators, pests, and competitors. In *The Eastern Oyster: Crassostrea virginica*, V.S. Kennedy, R.I.E. Newell, and A.F. Eble (eds.). Maryland Sea Grant College Publ., College Park, MD, 559-579.
- Wells, H.W. 1961. The fauna of oyster beds with special reference to the salinity factor. Ecological Monographs, 31:239-266.
- Wenner, E., H.R. Beatty, and L. Coen. 1996. A method for quantitatively sampling nekton on intertidal oyster reefs. Journal of Shellfish Research, 15(3):769-775.
- Wohlpart, S.L. 2007. The development of estuarine systems in southwest Florida: A perspective from the late Holocene history of oyster reef development. Master's Thesis, Florida Gulf Coast University, Fort Myers, FL, 160 pp.
- Zimmerman, R.J., T.J. Minello, T.J. Baumer, and M.C. Castiglione. 1989. Oyster reef as habitat for estuarine macrofauna. NOAA Technical Memorandum, NMFS-SEFC-249, 16 pp.

### **Habitat: Benthic Offshore**

Eric C. Milbrandt Sanibel-Captiva Conservation Foundation

Raymond E. Grizzle Jackson Estuarine Laboratory/University of New Hampshire

#### In a nutshell:

- · Benthic offshore habitats are used by valued fish and invertebrate species, such as red drum, pink shrimp, and stone crab.
- The live bottom fauna of the benthic offshore habitat is the source for the large variety of shells that comprise the beaches along the southwest Florida coast and are a distinctive feature of the region.
- · Sand mining, for beach renourishment and fishing, affects benthic offshore habitats both directly and indirectly.
- · Climate change and coastal eutrophication are major drivers of change in benthic offshore habitats.

Benthic offshore habitats in southwest Florida include hardbottom communities with a diverse epibiota of hard and soft corals and macroalgae that are used by abundant populations of fish species. The hardbottom areas are typically at intermediate depths where limestone outcroppings occur. A thin veneer of overlying sand, when combined with storms and waves, can cause scouring and dislodging of epibiota and transport to barrier island beaches. The shallow depths are colonized by pen shells and quartz sands with shells and other mollusks, such as fighting conchs (Butrycon spp.) and calico scallops (Argopectin spp.). Deeper depths contain lowrelief limestone with barrel sponges interspersed with areas of crushed shell and carbonate sediments and occasional beds of paddle grass (Halophila decipiens), especially in the Cape Sable Province and northwestern Florida Bay.

The Hourglass expeditionary cruises, initiated by the Florida Board of Conservation Marine Research Lab,

occurred from 1965-1967 (Joyce and Williams, 1969). The Hourglass program provided the first characterization of offshore benthic habitats. Researchers sampled only a small area of the total shelf on two transects offshore of Egmont Key and Sanibel Island. At shallow stations (6 m), they found quartz and crushed shell with living and dead mollusks (Pinnidae, Butrycon spp.). Mid-depth stations (18 m) contained abundant limestone outcroppings with up to 1 m of relief, colonized by sponges, alcyonarians, and stony corals (Solenastrea hyades and Cladocora arbuscula). The smooth areas in between were typically quartz sand colonized by Halophila decipiens and Caulerpa spp. Deep stations had low relief limestone and large barrel sponges. Smooth areas contained crushed shell and white calcareous silt. Calcareous algae (Lithothamnion spp.) and brown alga Sporochnus sp. were also observed at this depth. At 55 m, a generally smooth bottom with sponges and the bryozoans Steganoporella magnilabris and Hippopetraliella marginata was observed.

The live bottom was characterized by epifaunal assemblages associated with limestone outcroppings. Rarely, however, were these areas devoid of surficial sediments. Typically, the live bottom is covered by a layer of sand, shell, and carbonaceous silt from 1 to 10 cm in thickness. A substantial macroinfaunal community existed that far outnumbered the larger epifaunal components in taxa and individuals. This community differed markedly from the soft bottom infaunal community immediately adjacent, which did not exhibit the associated live bottom epifaunal components. There exists a rich flora on the shelf with seaweeds of tropical and subtropical genera (Dawes, 2004). A large number of perennial tropical species were collected in the 20-80 foot range. Seasonal patterns indicate a late spring to summer growth period, maturing in late summer and disappearing in the early winter.

Culter (1988) sampled macrofauna from the seafloor for both live bottom and soft bottom areas on the continental shelf. The live bottom infaunal habitat consisted of a thin veneer of sediments overlying a limestone bottom, marked by conspicuous epifauna such as sponges, gorgonians, and corals. The soft bottom was adjacent to the live bottom habitat and characterized by a lack of conspicuous epifauna and a thicker layer of sediments, although similar in sediment. Underwater video was used to target areas with the potential of becoming sand mining sites with the adjacent live bottom. For the live bottom stations, polychaetes accounted for an overall average of 38.6 percent (Sd., 10.7 percent); molluscs, 21.5 percent (Sd., 1.5 percent); crustaceans, 36.8 percent (Sd., 10.7 percent); with other minor groups accounting for an additional 3.5 percent of the fauna. For soft bottom stations, polychaetes averaged 50.6 percent (Sd., 9.1 percent) of the fauna; molluscs, 9.9 percent (Sd., 4.4 percent); crustaceans, 22.7 percent (Sd., 9.7 percent); and miscellaneous groups an additional 17 percent of the total fauna. A list of taxa indicative of live bottom and soft bottom were provided.

The Minerals Management Service funded a biological inventory and sediment grain size analysis of an area offshore of Tampa Bay, and an extensive benthic offshore inventory containing species lists and descriptions was subsequently published (Brooks et al., 2004; Brooks et al., 2006). The continental shelf contained many shoal and ridge features and supported a diversity of polychaetes, bivalves, and amphipods (Posey et al., 1998).

### Role of the Ecosystem

Coastal waters are the spawning grounds, nurseries, shelter, and food source for numerous finfish, shellfish, birds, and other species. These areas also provide nesting, resting, feeding, and breeding sites for over 75 percent of Florida's waterfowl and other migratory bird species. Superimposed on these important coastal areas is the fact that they are the most densely populated areas in the U.S., accounting for only 17 percent by area, but more than 53 percent of our nation's population (Crossett et al., 2004; EPA, 2008). All of the nation's coasts are popular vacation destinations, with about 180 million people visiting U.S. beaches each year. Beach monitoring and reporting data for 2008 indicated that more than 32 percent of the nation's beaches had at least one advisory or closure in effect during swimming season (EPA, 2008). These advisories or closings are typically issued as a result of monitoring by state agencies when elevated bacterial levels are detected in the water, often the result of rainfall runoff or sewage spills.

Fish use of benthic offshore habitats has been demonstrated for commercially valuable species. The low relief hardbottom habitats have been used by red snapper to feed on infaunal invertebrates (Szedlmayer and Lee, 2004; Wells et al., 2008). Biogenic structures (e.g., tubes, mounds, pen shells, and burrows) constructed by invertebrates provide distinct habitat with which many juvenile fish have been found to use as a refuge from predation (Kaiser et al., 1999).

Stone crabs (Menippe spp.) support a valuable commercial fishery in the Gulf of Mexico, with most of the catch occurring on the continental shelf. Florida landings increased from 172,000 kg per fishing season (15 October-15 May) in the early 1960s to over 1 million kg since 1988. The 1990 landings were valued at over \$15 million (Restrepo, 1992). Given the value of this fishery, there is surprisingly little known about this essential habitat or prey items. There are reports on the life history and population information (Ehrhardt et al., 1990; Gerhart and Bert, 2008); however, landings data are the principal monitoring tool used by fisheries management. No research has documented the effects of "ghost crabs" on other epibenthic organisms or fishes. Observations of ghost traps on the continental shelf suggest that gear impacts from the stone crab fishery needs further study (Milbrandt et al., 2010; Grizzle et al., 2010).

## **Attributes People Care About**

There are many attributes of benthic offshore habitats that people care about. In the Barrier Islands Province, beaches are popular shelling destinations. The benthic offshore habitats are the source of the shells, which are transported to the barrier islands during tropical storms and cold fronts. Changes affecting the productive offshore habitats or delivery could threaten the tourism economy. In Lee County, tourism employs one out of every five people, with over five million visitors per year generating more than \$3 billion in economic revenues (http://www.leevcb.com/statistics/index.php). Commercially valuable fish and invertebrate species (e.g., red drum, pink shrimp, stone crab) use the shelf and estuaries for part of their life cycle and depend on the offshore benthic habitats.

There are diverse molluscan communities that exist on the continental shelf and have made Sanibel Island a popular tourist destination for shelling. Among these are pen shells (*Pinnadae*), which were described on Sanibel beaches as abundant and potentially important attachment substrates for seaweeds and other invertebrates (Perry, 1936). In the northern Gulf, the suitability of pen shells as a habitat for marine invertebrates and algae was demonstrated for both sessile and mobile animals (Munguia, 2004). Experimental destruction of pen shell habitat resulted in loss of habitat for other animals or led to significant spatial rearrangement of the community that has effects on animal migration and location extinction rates (Munguia and Miller, 2008).

### **Attributes We Can Measure**

Recently, a special issue on mesophotic coral reefs discussed the biology, ecology, and global distribution of deep coral reef habitats (Hinderstein *et al.*, 2010). Many of these habitats are difficult to sample because of the need for submersibles and technical diving. At the shelf break, 200 km from the southwest Florida coast, a mesophotic reef was discovered and named Pulley Ridge after Dr. T.E. Pulley, malacologist, founder and long-time director of the Houston Museum of Natural Science. Pulley Ridge is a 100 plus km long series of north to south drowned barrier islands on the SWFS (Jarrett *et al.*, 2005; Hine *et al.*, 2008). The ridge has been mapped using multibeam bathymetry, submarines, and remotely-operated vehicles, as well as a variety of geophysical tools.

The ridge is a subtle feature about 5 km across with less than 10 m of relief. The shallowest parts of the ridge are about 60 m deep. At this depth, the southern portion of the ridge hosts an unusual variety of zooxanthellate scleractinian corals, green, red, and brown macroalgae and, typically, shallow water tropical fish. A more detailed description and imagery from the site were produced in an expeditionary cruise with submersibles and technical divers (Culter *et al.*, 2006).

A multi-institution effort was conducted from 2008-2010 to characterize the benthic communities off Sanibel Island and to understand the distribution and abundance of macroalgae (Loh et al., 2010). Large areas of the shelf near Sanibel were mapped with hydroacoustic and underwater video. Prior to this, maps and characterization of the benthic habitats did not exist. Along with extensive mapping and characterization of the macroalgal communities, there were efforts to identify sources of nutrients, including a submarine groundwater analysis. Together with a hydrodynamic model and experiments to evaluate the effects of grazers on macroalgae, this was the first systematic research effort on the inner continental shelf since the Hourglass cruises in the 1960s. Extensive descriptions of the macroalgal community and periods of peak biomass are described at several stations on the continental shelf.

## **Drivers of Change**

Benthic offshore habitats are usually considered to be geographically isolated from drivers such as landscape alterations and water management practices caused by development. However, eutrophication can cause pressures, such as algal overgrowth and an intensification of red tide or other phytoplankton blooms that may lead to pockets of hypoxia or loss of available light for corals and benthic macroalgae (Figure 1). Climate change is a farfield driver thought to bring increased frequency and intensity of storms which are thought to play a critical role in the creation and maintenance of hardbottom habitats. Development in southwest Florida, especially the development of beaches in the Barrier Islands Province, is also a principal driver. The need for beach renourishment projects emerged as a result of a combination of development plus storm waves and erosion. Sand mining is a pressure that can have direct and indirect effects on the live bottom patch reefs, pen shell

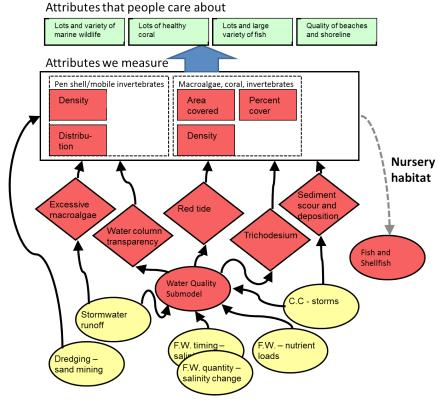


Figure 1. Benthic offshore submodel diagram for Southwest Florida Shelf.

habitats, and shell hash habitats typical of the continental shelf. Increased fishing pressure can change the trophic structure and affect benthic offshore habitats.

In a recent assessment of climate change impacts on U.S. coastal areas, several key climate change drivers were evaluated (Scavia *et al.*, 2002). Sea level change, alterations in precipitation patterns, changes in the frequency and intensity of coastal storms, and increased levels of CO<sub>2</sub> were all viewed as threats to benthic offshore habitats.

With an increase in storm frequency and intensity, the principal pressures are scouring and sediment transport. The natural history and geology of the continental shelf was elaborated in a recent review by Hine and Locker (2011). The SWFS is described as a very wide, low energy, sediment-starved shelf seaward of the west-central Florida barrier islands system. This inner shelf presents a wide variety of sand ridges up to 4 m thick and separated by extensive areas of exposed limestone. This geomorphology of the barrier islands subregion suggests that circulation is an important driver of the location and complexity of epibiotic

communities. A thin veneer of sediments overlays the productive live bottom habitats and suggests that scouring is an important physical disturbance mechanism. Frequent strandings of large numbers of invertebrates and large amounts of macroalgae on barrier island beaches supports this hypothesis (Perry, 1936; Dawes, 2004).

Development of landscapes adjacent to beaches is an important driver. As development has increased on the barrier islands along the southwest coast, the need for beach renourishment projects has emerged as a result of a combination of storm waves and erosion (Stapor *et al.*, 1991). Sand mining is a pressure that can have direct and indirect effects on the live bottom patch reefs, pen shell habitats, and shell hash habitats typical of the continental shelf.

Overfishing is a driver that has changed the trophic structure of many marine ecosystems (Jackson *et al.*, 2001), resulting in changes to benthic habitats. This results in a pressure such as algal overgrowth of coral reefs (Hughes, 1994). Potential gear impacts as pressures include hook and line litter and damage, vessel groundings, and ghost traps.

# **Mechanisms of Change**

Nutrient-laden freshwater discharges from Lake Okeechobee and loading from the heavily laden agricultural watershed are cited as the principal drivers for water quality degradation (SFWMD, 2009), seagrass losses, and harmful algal blooms (Brand and Compton, 2007) in the Caloosahatchee Estuary. The loss of the continental shelf habitats due to stormwater runoff is largely unknown. The hardbottom and pen shell habitats occupy much of the continental shelf which may not be affected directly by sudden decreases in salinity, but the effects of stormwater runoff may be the result of an indirect effect, such as sedimentation, decrease in light penetration to benthic habitats, or eutrophication. These documented losses and environmental problems have negative effects on the public's perception and aesthetic value of shelf and barrier island habitats. It is expected that southwest Florida will continue to provide opportunities for fishing and diving, with an abundance of large fish, wading birds and shorebirds, and marine mammals.

Benthic offshore habitats are usually considered to be geographically isolated from drivers such as landscape alterations and water management practices. However, eutrophication can cause pressures, such as algal overgrowth and an intensification of red tide or other phytoplankton blooms (Brand and Compton, 2007), which may lead to pockets of hypoxia or loss of available light for corals and benthic macroalgae. The timing and delivery of freshwater and stormwater runoff are important drivers in the bays and estuaries and in the nearshore environment. Given the broad and far-reaching geomorphology of the SWFS, much of the benthic offshore habitats are not affected by local runoff or nutrient loading. However, regional patterns in climate and runoff caused by discharges of nutrient-rich water to the Gulf of Mexico can occur from large systems (e.g., Mississippi River, Peace River, Lake Okeechobee via the Caloosahatchee River).

The Caloosahatchee River/Estuary is a conveyance for excess water in Lake Okeechobee, and large releases have been associated with large-scale increases in benthic macroalgae. Given that the coastal waters are nitrogen limited (Brand and Loh, 2011), it is logical to conclude that large NOx and NH3 loading from stormwater runoff would result in excessive algal biomass. There is a decreasing gradient of nitrogen and phosphorus from Lake Okeechobee to

the Gulf of Mexico, suggesting that Lake Okeechobee is a major source of nutrients to the coastal waters through a combination of conservative (dilution with Gulf waters) and non-conservative (algal/plant uptake) processes. Algal tissues near the mouth of the Caloosahatchee Estuary demonstrated elevated  $\delta$ N15 ratios, suggesting that nutrients in stormwater runoff are being assimilated into macroalgal biomass (Lapointe and Bedford, 2007; Milbrandt et al., 2010).

### Status and Trends

Changes affecting the productive offshore habitats could threaten an area well known for shelling and healthy beaches and could have tremendous economic consequences. In Lee County, tourism employs one out of every five people, with over five million visitors per year generating over \$3 billion in economic revenues (http://www.leevcb.com/ statistics/index.php). Diminished coastal resources and habitats adversely affect the regional economy. Degraded water quality from heavy rains in 2004-2005 resulted in an estimated \$40 million loss to the Lee County economy. The Caloosahatchee Estuary shows typical signs of eutrophication (i.e., extreme nutrient levels), including intense algal blooms and periods of low dissolved oxygen levels (or hypoxia) or anoxia (Xia et al., 2010). Other problems that result from coastal development include degraded benthic communities, a decrease in the extent of seagrasses, and the loss of functioning oyster reefs.

# **Topics of Scientific Debate and Uncertainty**

Connectivity of the southwest Florida benthic offshore habitats to the estuaries and Florida Keys is likely but not well understood. Fish and invertebrate species (e.g., red drum, pink shrimp, stone crab) use the shelf and estuaries for part of their life cycle. Population genetics suggest that the estuaries may have subpopulations, but there are high rates of gene flow along the estuaries of the SWFS (Lester, 1979; Gold and Turner, 2002; McMillen-Jackson and Bert, 2004). A competitive grants program was recently initiated by NOAA/AOML to study the potential of deep water reefs to provide larvae and serve as a refugia for fish populations

on the SWFS and Florida Keys (Palumbi, 2003). Circulation models support a north to south prevailing current pattern (Weisberg et al., 2009), which translates into connectivity between biological communities on the SWFS, the Florida Keys, and Dry Tortugas.

There is currently no evidence that areas such as Pulley Ridge, or other critical fisheries habitats far from shore, are affected by stormwater runoff. There has been no evidence, to date, of hypoxic conditions affecting the broad SWFS in southwest Florida. The question remains, however, at what threshold of loading does a phase shift occur (Valiela et al., 1997) where unusually large amounts of macroalgae out compete and smother benthic habitats and invertebrates, such as corals and pen shells. The scenario posed by Valiela et al. (1997) was applied to bays in Massachusetts where seagrass habitats (little to no stormwater runoff/loading) were displaced by macroalgae under moderate to high stormwater runoff/ loading conditions. While not well documented, a period of above-average rainfall and tropical storm activity resulted in excessive macroalgal biomass near the tidal passes and on artificial reefs. As the macroalgae senesced or fragmented in storms, the macroalgae accumulated on barrier island beaches in unusual quantities. In a series of hydrodynamic modeling runs with a particle tracking model (Fugate, 2010), macroalgae from the mouths of the major river ended up in the nearshore environment and affected benthic offshore habitats. Other stormwater runoff from gulf-wide sources is poorly understood. The large plume and hypoxic zone is well documented in the northern Gulf of Mexico from the Mississippi River (Rabalais et al., 1994).

### **Acknowledgments**

The author would like to thank M. Savarese, A. Volety, and L. Coen for the invitation to participate in the development of models for the SWFS. This contribution was supported by a grant from the City of Sanibel, West Coast Inland Navigation District, and the Tourist Development Council of Lee County. The author would also like to thank Pamela Fletcher and William Nuttle for their assistance throughout the process.

### References

- Brand, L., and A. Compton. 2007. Long-term increase in Karenia brevis abundance along the southwest Florida coast. Harmful Algae,
- Brooks, R.A., S.S. Bell, C.N. Purdy, and K.J. Sulak. 2004. Literature synopsis of the benthic fauna resources in potential outer continental shelf sand mining areas. USGS Scientific Investigation Report, 2004-5198.
- Brooks, R.A., C.N. Purdy, S.S. Bell, and K.L. Sulak. 2006. The benthic community of the eastern U.S. continental shelf: A literature synopsis of benthic faunal resources. Coastal Shelf Research, 26:804-818.
- Crossett, K., T.J. Culliton, P. Wiley, and T.R. Goodspeed. 2004. Population trends along the coastal United States, 1980-2008. Coastal Trend Report Series, NOAA, Silver Spring, MD, 47 pp. (available at http://oceanservice.noaa.gov/programs/mb/pdfs/coastal\_pop\_trends\_ complete.pdf).
- Culter, J.K. 1988. Evaluation of hard bottom and adjacent soft bottom macrofaunal communities in the vicinity of the Tampa Bay material ocean disposal site 4. U.S. Environmental Protection Agency, Contract No. 68-03-3319. Mote Marine Laboratory, Technical Report No. 125, 68 pp. and appendices.
- Culter J.K., K.B. Ritchie, S.A. Earle, D.E. Guggenheim, R.B. Halley, K.T. Ciembronowicz, A.C. Hine, B.D. Jarrett, S.D. Locker, and W.C. Jaap. 2006. Pulley Ridge: A deep photosynthetic coral reef on the West Florida Shelf, USA. Coral Reefs, 25:228.
- Dawes, C.J. 2004. Drift algae in the Charlotte Harbor area. Report to the South Florida Water Management District, 16 pp.
- Ehrhardt, N.M., D.J. Die, and V.R. Restrepo. 1990. Abundance and impact of fishing on a stone crab (Menippe merceneria) population in Everglades National Park, Florida. Bulletin of Marine Science, 46(2):311-323.
- EPA (Environmental Protection Agency). 2008. EPA's beach report: 2008 swimming season. U.S. EPA, EPA-823-F-09-005, 4 pp.
- Fugate, D. 2010. Verification and calibration of a hydrodynamic model for the system to address the potential fate of nutrients that are generated and exported from the Caloosahatchee River and the fate of detached macroalgae. In Bioavailability and Sources of Nutrients and the Linkages to Nuisance Drift Algae (Loh, A.N. et al.). Technical Report for the City of Sanibel in partnership with Lee County, 133 pp. and appendices.
- Gerhart, S.D., and T.M. Bert. 2008. Life-history aspects of stone crabs (Genus Menippe): Size at maturity, growth, and age. Journal of Crustacean Biology, 28:252-261.
- Gold, J.R., and T.F. Turner. 2003. Population structure of red drum (Sciaenops ocellatus) in the northern Gulf of Mexico, as inferred from variation in nuclear-encoded microsatellites. Marine Biology, 84:106-116.
- Grizzle, R.E., G. Foster, B. Reigl, and L.D. Coen. 2010. A determination of bottom substrate types and potential macroalgal classes using underwater videography and hydroacoustic survey. In Bioavailability and Sources of Nutrients and the Linkages to Nuisance Drift Algae (Loh, A.N. et al.). Technical Report for the City of Sanibel in partnership with Lee County, 133 pp. and appendices.

- Hinderstein, L.M., J.C.A. Marr, F.A. Martinez, M.J. Dowgiallo, K.A. Puglise, R.L. Pyle, D.G. Zawada, and R. Appeldoorm. 2010. Theme section on "Mesophotic coral ecosystems: Characterization, ecology, and management." Coral Reefs, 29(2):247-251.
- Hine, A.C., and S.D. Locker. 2011. The Florida Gulf of Mexico continental shelf—Great contrasts and significant transitions. In *Gulf of Mexico: Geology*, N.A. Buster and C.E. Holmes (ed.). Harte Research Institute for Gulf of Mexico Studies, Texas A&M University Press, 101-127.
- Hine, A.C., R.B. Halley, S.D. Locker, B.D. Jarrett, W.C. Jaap, D.J. Mallinson, K.T. Ciembronowicz, N.B. Ogden, B.T. Donahue, and D.F. Naar. 2008. Coral reefs, present and past, on the West Florida Shelf and platform margin. In *Coral Reefs of the USA*, B.M. Riegl and R.E. Dodge (eds.). Springer, 127-173.
- Hughes, T.P. 1994. Catastrophes, phase shifts, and large-scale degradation of a Caribbean coral reef. Science, 265:1547-1551.
- Jackson, J.B.C, M.X. Kirby, W.H. Berger, K.A. Bjorndal, L.W. Botsford, B.J. Bourque, R.H. Bradbury, R. Cooke, J. Erlandson, J.A. Estes, T.P. Hughes, S. Kidwell, C.B. Lange, H.S. Lenihan, J.M. Pandolfi, C.H. Peterson, R.S. Steneck, M.J. Tegner, and R.R. Warner. 2001. Historical overfishing and the recent collapse of coastal ecosystems. Science, 293(5530):629-637.
- Jarrett, B.D., A.C. Hines, R.B. Halley, D.F. Naar, S.D. Locker, A.C. Neumann, D. Twichell, C. Hu, B.T. Donahue, W.C. Jaap, D. Palandro, and K. Ciembronowicz. 2005. Strange bedfellows—a deepwater hermatypic coral reef superimposed on a drowned barrier island; Southern Pulley Ridge, SW Florida platform margin. Marine Geology, 214:295-307.
- Joyce, E.A., and J. Williams. 1969. Rationale and pertinent data. Memoirs of the Hourglass Cruises, 1:1-50.
- Kaiser, M.J., K. Cheney, F.E. Spence, D.B. Edwards, and K. Radford. 1999. Fishing effects in northeast Atlantic shelf seas: Patterns in fishing effort, diversity, and community structure VII. The effects of trawling disturbance on the fauna associated with the tubeheads of serpulid worms. Fisheries Research, 40:195-205.
- Lapointe, B.E., and B.J. Bedford. 2007. Drift rhodophyte blooms emerge in Lee County, Florida, USA: Evidence of escalating coastal eutrophication. Harmful Algae, 6(3):421-437.
- Lester, L.J. 1979. Population genetics of penaeid shrimp from the Gulf of Mexico. Journal of Heredity, 70:175-180.
- Loh, A.N., L.E. Brand, D.W. Ceilley, M. Charette, L. Coen, E.M. Everham, III, D.C. Fugate, R.E. Grizzle, E.C. Milbrandt, B.M. Riegl, G. Foster, K. Provost, L.L. Tomasello, P. Henderson, C. Breier, Q. Liu, T. Watson, and M.L. Parsons. 2011. Bioavailability of nutrients and linkages to red drift algae. Technical Report for the City of Sanibel in partnership with Lee County, 133 pp. and appendices.
- McMillen-Jackson, A.L., and T.M. Bert. 2004. Genetic diversity in the mtDNA control region and population structure in the pink shrimp *Farfantepenaeus duorarum*. Journal of Crustatcean Biology, 24:101-109.
- Milbrandt, E.C., L.D. Coen, and K. Provost. 2010. A determination of the distribution and productivity of attached macroalgal biomass and the conditions that are favorable for uncontrolled growth, including interactions with benthic invertebrates. In *Bioavailability and Sources of Nutrients and the Linkages to Nuisance Drift Algae* (Loh, A.N. *et al.*). Technical Report for the City of Sanibel in partnership with Lee County, 133 pp. and appendices.

- Munguia, P. 2004. Successional patterns on pen shell communities at local and regional scales. Journal of Animal Ecology, 73:64-74.
- Munguia, P., and T.E. Miller. 2008. Habitat destruction and metacommunity size in pen shell communities. Journal of Animal Ecology, 77:1175-1182.
- Palumbi, S.R. 2003. Population genetics, demographic connectivity, and the design of marine reserves. Ecological Applications, 13(1):S146-S158.
- Perry, L.M. 1936. A marine tenement. Science, 84(2172):156-157.
- Posey, M.H., T.D. Alphin, S. Banner, F. Vose, and W. Lindberg. 1998. Temporal variability, diversity and guild structure of a benthic community in the northeastern Gulf of Mexico. Bulletin of Marine Science, 63:143-155.
- Restrepo, V.R. 1992. A mortality model for a population in which harvested individuals do not necessarily die: The stone crab. Fishery Bulletin, 90:412-416.
- Rabalais, N.N., W.J. Wiseman, Jr., and R.E. Turner. 1994. Comparison of continuous records of near-bottom dissolved oxygen from the hypoxia zone along the Louisiana coast. Estuaries, 17(4):850-861.
- Scavia, D., J.C. Field, D.F. Boesch, R.W. Buddemeier, V. Burkett, D.R. Cayan, M. Fogarty, M.A. Harwell, R.W. Howarth, C. Mason, D.J. Reed, T.C. Royer, A.H. Sallenger, and J.G. Titus. 2002. Climate change impacts on U.S. coastal and marine ecosystems. Estuaries and Coasts, 25:149-164.
- SFWMD (South Florida Water Management District). 2009. Caloosahatchee River Watershed Protection Plan. South Florida Water Management District, Florida Department of Environmental Protection, Florida Department of Agriculture and Consumer Services, Final Plan, 276 pp. plus appendices.
- Stapor, F.W., T.D. Matthews, and F.E. Linfors-Kearns. 1991. Barrierisland progradation and Holocene sea-level history in southwest Florida. Journal of Coastal Research, 7:815-838.
- Szedlmayer, S.T., and J.D. Lee. 2004. Diet shifts of juvenile red snapper (*Lutjanus campechanus*) with changes in habitat and fish size. Fishery Bulletin, 102(2):366-375.
- Valiela, I., J. McClelland, J. Hauxwell, P.J. Behr, D. Hersh, and K. Foreman, 1997. Macroalgal blooms in shallow estuaries: Controls and ecophysiological and ecosystem consequences. Limnology and Oceanography, 42(5):1105-1118.
- Weisberg, R.H., Y. Liu, and D.A. Mayer. 2009. West Florida Shelf mean circulation observed with long-term moorings. Geophysical Research Letters, 36:L19610 (doi:10.1029/2009GL040028), 6 pp.
- Wells, R.J., J.H. Cowan, and B. Fry. 2008. Feeding ecology of red snapper Lutjanus campechanus in the northern Gulf of Mexico. Marine Ecology Progress Series, 361:213-225.
- Xia, M., P.M. Craig, B. Schaeffer, A. Stoddard, Z. Liu, M. Peng, H. Zhang, C.M. Wallen, N. Bailey, and J. Mandrup-Poulson. 2010. The influence of physical forcing on bottom-water dissolved oxygen within the Caloosahatchee River estuary, FL. Journal of Environmental Engineering, 136:1032-1034.

### Habitat: Coastal Wetlands

G. Lynn Wingard U.S. Geological Survey

Jerome J. Lorenz Audubon of Florida

#### In a nutshell:

- · Coastal wetlands form a critical ecotone at the boundary between freshwater and marine environments that help maintain water quality for the marine ecosystem and serve as a nursery and food source for many marine species.
- · People value coastal wetlands because they stabilize the coastline and provide protection from storm surge and flooding, improve water quality by filtering nutrients, provide critical habitat for protected species, and provide aesthetic, recreational, and tourism value.
- In the barrier islands area, the coastal wetlands are threatened by development as mangroves and shorelines are replaced with an urban landscape. Throughout the southwest coastal region, anthropogenic changes in freshwater delivery are disturbing the salinity gradients necessary to maintain plant communities of the transition zone.
- The primary threats to the coastal wetlands are their vulnerability to impacts from sea-level rise and altered freshwater flow and changes in intensity and frequency of coastal storms.

Within the context of the SWFS ICEM, we have defined the coastal wetlands as the saltwater zone landward of the coastal margin, which includes the marshes, flats, and mangroves and the intermittent creeks, channels, and rivulets that flow through these areas (Figure 1). The entire region is characterized by gently-sloping topography with elevations less than a few meters above sea level (Zhang, 2011). The southwest coastal zone includes more than 148,263 acres of mangroves (Smith et al., 1994), 400,300 acres of estuarine forested scrub-shrub (includes mangrove forests, dwarf mangroves, and buttonwoods), and 54,800 acres of salt marsh (primarily Spartina and Juncus) (Field et al., 1991). NOAA's coastal wetlands inventory (Field et al., 1991) lists the Ten Thousand Islands as having the largest extent of coastal wetlands of any estuarine drainage in the continental United States (2,165,000 acres). We have divided the southwest Florida coastal wetlands into four provinces (Figure 1) based on their dominant coastal features: Barrier Islands, Ten Thousand Islands, Everglades/ Shark River Slough, and Cape Sable/White Water Bay. These provinces are, for the most part, very similar and are not specifically differentiated in the ICEM (Figure 2). There are, however significant differences in the attributes, drivers, and mechanism of change between the provinces. These differences are presented in cross-sectional transect figures for each region (Figures 3a-d).

The barrier islands are the most unique of the four provinces because they are extensively developed in comparison to the other provinces. In addition, they are characterized by beaches and wetlands dominated by herbaceous marshes, compared to the mangrove-dominated provinces to the

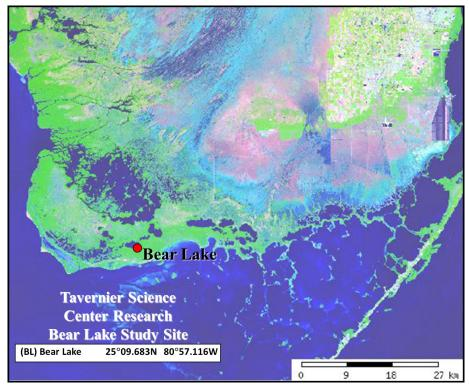


Figure 1. Map of the Southwest Florida Shelf subregion provinces. Note the Bear Lake study site in Cape Sable Province.

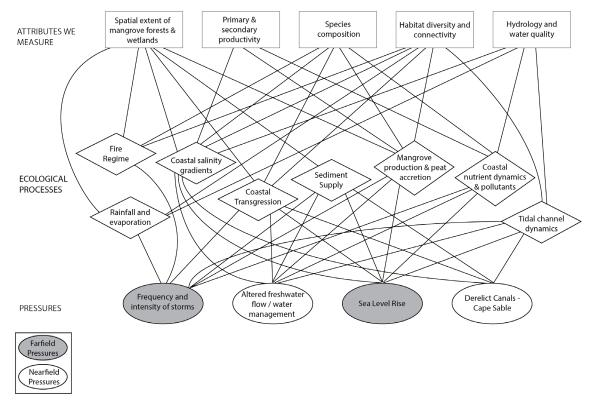


Figure 2. Coastal wetlands submodel diagram for the Southwest Florida Shelf.

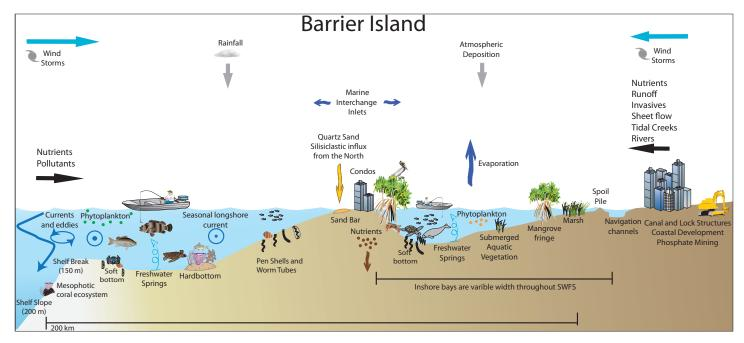


Figure 3a. Conceptual diagram of the Southwest Florida Shelf Barrier Islands Province ecosystem, processes operating upon it, and factors affecting its condition.

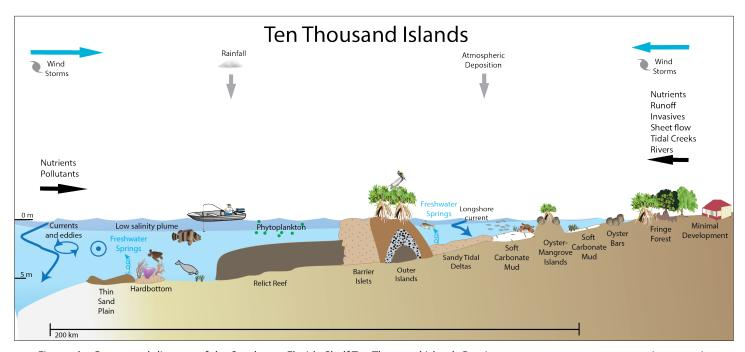


Figure 3b. Conceptual diagram of the Southwest Florida Shelf Ten Thousand Islands Province ecosystem, processes operating upon it, and factors affecting its condition.

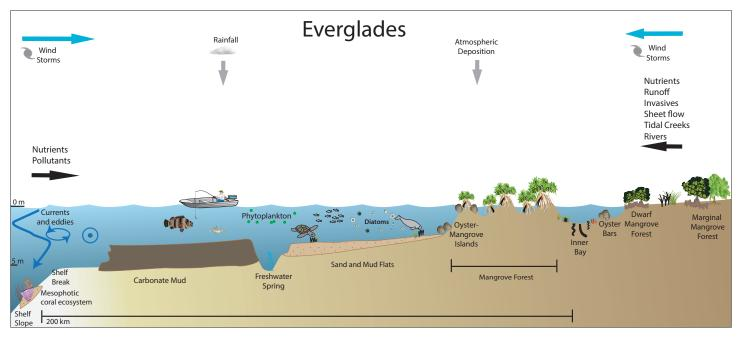


Figure 3c. Conceptual diagram of the Southwest Florida Shelf Everglades Province ecosystem, processes operating upon it, and factors affecting its condition.

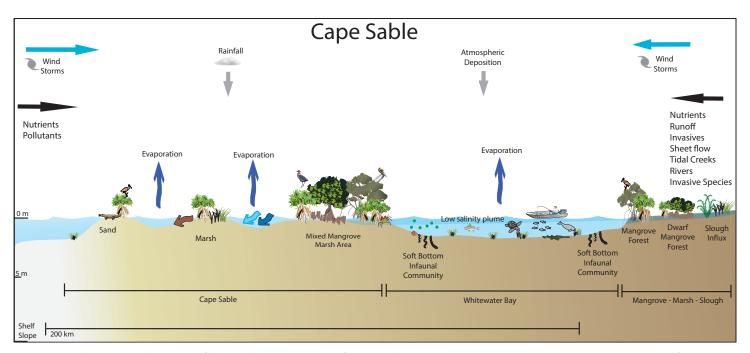


Figure 3d. Conceptual diagram of the Southwest Florida Shelf Cape Sable Province ecosystem, processes operating upon it, and factors affecting its condition.

south. The urbanization of this province has resulted in the destruction of wetlands, changes in water flow from the upland along with concurrent polluted runoff, stabilization of barrier islands, and greater demands on the environment in the form of increased fishing pressure and the extraction of groundwater to provide drinking water (Barnes, 2005). Besides direct urbanization in this province, the overall development of South Florida has led to large-scale changes in water management practices resulting in polluted water from Lake Okeechobee being discharged in much larger quantities than natural into the inshore bays through the Caloosahatchee River (Light and Dineen, 1994; Lodge, 2010; Barnes, 2005). This has resulted in algal blooms and red tides within the bays and red tides and blackwater events offshore (Barnes, 2005; Keller and Causey, 2005).

The Ten Thousand Islands, Everglades/Shark River Slough, and Cape Sable/White Water Bay provinces have been described by Davis et al. (2005, p. 832) as "a brackish water ecotone of coastal bays and lakes, mangrove and buttonwood forests, salt marshes, tidal creeks, and upland hammocks." The tidal range in this region is small (typically 0.3-0.6 m). The amount of freshwater flow from the Everglades is a significant factor distinguishing these three provinces. The Everglades region receives much more freshwater through Shark River Slough than the Ten Thousand Islands, which receives moderate flow from the Big Cypress Swamp, and the Cape Sable province, which receives little direct flow (except in Whitewater Bay; McVoy et al., 2011; Schomer and Drew, 1982). The width of the mangrove zone in these areas can extend from 6-30 km inland (Zhang et al., 2011). Dwarf mangrove forests are also a major component of the landscape in the Cape Sable/White Water Bay region. The Ten Thousand Islands province is distinguished by the numerous mangrove over-wash islands and tidal creeks. Abundant freshwater creeks and expanses of uninterrupted mature mangrove forests characterize the Everglades province (Shomer and Drew, 1982). Cape Sable is differentiated from the other two provinces by having extensive, seasonallyinundated mud flats in the interior, separated from the sand beaches along the exposed coastline by a narrow marl ridge that can reach about 0.8 m above sea level (Zhang et al., 2011). It is separated from the Everglades province by Whitewater Bay (Shomer and Drew, 1982).

The coastal wetlands form a critical ecotone at the boundary between freshwater and marine environments and, thus,

contain species from terrestrial, freshwater, estuarine, and marine environments at different points in their life cycles. Odum et al. (1982) reported that 220 species of fish, 21 reptiles, 3 amphibians, 18 mammals, and 181 birds use the mangroves of South Florida. The mangroves form the essential framework of this habitat. There are three species of mangroves in southwestern Florida: red (Rhizophora mangle), black (Avicennia germanans), and white (Laguncularia recemosa) (Lugo and Snedaker, 1974). Buttonwood (Conocarpus erectus), a mangrove associate, is also common in mangrove forests in South Florida. Tidal forces, climatic conditions, and soil type result in these species forming six different forest types: overwash, fringe, riverine, basin, hammock, and scrub forests (Lugo and Snedaker, 1974). The arrangement of the species within forest type determines the biota that occurs within the mangrove forests (Ewel et al.,1998; Lugo and Snedaker, 1974). Epiphytes and sessile invertebrates frequently grow on specialized root adaptations of mangroves (prop roots and pneumatephores). These, plus the mangrove leaf litter, are the basis of mangrove food webs (Ewel et al., 1998; Fry and Smith, 2002; Graneck et al., 2009; Odum and Heald, 1975).

# **Role of the Coastal Wetlands** in the Landscape

The coastal wetlands are particularly vulnerable to impacts from sea-level rise and changes in intensity and frequency of coastal storms. The IPCC (IPCC, 2007, p. 9) has identified coastal mangrove and salt marshes as environments that "are likely to be especially affected by climate change" due to "multiple stresses" associated with changing climatic patterns. Loss of the wetlands would have a profound effect on both the built and natural systems of South Florida because they provide tremendous functional, economic, and ecologic value including: (1) shoreline stabilization and storm protection; (2) flood protection; (3) water quality improvement through the filtering of nutrients; (4) critical habitat for wildlife and marine organisms, including threatened and endangered species in at least some stage of

their life cycle; and (5) aesthetic, educational, sport, and tourist value (Field *et al.*, 1991; Odum *et al.*, 1982).

The southwest Florida coastal wetlands are highly productive. Small demersal fish and invertebrates (Heald et al., 1984; Lorenz, 1999) are exploited by water bird species (Lorenz et al., 2002; Odum et al., 1982; Ogden, 1994; Powell, 1987) and game fish (Odum et al., 1982; Odum and Heald, 1975) during relatively low water periods. These wetlands also provide critical nesting habitat for water birds (Kushlan and Frohring, 1985; Ogden, 1994) and nursery habitat for fishery species (Ashton and Eggleston, 2008; Comp and Seaman, 1985; Lewis et al., 1988; Manson et al., 2005). In addition, these wetlands enhance the fish biomass on nearby seagrass beds (Manson et al., 2005; Thayer and Chester, 1989), and oysters have been found to assimilate mangrove organic material (Surge et al., 2003; Cannicci et al., 2008). The mangroves, therefore, play a role in seagrass and oyster reef ecosystems. Furthermore, organic export from mangrove forests provides nutrients to surrounding ecosystems (Lugo and Snedaker, 1974; Odum and Heald, 1975; Twilley 1985, 1988; Nixon, 1980) but mangrove forests, depending on the type, can also sequester nutrients and act as a wastewater filter (Ewel et al., 1998), thereby also playing a role in water quality.

### **Attributes People Care About**

The mangroves and wetlands of the southwest Florida coast provide critical ecosystem services to the entire southwest coastal ecosystem including:

- Coastal erosion and storm protection
- Critical habitat for protected species and species recovery
- Wildlife viewing opportunities
- · Recreational and commercial fishing
- Quality and aesthetics of the shoreline
- Environmental education and research
- Carbon sequestration
- Nutrient regulation and filtration for wastewater and stormwater runoff

#### **Coastal Erosion and Storm Protection**

Mangroves and coastal marshes are a natural barrier to shoreline erosion because the plants trap, hold, and stabilize sediments (Carlton, 1974; Estevez, 1998; Montague and Wiegert, 1990; Odum *et al.*, 1982). In addition, they mitigate the impact of waves and storm surges, providing protection to inland areas (Badola and Hussain, 2005; Montague and Wiegert, 1990; Odum *et al.*, 1982; Zhang *et al.*, 2011). Barbier *et al.* (2008), in a worldwide study, found that mangroves protected coastal communities from tropical storms up to 5 km inland. They also documented that there was an exponential decrease in wave height as the width of the mangrove zone along the coast increased. For salt marshes, they found a four-fold decrease in wave height with increasing distance inland (Barbier *et al.*, 2008).

Zhang et al. (2011) found that wind speed and the speed of progression of a storm are significant in determining the area of mangroves needed to protect a coastal zone. Even a narrow zone of mangroves can significantly reduce the impact of winds, but for storm surges the width of the mangroves must exceed 15-30 km to completely attenuate storm surge for slow moving category 4 and 5 storms (Zhang et al., 2011). Model simulations based on observed storm surge effects along Florida's southwest coast indicate that without the presence of the mangroves the area of inundation would extend more than 70 percent further inland, causing significant damage to the areas inland from the mangroves (Zhang et al., 2011).

# Critical Habitat for Protected Species and Species Recovery

The characteristic plant species of the coastal wetlands form critical habitat area for a number of vertebrate and invertebrate species (Odum *et al.*, 1982), including 12 species listed by the U.S. Fish and Wildlife Service as endangered or threatened (Table 1, National Park Service; http://www.nature.nps.gov/biology/endangeredspecies/parksearch.cfm). The Florida Fish and Wildlife Conservation Commission's threatened and endangered list includes many more species than the federal list; however, the state's list was undergoing revision at the time of this writing so a complete list is unavailable. Other protected species that utilize this habitat are some fishery species (e.g., goliath grouper), marine mammals (e.g., bottlenose dolphin), and all migratory birds and wading

birds. The wading birds are of particular interest, as they are iconic species of the region and are important indicators of Everglades restoration efforts. The three southern provinces contained wading bird colonies that in the early 1930s had an estimated 100 to 250 thousand nesting pairs of wading birds, but today these colonies only support several hundred to several thousand pairs (Ogden, 1994).

### **Wildlife Viewing Opportunities**

Wildlife viewing activities contributed approximately \$3.1 billion in retail sales to the Florida economy in 2006 with a total estimated economic effect of \$5.2 billion (Southwick and Allen, 2008). It is estimated that southwest Florida has close to 2000 species of birds, fish, mammals, and other animals (Estevez, 1998). Viewing this diverse wildlife enhances the visitor experience for all tourists, even those who did not travel specifically to view wildlife. Travel specifically devoted to bird watching constitutes one of the largest wildlife viewing activities (Carver, 2009), and the coastal wetlands and mangrove forests of the southwest coast provide prime opportunities for viewing the diverse community of birds and other animals that utilize the habitat (Estevez, 1998; Montague and Wiegert, 1990; Odum et al.,1982). According to Carver (2009), waterfowl and birds of prey are the largest categories of birds watched away from the home, and these types of birds are abundant in the southwest coastal marshes. In addition, numerous species of birds use the wetlands as wintering or stop-over sites during their annual migration (Odum et al., 1982).

### **Recreational and Commercial Fishing**

Mangroves provide a critical habitat in the life cycle of many important commercial and recreational fishes as both shelter and detritus-based food source (Estevez, 1998; Heald et al.,1984; Lugo and Snedaker, 1974; Odum et al., 1982). Important commercial and/or recreational species that rely on the mangrove-based food source include oysters, blue crabs, Caribbean spiny lobsters, pink shrimp, snook, mullet, menhaden, red drum, spotted sea trout, snapper, tarpon, ladyfish, jacks, and others (Odum et al., 1982). Salt marshes also serve as important nursery and feeding grounds for estuarine animals (Montague and Wiegert, 1990).

### **Quality and Aesthetics of the Shoreline**

Florida Statute 161.053 identifies beaches as "one of the most valuable natural resources of Florida." The barrier islands in Lee County include over 50 miles of beaches that are enjoyed by visitors and residents and provide a significant income from tourism (Murley et al., 2003). In addition to these beaches, Cape Sable is lined by beaches designated as wilderness by the National Park Service and attracts "back country" visitors who wish to see pristine beaches in the absence of nearby urban areas. The salt marshes in this region provide a sense of wilderness (Montague and Wiegert, 1990) that is also valued by visitors and residents. The mangrove shorelines of the Ten Thousand Islands, Everglades, and Whitewater Bay regions provide a unique scenic vista for visitors to enjoy the myriad waterways and islands of the southwest coast while boating, fishing, or wildlife viewing (Odum et al., 1982; Odum and McIvor, 1990). The mangrove coast from Flamingo (at the southeastern edge of the Cape Sable Peninsula) to Chokoloskee (northern end of the Everglades Province) is part of the largest wilderness area east of the Mississippi River. The intangible psychological value of the existence of such wilderness areas is difficult to quantify (Wegner and Pascual, 2011); even people who never visit this coast are inspired by photographs of the landscape and animals and place value in continued protection of this wilderness region (Montague and Weigert, 1990).

#### **Environmental Education and Research**

The coastal wetlands provide an opportunity to teach students and the general public about the environment and ecological concepts. The position of the wetlands at the transition between freshwater and marine environments provides an opportunity to examine the interaction between the adjacent environments (O'Neal, 1995) and learn about connections between the land and sea. The Rookery Bay Environmental Learning Center facility highlights this aspect of the coastal wetlands. This accessibility and confluence of environments also make the wetlands valuable areas for scientific research.

### **Carbon Sequestration**

Coastal wetlands provide globally important carbon reservoirs, and the most carbon sequestration occurs in tropical and subtropical wetlands (Mitsch et al., 2013). Twilley et al. (1986) estimate that the litter fall in fringing mangrove swamps of South Florida ranges between 1.86-12.98 metric tons ha-1 yr-1. These environments sequester more carbon per unit area (averaging 210 g CO<sub>2</sub> m<sup>-2</sup> yr<sup>-1</sup>) than northern peatlands (averaging 20-30 g CO, m<sup>-2</sup> yr<sup>-1</sup>) and release less methane gas because of the abundant presence of sulfates (Chmura et al., 2003). Although the coastal wetlands are a net sink for carbon, they do export organic matter to other marine systems (Ewel et al., 1998; Odum et al., 1982). Granek et al. (2009) demonstrated that filter feeders such as sponges, bivalves, and corals consume and assimilate mangrove-based organic matter when in proximity to mangrove forests.

### **Nutrient Regulation and Filtration for Wastewater** and Stormwater Runoff

Mangroves and coastal marsh systems generally act as filters or traps for a number of elements, including nitrogen, phosphorus, trace elements, and heavy metals through combined interaction of the plants themselves, the soils, and the organisms that live there (Odum and McIvor, 1990; Estevez, 1998; Sklar and Browder, 1998). These elements may be stored in the wetlands for many years. This filtration reduces the amount of nutrients and potential pollutants entering the estuaries and marine system via runoff (Estevez, 1998; Sklar and Browder, 1998).

### **Attributes We Can Measure**

To assess the health of the coastal wetlands and determine how they are responding to sea-level rise, climate change, and land use pressures, researchers can measure key attributes of the system.

- Spatial extent
- Habitat diversity and connectivity
- Primary and secondary productivity
- Species composition (including exotics)
- Hydrology and water quality

### **Spatial Extent**

Remote sensing techniques, linked to strategic groundsurveying and geographic information systems analyses provide valuable assessment and management tools for understanding changes to the spatial extent of the coastal wetlands. The southwest coast of Florida ranks as the highest percentage of coastal wetlands in the country (Field et al., 1991) and has the most extensive mangrove forest in the United States (Johnston et al., 1991; Spalding et al., 1997). This distribution is determined by the climate, geology, geography, and hydrography of the region. Because the majority of southwest Florida coastal wetlands are protected lands, this region has not suffered the significant declines seen on the east coast and in the Florida Keys due to land development (Spalding et al., 1997). In fact, Krauss et al. (2011) have documented a 35 percent expansion of mangrove coverage in the Ten Thousand Islands province between 1927 and 2005, which they speculated may be due to rising sea level. This increase in mangroves, however, is causing a decline in the saltwater marshes, a habitat utilized by many foraging birds (Krauss et al., 2011). It is important to monitor changes in distribution and spatial extent following storms and over the coming decades to determine responses to sea level-rise and climate change.

### **Habitat Diversity and Connectivity**

In the coastal wetlands, the vertical habitat structure ranges from below the water surface in the muddy substrates of the creeks and inlets to the canopy of the forest. Moving inland from the water line, transitions occur from dense mangroves to open marshes; near the transition to freshwater, hardwood hammocks exist along the ecotone boundaries. For the aquatic habitats, salinity ranges from fresh to marine and from intermittent seasonal pools to persistent creeks and channels.

The connectivity of the sub-environments of the coastal wetlands to each other, and of the coastal wetlands to the upstream freshwater and terrestrial and downstream marine systems, is critical to the movement of organisms and the cycling of materials through the system (Odum et al.,. 1982). Movement of water through the system transports mangrove propagules and seeds, delivers nutrients, and flushes out sulfides and salts from the sediment pore water (Lugo and Snedaker, 1974; Odum and McIvor, 1990). The cycling of nutrients determines the productivity of the ecosystem with the most productive and well developed mangrove forests being located along the riverine systems delivering nutrients from the upland environments (Twilley et al., 1986). Movement of the wetland detritus out into the creeks, inlets, and estuaries affects the productivity and biotic diversity of these aquatic systems (Odum and McIvor, 1990). Construction of canals, diversion of water, and upland drainage or impoundment impacts the coastal wetlands by altering the flow of materials and forming physical barriers to migration (Carter et al., 1973; Davis et al., 2005; Lugo and Snedaker, 1974).

### **Primary and Secondary Productivity**

Measurements of primary productivity can be made using gas exchange, litter fall, changes in tree diameter, or other methods (Odum et al., 1982; Twilley et al., 1986), and provide a means of assessing the health of the wetlands and determining if changing pressures are affecting their ecological responses. Mangroves are among the world's most productive ecosystems compared to other forests, wetlands, and agricultural systems (Odum et al., 1982; Odum and McIvor, 1990). Forest type, tidal exchange (including movement of water through the soil and root systems), salinity of the water, and nutrient availability are key factors in determining mangrove productivity (Carter et al.,1973; Lugo and Snedaker, 1974; Odum et al., 1982; Twilley et al., 1986). Measurements of net primary productivity in several locations in the southwest coastal zone range from 2.8 gC/m<sup>2</sup>/day for a red mangrove forest to 7.5 gC/m<sup>2</sup>/day for a mixed stand of red, black, and white mangroves (Lugo and Snedaker, 1974). Higher rates of net primary productivity are reported in coastal areas that are frequently well-flushed and that are exposed to higher nutrient concentrations (Lugo and Snedaker, 1974), but other studies indicate this response is dependent on species type and a number of other variables (Odum et al., 1982; Odum and McIvor, 1990; Twilley et al., 1986).

Biomass is one measure of organic production in the mangrove ecosystem, and it can be a useful tool for comparing systems; however, many variables affect biomass (Carter et al., 1973; Lugo and Snedaker, 1974; Odum et al., 1982), and estimates of biomass in mangroves often exclude the root structures (Odum and McIvor, 1990). Different species of mangroves partition biomass very differently, and their responses are affected by a number of factors including age of the forest, stand history (e.g., hurricane impacts), structural differences, tidal transport, nutrients, etc. (Lugo and Snedaker, 1974; Odum et al., 1982).

The mangrove forests are a critical component of estuarine productivity in the southwest coastal zone beginning with the introduction of detritus into the system (Carter et al., 1973; Odum and McIvor, 1990). Changes in the net primary production of the ecosystem can have significant impacts on the secondary productivity of the system (Carter et al., 1973). Reduction in detrital output reduces invertebrate, foraging fish, predatory fish, and bird populations as the impacts are felt up the food chain (Carter et al., 1973). In addition, because the coastal wetlands serve as a nursery for many marine species, the impacts are felt beyond the immediate community (Lugo and Snedaker, 1974). Species such as the pink shrimp (Farfantepenaeus duorarum) and many sport and commercial fish are directly affected by the productivity of the coastal wetlands (Lewis et al.,1988).

### **Species Composition (Including Exotics)**

The coastal wetlands contain a mixture of mangrove species along with varying occurrences of emergent (e.g., Eleocharis spp. and sawgrass) and submerged (e.g., manatee grass and Chara) aquatic vegetation (e.g., Lugo and Snedaker, 1974). The structure and dynamics of the habitat are determined by the mix of plant communities (Lugo and Snedaker, 1974; Odum and McIvor, 1990) which, in turn, influences the composition of invertebrate and vertebrate assemblages. The prop roots of the red mangroves (Rhizophora mangle) provide habitat for numerous invertebrate and fish species, including juvenile Caribbean spiny lobsters (Panulirus argus) and pink shrimp (Odum et al., 1982; Kaplan, 1988). The infrequently flooded zones of the black mangrove forest are inhabited by fish specifically adapted to tolerate these extremes (Odum et al., 1982). The canopy of the mangrove forest provides extensive nesting opportunities for passerine and non-passerine birds, and the diverse environments of the coastal wetlands attract wading birds, surface feeders, and divers. Utilizing the forest floor and channels are the larger organisms, the reptiles and mammals that feed on all the diverse fauna and flora present in the system. Twelve

Table 1. Species listed as either threatened or endangered by the U.S. Fish and Wildlife Service that utilize the southwest Florida wetlands according to the National Park Service.

American crocodile	Crocodylus acutus	Threatened
Bald eagle	Haliaeetus leucocephalus	Delisted Monitored
Garber's spurge	Chamaesyce garberi	Threatened
Green sea turtle	Chelonia mydas	Endangered
Hawksbill sea turtle	Eretmochelys imbricata	Endangered
Kemp's Ridley sea turtle	Lepidochelys kempii	Endangered
Leatherback sea turtle	Dermochelys coriacea	Endangered
Loggerhead sea turtle	Caretta caretta	Threatened
Piping plover	Charadrius melodus	Threatened
Roseate tern	Sterna dougallii dougallii	Threatened
Smalltooth sawfish	Pristis pectinata	Endangered
West Indian manatee	Trichechus manatus	Endangered
Wood stork	Mycteria americana	Endangered

vertebrate species listed by the U.S. Fish and Wildlife Service as endangered or threatened use the coastal wetlands of southwest Florida (Table 1).

Disturbances in the habitat structure caused by sea-level rise, changes in freshwater supply, fire, storms, or other factors provide opportunities for invasive species to become established in the environment. The direct impacts of these invasive plant and animal species on the coastal wetlands are not well understood, but a study of invasive plant species in Florida has found that they can alter the geomorphology, hydrology, biogeochemistry, and community composition of an area (Gordon, 1998).

Exotic plants in the coastal wetlands include Brazilian pepper (Schinus terebinthifolius), Asian nakedwood/ lather leaf (Colubrina asiatica), Australian pine (Casuarina equisetifolia), and many others (CISMA, 2009), and it is important to monitor changes in their distribution and abundance. Brazilian pepper is becoming particularly problematic; in the entire greater Everglades ecosystem it expanded from ~37,000 acres to ~57,000 acres between 2005 and 2008 (CISMA, 2009). Old world climbing fern (Lygodium microphyllum) is increasing in the coastal wetland areas. Because of its ability to spread rapidly, it can smother whole communities of plants (SFWMD, 2003). Along the coastline of Biscayne Bay, several exotic species of Indo-Pacific mangroves are expanding and, because of the dispersion methods and low plant diversity of the native Florida mangroves, the potential exists for more widespread invasion (Fourgurean et al., 2009). Disturbances such as fire, storms, water impoundment, or changes in freshwater flow provide opportunities for non-native plants to expand in the coastal wetlands (Gunderson, 1994; Fourgurean et al., 2009; Smith et al., 1994; Thomas and Rumbold, 2006).

Exotic invertebrates may become an increasing problem in the future as conditions in the coastal wetlands change. The red-rimmed melania snail (Melanoides tuberculatus) has been found in the dwarf mangrove region in the Whitewater Bay area (Wingard et al., 2009). This species is native to southeast Asia, but has been found in South Florida since 1971 (Russo, 1973). It can be harmful to human populations and animal populations because of a number of parasites that use the species as a host (Wingard et al., 2008). A concern for the region is that although it is a freshwater species in its native habitat, it has been adapting to estuarine conditions in South Florida (Wingard et al., 2008; Murray et al., 2010). As temperatures increase over the next century, this species may expand its range and compete for resources with the native snail populations and may become a vector for human and wildlife diseases.

### **Hydrology and Water Quality**

Coastal wetlands are influenced strongly by the quantity and quality of water available. Hydrologic parameters are monitored throughout the coastal wetlands provinces by an array of automated hydrostations, many of which are telemetered and provide real-time data. Typically, these hydrostations collect water level, salinity, temperature, and rainfall. Some also collect flow volumes using Doppler radar technology (http://waterdata.usgs.gov/nwis/qwdata?). Water level in the coastal wetlands is controlled by several factors and follows a stereotypic annual cycle as presented in Figure 4 (Robinson *et al.*, 2011). These data and the salinity data were collected using a Hach brand sensor and a Campbell brand recorder by J.J. Lorenz (unpublished data). Collection methods and quality control standards followed those of Lorenz (1999) and Lorenz and Serafy (2006).

Starting with the wet season in June, water levels increase throughout the summer months, peaking in late September or early October. Water levels typically decline through October and November, culminating in dry season conditions from January through April or May. One underlying cause of this cycle is seasonal changes in sea surface elevation caused by thermal expansion of the Gulf of Mexico during summer months and subsequent contraction during the winter (Marmar, 1954; Stumpf and Haines, 1998). Rainfall patterns are also seasonal, with 60 percent of the rainfall occurring from June to September and only

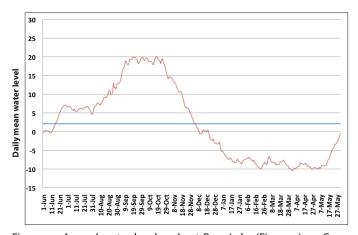


Figure 4. Annual water level cycle at Bear Lake (Figure 1) on Cape Sable for an averaged hydrologic year (June-May). Data are in centimeters and are relative to the ground level of the surrounding ephemeral wetlands such that zero represents the water depth at which these peripheral seasonal wetlands become dry. The daily mean water level was calculated from a 20-year period of record (1990-2010). The horizontal line represents overall mean water level for the period of record. Adapted from Robinson *et al.* (2011).

25 percent from November through April (Duever *et al.*, 1994), thereby augmenting the underlying water level cycle caused by sea surface elevation. Tropical weather systems and strong winds associated with cold fronts during winter months can cause short-term changes in water levels through wind-driven tides (Holmquist *et al.*, 1989). Wetlands closer to the Gulf of Mexico also experience changes in water level on a twice daily cycle through diurnal tides, while more isolated wetlands (e.g., the interior wetlands of Cape Sable and Shark River Slough) may not experience diurnal tides at all. Finally, water management practices can result in pulsed increases in water levels at a regional spatial scale due to the opening and closing of canal structures (Lorenz, 2000).

The annual salinity cycle in the coastal wetlands is inextricably linked to the water level cycle and follows a similar but inverted pattern (Figure 5; Robinson *et al.*, 2011). Salt concentrations are typically highest in late May or early June and rapidly decline with the onset of the wet season (Jiang *et al.*, 2011). With the exception of relatively brief pulses in salinity in the early wet season (that usually only occur in dry years), salinity remains low throughout the wet season and is typically at its annual minima from September through December. Salinity begins to pulse upward in December and typically a steady and sustained increase begins in January or February that continues through to the beginning of the wet season. The data in Figure 5 were collected at a hydrostation in the interior wetlands of Cape Sable, a region that is largely isolated from direct influence

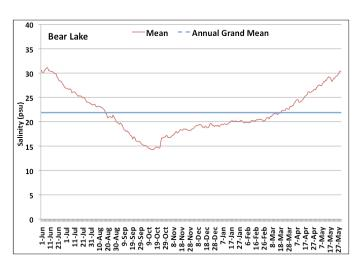


Figure 5. Annual salinity cycle at Bear Lake on Cape Sable for an averaged hydrologic year (June–May). The daily mean water level was calculated from a 10-year period of record (2000-2010). The horizontal line represents overall mean water level for the period of record. Adapted from Robinson *et al.* (2011).

of diurnal tides or water management influences. Although Figure 5 shows an example of the stereotypic annual salinity, the cycle itself varies from location to location based on the proximity to marine and freshwater influences. For example, mean salinity will be relatively low and the variability higher in areas closer to a freshwater source, while mean salinity will be relatively high and variability dampened when in proximity to the marine environment (Lorenz, 1999; Lorenz and Serafy, 2006).

Typically measured water quality parameters include monthly measurements of salinity, temperature, dissolved oxygen, pH, total phosphorus (TP), total nitrogen (TN), total organic carbon (TOC), nitrate (NO<sub>3</sub>), nitrite (NO<sub>2</sub>), ammonium (NH<sub>4</sub>), soluble reactive phosphorus (SRP), and chlorophyll-a. Water samples are generally collected by shipboard grab samples (in bottles) along a defined transect; however, there are some water quality platforms that collect bottled samples at pre-defined intervals and then the samples are analyzed for a subset of water quality parameters when the platforms are serviced. The shipboard grab samples are collected in deeper and more open areas of the coastal wetlands and adjacent marine environment, while the platforms can be placed in more constrained

areas such as narrow creeks and shallow basin forests. Water quality samples are analyzed by standardized methods (Boyer and Briceño, 2008) for the appropriate parameters based on how the data were collected. Through 2008, shipboard samples were collected systematically throughout all four provinces (Boyer, 2006). These data indicate that total phosphorus ranges from 0.005-4.02  $\mu$ M and total nitrogen from 1.5-213  $\mu$ M. The magnitude of these ranges is indicative of the innate variability within the ecosystem, as well as differences in land use across the region (Boyer, 2006). Table 2 provides the ranges of other water quality parameters.

Comparison of medians and variability of parameters among classes allowed large-scale generalizations as to the underlying differences in water quality in these regions of southwest Florida (Boyer, 2006). A strong gradient in estuaries from high nitrogen-low phosphorus in the south to low nitrogen-high phosphorus in the north was ascribed to marked differences in land use, freshwater input, geomorphology, and sedimentary geology along this tract (Boyer, 2006). These nutrient gradients are believed to be the result of changes in coastal geomorphology and watershed characteristics across the region (Boyer, 2006).

Table 2. Median, minimum, and maximum values for the most common water quality parameters (source: J. Boyer, Plymouth State University).

Variable	Median	Minimum	Maximum	n
Salinity (psu)	16.2	0.0	42.8	6299
Temperature (°C)	26.9	12.3	38.4	6280
DO (mg l <sup>-1</sup> )	5.8	0.3	24.4	6279
$NO_3^-(\mu M)$	0.66	0.01	19.17	6302
$NO_2^-(\mu M)$	0.16	0.005	9.94	6302
$NH_4^+$ ( $\mu M$ )	1.06	0.01	74.68	6302
TN (μM)	36.85	1.51	213.47	6299
ΤΡ (μΜ)	0.81	0.005	4.02	6287
SRP (µM)	0.086	0.001	2.138	6291
CHLA (µM)	2.93	0.11	45.11	6300
TOC (µM)	946.9	38.2	5334	6281
$Si(OH)_4(\mu M)$	59.25	0.1	228.57	1668
Turbidity (NTU)	3.97	0.06	107.81	6299

Another important factor influencing the water quality of the region is the geological setting. Sediments in the southern region are composed of carbonates but change to siliceous quartz sand around Cape Romano (Gleason et al., 1984). The process of biogenic carbonate formation acts to scavenge phosphorus from the water column (Bosence, 1989). Therefore, the more northern estuaries would be expected to be less phosphorus-limited than the southern. The ecological significance of these gradients is germane to effects of future hydrological restoration plans.

Odum et al. (1982) characterized the water quality of mangrove systems in Florida as "low micronutrient concentration (particularly phosphorous); relatively low dissolved oxygen and frequently increased water color and turbidity." They also indicated that these parameters were highly variable both temporally and spatially. These same characteristics apply to the broader scale of most coastal wetlands on the southwest coast of Florida (Davis et al., 2005; Barnes, 2005; Boyer, 2006). Historically, freshwater entering the coastal wetlands from the Everglades was very low in nutrients (Noe and Childers, 2007), and much of the nutrient load in the coastal system was provided by the marine environment through diurnal and winddriven tides (Davis et al., 2005; Childers et al., 2006). Agricultural runoff, urban storm water runoff, and water management practices have altered this condition upstream in the freshwater wetlands (Noe and Childers, 2007) and presumably are impacting portions of the coastal wetlands. The best example of this is the discharge of nitrogen and phosphorus-rich water from the Peace River to Charlotte Harbor, which is correlated with algal blooms, red tide, and blackwater events that have had profound effects on higher trophic levels on the SWFS (Heil et al., 2007).

Pesticide, herbicide, and pharmacological residues, as well as petroleum-based compounds, have been measured in these coastal wetlands (Rand and Gardinali, 2004; Carriger and Rand, 2008), but there is no long-term systematic sampling for these contaminants. The effect of these pollutants on the coastal wetland ecosystem is little understood but, given the common use of these products on nearby uplands, there are likely to be measurable impacts.

# **Drivers of Change in the Coastal Wetlands**

Climate, sea level, and bedrock geomorphology shaped the evolution of the southwest Florida coast over the last 7000 years (Wanless et al., 1994; Willard and Bernhardt, 2011). As rates of sea level rise decreased about 3000 years ago, the coastline stabilized, and the mangrove coast of today began to form (Willard and Bernhardt, 2011). During the 20th century, however, land use and water management practices have altered the movement of freshwater into the system and disrupted the balance between terrestrial and marine processes (McIvor et al., 1994). The primary drivers of change that will affect the coastal wetlands in the coming decades and centuries are water management practices and global climate changes (Davis et al., 2005). The coastal transition zone represents a region where sustainability is dependent upon a balance of forces, including climate, tidal fluctuation, runoff of freshwater and terrestrial nutrients, substrate, and wave energy (Odum and McIvor, 1990). Global climate models suggest significant increases in the rate of sea-level rise over the next 100 years (Allison et al., 2009; IPCC, 2007; Twilley et al., 2001). Rising sea level will affect the distribution of coastal ecotones and may result in a loss of coastal wetlands (Krauss et al., 2011; Wanless et al., 1994). In the Barrier Islands Province, development will prevent inland migration and, in the Ten Thousand Islands Province, the islands will likely disappear.

The faster the rate of sea-level rise, the less likely the mangrove forests and salt marshes can keep pace with the change (Wanless et al., 1994). Sea-level rise will also make the coastal wetlands more vulnerable to the impacts of storms, which may be more intense and more frequent in the future (IPCC, 2007). Land use and water management practices can either contribute to the pressures of global climate change or can help alleviate some of the impacts (Wanless et al., 1994).

## **Description of Pressures**

#### Altered Freshwater Flow – Quantity and Timing

Landscape alterations and water management practices that change natural flow patterns are one of the primary drivers in coastal ecosystems (Davis et al., 2005; Sklar and Browder, 1998). The balance between salt water influx from the marine systems and freshwater flow from the terrestrial systems defines the transitions within any coastal wetland environment. A 59 percent reduction in freshwater flow during the 20th century due to water management practices is indicated by an analysis of coral florescence (Smith et al., 1989), and a model based on paleosalinity estimates indicates freshwater flow was 2.5-4 times greater prior to 1900 compared to the late 20th century (Marshall et al., 2009). Changes in flow cause a cascade of changes to other key physical components of the ecosystems, including water depth, salinity, nutrients, and dissolved oxygen which, in turn, cause changes in biological components such as productivity, community structure, and species composition (Sklar and Browder, 1998). Altered freshwater flow patterns also have damaging consequences to eastern oysters (Crassostrea virginica) and, therefore, the entire oyster reef ecosystem (Volety et al., 2009).

Primary and secondary productivity of the entire system is affected by nutrients carried in the freshwater runoff. In the southwest coastal area of the Everglades, the altered freshwater regime delivers relatively high nutrient loads and has altered the hydroperiods, stimulating productivity and leading to the invasion of opportunistic native plants and invasive exotics (Sklar and Browder, 1998). Childers et al. (2006) found that reduced freshwater flow was associated with higher total phosphorus in the Shark River Slough mangrove estuaries. Volume of flow also is critical to productivity. There is an optimum flow level, below which nutrient deficiencies and soil oxidation can occur and above which abrasive flows and waterlogging of the wetlands can occur (Sklar and Browder, 1998).

#### **Sea-Level Rise**

The marshes and mangrove forests of the southwest coastal area of Florida developed and stabilized during the last 3000 years (Willard and Bernhardt, 2011), a period of relatively slow rates of sea-level rise averaging approximately 4 cm

per century in the region (Wanless et al., 2000). Since 1930, however, this rate has accelerated to approximately 20-40 cm per century (Wanless et al., 1994), which has led to a destabilization of the coastline. As the marine waters transgress into the marshes and mangroves, the ecotones shift landward (Wanless et al., 2000; Krauss et al., 2011; Jiang et al., 2011).

Model results suggest that the global rate of sea-level rise may accelerate further in the 21st century. The IPCC 2007 projections for worldwide sea-level rise range from 20-60 cm during the 21st century; however, these rates do not include factors such as ice sheet flow dynamics that could significantly increase the rate. The more recent Copenhagen Diagnosis (Allison et al., 2009) states that the IPCC (2007) report underestimated sea-level rise and that it may be as much as twice what has been projected. The Copenhagen Diagnosis states that "for unmitigated emissions [sea level rise] may well exceed 1 meter" by 2100, with an upper limit at approximately 2 meters.

#### **Frequency and Intensity of Storms**

The effects of hurricanes and their associated storm surges on mangroves and marshes have been studied following hurricanes Andrew in 1992 and Wilma in 2005. The combination of wind and storm surges have caused substantial die-off in the mangrove forests of the southwest Florida coast with a number of related effects, including increased erosion due to uprooting of the trees, increases in carbon and nutrients released into the waters, and repopulation of denuded areas by invasives (Smith et al., 1994, 2009; Wanless et al., 1994). Wanless et al. (1994) suggested that future "major hurricanes will cause dramatic steps of erosion, as well as overstepping of coastal wetland margins," because mangrove propagules are unable to take hold in the newly deepened erosional surfaces. These areas become intertidal mud flats, which may remain barren for years (Wanless et al., 1994) and, with rising sea level, will likely be converted to shallow estuarine environments (Smith et al., 2009).

The IPCC Summary Report for Policymakers (2007, p. 12) states that "it is likely that future tropical cyclones (typhoons and hurricanes) will become more intense, with larger peak wind speeds and more heavy precipitation associated with ongoing increases of tropical SSTs" [sea surface temperatures]. Models predict that rising tropical sea surface temperatures can lead to an increase in the number and intensity of tropical storms in the North Atlantic (Mann et al., 2009), and an increase of 1°C in global sea surface temperatures results in a 30 percent increase in category 4 and 5 storms worldwide (Elsner et al., 2008). The Copenhagen Diagnosis (Allison et al., 2009) discusses evidence of increased hurricane activity over the past decade and a global increase in the number of category 4 and 5 hurricanes. Such an increase in frequency and intensity of storms would accelerate losses of the coastal wetland environments of southwest Florida in the coming century.

Increases in the frequency of thunderstorms, particularly in the tropics and southeastern United States, also have been predicted in association with increased atmospheric temperatures (Trap et al., 2007; Aumann et al., 2008). In addition to wind and rainfall, thunderstorms play a role in fire generation in South Florida (Gunderson and Synder, 1994), and southwest Florida currently has one of the highest incidences of lightning strikes in the Unites States (Michaels et al. 1987). Given this combination of effects of increases to air and ocean temperatures, these factors have an indirect affect on the coastal wetlands of southwest Florida.

#### **Man-Made Channels**

Construction of canals and hardening of creek banks has a significant impact on coastal wetlands because it can cause ponding or impoundment behind the barriers, restricting sediment influx to the marshes and mangroves and promoting subsidence and saltwater intrusion (Sklar and Browder, 1998). Estevez (1998) discusses the impact of the channelization of the Caloosahatchee on Charlotte Harbor and the delivery of pulses of freshwater into the system.

The Cape Sable/Whitewater Bay Province is also affected by man-made channels. The interior wetlands of Cape Sable were historically isolated from the Gulf of Mexico, but early in the last century, five canals were dug through the marl ridge to drain and reclaim land for development, agriculture, and cattle grazing (Will, 1984). Historically the wetlands interior of these canals were freshwater (Allen, 1947; Will, 1984). By the 1950s, however, the wetlands were converted to open water and mangrove habitats by salt water intrusion through the canals, which was exacerbated by storm surges (Wanless and Vlaswinkel, 2005). All five of these canals were subsequently plugged with earthen dams during the late 1950s and early 1960s (Wanless and Vlaswinkel, 2005). In the late 1990s, two of these dams were breached and tidal forces expanded the canals from 5-7 m wide and less than 0.5 m deep to about 20 m wide and 3 m deep (Wanless and Vlaswinkel, 2005).

The resulting tidal exchange moved enough sediment from the interior wetlands on Cape Sable to accumulate sediment in Lake Ingraham at rates as high as 15 cm per year, resulting in nearly half of Lake Ingraham being filled to the low tide mark on the seaward side of the canals (Wanless and Vlaswinkel, 2005). Furthermore, these canals are believed to have degraded biological productivity of the interior wetlands. Dams on these two canals have been replaced with 100-foot thick steel and earthen structures; however, a third canal at the north end of Lake Ingraham failed in November 2007, probably as a result of damage sustained two years earlier during hurricanes Katrina and Wilma (Lorenz, personal observations and photographs). Two separate efforts were made to repair the breach but in late fall of 2009 the last repair failed. This canal is now as large as the two that were plugged. Earthen dams on the other two canals have also eroded over the years and water was observed seeping through one of these dams in August 2009. Unless measures are taken to plug the northern canal and bolster the two remaining dams, the damage to both the interior of Cape Sable and the exterior embayments will continue.

# **Mechanisms of Change: Description of Ecological Processes**

Climate change and associated sea-level rise are the most ubiquitous mechanisms of change. These drivers affect fire regime, rainfall accumulation, coastal salinity gradients and transgression, sediment supply, peat accretion, coastal nutrient dynamics, and tidal channel dynamics. Other drivers that influence these mechanisms of change include water management, stormwater runoff, urban development, tropical storms, and channelization not associated with water management.

#### **Fire Regime**

There are two sources of fire ignition: humans and lightning strikes. A number of factors including vegetation characteristics, biomass, surface water, soil moisture conditions, wind speed and direction, humidity, and rainfall control the extent and duration of a fire (Gunderson and Snyder, 1994). Natural fires are most common in the summer months due to an increase in lightning strikes (Duever et al., 1994; Hofstetter, 1984), but they tend to be more widespread at the beginning of the wet season (April or May) when the region is still dry and the lightning storms are just beginning. Wade et al. (1980) has correlated increased development with altered patterns and frequency of fires in nearby undeveloped areas. For the coastal wetlands, the human development factor is particularly important in the Barrier Islands area, somewhat in the Ten Thousand Islands, and much less so to the south.

Fires play an important role in the ecosystem. In the mangrove forests and marshes of the coastal wetlands, fires can result in subsidence by affecting the rates of peat accretion either by removing materials that will contribute to the peat or by directly burning the peat in the case of extreme fires (Davis et al., 2005; Smith et al., 1994). The altered landscape following the fire can provide an opening for invasives to take hold in the landscape or for a different native flora to move in (Gunderson, 1994). Conversely, periodic fires clear out dense shrubs, deterring succession and creating open areas where graminoid marshes can form (Hofstetter, 1984). In the case of the invasive Lygodium, the plant can actually alter the effects of a fire because the thick mats of the climbing fern blanket entire areas from the canopy down to the understory, allowing what normally would have been "ground fires" to jump up into the canopies, killing off trees that would have survived (SFWMD, 2003).

#### **Rainfall and Evaporation**

Seasonal patterns of rainfall and evaporation are an integral part of the South Florida ecosystem (Duever et al., 1994) and, although the impact of seasonal rainfall has been greatly altered by water management practices, the regional weather patterns still play a key role in the balance between the freshwater/saltwater interface in the coastal wetlands (Jiang et al., 2011; McIvor et al., 1994; Shomer and Drew, 1982). The IPCC 2007 report indicates that there will be a likely decrease in precipitation in subtropical land regions over the next century, but the relationship between overall precipitation and precipitation associated with the increased likelihood of hurricanes and changes in atmospheric temperature is unclear (Scavia et al., 2002). Predicted increases in global temperatures (IPCC, 2007; Allison et al., 2009) will lead to increased evaporation rates. Less rainfall and increased evaporation rates, combined with rising sea level discussed above, indicates there will be less freshwater available to the southwest Florida coastal wetlands in the future.

#### **Coastal Salinity Gradients**

Coastal salinity is a balance between the influx of freshwater through the canals, wetlands, and river systems, rainfall, and the marine processes. Wind, tides, and currents can drive marine water into the rivers, bays, and wetlands, leading to salinity increases (Jiang et al., 2011), while storms and releases of freshwater by water management can lower salinity. Canals can lead to salt water intrusion further inland, thereby expanding salt marshes and mangroves further inland (Wanless and Vlaswinkel, 2005) or changing the composition of the ecotones (Krauss et al., 2011).

#### **Coastal Transgression**

Predicted rising sea levels will greatly alter the type and spatial extent of the coastal wetlands (IPCC, 2007; Jiang et al., 2011; Wanless et al., 1994; Wanless et al., 2000). Wanless et al. (1994) indicate that wetland soil accretion is unlikely to keep pace with the rate of sea-level rise. Tropical storm winds and storm surges will likely destroy mangroves (and presumably other vegetation). With higher sea surface elevation, the establishment of new seedlings will be prevented (Wanless et al.,1994), thus creating larger tidal creeks. Higher tidal amplitude will expand these creeks and allow for saline waters to penetrate further into the wetlands, thus killing salt intolerant species further inland (Jiang et al., 2011). Where salt water intrusion occurs in peat soils, the wetlands are converted to open creeks, ponds, and basins (Wanless and Vlaswinkel, 2005) that may have SAV but cannot be considered wetlands. In marl wetlands, salt water intrusion results in a zone of lower productivity along the coastal margins of the wetland (Ross et al., 2002).

Collectively, these mechanisms of change will ultimately result in the loss of land along the coasts. In the southern three provinces, coastal wetlands will presumably move inland with concurrent loss of freshwater habitats further from shore (Davis et al., 2005). Shoreline hardening (e.g., seawalls, rip rap, etc.) and associated urban development in the northernmost province will prevent the migration of coastal wetlands inland. However, increased freshwater flow to the coastal wetlands associated with Everglades restoration may prevent or mitigate some of these impacts (Davis et al., 2005; Jiang et al., 2011; Lorenz and Freeza, 2011).

#### **Sediment Supply**

The primary sources of sediment to the coastal wetlands are marine deposits that wash ashore during storm surges, peat production by mangroves and coastal marshes, and sediment carried to the coast from inland (Krauss et al., 2003; Odum et al., 1982; Sklar and Browder, 1998). In a study conducted in Micronesia, mangrove forests have been shown to capture and stabilize the sediments, and this process may have implications in mitigating the effects of sea-level rise along the southwest Florida coast (Krauss et al., 2003). A concern is that diverting or limiting freshwater flow affects the sediments carried by the rivers, which affects the supply of raw materials to maintain or build up the coast and nutrients to promote plant growth, factors especially important in allowing the coastal wetlands to keep pace with rising sea levels (Sklar and Browder, 1998).

#### **Mangrove Production and Peat Accretion**

Wanless et al. (1994) estimated that mangroves can accumulate peat up to 30 cm per century; Davis et al. (2005) estimated 20-60 cm per century. However, if the rates of sea-level rise surpass the ability of the mangroves to keep pace, Wanless et al. (2000) predicts "catastrophic loss of the coastal mangrove fringe" and inundation and/or erosion of the low-lying coastal wetlands. Undeveloped land allows for natural migration of the mangroves and marshes inland as sea level rises (Scavia et al., 2002). Within the Everglades Province, these changes will probably result in the landward expansion of the red mangroves and a possible loss of species diversity within the forests as the salt-tolerant species invade the upland freshwater ecotones (Jiang et al., 2011). In the Barrier Islands, Ten Thousand Islands, and Cape Sable areas, the ability of the mangroves and marshes to retreat is limited because of island physiography or urban development. In these regions, complete loss of the ecotone is possible. There is some speculation that increased air, soil, and water temperatures could stimulate growth and the expansion of salt marshes and mangrove forests as the southern excursion of low temperature events retreat northward (Scavia et al., 2002).

#### **Coastal Nutrient Dynamics**

Mangroves and coastal marsh systems generally act as filters or traps for a number of elements, including nitrogen, phosphorus, trace elements, and heavy metals through combined interaction of the plants themselves, the soils, and the organisms that live there (Odum and McIvor, 1990; Estevez, 1998; Sklar and Browder, 1998). These elements may be stored in the wetlands for many years. This filtration reduces the amount of nutrients and potential pollutants entering the estuaries and marine system via runoff (Estevez, 1998; Sklar and Browder, 1998).

#### **Tidal Channel Dynamics**

As stated previously, flushing and flow of water are critical components of the mangrove forests and tidal wetlands. The tidal channels carry marine waters and phosphorus into the forests and wetlands (Davis et al., 2005) and flush organic matter out into the estuaries and marine environment (Odum and McIvor, 1990). The most productive systems occur where the most flushing of fresh and tidal waters occurs (Twilley et al., 1986). The extent of the tidal reach also affects the distribution of the plant species and the community structure (Odum and McIvor, 1990; Jiang et al., 2011). Many tidal channels were lost to sediment infilling in the 20th century, partly in response to rising sea level and changes in freshwater delivery to the coast (Davis et al., 2005). Restoration of more natural flow rates may reopen these channels, but rising sea level will affect the patterns of connectivity throughout the coastal wetlands (Davis et al., 2005).

### **Research Directions**

Remote sensing techniques will play a big role in monitoring and assessing the response of the coastal wetlands to sea-level rise, climate change, storms, invasive species, alterations of freshwater flow, and other factors (Kuenzer et al., 2011). By using ground-truthing and training datasets, Landsat images can be used to determine changes in the spatial extent of mangroves (Alatorre et al., 2011) and to monitor shoreline erosion (Yu et al., 2011). Responses of vegetation to changes in quantity and quality of available water and recovery from storms can be measured through spectral analyses (Lagomasino et al., 2011; Wang, 2012). In addition to mapping mangrove type and distribution, synthetic aperture radar has also been used to determine mangrove health and to estimate the above-ground biomass and carbon storage capacity for mangrove ecosystems (Fatoyinbo et al., 2011). Elevation data from the Shuttle Radar Topography Mission, in combination with airborne light detection and ranging (LIDAR) technology, has been used to estimate mean tree height and to produce a map of the standing biomass of the mangrove forests along the southwest coast of Florida (Simard et al., 2006). LIDAR has also been used to detect small-scale changes, such as gaps caused by storms, frost events, lightning, or other factors that may have an impact on forest regeneration (Zhang, 2008).

To provide a longer time series, future satellite imagery and remote sensing techniques can be digitally compared to georectified historic maps and aerial photos (images and data available at http://sofia.usgs.gov/publications/ ofr/02-204/html/mosaic.html). Comparison of recent aerial photographs to historical charts has indicated a retreat of the shoreline near the mouth of Shark River Slough of 250-500 m between 1889 and 2004 and has highlighted different patterns of change in the northern and southern sections of the southwest Florida coastline (Smith et al.,

2010). In addition, shifts in habitat at Cape Sable have been documented (Smith et al., 2010). These historic databases serve as a baseline of comparison for future researchers using remote sensing techniques.

Carbon and nutrient cycling in the coastal wetlands are also receiving a lot of attention in recent studies, in part because they serve as both a carbon sink and a producer of methane gas. An investigation by Mitsch et al. (2013) indicates that "almost all wetlands are net radiative sinks when balancing carbon sequestration and methane emissions." Information on factors that regulate the distribution and productivity of the mangroves and coastal marshes is needed, for example, hydroperiods, soil composition, accretion and elevation, and nitrogen cycling (Rivera-Monroy et al., 2011). Stable isotopic studies can be used to determine the sources of organic matter in the coastal wetlands and to trace the movement of materials through food webs (Rivera-Monroy et al., 2011).

These techniques, along with emerging technology, will allow for relatively rapid and easy assessment of changes or loss of wetland habitats along the southwest coast of Florida. By monitoring these changes, management decisions that impact these wetlands can be more informed and adaptable to protecting these ecologically and socially important coastal habitats.

## **Acknowledgments**

We thank Peter Frezza and Joe Boyer in assisting with hydrologic and water quality data presented in the manuscript, and we thank Tom Smith, Deb Willard, and Christopher Bernhardt for their reviews and thoughtful comments on this manuscript.

### References

- Alatorre, L.C., R. Sánchez-Andrés, S. Cirujano, S. Beguería, and S. Sánchez-Carillo. 2011. Identification of mangrove areas by remote sensing: The ROC curve technique applied to the northwestern Mexico coastal zone using Landsat imagery. Remote Sensing, 3(8):1568-1583.
- Allen, R.P. 1947. The Flame Birds. Dodd, Mead and Company, New York, NY, 231 pp.
- Allison, I., N.L. Bindoff, R.A. Bindschadler, P.M. Cox, N. de Noblet, M.H. England, J.E. Francis, N. Gruber, A.M. Haywood, D.J. Karoly, G. Kaser, C. Le Quéré, T.M. Lenton, M.E. Mann, B.I. McNeil, A.J. Pitman, S. Rahmstorf, E. Rignot, H.J. Schellnhuber, S.H. Schneider, S.C. Sherwood, R.C.J. Somerville, K. Steffen, E.J. Steig, M. Visbeck, and A.J. Weaver. 2009. The Copenhagen Diagnosis, 2009: Updating the World on the Latest Climate Science. The University of New South Wales Climate Change Research Centre (CCRC), Sydney, Australia, 60 pp.
- Ashton, D.C., and D.B. Eggleston. 2008. Juvenile fish densities in Florida Keys mangroves correlate with landscape characteristics. Marine Ecology Progress Series, 362:233-243.
- Aumann, H.H., A. Ruzmaikin, and J. Teixeira. 2008. Frequency of severe storms and global warming. Geophysical Research Letters 35(19):L19805 (doi:10.1029/2008GL034562), 4 pp.
- Badola, R., and S.A. Hussain. 2005. Valuing ecosystem functions: An empirical study on the storm protection function of Bhitarkanika mangrove ecosystem, India. Environmental Conservation, 32:85-92.
- Barbier, E.B., E.W. Koch, and B.R. Silliman. 2008. Coastal ecosystembased management with nonlinear ecological function and values. Science, 319:321-323.
- Barnes, T. 2005. Caloosahatchee Estuary conceptual ecological model. Wetlands, 25(4):884-897.
- Bosence, D. 1989. Biogenic carbonate production in Florida Bay. Bulletin of Marine Science, 44:419-433.
- Boyer, J.N. 2006. Shifting N and P limitation along a north-south gradient of mangrove estuaries in South Florida. Hydrobiologia, 569:167-177.
- Boyer, J.N., and H.O. Briceño. 2008. FY2007 Annual Report of the South Florida Coastal Water Quality Monitoring Network. SFWMD/ SERC Cooperative Agreement #4600000352. SERC Tech. Rep. T-351 (available at http://serc.fiu.edu/wqmnetwork/Report%20 Archive/2007\_CWQMN.pdf).
- Cannicci, S., D. Burrows, S. Fratini, T.J. Smith, III, J. Offenberg, and F. Dahdouh-Guebas. 2008. Faunal impact on vegetation structure and ecosystem function in mangrove forests: A review. Aquatic Botony, 89(2):186-200.
- Carlton, J.M. 1974. Land-building and stabilization by mangroves. Environmental Conservation, 1:285-294.
- Carriger, J.F., and G.M. Rand. 2008. Aquatic risk assessment of pesticides in surface waters in and adjacent to the Everglades and Biscayne National Parks, I: Hazard assessment and problem formulation. Ecotoxicology, 17:660-679.

- Carter, M.R., L.A. Burns, T.R. Cavinder, K.R. Dugger, P.L. Fore, D.B. Hicks, H.L. Revells, and T.W. Schmidt. 1973. Ecosystems analysis of the Big Cypress swamp and estuaries. U.S. Environmental Protection Agency, Region IV, Atlanta GA, Report EPA 904/9-74-002.
- Carver, E. 2009. Birding in the United States: A demographic and economic analysis. Addendum to the 2006 national survey of fishing, hunting and wildlife associated recreation. U.S. Fish and Wildlife Service Report 2006-4.
- Childers, D.L., J.N. Boyer, S.E. Davis, C.J. Madden, D.T. Rudnick, and F.H. Sklar. 2006. Relating precipitation and water management to nutrient concentrations in the oligotrophic "upside-down" estuaries of the Florida Everglades. Limnology and Oceanography, 51:602-616.
- Chmura, G.L., S.C. Anisfeld, D.R. Cahoon, and J.C. Lynch. 2003. Global carbon sequestration in tidal saline wetland soils. Global Biogeochemical Cycles, 17:22-1 to 22-12.
- CISMA (Everglades Cooperative Invasive Species Management Area). 2009. Available at http://www.evergladescisma.org.
- Comp, G.S., and W. Seaman, Jr. 1985. Estuarine habitat and fishery resources of Florida, In Florida Aquatic Habitat and Fishery Resources, W. Seaman, Jr. (ed.). Florida Chapter of the American Fisheries Society, Eustis, FL, 337-435.
- Davis, S.M., D.L. Childers, J.J. Lorenz, H.R. Wanless, and T.E. Hopkins. 2005. A conceptual model of ecological interactions in the mangrove estuaries of the Florida Everglades. Wetlands, 25(4):832-842.
- Duever, M.J., J.F. Meeder, L.C. Meeder, and J.M. McCollom. 1994. The climate of south Florida and its role in shaping the Everglades ecosystem. In Everglades: The Ecosystem and Its Restoration, S.M. Davis and J.C. Ogden (eds.). St. Lucie Press, Boca Raton, FL, 225-248.
- Elsner, J.B., J.P. Kossin, and T.H. Jagger. 2008. The increasing intensity of the strongest tropical cyclones. Nature, 455:92-95.
- Estevez, E. 1998. The story of the greater Charlotte Harbor watershed. Charlotte Harbor National Estuary Program, Fort Myers, FL, 144 pp.
- Ewel, K.C., R.R. Twilley, and J.E. Ong. 1998. Different kinds of mangrove forests provide different goods and services. Global Ecology and Biogeography Letters, 7:83-94.
- Fatoyinbo, T.E., W. Cornforth, N. Pinto, M. Simard, and N. Pettorelli. 2011. Measuring mangrove type, structure, and carbon storage with USAVSAR and ALOS/PALSAR data. American Geophysical Union, Fall Meeting 2011, Abstracts, n.B21C-0266.
- Field, D.W., A.J. Reyer, P.V. Genovese, and B.D. Shearer. 1991. Coastal wetlands of the United States: An accounting of a valuable national resource. NOAA Special Report, 59 pp.
- Fourqurean, J.W., T.J. Smith, III, J. Possley, T.M. Collins, D. Lee, and S. Namoff. 2009. Are mangroves in the tropical Atlantic ripe for invasion? Exotic mangrove trees in the forests of South Florida. Biological Invasions, 12:2509-2522.
- Fry, B., and T.J. Smith, III. 2002. Stable isotope studies of red mangroves and filter feeders from the Shark River estuary, Florida. Bulletin of Marine Science, 70:871-890.

- Gleason, P.J., A.D. Cohen, H.K. Brooks, P. Stone, R. Godrick, W.G. Smith, and W. Spackman. 1984. The environmental significance of Holocene sediments from the Everglades and saline tidal plain. In Environments of South Florida: Present and Past II, P.L. Gleason (ed.). Miami Geological Society, 297-351.
- Gordon, D.R. 1998. Effects of invasive, non-indigenous plant species on ecosystem processes: Lessons from Florida. Ecological Applications, 8:975-989.
- Granek, E.F., J.E. Compton, and D.L. Phillips. 2009. Mangrove exported nutrient incorporation by sessile coral reef invertebrates. Ecosystems, 12(3):462-472.
- Gunderson, L.H. 1994. Vegetation of the Everglades: Determinants of community composition. In Everglades: The Ecosystem and Its Restoration, S.M. Davis and J.C. Ogden (eds.). St. Lucie Press, Boca Raton, FL, 323-340.
- Gunderson, L.H., and J.R. Snyder. 1994. Fire patterns in the southern Everglades. In Everglades: The Ecosystem and Its Restoration, S.M. Davis and J.C. Ogden (eds.). St. Lucie Press, Boca Raton, FL, 291-305.
- Heald, E.J., W.E. Odum, and D.C. Tabb. 1984. Mangroves in the estuarine food chain. In Environments of South Florida: Past and Present II, P.J. Gleason (ed.). Miami Geological Society, Coral Gables, FL, 149-156.
- Heil, C.A., M. Revilla, P.M. Gilbert, and S. Murasko. 2007. Nutrient quality drives differential phytoplankton community composition on the southwest Florida shelf. Limnology and Oceanography, 52:1067-1078.
- Hofstetter, R.H. 1984. The effect of fire on the pineland and sawgrass communities of southern Florida. In Environments of South Florida: Past and Present II, P.J. Gleason (ed.). Miami Geological Society, Miami, FL, 465-476.
- Holmquist, J.G., G.V.N. Powell, and S.M. Sogard. 1989. Sediment, water level, and water temperature characteristics of Florida Bay's grasscovered mud banks. Bulletin of Marine Science, 44:348-364.
- IPCC (Intergovernmental Panel on Climate Change). 2007. Summary for Policymakers. In Climate Change 2007: The Physical Science Basis. Contribution of Working Group I to the Fourth Assessment Report of the Intergovernmental Panel on Climate Change (IPCC AR4), S. Solomon, D. Qin, M. Manning, Z. Chen, M. Marquis, K.B. Averyt, M. Tignor, and H.L. Miller (eds.). Cambridge University Press, Cambridge, UK and New York, NY, 996 pp.
- Jiang, J., D.L. DeAngelis, T.J. Smith, S.Y. Teh, and H.L. Koh. 2011. Spatial pattern formation of coastal vegetation in response to external gradients and positive feedbacks affecting soil porewater salinity: A model study. Landscape Ecology, 27(1):109-119 (doi:10.1007/s10980-011-9689-9).
- Johnston, J.B., M.C. Watzin, J.A. Barras, and L.R. Handley. 1991. Gulf of Mexico coastal wetlands: Case studies of loss trends. In Our Living Resources, E.T. LaRoe et al. (eds.). Department of Interior, National Biological Service, Washington, DC, 269-272.
- Kaplan, E.H. 1988. A Field Guide to Southeastern and Caribbean Seashores. Houghton Mifflin Co., Boston, 173-197.

- Keller, B.D., and B.D. Causey. 2005. Using satellite imagery and environmental monitoring to interpret oceanographic influences on estuarine and coastal waters. In Estuarine Indicators, S.A. Bortone (ed.). CRC Press, Boca Raton, FL, 53-61.
- Krauss, K.W., J.A. Allen, and D.R. Cahoon. 2003. Differential rates of vertical accretion and elevation change among aerial root types in Micronesian mangrove forests. Estuarine, Coastal and Shelf Science, 56:251-259.
- Krauss, K.W., A.S. From, T.W. Doyle, T.J. Doyle, and M.J. Barry. 2011. Sea-level rise and landscape change influence mangrove encroachment onto marsh in the Ten Thousand Islands region of Florida, USA. Journal of Coastal Conservation, 15(4):629-638.
- Kuenzer, C., A. Bluemel, S. Gebhardt, T. Vo Quoc, and S. Dech. 2011. Remote sensing of mangrove ecosystems: A review. Remote Sensing, 3:878-928.
- Kushlan, J.A., and P.C. Frohring. 1985. Decreases in the brown pelican population in southern Florida. Colonial Waterbirds, 8(2):83-95.
- Lagomasino, D., R.M. Price, and P.K. Campbell. 2011. Monitoring hydrogeochemical interactions in coastal mangroves in Everglades National Park using field spectroscopy and remote sensing. American Geophysical Union, Fall Meeting 2011, Abstracts, n. H11L-01.
- Lewis, R.R., R.G. Gilmore, D.W. Crewz, and W.E. Odum. 1988. Mangrove habitat and fishery resources of Florida. In Florida Aquatic Habitat and Fishery Resources. Florida Chapter of the American Fisheries Society, Eustis, FL, 281-336.
- Light, S.S., and J.W. Dineen. 1994. Water control in the Everglades: A historical perspective. In Everglades: The Ecosystem and Its Restoration, S.M. Davis and J.C. Ogden (eds.). St. Lucie Press, Boca Raton, FL, 47-84.
- Lodge, T.E. 2010. The Everglades Handbook: Understanding the Ecosystem, 3rd edition. CRC Press, Boca Raton, FL, 422 pp.
- Lorenz, J.J. 1999. The response of fishes to physicochemical changes in the mangroves of northeast Florida Bay. Estuaries, 22:500-517.
- Lorenz, J.J. 2000. Impacts of water management on roseate spoonbills and their piscine prey in the coastal wetlands of Florida Bay. Ph.D. Dissertation, University of Miami, paper 3866.
- Lorenz, J.J., and J.E. Serafy. 2006. Changes in the demersal fish community in response to altered salinity patterns in an estuarine coastal wetland: Implications for Everglades and Florida Bay restoration efforts. Hydrobiologia, 569:401-422.
- Lorenz, J.J., and P.F. Freeza. 2011. Hydropatterns and rainfall during the 2009-2010 hydrologic year (June to May) provide insight into how a restored Everglades might respond to sea level rise. Coastal and Estuarine Research Conference 2011, Daytona Beach FL, USA. https://www.sgmeet.com/cerf2011/files/cerf2011\_abstract\_ book.pdf
- Lorenz, J.J., J.C. Ogden, R.D. Bjork, and G.V.N. Powell. 2002. Nesting patterns of roseate spoonbills in Florida Bay: Implications of landscape scale anthropogenic impacts. In The Everglades, Florida Bay, and Coral Reefs of the Florida Keys: An Ecosystem Sourcebook, J.W. Porter and K.G. Porter (eds.). CRC Press, Boca Raton, FL, 1935-1999.

- Lugo, A.E., and S.C. Snedaker. 1974. The ecology of mangroves. Annual Review of Ecology and Systematics, 5:39-64.
- Mann, M.E., J.D. Woodruff, J.P. Donnelly, and Z. Zhang. 2009. Atlantic hurricanes and climate over the past 1,500 years. Nature, 460:880-885.
- Manson, F.J., N.R. Loneragen, G.A. Skilleter, and S.R. Phinn. 2005. An evaluation of the evidence for linkages between mangroves and fisheries: A synthesis of the literature and identifications of research directions. Oceanography and Marine Biology: An Annual Review, 43:485-515.
- Marmar, H.A. 1954. Tides and sea level in the Gulf of Mexico. In Gulf of Mexico: Its Origin, Waters, and Marine Life, P. S. Galstoff (ed.). U.S. Fishery Bulletin 89, Washington, DC, 101-118.
- Marshall, F.E., G.L. Wingard, and P. Pitts. 2009. A simulation of historic hydrology and salinity in Everglades National Park: Coupling paleoecologic assemblage data with regression models. Estuaries and Coasts, 32:37-53.
- McIvor, C.C., J.A. Ley, and R.D. Bjork. 1994. Changes in freshwater inflow from the Everglades to Florida Bay including effects on biota and biotic processes: A review. In Everglades: The Ecosystem and Its Restoration, S.M. Davis and J.C. Ogden (eds.). St. Lucie Press, Boca Raton, FL, 117-146.
- McVoy, C.W., W.P. Said, J. Obeysekera, J.A. Van Arman, and T.W. Dreschel. 2011. Landscapes and hydrology of the predrainage Everglades. University Press of Florida, Gainesville, FL, 342 pp.
- Michaels, P.J., R.A. Pielke, J.T. McQueen, and D.E. Sappington. 1987. Composite climatology of Florida summer thunderstorms. Monthly Weather Review, 115:2781-2791.
- Mitsch, W.J., B. Bernal, A.M. Nahlik, U. Mander, L. Zhang, C.J. Anderson, S.E. Jorgensen, and H. Brix. 2013. Wetlands, carbon, and climate change. Landscape Ecology, in press (doi:10.1007/s10980-012-9758-8).
- Montague, C.L., and R.G. Wiegert. 1990. Salt marshes. In Ecosystems of Florida, R.L. Myers and J.J. Ewel (eds.). University of Central Florida Press, Orlando, FL, 481-516.
- Murley, J.F., L. Alpert, M.J. Matthews, C. Bryk, B. Woods, and A. Grooms. 2003. Economics of Florida's beaches: The impact of beach restoration. Florida Atlantic University, Catanese Center for Urban and Environmental Solutions, 141 pp.
- Murray, J.B., G.L. Wingard, and E.C. Philip. 2010. Distribution of the non-native gastropod Melanoides tuberculata in Biscayne National Park, Florida. U.S. Geological Survey, Open-File Report 2010-1126,
- Nixon, S.W. 1980. Between coastal marshes and coastal waters: A review of twenty years of speculation and research on the role of salt marshes in estuarine productivity and water chemistry. In Estuarine and Wetland Processes, P. Hamilton and K. MacDonald (eds.). Plenum Press, New York, 437-525.

- Noe, G.B., and D.L. Childers. 2007. Phosphorus budgets in Everglades wetland ecosystems: The effects of hydrology and nutrient enrichment. Wetlands Ecology and Management, 15:189-205.
- Odum, W.E., and E.J. Heald. 1975. The detritus-based food web of an estuarine mangrove community. In Estuarine Research, L.E. Cronin (ed.). Academic Press, New York, 265-286.
- Odum, W.E., and C.C. McIvor. 1990. Mangroves. In Ecosystems of Florida, R.L. Myers and J.J. Ewel (eds.). University of Central Florida Press, Orlando, FL, 517-548.
- Odum, W.C., C.C. McIvor, and T.J. Smith, III. 1982. The ecology of mangroves of South Florida: A community profile. U.S. Fish and Wildlife Service, Office of Biological Services, FES/OBS-81-24.
- Ogden, J.C. 1994. A comparison of wading bird nesting colony dynamics (1931-1946 and 1974-1989) as an indication of ecosystem condition in the southern Everglades. In Everglades: The Ecosystem and Its Restoration, S.M. Davis and J.C. Ogden (eds.). St. Lucie Press, Boca Raton, FL, 533-570.
- O'Neal, L.H. 1995. Using wetlands to teach ecology and environmental awareness in general biology. The American Biology Teacher, 57:135-139.
- Powell, G.V.N. 1987. Habitat use by wading birds in a subtropical estuary: Implications of hydrography. Auk, 104: 740-749.
- Rand, G.M., and P.R. Gardinali. 2004. South Florida Ecosystems. Ecotoxicology, 13:179-184.
- Rivera-Monroy, V.H., R.R. Twilley, S.E. Davis, D.L. Childers, M. Simard, R. Chambers, R. Jaffe, J.N. Boyer, D.T. Rudnick, K. Zhang, E. Castañeda-Moya, S.M.L. Ewe, R.M. Price, C. Coranodo-Molino, M. Ross, T.J. Smith, B. Michot, E. Meselhe, W. Nuttle, T.G. Troxler, and G.B. Noe. 2011. The role of the Everglades Mangrove Ecotone Region (EMER) in regulating nutrient cycling and wetland productivity in South Florida. Critical Reviews in Environmental Science and Technology, 41:633-669.
- Robinson, M., P.E. Frezza, and J.J. Lorenz. 2011. Monitoring ecosystem responses to hydrologic conditions in the Everglades mangrove zone: Cape Sable and Shark River Slough. Annual report to the South Florida Water Management District. National Audubon Society, Tavernier Science Center, Tavernier, FL.
- Ross, M.S., E.E. Gaiser, J.F. Meeder, and M.T. Lewin. 2002. Multitaxon analysis of the "white zone," a common ecotonal feature of south Florida coastal wetlands. In The Everglades, Florida Bay, and Coral Reefs of the Florida Keys: An Ecosystem Sourcebook, J.W. Porter and K.G. Porter (eds.). CRC Press, Boca Raton, FL, 205-238.
- Russo, T.N. 1973. Discovery of the gastropod snail Melanoides (Thiara) tuberculata (Müller) in Florida. Florida Scientist, 36:212-213.
- Scavia, D., J.C. Field, D.F. Boesch, R.W. Buddemeier, V. Burkett, D.R. Cayan, M. Fogarty, M.A. Harwell, R.W. Howarth, C. Mason, D.J. Reed, T.C. Royer, A.H. Sallenger, and J.G. Titus. 2002. Climate change impacts on U.S. coastal and marine ecosystems. Estuaries, 25(2):149-164.

- Schomer, N.S., and R.D. Drew. 1982. An ecological characterization of the lower Everglades, Florida Bay, and the Florida Keys. U.S. Fish and Wildlife Service Office, Biological Service, FWS/OBS-82/58.
- SFWMD (South Florida Water Management District). 2003. Plants behaving badly: Lygodium (available at http://www.sfwmd.gov/portal/ page/portal/xrepository/sfwmd\_repository\_pdf/bad\_plant\_lygodium. pdf).
- Simard, M., K. Zhang, V.H. Rivera-Monroy, M.S. Ross, P.L. Ruiz, E. Castañeda-Moya, R.R. Twilley, and E. Rodriguez. 2006. Mapping height and biomass of mangrove forests in Everglades National Park with SRTM elevation data. Photogrammetric Engineering and Remote Sensing, 72:299-311.
- Sklar, F.H., and J.A. Browder. 1998. Coastal environmental impacts brought about by alterations to freshwater flow in the Gulf of Mexico. Environmental Management, 22:547-562.
- Smith, T.J., III, H. Hudson, M.B. Robblee, G.V.N. Powell, and P.J. Isdale. 1989. Freshwater flow from the Everglades to Florida Bay: A historical reconstruction based on fluorescent banding in the coral Solenastrea bournoni. Bulletin of Marine Science, 44:274-282.
- Smith, T.J., III, M.B. Robblee, H.R. Wanless, and T.W. Doyle. 1994. Mangroves, hurricanes, and lightning strikes. BioScience, 44:256-262.
- Smith, T.J., III, G.H. Anderson, K. Balentine, G. Tiling, G.A. Ward, and K.R.T. Whelan. 2009. Cumulative impacts of hurricanes on Florida mangrove ecosystems: Sediment deposition, storm surges, and vegetation. Wetlands, 29:24-34.
- Smith, T.J., G. Tiling-Range, J. Jones, P. Nelson, A. Foster, and K. Balentine. 2010. The use of historical charts and photographs in ecosystem restoration: Examples from the Everglades historical air photo project. In Landscapes through the Lens: Aerial Photographs and Historic Environment, D.C. Cowley, R.A. Standring, and M.J. Abicht (eds.). Oxbow Books, Oxford, UK, 179-191.
- Southwick, R., and T. Allen. 2008. The 2006 economic benefits of wildlife-viewing recreation in Florida. Report prepared for the Florida Fish and Wildlife Conservation Commission, Southwick Assoc. Inc., Ferandina Beach, FL, 32 pp.
- Spalding, M.D., F. Blasco, and C.D. Field. 1997. World Mangrove Atlas. International Society for Mangrove Ecosystems, Okinawa, Japan, 178 pp.
- Stumpf, R.P., and J.W. Haines. 1998. Variations in tidal level in the Gulf of Mexico and implications for tidal wetlands. Estuarine, Coastal and Shelf Science, 46:165-173.
- Surge, D.M., K.C. Lohmann, and G.A. Goodfriend. 2003. Reconstructing estuarine conditions: Oyster shells as recorders of environment change, southwest Florida. Estuarine, Coastal and Shelf Science, 57:737-756.
- Thayer, G.W., and A.J. Chester. 1989. Distribution and abundance of fishes among basin and channel habitats in Florida Bay. Bulletin of Marine Science, 44:200-219.

- Thomas, D., and D. Rumbold. 2006. Coastal bays and barrier islands conceptual ecological model. Southwest Florida Feasibility Study, Final Conceptual Ecological Models (available at: http://www. evergladesplan.org/pm/studies/swfl.aspx; last accessed 9/14/2011).
- Trap, R.J., N.S. Diffenbaugh, H.E. Brooks, M.E. Baldwin, E.D. Robinson, and J.S. Pal. 2007. Changes in severe thunderstorm environment frequency during the 21st century caused by anthropogenically enhanced global radiative forcing. Proceedings of the National Academy of Sciences, 104:19719-19723.
- Twilley, R.R. 1985. The exchange of organic carbon in basin mangrove forests in a southwest Florida estuary. Estuarine, Coastal and Shelf Science, 20:543-557.
- Twilley, R.R. 1988. Coupling of mangroves to the productivity of estuarine and coastal waters. In Coastal Offshore Ecosystem Interactions, B.O. Jansson (ed.). Springer-Verlag, Berlin, 155-180.
- Twilley, R.W., A.E. Lugo, and C. Patterson-Zucca. 1986. Litter production and turnover in basin mangrove forests in southwest Florida. Ecology, 67:670-683.
- Twilley, R.R., E. Barron, H.L. Gholz, M.A. Harwell, R.L. Miller, D.J. Reed, J.B. Rose, E. Siemann, R.G. Wetzel, and R.J. Zimmerman. 2001. Confronting Climate Change in the Gulf Coast Region: Prospects for Sustaining our Ecological Heritage. Union of Concerned Scientists, Cambridge, Massachusetts, and Ecological Society of America, Washington, DC, 82 pp.
- Volety, A.K., M. Savarese, S.G. Tolley, W.S. Arnold, P. Sime, P. Goodman, R.H. Chamberlain, and P.H. Doering. 2009. Eastern oysters (Crassostrea virginica) as an indicator for the restoration of Everglades ecosystems. Biological Indicators, 9:S120-S136.
- Wade, D., J. Ewel, and R. Hofstetter. 1980. Fire in south Florida ecosystems. U.S. Department of Agriculture, Forest Service General Technical Report, SE-17.
- Wang, Y. 2012. Detecting vegetation recovery patterns after hurricanes in South Florida using NDVI time series. Master's thesis, University of Miami, Open Access Theses, paper 355 (available at http:// scholarlyrepository.miami.edu/oa\_theses/355).
- Wanless, H.R., and B.M. Vlaswinkel. 2005. Coastal landscape and channel evolution affecting critical habitats at Cape Sable, Everglades National Park, Florida. Final Report to Everglades National Park, National Park Service, U.S. Department of Interior, Homestead FL (available at http://www.nps.gov/ever/naturescience/cesires02-1.htm).
- Wanless, H.R., R.W. Parkinson, and L.P. Tedesco. 1994. Sea level control on stability of Everglades wetlands. In Everglades: The Ecosystem and Its Restoration, S.M. Davis and J.C. Ogden (eds.). St. Lucie Press, Boca Raton, FL, 199-224.
- Wanless, H.R., P. Oleck, L.P. Tedesco, and B.E. Hall. 2000. The next 100 years of evolution of the Greater Everglades ecosystem in response to anticipated sea level rise: Nature, extent, and causes. Greater Everglades Ecosystem Restoration Science Conference, Abstracts, 174-176.

- Wegner, G., and U. Pascual. 2011. Cost-benefit analysis in the context of ecosystem services for human well-being: A multidisciplinary critique. Global Environmental Change, 21:492-504.
- Will, L.E. 1984. A Dredgeman of Cape Sable. Glades Historical Society, Belle Glade, FL, 156 pp.
- Willard, D.A., and C.E. Bernhardt. 2011. Impacts of past climate and sea level change on Everglades wetlands: Placing a century of anthropogenic change into a late-Holocene context. Climatic Change, 107:59-80.
- Wingard, G.L., J.B. Murray, W.B. Schill, and E.C. Phillips. 2008. Red-rimmed melania (Melanoides tuberculatus)—A snail in Biscayne National Park, Florida—Harmful invader or just a nuisance? U.S. Geological Survey Fact Sheet, 2008-3006, 6 pp. (available at http:// pubs.usgs.gov/fs/2008/3006/).

- Wingard, G.L., B.L. Stackhouse, J.B. Murray et al. 2009. Ecosystem history access database, January 2010 update (available at http://sofia. usgs.gov/exchange/flaecohist/).
- Yu, K., C. Hu, F.E. Muller-Karger, D. Lu, and I. Soto. 2011. Shoreline changes in west-central Florida between 1987 and 2008 from Landsat observations. International Journal of Remote Sensing, 32:8299-8313.
- Zhang, K. 2008. Identification of gaps in mangrove forests with airborne LIDAR. Remote Sensing of Environment, 112:2309-2325.
- Zhang, K. 2011. Analysis of non-linear inundation from sea-level rise using LIDAR data: A case study for south Florida. Climatic Change, 106:537-565.

### **National Oceanic and Atmospheric Administration**

#### **OFFICE OF OCEANIC AND ATMOSPHERIC RESEARCH**

Atlantic Oceanographic and Meteorological Laboratory
4301 Rickenbacker Causeway
Miami, FL 33149
http://www.aoml.noaa.gov

#### **NATIONAL OCEAN SERVICE**

The National Centers for Coastal Ocean Science 1305 East-West Highway, Room 8110 Silver Spring, MD 20910 http://coastalscience.noaa.gov/

