MISSION PLAN				
FLIGHT ID	2021081011	STORM	AL06 / PTC06	
MISSION ID	0106A	TAIL NUMBER	NOAA43	
TASKING	NHC (Invest)	PLANNED PATTERN	Alpha+box pattern	
MISSION SUMMARY				
TAKEOFF [UTC]	0839	LANDING [UTC]	1645	
TAKEOFF LOCATION	Lakeland	LANDING LOCATION	Aruba	
FLIGHT TIME	8.1	BLOCK TIME	8.3	
TOTAL REAL-TIME RADAR ANALYSES (Transmitted)	3 (3)	TOTAL DROPSONDES (Good/Transmitted)	3 (3/3)	
OCEAN EXPENDABLES (Type)	None	sUAS (Type)	None	
APHEX EXPERIMENTS / MODULES		None		
HRD CREW MANIFEST				
LPS ONBOARD	Marks	LPS GROUND	Dunion	
TDR ONBOARD	Marks	TDR GROUND	Reasor	
ASPEN ONBOARD	Wadler	ASPEN GROUND	None	
NESDIS SCIENTISTS	Chang, Jelenak			
GUESTS (Affiliation)	None			
	AOC CREW MANIFEST			
PILOTS		Abitbol		
NAVIGATOR	Shaw			
FLIGHT ENGINEERS	Sanchez			
FLIGHT DIRECTOR	Lundry/Hathaway			
DATA TECHNICIAN	Richards			
AVAPS	Warnecke			

PRE-FLIGHT		
Flight Plan	NHC alpha pattern followed by a box pattern or additional legs to attempt to close of a low-level circulation (if none was found during the initial alpha pattern)	
Expendable Distribution	Dropsondes released at the center of each pass if a well-defined circulation is found and altitude at or above 5000 ft. 3 additional sondes for ONR TCRI during the ferry to the IP to sample gradients associated with the SAL.	
Preflight Weather Briefing		
Instrument Notes	No microphysics probes onboard N43. All other instruments operating normally.	

IN-FLIGHT	
Time [UTC]	Event
0900	NHC is keeping PTC06 at 30 kt with no well-defined surface circulation.

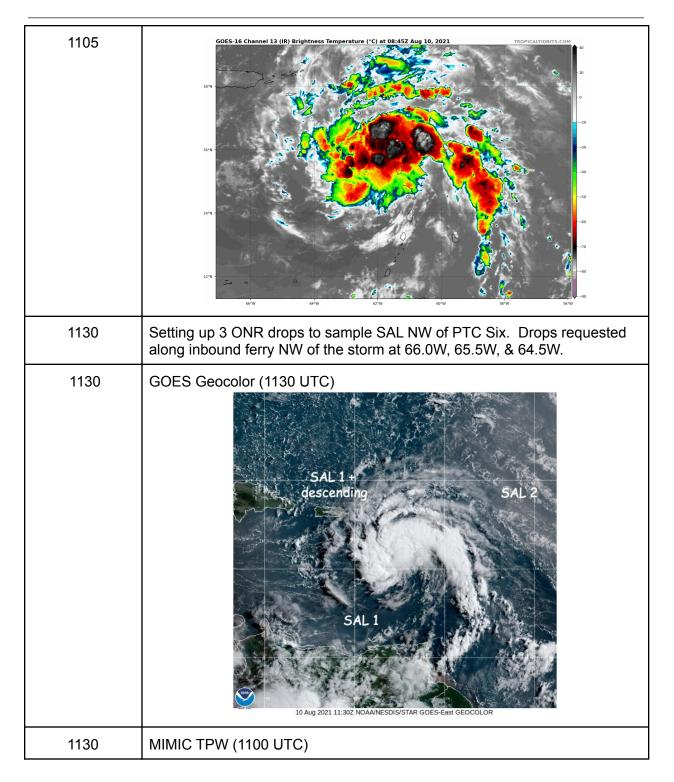
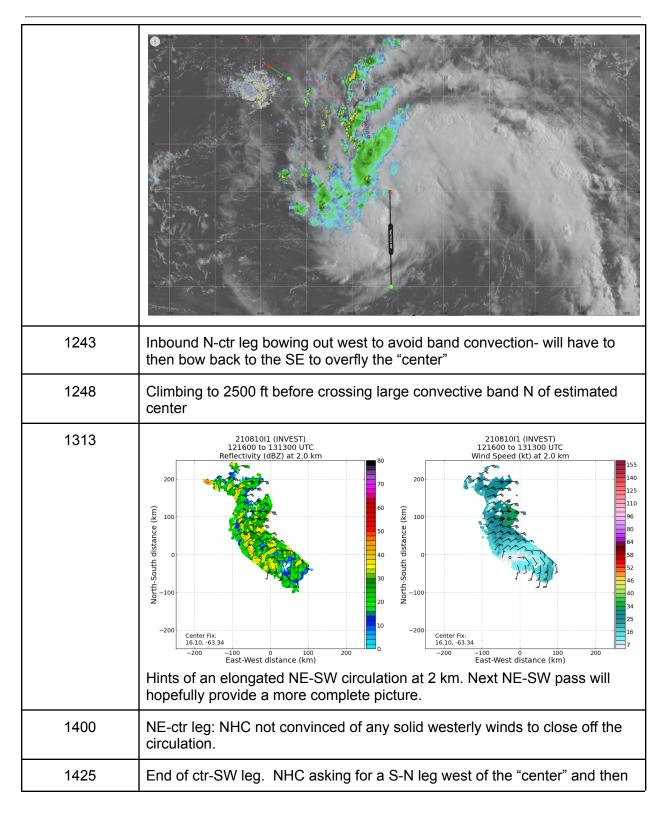
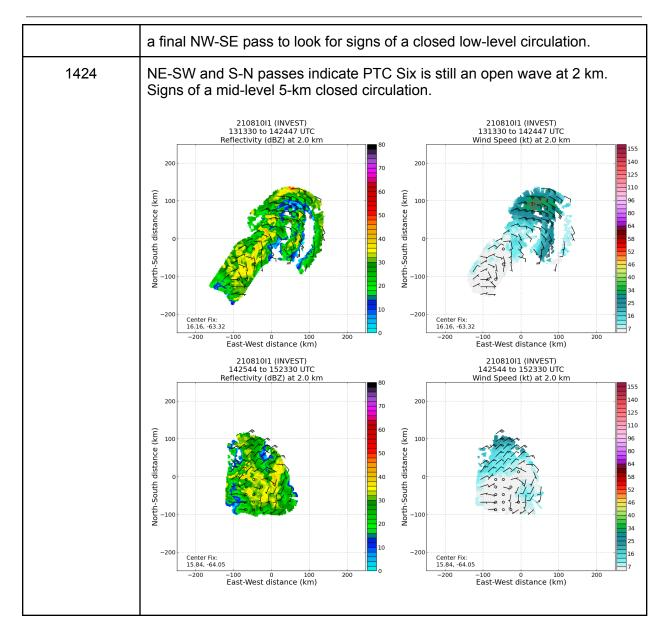
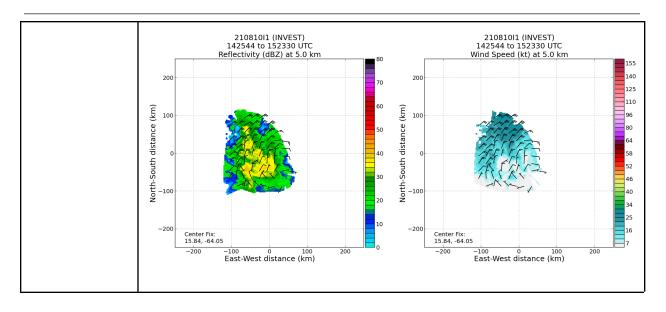


	Image: state of the state o
1135	Centering initial pattern on 16.0N 63.2W
1156	Drop #1 18.92 N, 66.0 W (SAL 1 + dry, descending air/AEW moisture gradient) >> ONR sonde
1203	Drop #2 18.50 N, 65.5 W (SAL 1 + dry, descending air/AEW moisture gradient) >> ONR sonde
1215	Drop #3 18.01 N, 64.5 W (SAL 1 + dry, descending air/AEW moisture gradient) >> ONR sonde. Launched from ~14kft during descent to pattern FL (1500 ft)
1230	N43 picking through multiple outer bands N of center approaching IP N of "center"







POST-FLIGHT		
Mission Summary	Successful NHC invest mission. 3 tail Doppler radar analyses were also transmitted off the aircraft and 3 GPS dropsondes were transmitted to the GTS. PTC Six maintained its 30 kt intensity during the mission and TDR data indicated that the vortex was elongated SW-NE at 2 km and perhaps closed at 5 km. NHC mentioned in their 1500 UTC advisory the use of NOAA-43's observations to determine that PTC Six did not yet have a well-defined closed circulation, that wind and pressure fields more resembling an open wave, and that the intensity remained at 30 kt. Due to weather hazard avoidance and proximity to land, the planned pattern had to be modified slightly. The 3 dropsondes that were deployed to support ONR TCRI research were transmitted to the GTS (all sondes were charged to ONR).	
Actual Standard Pattern Flown	Alpha pattern plus additional legs to investigate the environment of Potential Tropical Cyclone Six. The pattern was distorted due to the need to avoid convection and increase the flight level to maintain safety.	
APHEX Experiments / Modules Flown	Data collected could be relevant to the <i>Genesis Stage Experiment: FAM</i> and <i>PREFORM</i> ; mission also flown collaboratively with ONR TCRI	
Plain Language Summary	• The NOAA P-3 flew this mission to investigate <i>Potential Tropical Cyclone Six</i> and determine if the disturbance had developed into a tropical cyclone.	

	• The P-3 did not observe a well-developed low-level circulation in <i>Potential Tropical Cyclone Six</i> and therefore NHC did not upgrade the storm to a tropical cyclone.
Instrument Notes	The cloud microphysics package was not installed on the P-3 for this mission. All other aircraft instruments operated nominally.
Final Mission Track	NOA3-01064-INVEST Recon Obs as of 16:412 Aug 10, 2021evi Covan - tropicaltiduts.com

