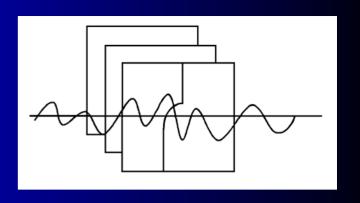
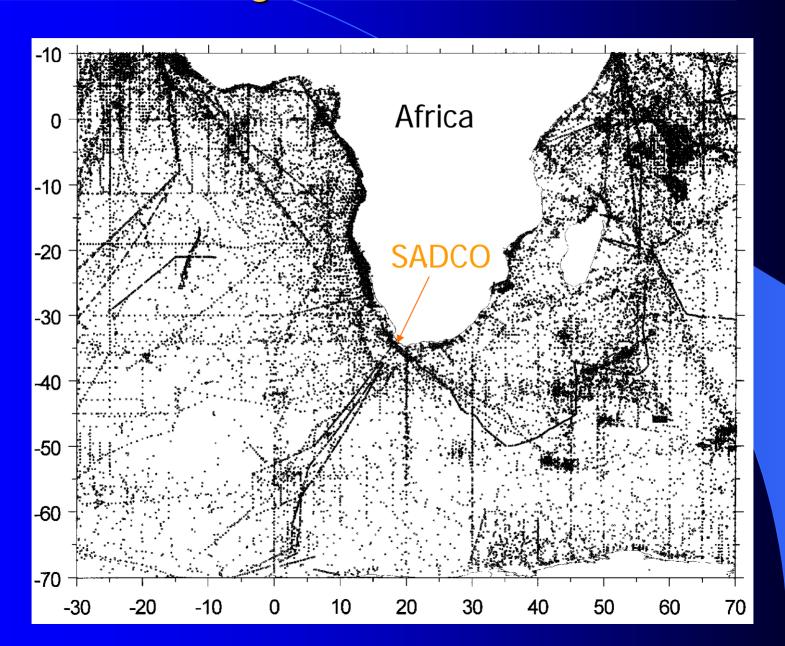
SADCO



Southern African Data Centre for Oceanography

Manager: Marten Grundlingh

SADCO: Target Area



SADCO: management model

- Funded by consortium of 5 southern African marine organisations
- Consortium forms Steering Committee to oversee data centre, and decide policy
- SADCO has existed since 1960's, present format since 1990

SADCO: data management

- ORACLE DBMS, workstations
- Data can be flagged for security
- Daily backups for safety

SADCO: data types (1)

- Vertical profiles (>200 000 stations):
 - CTDO continuous data
 - Discrete bottle data, XBTs, MBTs
 - Nutrients, chemistry
- Surface observations (6m reports, 45m observations)
- ADCP profiles (under development)

SADCO: data types (2)

- •Time series data:
 - Current meters
 - ADCP
 - AWS (land-based or buoy)
 - Other
- Plankton
- Other, as required

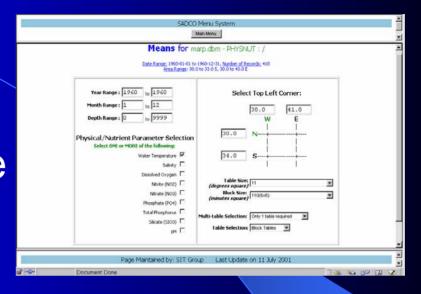
SADCO: products (1)

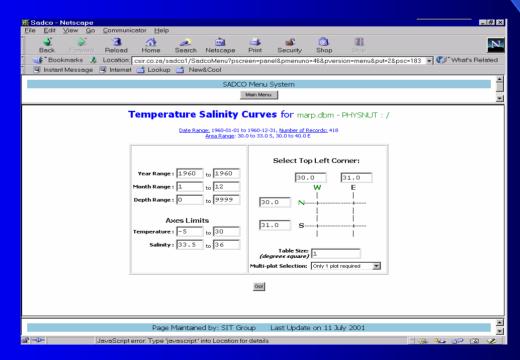
 Web-enabled raw data extraction (standard & customised, off-line)

Extractions by geographic area, cruise or deployment
ODV format

	III Instant Message III Internet 🗂 Lookup 🗂 New&Cool	
	SADCO Menu System	
	Main Menu	
,		
		A
	Extract Data	
	Please fill in the form, and click on the Go! button	
	Compulsory fields are marked with an st	
	Request Number:	
	Output File Name: *	
	Data Subject Type: Physical Nutrient Oceanography 💌 *	
	Data Type: Physical Mutrient Oceanography Physical Mutrient ODV Format	
	If FLAGGED dat Water Collains 1 (1/a) ing	
	Dataset; Sediments Pollution 1 (n/a)	
	Biology (n/a)	
	Password: Weather (n/a)	
	Underway Currents (n/a)	
	Enter EITHER the Survey ID OR the Date & Area Ranges	
	Survey ID:	
	OR	
	Start Date (yyyy-mm-dd):	▼
	Page Maintained by: SIT Group Last Update on 11 July 2001	
	rage Maintained by, 511 Group — East Opdate on 11 July 2001	

- Means, statistics
- Graphs, downloadable
- Inventories





SADCO: inventory

 SADCO can scout for data (insight into regional data)

Existing inventory of cruises

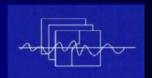
SADCO: communication

Quarterly newsletter

Web site
 sadco.csir.co.za

Velcome to the new home of

SADCO



SOUTHERN AFRICAN DATA CENTRE for OCEANOGRAPHY

Home Page

Services

Data and Data

Access

Inventory Information

International links

Cruise Inventory

Newsletters

The Southern African Data Centre for Oceanography (SADCO) stores, retrieves and manipulates multi-disciplinary marine information from the areas around southern Africa.

SADCO has been in existence since the 1960's, and in its present configuration since 1990. It is operated by the South African CSIR Stellenbosch on behalf of a number of marine organisations in South Africa and Namibia. namely

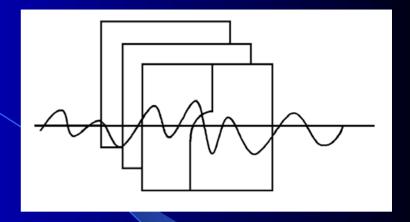
- Department of Environmental Affairs and Tourism, represented by the Marine and Coastal Management, Cape Town.
- . CSIR, represented by Environmentek, Stellenbosch.
- South African Navy, represented by the Institute for Maritime Technology, Simonstown.
- South African universities, represented by the National Research Foundation (NRF), Pretoria.
- Namibian Ministry for Fisheries and Marine Resources, represented by the National Marine Information and Research Centre, Swakopmund.

These organisations are represented on a Steering Committee, along with a representative from the Industry.

In this way, SADCO is a national facility representing and serving virtually all marine organisations in southern Africa, SADCO is also recognised by the Intergovernmental Oceanographic Commission (IOC) as the official South African mouthpiece in terms of international exchange of marine data.

CONTACT

Dr. Marten Gründlingh, Manager, SADCO P O Box 320 7699, Stellenbosch SOUTH AFRICA Telephone: +27 21 888 2520 Fax: +27 21 888 2693 email: marundii@csir.co.za



Thank you