





CONTRIBUTIONS SOUGHT

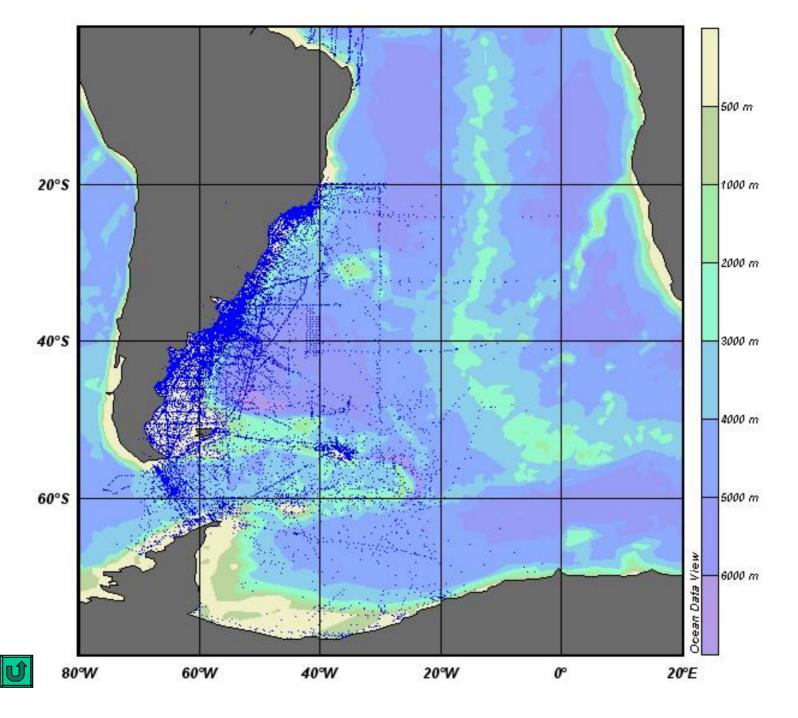
- ✓ Provision of platforms

 □
- ✓ Provision/facilitation of logistic support

 □
- ✓ Provision of T & S profiles for calibration and QC □
- ✓ Data services (metadata)
- ✓ Capacity building
- ✓ Ensuring coverage





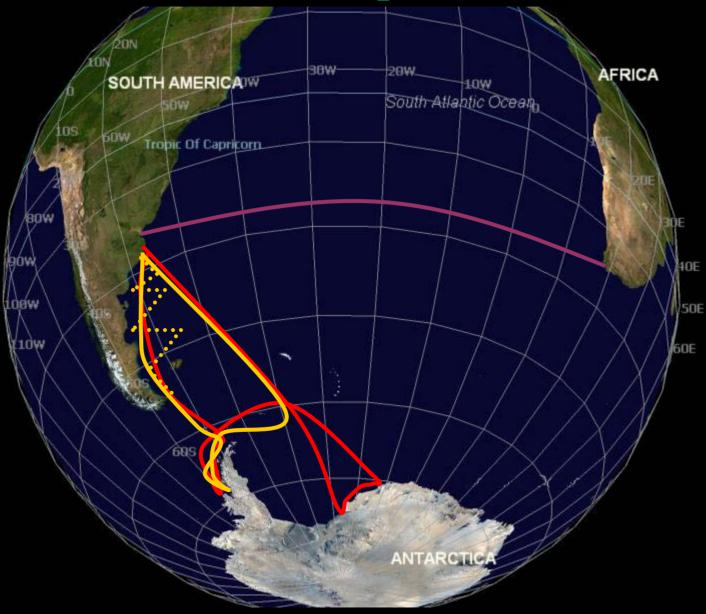








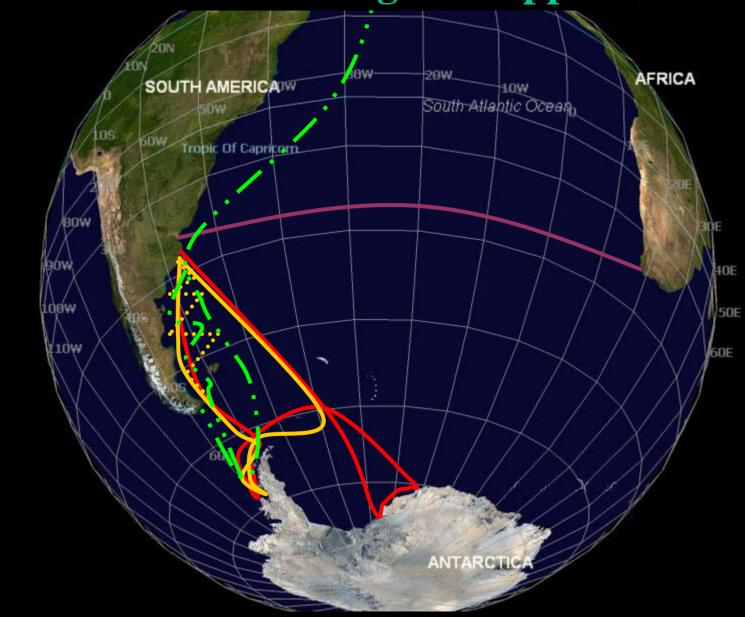
Provision of platforms







Provision/facilitation of logistic support







PROPOSED ACTIVITIES

- ✓ QC procedures
- ✓ Coordinate deployment plans
- ✓ Assess & coordinate regional capabilities & knowledge
- ✓ Compile & distribute regional metadata





The ISABP strives to:

- •Maintain a data network over the South Atlantic Ocean of in situ environmental monitoring platforms;
- •Establish and maintain data collection and data communication facilities;
- •Distribute basic meteorological and oceanographic data from the network at operationally useful time-scales over the Global Telecommunication System;
- Arrange for the archival of data;
- •Liaise on technical aspects of buoy development and operational matters;
- •Continually review the effectiveness of the programme in satisfying data requirements of the users.