U.S. DEPARTMENT OF COMMERCE/ National Oceanic and Atmospheric Administration






OFFICE OF THE FEDERAL COORDINATOR FOR
METEOROLOGICAL SERVICES AND SUPPORTING RESEARCH

# National Hurricane Operations Plan

FCM-P12-2003



Washington, DC May 2003 Hurricane Lili - 02 October 2002

# THE FEDERAL COMMITTEE FOR METEOROLOGICAL SERVICES AND SUPPORTING RESEARCH (FCMSSR)

VADM CONRAD C. LAUTENBACHER, JR., USN (RET.)

Chairman, Department of Commerce

VACANT

Office of Science and Technology Policy

DR. RAYMOND MOTHA Department of Agriculture

BRIG GEN JOHN J. KELLY, JR., USAF (RET.)

Department of Commerce

CAPT FRANK GARCIA, USN Department of Defense

DR. ARISTIDES PATRINOS Department of Energy

DR. ROBERT M. HIRSCH Department of the Interior

MR. RALPH BRAIBANTI Department of State

MR. RANDOLPH LYON
Office of Management and Budget

MR. JAMES H. WASHINGTON Department of Transportation

MR. ANTHONY LOWE

Federal Emergency Management Agency Department of Homeland Security

DR. GHASSEM R. ASRAR National Aeronautics and Space Administration

DR. MARGARET S. LEINEN National Science Foundation

MR. PAUL MISENCIK

National Transportation Safety Board

MR. JACK R. STROSNIDER U.S. Nuclear Regulatory Commission

MR. HENRY L. LONGEST (Acting) Environmental Protection Agency

MR. SAMUEL P. WILLIAMSON

Federal Coordinator

MR. JAMES B. HARRISON, Executive Secretary Office of the Federal Coordinator for Meteorological Services and Supporting Research

# THE INTERDEPARTMENTAL COMMITTEE FOR METEOROLOGICAL SERVICES AND SUPPORTING RESEARCH (ICMSSR)

MR. SAMUEL P. WILLIAMSON, Chairman

Federal Coordinator

MR. THOMAS PUTERBAUGH Department of Agriculture

MR. JOHN E. JONES, JR. Department of Commerce

CAPT FRANK GARCIA, USN Department of Defense

MR. RICKEY PETTY Department of Energy

MR. LEWIS T. MOORE Department of the Interior

MR. JEFFREY MACLURE Department of State

MR. DAVID WHATLEY Federal Aviation Administration Department of Transportation DR. JONATHAN M. BERKSON United States Coast Guard Department of Homeland Security

DR. S. T. RAO

Environmental Protection Agency

MR. JOHN GAMBEL

Federal Emergency Management Agency Department of Homeland Security

DR. RAMESH KAKAR National Aeronautics and Space Administration

DR. JARVIS MOYERS
National Science Foundation

MR. DONALD E. EICK

National Transportation Safety Board

MS. LETA A. BROWN

U.S. Nuclear Regulatory Commission

MS. ERIN WUCHTE

Office of Management and Budget

MR. JAMES B. HARRISON, Executive Secretary Office of the Federal Coordinator for Meteorological Services and Supporting Research

# FEDERAL COORDINATOR FOR METEOROLOGICAL SERVICES AND SUPPORTING RESEARCH

8455 Colesville Road, Suite 1500 Silver Spring, Maryland 20910

# NATIONAL HURRICANE OPERATIONS PLAN

FCM-P12-2003

Washington, D.C. May 2003

# **CHANGE AND REVIEW LOG**

Use this page to record changes and notices of reviews.

Change	Page	Date	
Number	Numbers	Posted	Initial
1			
2			
3			
4			
5			
6			
7			
8			
9			
10			
	Changes are indicated by a ve change or by shading and stril	ertical line in the margin next to the keouts.	
Review Date	C	Comments	Initial

#### **FOREWORD**

The Interdepartmental Hurricane Conference (IHC) is sponsored annually by the Office of the Federal Coordinator for Meteorological Services and Supporting Research (OFCM) to provide a forum for the responsible Federal agencies, together with representatives from the user communities like emergency management, to review the Nation's hurricane forecast and warning program and to make recommendations on how to improve the program in the future. The major objective is to plan and prepare for the upcoming hurricane season. The 57<sup>th</sup> IHC was held in Miami, Florida, March 10-14, 2003, and the new procedures, procedural changes, and agreements reached at the conference were incorporated into this publication--the 41<sup>st</sup> edition of the *National Hurricane Operations Plan* (NHOP).

This edition includes a number of revisions and changes. At the 57<sup>th</sup> IHC, the Working Group for Hurricane and Winter Storms Operations and Research (WG/HWSOR) addressed 10 action items, all of which were closed through incorporation into the NHOP as approved recommendations and/or changes. Additionally, an open action item from the previous IHC was resolved and closed through incorporation into the latest NHOP. The action items will be published in the *Minutes of the 57<sup>th</sup> Interdepartmental Hurricane Conference*.

The most notable change for the coming season documented in Chapter 4 is the increase in the valid times of tropical cyclone forecasts/advisories out to 120 hours. Also, Chapter 3, *General Operations and Procedures of the National Weather Service Hurricane Centers*, contains information on two new products--the Tropical Cyclone Danger Area Graphic and the Aviation Tropical Cyclone Advisory-- to be issued by TPC/NHC and CPHC. Chapter 6, *Satellite Reconnaissance*, was substantially updated, and procedures in Chapter 7, *Surface Radar Reporting*, were changed to provide the *WSR-88D Operations Plan for Tropical Cyclone Events* on the OFCM web site in conjunction with the NHOP.

Eight named tropical cyclones formed in September, making it the busiest calendar month on record in the Atlantic, and the first 2002 Atlantic hurricane did not develop until September 11<sup>th</sup>, the latest date for such an occurrence since the beginning of the reconnaissance aircraft era in1944. Eight tropical cyclones made direct hits on the U.S., and Lili was the first U.S. hurricane landfall since Irene in 1999. Overall, tropical cyclones caused 18 deaths in the U.S. and about \$1.2 billion damage, mostly from Lili and Isidore. Our multiagency tropical cyclone warning support system was once again put to the test, and it responded superbly-- a tribute to the professionalism, dedication, and cooperation of the civilian and military agencies involved.

Samuel P. Williamson Federal Coordinator for Meteorological Services and Supporting Research

# NATIONAL HURRICANE OPERATIONS PLAN

# TABLE OF CONTENTS

			Page
CHANGE AN	D REV	VIEW LOG	ii
FOREWORD			iii
TABLE OF C	ONTE	NTS	v
CHAPTER 1	INT	RODUCTION	1-1
	1.1.	General	1-1
	1.2.	Scope	1-1
CHAPTER 2	RES	PONSIBILITIES OF COOPERATING FEDERAL AGENCE	<b>ES</b> . 2-1
	2.1.	General	
	2.2.	DOC Responsibilities	
	2.3.	DOD Responsibilities	
	2.4.	DOT/DHS Responsibilities	
	2.5.	Annual Liaison with Other Nations	
	2.6.	Air Traffic Control/Flight Operations Coordination	2-6
CHAPTER 3		NERAL OPERATIONS AND PROCEDURES OF THE NATIONAL SERVICE HURRICANE CENTERS	
	3.1.	General	
	3.2.	Products	
	3.3.	Designation of Tropical and Subtropical Cyclones	
	3.4.	Transfer of Warning Responsibility	
	3.5.	Alternate Warning Responsibilities	
	3.6.	Abbreviated Communications Headings	
	3.7.	Hurricane Liaison Team (HLT)	
CHAPTER 4	NAT	TIONAL WEATHER SERVICE PRODUCTS FOR THE	
	DEP	PARTMENT OF DEFENSE	4-1
	4.1.	General	4-1
	4.2.	Observations	4-1
	4.3.	Tropical Cyclone Forecast/Advisories	4-1
CHAPTER 5	AIR	CRAFT RECONNAISSANCE	5-1
	5.1.	General	5-1
	5.2.	Responsibilities	5-1
	5.3.	Control of Aircraft	
	5.4.	Reconnaissance Requirements	5-3
	5.5.	Reconnaissance Planning and Flight Notification	5-6
	5.6.	Reconnaissance Effectiveness Criteria	5-19

	5.7.	Aerial Reconnaissance Weather Encoding, Reporting,	
		and Coordination	5-20
	5.8.	Operational Flight Patterns	5-23
	5.9.	Aircraft Reconnaissance Communications	5-26
CHAPTER 6	SATI	ELLITE SURVEILLANCE OF TROPICAL AND SUBTROPICA	<b>L</b>
	CYC	LONES	. 6-1
	6.1.	Satellites	. 6-1
	6.2.	National Weather Service (NWS) Support	. 6-5
	6.3.	NESDIS Satellite Analysis Branch (SAB)	
	6.4.	Air Force Support and the Defense Meteorological	
		Satellite Program (DMSP)	. 6-6
	6.5.	Satellites and Satellite Data Availability for the	
		Current Hurricane Season	. 6-9
	6.6.	Current Intensity and Tropical Classification Number	
CHAPTER 7	SURI	FACE RADAR REPORTING	. 7-1
	7.1.	General	
	7.2.	The WSR-88D	
	7.3.	Procedures	
CHAPTER 8	NAT]	IONAL DATA BUOY CAPABILITIES AND REQUIREMENTS	8-1
	8.1.	General	
	8.2.	Requests for Drifting Buoy Deployment	
	8.3.	Communications	
CHAPTER 9	MAR	INE WEATHER BROADCASTS	. 9-1
	9.1.	General	. 9-1
	9.2.	Global Maritime Distress and Safety System	
		(GMDSS)	. 9-1
	9.3.	Coastal Maritime Safety Broadcasts	
	9.4.	High Seas Broadcasts	
	9.5.	Additional Information	
CHAPTER 10	PUBI	LICITY	10-1
		News Media Releases	
	10.2.	Distribution	10-1

APPENDIX A	OFFICE PRODUCTS A-1
APPENDIX B	DEFINING POINTS FOR TROPICAL CYCLONE WATCHS/ WARNINGS
APPENDIX C	<b>JOINT TYPHOON WARNING CENTER (JTWC) BULLETINS</b> C-1
APPENDIX D	FORMAT FOR NHOP/NWSOP FLIGHT INFORMATION FOR INTERNATIONAL AND DOMESTIC NOTAM ISSUANCE D-1
APPENDIX E	SAFFIR-SIMPSON HURRICANE SCALE E-1
APPENDIX F	OFFICIAL INTERAGENCY AGREEMENTS
APPENDIX G	RECCO, HDOB, MINOB, AND TEMP DROP CODES, TABLES, AND REGULATIONS G-1
APPENDIX H	WSR-88D OPERATIONS PLAN FOR TROPICAL CYCLONE EVENTS H-1
APPENDIX I	TELEPHONE AND TELETYPE LISTING I-1
APPENDIX J	PHONETIC PRONUNCIATION LISTING J-1
APPENDIX K	ACRONYMS/ABBREVIATIONS K-1
APPENDIX L	GLOSSARY L-1
APPENDIX M	DISTRIBUTION M-1

# LIST OF FIGURES

Figure		Page
1-1.	Tropical cyclone forecast centers' areas of responsibility	1-2
2-1.	Typhoon Pongsona, December 9, 2002	
3-1.	Aviation Tropical Cyclone Advisory Format	3-5
4-1.	Tropical cyclone forecast/advisory format	4-3
4-2.	Tropical cyclone public advisory format	4-4
5-1.	WC-130 Weather Reconnaissance Aircraft	5-2
5-2.	G-IV Weather Surveillance Aircraft	5-2
5-3.	NOAA P-3 Weather Surveillance Aircraft	5-3
5-4.	Vortex data message worksheet	5-8
5-5.	Supplementary vortex data message	5-9
5-6.	Example Vortex Data Messages (VDM) and Supplementary Vortex Data	
	Messages (SVDM) for the WC-130H and WC-130J	5-13
5-7.	NHOP coordinated request for aircraft reconnaissance	5-14
5-8.	Tropical cyclone plan of the day format	5-15
5-9.	Mission evaluation form	5-21
5-10.	Flight pattern ALPHA	5-23
5-11.	Suggested patterns for investigative missions	5-24
5-12.	Schematic of aircraft-to-satellite data link for NOAA P-3 aircraft	5-27
5-13.	Schematic of aircraft-to-satellite data link for AFRC WC-130 aircraft	5-28
6-1.	The GOES satellite system	6-3
6-2.	Center fix data form and message format (satellite)	6-8
8-1.	NDBC moored buoy locations in the Atlantic Ocean, the Gulf of Mexico,	
	and the Great Lakes	8-5
8-2.	NDBC moored buoys in the Pacific Ocean	8-6
8-3.	C-MAN stations in the coastal U.S	8-7
8-4.	NDBC planned and current Gulf of Mexico moored buoy network	8-8
8-5.	Drifting data buoy deployment patterns	8-9
A-1.	Hurricane Local Statement Format	A-4
B-1.	Tropical Cyclone Break Points for the Northeast	B-3
B-2.	Tropical Cyclone Break Points for the Southeast	B-3
B-3.	Tropical Cyclone Break Points for the Gulf of Mexico	
G-1.	Reconnaissance code recording form	G-2
G-2.	HDOB Description and Sample Messages	G-6
G-3.	MinOb Description and Sample Message	
G-4.	Example TEMP DROP Message for Tropical Cyclones	G-15

# LIST OF TABLES

Table		Page
3-1.	Atlantic Tropical Cyclone Names	. 3-8
3-2.	Eastern Pacific Tropical Cyclone Names	. 3-9
3-3.	Central Pacific Tropical Cyclone Names	3-10
3-4.	International Tropical Cyclone Names for the Western Pacific and	
	South China Sea	3-11
5-1.	Requirement for aircraft reconnaissance data	. 5-6
5-2.	Vortex data message entry explanation	5-10
6-1.	Communications headings for satellite tropical weather discussion summaries	. 6-7
6-2.	Satellite and satellite data availability for the current hurricane season	. 6-9
6-3.	The empirical relationship between the C.I. number and the maximum	
	wind speed and the relationship between the T-number and the minimum	
	sea-level pressure	6-12
7-1.	Participating radar stations	. 7-2
8-1.	Moored buoy locations and configurations	. 8-3
8-2.	C-MAN sites	. 8-4
8-3.	Code forms for moored data buoys, C-MAN stations, and drifting buoys	8-10
G-l.	Reconnaissance code tables	G-3
G-2.	Reconnaissance code regulations	G-5
G-3.	HDOB Message Format	G-7
G-4.	NOAA MinOb Message Format	G-9
G-5.	TEMP DROP code	G-10

#### **CHAPTER 1**

#### INTRODUCTION

- 1.1. General. The tropical cyclone warning service is an interdepartmental effort to provide the United States and designated international recipients with forecasts, warnings, and assessments concerning tropical and subtropical weather systems. The National Oceanic and Atmospheric Administration (NOAA) of the Department of Commerce (DOC) is responsible for providing forecasts and warnings for the Atlantic and Eastern and Central Pacific Oceans while the Department of Defense (DOD) provides the same services for the Western Pacific and Indian Ocean (see Figure 1-1). NOAA, along with other Federal agencies such as the U.S. Navy and the National Aeronautics and Space Administration (NASA), also conducts supporting research efforts to improve tropical cyclone warning services. The bottom line--this interdepartmental cooperation achieves economy and efficiency in the provision of the tropical cyclone warning services to the Nation. The *National Hurricane Operations Plan* provides the basis for implementing agreements reached at the Interdepartmental Hurricane Conference (IHC), which is sponsored annually by the Office of the Federal Coordinator for Meteorological Services and Supporting Research. The goal of the IHC is to bring together the responsible Federal agencies to achieve agreement on items of mutual concern related to tropical cyclone warning services for the Atlantic and Pacific Oceans.
- 1.2. Scope. The procedures and agreements contained herein apply to the Atlantic Ocean, Gulf of Mexico, Caribbean Sea, and the Pacific Ocean. The plan defines the role of the individual agencies participating in the tropical cyclone warning service when more than one agency is involved in the delivery of service in any specific area. When a single agency is involved in any specific area, that agency's procedures should be contained in internal documents and, to the extent possible, be consistent with NHOP practices and procedures. Please note that under the National Weather Service Modernization Plan, the former National Hurricane Center (NHC) was incorporated into the Tropical Prediction Center (TPC), one of the seven service-oriented centers and two central support activities that comprise the National Centers for Environmental Prediction (NCEP)--formerly the National Meteorological Center. The tropical cyclone warning mission still resides with the NHC (Hurricane Specialist Unit), which is a major component of the TPC. For completeness, the NHC will be referred to as TPC/NHC throughout the document.

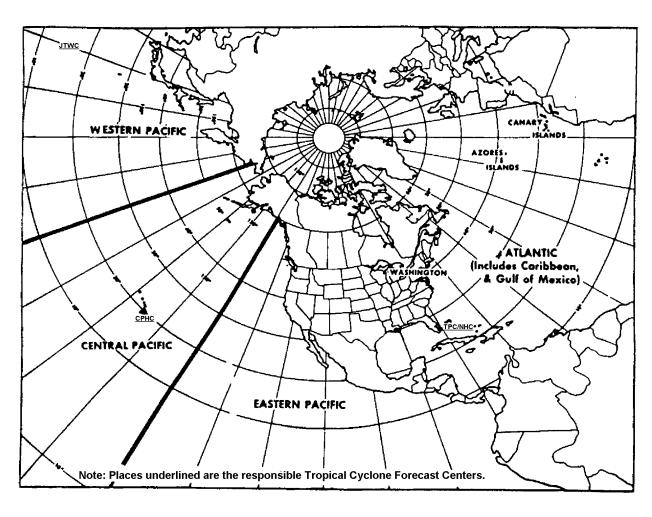


Figure 1-1. Tropical cyclone forecast centers' areas of responsibility

Note: While the Joint Typhoon Warning Center (JTWC) has physically moved to Pearl Harbor, Hawaii, its area of responsibility remains unchanged.

#### **CHAPTER 2**

#### RESPONSIBILITIES OF COOPERATING FEDERAL AGENCIES

**2.1.** General. The Department of Commerce (DOC), through the National Oceanic and Atmospheric Administration (NOAA), is charged with the overall responsibility to implement a responsive, effective national tropical cyclone warning service. Many local, state, and Federal agencies play a vital role in this system; their cooperative efforts help ensure that necessary preparedness actions are taken to minimize loss of life and destruction of property. The joint participation by the Department of Defense (DOD) and the Department of Transportation (DOT) with the DOC brings to bear those limited and expensive Federal resources considered essential for storm detection and accurate forecasting. This cooperative effort has proven to be a cost-effective, highly responsive endeavor to meet national requirements for tropical cyclone warning information.

#### 2.2. DOC Responsibilities.

**2.2.1. Forecast and Warning Services.** The DOC will provide timely dissemination of forecasts, warnings, and all significant information regarding tropical and subtropical cyclones to the appropriate agencies, marine and aviation interests, and the general public.

# **2.2.2. Support to DOD.** Through NOAA's National Weather Service (NWS), the DOC will:

- Consult, as necessary, with the DOD regarding their day-to-day requirements for forecast/advisory services and attempt to meet these requirements within the capabilities of the tropical cyclone warning service.
- Provide, through the Tropical Prediction Center/National Hurricane Center (TPC/NHC), the coordinated DOC requirements for weather reconnaissance and other meteorological data to be acquired by the DOD on tropical or subtropical cyclones and disturbances.
- Provide facilities, administrative support, and the means to disseminate meteorological data for the Chief, Aerial Reconnaissance Coordination, All Hurricanes (CARCAH) as agreed to by the DOC and DOD.
- Provide the DOD with basic meteorological information, warnings, forecasts, and
  associated prognostic reasoning concerning location, intensity, and forecast
  movement of tropical and subtropical cyclones in the following maritime areas,
  including the adjacent states and possessions of the United States:

- < Atlantic Ocean (north of the equator including the Caribbean Sea and Gulf of Mexico). Advisories are the responsibility of the Director, TPC/NHC, Miami, FL. The TPC/NHC will consult with the Naval Atlantic Meteorology and Oceanography Center (NAVLANTMETOCCEN), Norfolk, VA, prior to issuing initial and final advisories and prior to issuing any advisory that indicates a significant change in forecast of intensity or track from the previous advisory. Exchange of information is encouraged on subsequent warnings when significant changes are made or otherwise required.</p>
- Eastern Pacific Ocean (north of the equator and east of 140EW). Advisories are the responsibility of the Director, TPC/NHC, Miami, FL. The TPC/NHC will consult with the Joint Typhoon Warning Center (JTWC), Pearl Harbor, HI, prior to issuing initial and final advisories and prior to issuing any advisory that indicates a significant change in forecast of intensity or track from the previous advisory. Exchange of information is encouraged on subsequent warnings when significant changes are made or otherwise required.
- Central Pacific Ocean (north of the equator between 140EW and 180E). Advisories are the responsibility of the Director, Central Pacific Hurricane Center (CPHC), Honolulu, HI. The CPHC will consult with JTWC prior to issuing initial and final advisories and prior to issuing any advisory that indicates a significant change in forecast of intensity or track from the previous advisory. Exchange of information is encouraged on subsequent warnings when significant changes are made or otherwise required.
- West Pacific Ocean (Guam and Micronesia). Public advisories are prepared by the NWS Forecast Office, Tiyan, Guam, using the tropical cyclone forecasts/advisories prepared by JTWC.
- **2.2.3. Post Analysis of Tropical Cyclones.** The DOC, through NWS, will conduct an annual post analysis for all tropical cyclones in the Atlantic and the Pacific regions east of 180E and prepare an annual hurricane report for issue to interested agencies.
- **2.2.4.** Environmental Satellite Systems. The National Environmental Satellite, Data, and Information Service (NESDIS) will:
  - Operate DOC environmental satellite systems capable of providing coverage of meteorological conditions in the tropics during the tropical cyclone season, and monitor and interpret DOC satellite imagery.

- Obtain, as necessary, National Aeronautics and Space Administration (NASA) research and development satellite data and Defense Meteorological Satellite Program (DMSP) data for NWS operational use and to comply with TPC/NHC and CPHC satellite data requirements.
- Provide, resources permitting, surveillance support with fixes and/or intensity estimates to the Joint Typhoon Warning Center (JTWC), TPC/NHC, and CPHC through analysis of all available satellite imagery.




Figure 2-1. Typhoon Pongsona, December 9, 2002

- **2.2.5. Data Buoy Systems.** Through the National Data Buoy Center (NDBC), the DOC will, subject to available funding, develop, deploy, and operate environmental data buoy systems and automated coastal stations to support the data requirements of TPC/NHC and CPHC.
- **2.2.6. Weather Reconnaissance.** Through the NOAA Office of Marine and Aviation Operations (OMAO), DOC will provide weather reconnaissance flights, including synoptic surveillance, as specified in Chapter 5, unless relieved of these responsibilities by the Administrator of NOAA.

#### **2.3. DOD Responsibilities**. The DOD will:

- Disseminate in a timely manner significant meteorological information on tropical and subtropical cyclones to the NWS.
- Provide TPC/NHC and CPHC current DOD requirements for tropical and subtropical cyclone advisories.
- Meet DOC requirements for aircraft reconnaissance and other special observations as agreed to by DOD and DOC (see Appendix *F*).
- Provide at TPC/NHC a 24-hour aircraft operations interface--Chief, Aerial Reconnaissance Coordination, All Hurricanes (CARCAH).
- Designate CARCAH as the liaison to TPC/NHC. CARCAH will serve as TPC/NHC's point of contact to request special DOD observations in support of this plan; i.e., DMSP fixes, additional upper-air observations, etc.
- Provide weather reconnaissance data monitor services to evaluate and disseminate reconnaissance reports.
- Provide, resources permitting, through the Air Force Weather Agency (AFWA), Offutt AFB, NE, and the 17<sup>th</sup> Operational Weather Squadron Meteorological Satellite (MetSat) Operations Flight (17 OWS/WXJ), Joint Typhoon Warning Center, Pearl Harbor, HI, surveillance support with fixes and or intensity and gale-wind estimates to all United States tropical cyclone warning agencies through analysis of satellite imagery obtained primarily from the DMSP system. AFWA support will typically be world-wide, while the JTWC MetSat Operations Flight support focuses on the Indian Ocean and the Central, South, and Northwest Pacific Ocean.
- Western Pacific Ocean (north of the equator): Provide NWS with basic meteorological information, forecasts, and associated prognostic reasoning, concerning location, intensity and forecast movement of tropical cyclones for the Northwest Pacific west of 180°. JTWC will consult with the NWS Forecast Office (NWSFO), Tiyan, Guam, regarding all tropical cyclones affecting Micronesia and

Guam. Consultation will occur prior to issuing initial and final advisories and prior to issuing any advisory that indicates a significant change in forecast intensity or track from the previous advisory.

- Initiate, monitor, and update satellite invest areas on the tropical cyclone satellite websites provided by the Fleet Numerical Meteorology and Oceanography Center (FNMOC) and the Naval Research Laboratory (NRL), Monterey, California. TPC/NHC and CPHC will coordinate with JTWC on the initiation of desired invest areas and will provide JTWC numbers for invest areas as required.
- Deploy, through the Naval Oceanographic Office (NAVOCEANO), drifting data buoys in support of Commander-in-Chief, Atlantic Fleet (CINCLANTFLT) requirements.

# 2.4. **DOT Responsibilities**.

- **2.4.1. Information Dissemination.** The DOT will provide NWS with timely dissemination of significant information received regarding tropical and subtropical cyclones.
- **2.4.2. Flight Assistance.** Through the Federal Aviation Administration (FAA), the DOT will provide air traffic control, communications, and flight assistance services.
- **2.4.3.** U. S. Coast Guard. The DOT will provide the following through the U.S. Coast Guard:
  - Personnel, vessel, and communications support to the NDBC for development, deployment, and operation of moored environmental data buoy systems.
  - Surface observations to NWS from its coastal facilities and vessels.
  - Communications circuits for relay of weather observations to NWS in selected areas.
  - Coastal broadcast facilities at selected locations for tropical storm or hurricane forecasts and warnings.
- **2.5.** Annual Liaison with Other Nations. The DOD, DOC, and DOT will cooperate in arranging an annual trip to the Caribbean and the Gulf of Mexico area to carry out a continuing and effective liaison with the directors of meteorological services, air traffic control agencies, and disaster preparedness agencies of nations in those areas, regarding the provision of tropical cyclone warning services. The Air Force Reserve Command (AFRC) and TPC/NHC jointly have the responsibility to plan and execute this mission, resources permitting. TPC/NHC will coordinate with the meteorological services in the countries to be visited. AFRC will fly the mission and will issue

invitational travel orders (ITO) to the TPC/NHC Director and staff, other U.S. officials, and the media on a non-interference, non-reimbursable basis.

- **2.6.** <u>Air Traffic Control/Flight Operations Coordination</u>. The operations officers of the principal flying units, the Assistant Manager, Operations, Air Traffic Control System Command Center, Herndon, VA, and the assistant managers for traffic management or assistant manager for military operations, as appropriate, at key Air Route Traffic Control Centers (ARTCC) will maintain a close working relationship on a continuing basis to ensure mission success under actual tropical storm conditions. This will involve visits to each other's facilities, familiarization flights, and telephone and teletype communications to improve the understanding of each other's requirements and capabilities.
- **2.6.1. Gulf of Mexico Weather Reconnaissance.** The 53rd Weather Reconnaissance Squadron and the NOAA Aircraft Operations Center operations officers will maintain a close working relationship with the Air Traffic Control System Command Center, the ARTCCs, and the Fleet Aerial Control and Surveillance Facility (FACSFAC) for the coordination of weather reconnaissance flights in the Gulf of Mexico and over the Caribbean Sea in particular, and in the United States in general. The operations officers will:
  - Request the assistance of the appropriate ARTCC/FACSFAC in support of the *National Hurricane Operations Plan*.
  - Provide the current operations officer's name and telephone number to the appropriate ARTCC and FACSFAC.
  - Publish the unit's telephone numbers [Defense Switched Network (DSN)/Commercial] and teletype address code for Service B (Appendix I).
- **2.6.2. Air Traffic Control Assistance.** The Air Traffic Control System Command Center, appropriate ARTCCs, and FACSFAC will maintain a close working relationship with the weather reconnaissance units and provide airspace and air traffic control assistance to the extent possible. Those organizations will:
  - Provide the current names and telephone numbers of points of contact to the flying units.
  - Publish telephone numbers (DSN/Commercial) and teletype code for Service B (Appendix I).

#### **CHAPTER 3**

# GENERAL OPERATIONS AND PROCEDURES OF THE NATIONAL WEATHER SERVICE HURRICANE CENTERS

**3.1.** General. This chapter describes the products, procedures, and communications headers used by the Tropical Prediction Center/National Hurricane Center (TPC/NHC) and the Central Pacific Hurricane Center (CPHC). See Appendix A for a description of local National Weather Service (NWS) office products which support the tropical cyclone forecast and warning program.

### 3.2. Products.

- **3.2.1. Tropical Weather Outlook (TWO).** Tropical weather outlooks are prepared and issued by the TPC/NHC and CPHC during their respective hurricane seasons. The TPC/NHC writes TWOs for both the Atlantic and Eastern Pacific Basins. They are transmitted at 0530, 1130, 1730, and 2230 Eastern Local Time in the Atlantic and at 0400, 1000, 1600, and 2200 Pacific Local Time. In the Central Pacific, TWOs are transmitted by the CPHC at 0200, 0800, 1400, and 2000 UTC. The outlook briefly describes significant areas of disturbed weather and their potential for tropical cyclone development out to 48 hours. A tropical weather summary of Atlantic, Eastern Pacific, and Central Pacific tropical cyclone activity will be prepared and issued at the end of each month during the hurricane season.
- **3.2.2. Tropical Cyclone Discussion.** The TPC/NHC and the CPHC will, as appropriate, issue tropical cyclone discussions on Atlantic, Eastern Pacific, and Central Pacific tropical cyclones at 0300, 0900, 1500, and 2100 UTC. Discussions will contain preliminary prognostic positions and maximum wind-speed forecasts up to 72 hours; will describe objective techniques, synoptic features, and climatology used; and will provide reasons for track changes.
- 3.2.3. Tropical Cyclone Public Advisories. Tropical cyclone public advisories are issued by the TPC/NHC for all tropical cyclones in the Atlantic. In the Eastern Pacific, tropical cyclone public advisories are issued by TPC/NHC for tropical cyclones that are expected to affect land within 48 hours. In the Central Pacific, tropical cyclone public advisories are issued by CPHC for all tropical cyclones within the area of responsibility. Tropical cyclone public advisories are issued at the same time scheduled tropical cyclone forecast/advisories are issued; i.e., 0300, 0900, 1500, and 2100 UTC. Watch and warning break points are listed in Appendix B. In the Western Pacific, public advisories are issued by the NWS Forecast Office (WFO), Tiyan, Guam, for all tropical cyclones within the Territory of Guam and Micronesia, using tropical cyclone forecasts/advisories prepared by the Joint Typhoon Warning Center (JTWC) as guidance.

[NOTE: To further publicize local products, when a tropical cyclone threatens a land area, the following statement shall be included in the advisory..."For storm information specific to your area...please monitor products issued by your local weather office." Tropical cyclone public advisories use statute miles for distance and miles per hour for speed. Nautical miles and knots may be added at the discretion of the centers. Atlantic advisories should include the metric units in kilometers and kilometers per hour following the equivalent English units except when the United States is the only country threatened.]

**3.2.4. Tropical Cyclone Forecast/Advisories.** Tropical cyclone forecast/advisories are issued by the TPC/NHC and the CPHC. See Section 4.3 for content and format of the advisories. In both the Atlantic and Pacific, the advisories are scheduled for 0300, 0900, 1500, and 2100 UTC. Pacific advisories should be transmitted 15 minutes before the effective time. In the Western Pacific, tropical cyclone forecasts/advisories are issued by the JTWC; Appendix C provides a listing of the abbreviated communications headings and titles for JTWC products. Information on the broadcast of tropical cyclone information to coastal and high-seas shipping can be found in Chapter 9, Marine Weather Broadcasts.

## 3.2.5. Probability of Hurricane/Tropical Storm Conditions.

**3.2.5.1. When Issued.** The probability of hurricane/tropical storm conditions shall be issued in tabular form at regularly scheduled tropical cyclone public advisory and tropical cyclone forecast/advisory times. These probabilities will generally be carried for all named storms in the Atlantic Basin<sup>1</sup> within 72 hours of forecasted landfall. In addition, TPC/NHC may issue probabilities for tropical depressions forecast to become named storms and be a threat to land within 72 hours. When a tropical cyclone is forecast to track parallel to a coastline, maximum values over water points should be included, and the tropical cyclone public advisory should state that the highest probabilities are over water. The 72-hour cumulative probabilities of less than 5 percent are not included in the transmitted probability tables.

**3.2.5.2. When Computed.** The probabilities, which are based on the official forecast track, should be issued when the 72-hour forecast position approaches the coast and should be carried in advisories until the storm makes landfall. Two conditions in which probability information should not be issued are: (1) the hurricane/tropical storm has made landfall and is not expected to reemerge over water and/or (2) the computed probability values are not significant. At the discretion of the hurricane forecaster, probabilities need not be listed for sites where the tropical storm or hurricane would likely be over land or less than tropical storm strength at the time it would affect the site. TPC/NHC may include a brief explanation of probabilities in the advisory.

These probabilities should be computed shortly after synoptic times for the 0-24, 24-36, 36-48, and 48-72 hours. A total probability for the next 72 hours should be shown in the last column and should represent a total of all forecast periods. The probability of the storm striking a coastal location within 48 hours may be determined by adding the 0-24, 24-36, and 36-48 hour probabilities. If the probability for a location is less than 1 percent, an "X" will be indicated in the table. If probabilities are not to be issued, a statement will be included in both the tropical cyclone public advisory and the tropical cyclone forecast/advisory. Refer to *Probability of Hurricane/Tropical Storm Conditions: A User's Manual* for further information.

<sup>&</sup>lt;sup>1</sup> Atlantic Basin includes the Atlantic, Caribbean, and Gulf of Mexico

**3.2.5.3. Locations.** When appropriate, specific probabilities will be computed for the following locations:

Brownsville, TX Fort Pierce, FL Corpus Christi, TX Cocoa Beach, FL Port O'Connor, TX Daytona Beach, FL Galveston, TX Jacksonville, FL Port Arthur, TX Savannah, GA New Iberia, LA Charleston, SC New Orleans, LA Myrtle Beach, SC Buras, LA Wilmington, NC Gulfport, MS Morehead City, NC Mobile, AL Cape Hatteras, NC Norfolk, VA Pensacola, FL Ocean City, MD Panama City, FL Apalachicola, FL Atlantic City, NJ St. Marks, FL New York City, NY Cedar Key, FL Montauk Point, NY Tampa, FL Providence, RI

Venice, FL Nantucket Island, MA Fort Myers, FL Hyannis, MA

Marco Island, FL

Key West, FL

Marathon, FL

Miami, FL

West Palm Beach, FL

28N 93W
29N 85W

Hyannis, MA
Boston, MA
Portland, ME
Bar Harbor, ME
Eastport, ME
28N 93W
28N 95W

29N 85W 28N 95W 29N 87W 27N 96W 28N 89W 25N 96W

28N 91W

Note: Probabilities are not issued for the west coast of the continental United States, Hawaii, and the Territory of Guam and Micronesia.

- **3.2.6. Tropical Cyclone Updates.** Tropical cyclone updates are brief statements in lieu of or preceding special forecasts to inform of significant changes in a tropical cyclone, or to post or cancel watches and warnings.
- **3.2.7. Tropical Cyclone Position Estimates**. The hurricane centers and WFO Guam may issue a position estimate between 2-hourly intermediate public advisories whenever sufficient, reliable radar center fix information is available. Position estimates disseminated to the public, DOD, and other Federal agencies will provide geographical positions in two ways: by latitude and longitude and by distance and direction from a well-known point.

- **3.2.8. Special Tropical Disturbance Statement.** Special tropical disturbance statements may be issued to furnish information on strong formative, non-depression systems.
- **3.2.9. HPC Public Advisories (TCP)**. The National Centers for Environmental Prediction's Hydrological Prediction Center (HPC) will issue public advisories after subtropical and named tropical cyclones have moved inland, NHC advisories have been discontinued and the storm system remains a threat to inland areas primarily due to heavy rain and flash flooding. Advisories will not be issued for storms entering the coast of Mexico not posing an immediate flash flood threat to the conterminous United States. Advisories are issued at 0300, 0900, 1500, and 2100 UTC. They will continue to be numbered in sequence with tropical cyclone advisories and will reference the former storm's name in the text. Content will refer to the decaying system's position, intensity, general forecast trends, highlight impacts which occurred and are expected to occur (usually in relation to heavy rain/flooding and tornadoes), and indicate when the next summary will be issued. Advisories will terminate when the threat of flash flooding has ended or when the remnants of these storms can no longer be distinguished from other synoptic features capable of producing flash floods.
- **3.2.10. Tropical Disturbance Rainfall Estimates.** As required, the TPC/NHC/CPHC will issue satellite-based rainfall estimates for tropical disturbances and tropical cyclones within 36 hours of forecasted landfall.
- **3.2.11. Tropical Weather Summary (Monthly).** NHC and CPHC will prepare and issue these products each month during the hurricane season. The product will summarize the previous month's tropical cyclone activity. The last product issued at the end of the hurricane season will summarize November's activity plus the activity for the whole season.
- **3.2.12. Tropical Cyclone Summary Fixes.** CPHC will issue these products when a tropical cyclone is classifiable using the Dvorak technique. Fixes will be issued for the north central Pacific from 140EW to 180E and for the south central Pacific from 120EW to 160EE. After the initial tropical cyclone fix, succeeding fixes will be done at approximately 0000, 0600, 1200, and 1800 UTC as long as the system is classifiable using the Dvorak technique.
- 3.2.13. Tropical Cyclone Danger Area Graphic. The Tropical Cyclone Danger Area is a graphical marine product depicting a tropical cyclone's track (out to 72 hours) and shades in a danger area determined by adding 100, 200, and 300 nautical miles plus the 34-knot wind radii to the 24-, 48-, and 72- hour forecast position respectively in the Atlantic and east Pacific. For the central Pacific, the shaded danger area will vary in width dependent upon the hurricane specialist's confidence in the track and the length of the 34-knot wind radii. In addition, areas of possible tropical cyclone genesis (out to 36 hours) are included and depicted as either a circular, rectangle, oval, or polygon shaped area. The product is prepared by the TPC and covers the entire Atlantic north of the equator and the Pacific north of the equator from the Mexican and Central America coast west to 140EW. CPHC prepares a separate chart for 140EW to the International Dateline north of the equator. The product is disseminated four times per day during the hurricane season within 1 hour after the advisory package issuance. This would be at 0400, 1000, 1600 and 2200 UTC.

3.2.14 Aviation Tropical Cyclone Advisory (TCA). The TCA is intended to provide short-term tropical cyclone forecast guidance for international aviation safety and routing purposes. The product is prepared by TPC/NHC and CPHC for all ongoing tropical cyclone activity in their respective areas of responsibility. This requirement is stated in the World Meteorological Organization Region IV hurricane plan. TCAs list the current TC position, motion and intensity, and 12- and 24-hour forecast positions and intensities. It is an alphanumeric text product produced by hurricane forecasters and consists of information extracted from the official forecasts. This forecast is produced from subjective evaluation of current meteorological and oceanographic data as well as output from numerical weather prediction models, and is coordinated with affected WFOs, the National Centers, and the Department of Defense. It is prepared four times daily and issued at 0300, 0900, 1500, and 2100 UTC.

```
FKaa2i CCCC DDHHMM

SPFxxx

(TROPICAL CYCLONE TYPE) ICAO ADVISORY NUMBER ##

ISSUING OFFICE CITY STATE

time am/pm time_zone day mon DD YYYY

TEXT

$$
```

Figure 3-1. Aviation Tropical Cyclone Advisory Format

# 3.3. <u>Designation of Tropical and Subtropical Cyclones.</u>

**3.3.1.** Numbering of Tropical and Subtropical Depressions. The hurricane centers are responsible for numbering tropical and subtropical depressions in their areas of responsibility. Tropical depressions shall be numbered consecutively beginning each season with the spelled out number "ONE." For ease in differentiation, tropical depression numbers shall include the suffix "E" for Eastern Pacific, "C" for Central Pacific, or "W" for Western Pacific, after the number. In both the Atlantic and Pacific, once the depression has reached tropical storm intensity, it shall be named and the depression number dropped. The depression number will not be used again until the following year. Give tropical cyclones a name in the first advisory after intensifying to 34 knots (39 mph) or greater.

The following rules apply for tropical cyclones passing from one basin to another: Retain the name if a tropical cyclone passes from one basin into another basin as a tropical cyclone; i.e., advisories are continuous. An unnamed tropical depression will also retain its number (e.g. Tropical Depression Six-E remains Tropical Depression Six-E) if it crosses into another area of responsibility. For unnamed tropical depressions moving from west to east across 180E, CPHC will use the same number as previously assigned by the Regional Specialized Meteorological Center (RSMC) Tokyo. Additionally, CPHC will provide the associated JTWC number, if different, in parentheses.

Within a basin, if the remnant of a tropical cyclone redevelops into a tropical cyclone, it is assigned its original number or name. If the remnants of a former tropical cyclone regenerate in a new basin, the regenerated tropical cyclone will be given a new designation.

- **3.3.1.1. Atlantic Basin.** Depression numbers, ONE, TWO, THREE, will be assigned by the TPC/NHC after advising the Naval Atlantic Meteorology and Oceanography Center (NAVLANTMETOCCEN) Norfolk.
- **3.3.1.2. Pacific East of 140EW.** Depression numbers, with the suffix E, e.g., ONE-E, TWO-E, THREE-E, will be assigned by the TPC/NHC after advising JTWC, Pearl Harbor, HI. The assigned identifier shall be retained even if the depression passes into another warning area.
- **3.3.1.3. Pacific West of 140EW and East of 180E.** Depression numbers, with suffix C; e.g., ONE-C, TWO-C, THREE-C, will be assigned by the CPHC after advising JTWC.
- **3.3.1.4.** Pacific West of 180E and North of 0E. Depression numbers, with suffix W; e.g., ONE-W, TWO-W, THREE-W, are assigned by JTWC.
- **3.3.1.5. Subtropical Depressions.** A single list of numbers and names will be used for all tropical and subtropical cyclones. Therefore, numbering of subtropical depressions will follow the same procedure as tropical depressions. For example, if the first subtropical depression follows the first tropical depression, the subtropical depression will be given the designation SUBTROPICAL DEPRESSION TWO. If a subtropical depression becomes a subtropical storm, it receives the next available name in the tropical cyclone naming sequence.

### 3.3.2. Numbering and Naming of Tropical and Subtropical Cyclones.

3.3.2.1 Numbering and Naming Tropical Cyclones. Tropical cyclone centers will number tropical depressions in their areas of responsibility. Number tropical depressions consecutively beginning each season with the spelled out number "ONE." In the north Pacific, for ease in differentiation, tropical depression numbers, assigned by NHC or CPHC, will include the suffix "E" for eastern (east of 140E west longitude) or "C," for central (180E to 140E west longitude) respectively, after the number. In both the Atlantic and Pacific, once the depression reaches tropical storm intensity, name it and drop the depression number. The depression number will not be used again until the following year. Give tropical cyclones a name in the first advisory after intensifying to 34 knots (39 mph) or greater.

The following rules apply for tropical cyclones passing from one basin to another: Retain the name if a tropical cyclone passes from one basin into another basin as a tropical cyclone, i.e. advisories are continuous. An unnamed tropical depression will also retain its number (e.g. Tropical Depression Six-E remains Tropical Depression Six-E) if it crosses into another area of responsibility. For unnamed tropical depressions moving from west to east across 180E, CPHC will use the same number as previously assigned by the Regional Specialized Meteorological Center (RSMC) Tokyo. Additionally, CPHC will provide the associated Joint Typhoon Warning Center (JTWC) number, if different, in parentheses.

Within a basin, if the remnant of a tropical cyclone redevelops into a tropical cyclone, it is assigned its original number or name. If the remnants of a former tropical cyclone regenerate in a new basin, the regenerated tropical cyclone will be given a new designation.

- 3.3.2.2 Numbering and Naming Subtropical Storms. A single list of numbers and names will be used for all tropical and subtropical cyclones. Therefore, numbering of subtropical depressions will follow the same procedure as tropical depressions. For example, if the first subtropical depression follows the first tropical depression, the subtropical depression will be given the designation SUBTROPICAL DEPRESSION TWO. If a subtropical depression becomes a subtropical storm, it receives the next available name in the tropical cyclone naming sequence.
- 3.3.2.3. Numbering Advisories and Tropical/Subtropical Cyclone Discussions. Number tropical and subtropical cyclone advisories and discussions in the Atlantic and the Pacific similarly. Number scheduled and special advisories and TCDs consecutively beginning with the number 1 (not spelled out) for each new tropical or subtropical cyclone, and continue through the duration of the cyclone. In situations where only TCMs and TCDs are being written (tropical cyclones in the eastern Pacific not threatening land) and at a later time a public advisory is required, the public advisory number will match the corresponding TCM. In both the Atlantic and the Pacific, intermediate advisories and TCDs will retain the advisory number of the scheduled or special advisory they update and append an alphabetic designator (e.g., "HURRICANE ALLISON INTERMEDIATE ADVISORY NUMBER 20A").

## 3.4. Transfer of Warning Responsibility.

- **3.4.1. TPC/NHC to CPHC.** When a tropical or subtropical cyclone approaches 140EW, the coordinated transfer of warning responsibility from TPC/NHC to CPHC will be made and the appropriate advisory issued.
- **3.4.2. CPHC to JTWC/(RSMC, Tokyo).** When a tropical or subtropical cyclone crosses 180Efrom east to west, the coordinated transfer of warning responsibility from CPHC to JTWC will be made and the appropriate advisory issued. At the same time, the CPHC will coordinate with the RSMC, Tokyo so that they are aware that CPHC will be suspending the issuance of advisories.
- **3.4.3. JTWC/(RSMC, Tokyo) to CPHC.** When a tropical or subtropical cyclone crosses 180E from west to east, the coordinated transfer of warning responsibility from JTWC to CPHC will be made. JTWC will append the statement, "Next advisory by CPHC-HNL" to their last advisory. At the same time, the CPHC will coordinate with RSMC, Tokyo so that they are aware that CPHC will be assuming the issuance of advisories.

**Table 3-1. Atlantic Tropical Cyclone Names** 

<u>2003</u>		<u>2004</u>		<u>2005</u>	
ANA		ALEX		ARLENE	
BILL		BONNIE		BRET	
CLAUDETTE claw-DET		CHARLEY		CINDY	
DANNY		DANIELLE	dan-YELL	DENNIS	
ERIKA	ERR-ree-ka	EARL		<b>EMILY</b>	
FABIAN	FAY-bee-in	FRANCES		FRANKLIN	
GRACE		GASTON		GERT	
HENRI	ahn-REE	HERMINE	her-MEEN	HARVEY	
ISABEL	IS-a-bell	IVAN	eye-van	IRENE	
JUAN	WAN	<b>JEANNE</b>	JEEN	JOSE	ho-ZAY
KATE		KARL		KATRINA	ka-TREE-na
LARRY		LISA	LEE-sa	LEE	
MINDY		<b>MATTHEW</b>		MARIA	ma-REE-ah
NICHOLAS	NIK-o-las	NICOLE	ni-COLE	NATE	
ODETTE	o-DET	OTTO		OPHELIA	o-FEEL-ya
PETER		PAULA		PHILIPPE	fe-leep
ROSE		RICHARD	RICH-erd	RITA	
SAM		SHARY	SHA-ree	STAN	
TERESA	te-REE-sa	TOMAS	to-MAS	TAMMY	
VICTOR	VIC-ter	VIRGINIE	vir-JIN-ee	VINCE	
WANDA		WALTER		WILMA	
<u>2006</u>		<u>2007</u>		<u>2008</u>	
ALBERTO	al-BAIR-toe	ANDREA		ARTHUR	
ALBERTO BERYL	al-BAIR-toe BER-ril	ANDREA BARRY		ARTHUR BERTHA	BUR-tha
ALBERTO BERYL CHRIS		ANDREA BARRY CHANTAL	shan-TAHL	ARTHUR BERTHA CRISTOBAL	BUR-tha
ALBERTO BERYL CHRIS DEBBY	BER-ril	ANDREA BARRY CHANTAL DEAN		ARTHUR BERTHA CRISTOBAL DOLLY	
ALBERTO BERYL CHRIS DEBBY ERNESTO		ANDREA BARRY CHANTAL DEAN ERIN	AIR-in	ARTHUR BERTHA CRISTOBAL DOLLY EDOUARD	BUR-tha
ALBERTO BERYL CHRIS DEBBY ERNESTO FLORENCE	BER-ril	ANDREA BARRY CHANTAL DEAN ERIN FELIX	AIR-in FEEL-ix	ARTHUR BERTHA CRISTOBAL DOLLY EDOUARD FAY	
ALBERTO BERYL CHRIS DEBBY ERNESTO FLORENCE GORDON	BER-ril er-NES-toe	ANDREA BARRY CHANTAL DEAN ERIN FELIX GABRIELLE	AIR-in FEEL-ix ga-bree-EL	ARTHUR BERTHA CRISTOBAL DOLLY EDOUARD FAY GUSTAV	
ALBERTO BERYL CHRIS DEBBY ERNESTO FLORENCE GORDON HELENE	BER-ril er-NES-toe he-LEEN	ANDREA BARRY CHANTAL DEAN ERIN FELIX GABRIELLE HUMBERTO	AIR-in FEEL-ix	ARTHUR BERTHA CRISTOBAL DOLLY EDOUARD FAY GUSTAV HANNA	
ALBERTO BERYL CHRIS DEBBY ERNESTO FLORENCE GORDON HELENE ISAAC	BER-ril er-NES-toe	ANDREA BARRY CHANTAL DEAN ERIN FELIX GABRIELLE HUMBERTO INGRID	AIR-in FEEL-ix ga-bree-EL	ARTHUR BERTHA CRISTOBAL DOLLY EDOUARD FAY GUSTAV HANNA IKE	eh-DWARD
ALBERTO BERYL CHRIS DEBBY ERNESTO FLORENCE GORDON HELENE ISAAC JOYCE	BER-ril er-NES-toe he-LEEN	ANDREA BARRY CHANTAL DEAN ERIN FELIX GABRIELLE HUMBERTO INGRID JERRY	AIR-in FEEL-ix ga-bree-EL	ARTHUR BERTHA CRISTOBAL DOLLY EDOUARD FAY GUSTAV HANNA IKE JOSEPHINE	
ALBERTO BERYL CHRIS DEBBY ERNESTO FLORENCE GORDON HELENE ISAAC JOYCE KIRK	BER-ril er-NES-toe he-LEEN	ANDREA BARRY CHANTAL DEAN ERIN FELIX GABRIELLE HUMBERTO INGRID JERRY KAREN	AIR-in FEEL-ix ga-bree-EL	ARTHUR BERTHA CRISTOBAL DOLLY EDOUARD FAY GUSTAV HANNA IKE JOSEPHINE KYLE	eh-DWARD
ALBERTO BERYL CHRIS DEBBY ERNESTO FLORENCE GORDON HELENE ISAAC JOYCE KIRK LESLIE	BER-ril er-NES-toe he-LEEN EYE-zak	ANDREA BARRY CHANTAL DEAN ERIN FELIX GABRIELLE HUMBERTO INGRID JERRY KAREN LORENZO	AIR-in FEEL-ix ga-bree-EL	ARTHUR BERTHA CRISTOBAL DOLLY EDOUARD FAY GUSTAV HANNA IKE JOSEPHINE KYLE LILI	eh-DWARD
ALBERTO BERYL CHRIS DEBBY ERNESTO FLORENCE GORDON HELENE ISAAC JOYCE KIRK LESLIE MICHAEL	BER-ril er-NES-toe he-LEEN EYE-zak MIKE-el	ANDREA BARRY CHANTAL DEAN ERIN FELIX GABRIELLE HUMBERTO INGRID JERRY KAREN LORENZO MELISSA	AIR-in FEEL-ix ga-bree-EL	ARTHUR BERTHA CRISTOBAL DOLLY EDOUARD FAY GUSTAV HANNA IKE JOSEPHINE KYLE LILI MARCO	eh-DWARD
ALBERTO BERYL CHRIS DEBBY ERNESTO FLORENCE GORDON HELENE ISAAC JOYCE KIRK LESLIE MICHAEL NADINE	BER-ril er-NES-toe he-LEEN EYE-zak	ANDREA BARRY CHANTAL DEAN ERIN FELIX GABRIELLE HUMBERTO INGRID JERRY KAREN LORENZO MELISSA NOEL	AIR-in FEEL-ix ga-bree-EL	ARTHUR BERTHA CRISTOBAL DOLLY EDOUARD FAY GUSTAV HANNA IKE JOSEPHINE KYLE LILI MARCO NANA	eh-DWARD
ALBERTO BERYL CHRIS DEBBY ERNESTO FLORENCE GORDON HELENE ISAAC JOYCE KIRK LESLIE MICHAEL NADINE OSCAR	BER-ril er-NES-toe he-LEEN EYE-zak MIKE-el	ANDREA BARRY CHANTAL DEAN ERIN FELIX GABRIELLE HUMBERTO INGRID JERRY KAREN LORENZO MELISSA NOEL OLGA	AIR-in FEEL-ix ga-bree-EL oom-BAIR-to	ARTHUR BERTHA CRISTOBAL DOLLY EDOUARD FAY GUSTAV HANNA IKE JOSEPHINE KYLE LILI MARCO NANA OMAR	eh-DWARD JO-ze-feen
ALBERTO BERYL CHRIS DEBBY ERNESTO FLORENCE GORDON HELENE ISAAC JOYCE KIRK LESLIE MICHAEL NADINE OSCAR PATTY	er-NES-toe he-LEEN EYE-zak MIKE-el nay-DEEN	ANDREA BARRY CHANTAL DEAN ERIN FELIX GABRIELLE HUMBERTO INGRID JERRY KAREN LORENZO MELISSA NOEL OLGA PABLO	AIR-in FEEL-ix ga-bree-EL	ARTHUR BERTHA CRISTOBAL DOLLY EDOUARD FAY GUSTAV HANNA IKE JOSEPHINE KYLE LILI MARCO NANA OMAR PALOMA	eh-DWARD  JO-ze-feen  pa-LOW-ma
ALBERTO BERYL CHRIS DEBBY ERNESTO FLORENCE GORDON HELENE ISAAC JOYCE KIRK LESLIE MICHAEL NADINE OSCAR PATTY RAFAEL	BER-ril er-NES-toe he-LEEN EYE-zak MIKE-el	ANDREA BARRY CHANTAL DEAN ERIN FELIX GABRIELLE HUMBERTO INGRID JERRY KAREN LORENZO MELISSA NOEL OLGA PABLO REBEKAH	AIR-in FEEL-ix ga-bree-EL oom-BAIR-to	ARTHUR BERTHA CRISTOBAL DOLLY EDOUARD FAY GUSTAV HANNA IKE JOSEPHINE KYLE LILI MARCO NANA OMAR PALOMA RENE	eh-DWARD JO-ze-feen
ALBERTO BERYL CHRIS DEBBY ERNESTO FLORENCE GORDON HELENE ISAAC JOYCE KIRK LESLIE MICHAEL NADINE OSCAR PATTY RAFAEL SANDY	er-NES-toe he-LEEN EYE-zak MIKE-el nay-DEEN	ANDREA BARRY CHANTAL DEAN ERIN FELIX GABRIELLE HUMBERTO INGRID JERRY KAREN LORENZO MELISSA NOEL OLGA PABLO REBEKAH SEBASTIEN	AIR-in FEEL-ix ga-bree-EL oom-BAIR-to  PA-blow say-BAS-tyan	ARTHUR BERTHA CRISTOBAL DOLLY EDOUARD FAY GUSTAV HANNA IKE JOSEPHINE KYLE LILI MARCO NANA OMAR PALOMA RENE SALLY	eh-DWARD  JO-ze-feen  pa-LOW-ma
ALBERTO BERYL CHRIS DEBBY ERNESTO FLORENCE GORDON HELENE ISAAC JOYCE KIRK LESLIE MICHAEL NADINE OSCAR PATTY RAFAEL SANDY TONY	er-NES-toe he-LEEN EYE-zak MIKE-el nay-DEEN	ANDREA BARRY CHANTAL DEAN ERIN FELIX GABRIELLE HUMBERTO INGRID JERRY KAREN LORENZO MELISSA NOEL OLGA PABLO REBEKAH SEBASTIEN TANYA	AIR-in FEEL-ix ga-bree-EL oom-BAIR-to	ARTHUR BERTHA CRISTOBAL DOLLY EDOUARD FAY GUSTAV HANNA IKE JOSEPHINE KYLE LILI MARCO NANA OMAR PALOMA RENE SALLY TEDDY	eh-DWARD  JO-ze-feen  pa-LOW-ma
ALBERTO BERYL CHRIS DEBBY ERNESTO FLORENCE GORDON HELENE ISAAC JOYCE KIRK LESLIE MICHAEL NADINE OSCAR PATTY RAFAEL SANDY	er-NES-toe he-LEEN EYE-zak MIKE-el nay-DEEN	ANDREA BARRY CHANTAL DEAN ERIN FELIX GABRIELLE HUMBERTO INGRID JERRY KAREN LORENZO MELISSA NOEL OLGA PABLO REBEKAH SEBASTIEN	AIR-in FEEL-ix ga-bree-EL oom-BAIR-to  PA-blow say-BAS-tyan	ARTHUR BERTHA CRISTOBAL DOLLY EDOUARD FAY GUSTAV HANNA IKE JOSEPHINE KYLE LILI MARCO NANA OMAR PALOMA RENE SALLY	eh-DWARD  JO-ze-feen  pa-LOW-ma

If over 21 tropical cyclones occur in a year, the Greek alphabet will be used following the W-named cyclone. *Ike replaces the retired name of Isidore; in the eastern Pacific, Karina replaces Kenna.* 

**Table 3-2. Eastern Pacific Tropical Cyclone Names** 

2003		2004		<u>2005</u>	
ANDRES	ahn DRASE	AGATHA		ADRIAN	
BLANCA	BLAHN kah	BLAS		BEATRIZ	BEE a triz
CARLOS		CELIA		CALVIN	
DOLORES		DARBY		DORA	
ENRIQUE	anh REE kay	<b>ESTELLE</b>		EUGENE	
FELICIA	fa LEE sha	FRANK		FERNANDA	fer NAN dah
GUILLERMO	gee YER mo	GEORGETTE		GREG	
HILDA		HOWARD		HILARY	
IGNACIO	eeg NAH cio	ISIS		IRWIN	
JIMENA	he MAY na	JAVIER		JOVA	Ho vah
KEVIN		KAY		KENNETH	
LINDA		LESTER		LIDIA	
MARTY		<b>MADELINE</b>		MAX	
NORA		NEWTON		NORMA	
OLAF	OH lahf	ORLENE		OTIS	
PATRICIA		PAINE		PILAR	
RICK		ROSLYN		RAMON	rah MONE
SANDRA		SEYMOUR		SELMA	
TERRY		TINA		TODD	
VIVIAN		VIRGIL		VERONICA	
WALDO		WINIFRED		WILEY	
XINA	ZEE nah	XAVIER		XINA	ZEE nah
YORK		YOLANDA	yo LAHN da	YORK	
ZELDA	ZEL dah	ZEKE	•	ZELDA	ZEL dah
<u>2006</u>		<u>2007</u>		<u>2008</u>	
ALETTA	a LET ah	ALVIN		ALMA	AL mah
ALETTA BUD	a LET ah	ALVIN BARBARA		ALMA BORIS	AL mah
ALETTA BUD CARLOTTA	a LET ah	ALVIN BARBARA COSME	COS may	ALMA BORIS CRISTINA	AL mah
ALETTA BUD		ALVIN BARBARA	COS may	ALMA BORIS	AL mah
ALETTA BUD CARLOTTA	ee MILL ya	ALVIN BARBARA COSME	COS may	ALMA BORIS CRISTINA	AL mah  ELL ee dah
ALETTA BUD CARLOTTA DANIEL	ee MILL ya FAH bee o	ALVIN BARBARA COSME DALILA	COS may	ALMA BORIS CRISTINA DOUGLAS ELIDA FAUSTO	
ALETTA BUD CARLOTTA DANIEL EMILIA	ee MILL ya	ALVIN BARBARA COSME DALILA ERICK	COS may	ALMA BORIS CRISTINA DOUGLAS ELIDA FAUSTO GENEVIEVE	ELL ee dah
ALETTA BUD CARLOTTA DANIEL EMILIA FABIO GILMA HECTOR	ee MILL ya FAH bee o GIL mah	ALVIN BARBARA COSME DALILA ERICK FLOSSIE	COS may	ALMA BORIS CRISTINA DOUGLAS ELIDA FAUSTO	ELL ee dah FOW sto her NAHN
ALETTA BUD CARLOTTA DANIEL EMILIA FABIO GILMA	ee MILL ya FAH bee o	ALVIN BARBARA COSME DALILA ERICK FLOSSIE GIL HENRIETTE IVO	·	ALMA BORIS CRISTINA DOUGLAS ELIDA FAUSTO GENEVIEVE	ELL ee dah FOW sto
ALETTA BUD CARLOTTA DANIEL EMILIA FABIO GILMA HECTOR ILEANA JOHN	ee MILL ya FAH bee o GIL mah	ALVIN BARBARA COSME DALILA ERICK FLOSSIE GIL HENRIETTE IVO JULIETTE	·	ALMA BORIS CRISTINA DOUGLAS ELIDA FAUSTO GENEVIEVE HERNAN	ELL ee dah FOW sto her NAHN
ALETTA BUD CARLOTTA DANIEL EMILIA FABIO GILMA HECTOR ILEANA JOHN KRISTY	ee MILL ya FAH bee o GIL mah	ALVIN BARBARA COSME DALILA ERICK FLOSSIE GIL HENRIETTE IVO JULIETTE KIKO	hen ree ETT KEE ko	ALMA BORIS CRISTINA DOUGLAS ELIDA FAUSTO GENEVIEVE HERNAN ISELLE JULIO KARINA	ELL ee dah FOW sto her NAHN ee SELL
ALETTA BUD CARLOTTA DANIEL EMILIA FABIO GILMA HECTOR ILEANA JOHN KRISTY LANE	ee MILL ya FAH bee o GIL mah	ALVIN BARBARA COSME DALILA ERICK FLOSSIE GIL HENRIETTE IVO JULIETTE KIKO LORENA	hen ree ETT  KEE ko low RAY na	ALMA BORIS CRISTINA DOUGLAS ELIDA FAUSTO GENEVIEVE HERNAN ISELLE JULIO KARINA LOWELL	ELL ee dah FOW sto her NAHN ee SELL
ALETTA BUD CARLOTTA DANIEL EMILIA FABIO GILMA HECTOR ILEANA JOHN KRISTY	ee MILL ya FAH bee o GIL mah	ALVIN BARBARA COSME DALILA ERICK FLOSSIE GIL HENRIETTE IVO JULIETTE KIKO	hen ree ETT KEE ko	ALMA BORIS CRISTINA DOUGLAS ELIDA FAUSTO GENEVIEVE HERNAN ISELLE JULIO KARINA	ELL ee dah FOW sto her NAHN ee SELL
ALETTA BUD CARLOTTA DANIEL EMILIA FABIO GILMA HECTOR ILEANA JOHN KRISTY LANE	ee MILL ya FAH bee o GIL mah	ALVIN BARBARA COSME DALILA ERICK FLOSSIE GIL HENRIETTE IVO JULIETTE KIKO LORENA	hen ree ETT  KEE ko low RAY na	ALMA BORIS CRISTINA DOUGLAS ELIDA FAUSTO GENEVIEVE HERNAN ISELLE JULIO KARINA LOWELL	ELL ee dah FOW sto her NAHN ee SELL
ALETTA BUD CARLOTTA DANIEL EMILIA FABIO GILMA HECTOR ILEANA JOHN KRISTY LANE MIRIAM	ee MILL ya FAH bee o GIL mah	ALVIN BARBARA COSME DALILA ERICK FLOSSIE GIL HENRIETTE IVO JULIETTE KIKO LORENA MANUEL	hen ree ETT  KEE ko low RAY na	ALMA BORIS CRISTINA DOUGLAS ELIDA FAUSTO GENEVIEVE HERNAN ISELLE JULIO KARINA LOWELL MARIE	ELL ee dah FOW sto her NAHN ee SELL
ALETTA BUD CARLOTTA DANIEL EMILIA FABIO GILMA HECTOR ILEANA JOHN KRISTY LANE MIRIAM NORMAN	ee MILL ya FAH bee o GIL mah	ALVIN BARBARA COSME DALILA ERICK FLOSSIE GIL HENRIETTE IVO JULIETTE KIKO LORENA MANUEL NARDA	hen ree ETT  KEE ko low RAY na mahn WELL	ALMA BORIS CRISTINA DOUGLAS ELIDA FAUSTO GENEVIEVE HERNAN ISELLE JULIO KARINA LOWELL MARIE NORBERT	ELL ee dah FOW sto her NAHN ee SELL HOO lee o
ALETTA BUD CARLOTTA DANIEL EMILIA FABIO GILMA HECTOR ILEANA JOHN KRISTY LANE MIRIAM NORMAN OLIVIA	ee MILL ya FAH bee o GIL mah	ALVIN BARBARA COSME DALILA ERICK FLOSSIE GIL HENRIETTE IVO JULIETTE KIKO LORENA MANUEL NARDA OCTAVE	hen ree ETT  KEE ko low RAY na mahn WELL	ALMA BORIS CRISTINA DOUGLAS ELIDA FAUSTO GENEVIEVE HERNAN ISELLE JULIO KARINA LOWELL MARIE NORBERT ODILE	ELL ee dah FOW sto her NAHN ee SELL HOO lee o
ALETTA BUD CARLOTTA DANIEL EMILIA FABIO GILMA HECTOR ILEANA JOHN KRISTY LANE MIRIAM NORMAN OLIVIA PAUL	ee MILL ya FAH bee o GIL mah	ALVIN BARBARA COSME DALILA ERICK FLOSSIE GIL HENRIETTE IVO JULIETTE KIKO LORENA MANUEL NARDA OCTAVE PRISCILLA	hen ree ETT  KEE ko low RAY na mahn WELL	ALMA BORIS CRISTINA DOUGLAS ELIDA FAUSTO GENEVIEVE HERNAN ISELLE JULIO KARINA LOWELL MARIE NORBERT ODILE POLO	ELL ee dah FOW sto her NAHN ee SELL HOO lee o
ALETTA BUD CARLOTTA DANIEL EMILIA FABIO GILMA HECTOR ILEANA JOHN KRISTY LANE MIRIAM NORMAN OLIVIA PAUL ROSA	ee MILL ya FAH bee o GIL mah ill ay AH nah	ALVIN BARBARA COSME DALILA ERICK FLOSSIE GIL HENRIETTE IVO JULIETTE KIKO LORENA MANUEL NARDA OCTAVE PRISCILLA RAYMOND	hen ree ETT  KEE ko low RAY na mahn WELL  AHK tave	ALMA BORIS CRISTINA DOUGLAS ELIDA FAUSTO GENEVIEVE HERNAN ISELLE JULIO KARINA LOWELL MARIE NORBERT ODILE POLO RACHEL	ELL ee dah FOW sto her NAHN ee SELL HOO lee o
ALETTA BUD CARLOTTA DANIEL EMILIA FABIO GILMA HECTOR ILEANA JOHN KRISTY LANE MIRIAM NORMAN OLIVIA PAUL ROSA SERGIO	ee MILL ya FAH bee o GIL mah ill ay AH nah	ALVIN BARBARA COSME DALILA ERICK FLOSSIE GIL HENRIETTE IVO JULIETTE KIKO LORENA MANUEL NARDA OCTAVE PRISCILLA RAYMOND SONIA	hen ree ETT  KEE ko low RAY na mahn WELL  AHK tave  SONE yah	ALMA BORIS CRISTINA DOUGLAS ELIDA FAUSTO GENEVIEVE HERNAN ISELLE JULIO KARINA LOWELL MARIE NORBERT ODILE POLO RACHEL SIMON	ELL ee dah FOW sto her NAHN ee SELL HOO lee o
ALETTA BUD CARLOTTA DANIEL EMILIA FABIO GILMA HECTOR ILEANA JOHN KRISTY LANE MIRIAM NORMAN OLIVIA PAUL ROSA SERGIO TARA	ee MILL ya FAH bee o GIL mah ill ay AH nah	ALVIN BARBARA COSME DALILA ERICK FLOSSIE GIL HENRIETTE IVO JULIETTE KIKO LORENA MANUEL NARDA OCTAVE PRISCILLA RAYMOND SONIA TICO	hen ree ETT  KEE ko low RAY na mahn WELL  AHK tave  SONE yah	ALMA BORIS CRISTINA DOUGLAS ELIDA FAUSTO GENEVIEVE HERNAN ISELLE JULIO KARINA LOWELL MARIE NORBERT ODILE POLO RACHEL SIMON TRUDY	ELL ee dah FOW sto her NAHN ee SELL HOO lee o
ALETTA BUD CARLOTTA DANIEL EMILIA FABIO GILMA HECTOR ILEANA JOHN KRISTY LANE MIRIAM NORMAN OLIVIA PAUL ROSA SERGIO TARA VICENTE	ee MILL ya FAH bee o GIL mah ill ay AH nah	ALVIN BARBARA COSME DALILA ERICK FLOSSIE GIL HENRIETTE IVO JULIETTE KIKO LORENA MANUEL NARDA OCTAVE PRISCILLA RAYMOND SONIA TICO VELMA	hen ree ETT  KEE ko low RAY na mahn WELL  AHK tave  SONE yah	ALMA BORIS CRISTINA DOUGLAS ELIDA FAUSTO GENEVIEVE HERNAN ISELLE JULIO KARINA LOWELL MARIE NORBERT ODILE POLO RACHEL SIMON TRUDY VANCE	ELL ee dah FOW sto her NAHN ee SELL HOO lee o
ALETTA BUD CARLOTTA DANIEL EMILIA FABIO GILMA HECTOR ILEANA JOHN KRISTY LANE MIRIAM NORMAN OLIVIA PAUL ROSA SERGIO TARA VICENTE WILLA	ee MILL ya FAH bee o GIL mah ill ay AH nah  SIR gee oh vee CEN tay	ALVIN BARBARA COSME DALILA ERICK FLOSSIE GIL HENRIETTE IVO JULIETTE KIKO LORENA MANUEL NARDA OCTAVE PRISCILLA RAYMOND SONIA TICO VELMA WALLIS	hen ree ETT  KEE ko low RAY na mahn WELL  AHK tave  SONE yah TEE koh	ALMA BORIS CRISTINA DOUGLAS ELIDA FAUSTO GENEVIEVE HERNAN ISELLE JULIO KARINA LOWELL MARIE NORBERT ODILE POLO RACHEL SIMON TRUDY VANCE WINNIE	ELL ee dah FOW sto her NAHN ee SELL HOO lee o
ALETTA BUD CARLOTTA DANIEL EMILIA FABIO GILMA HECTOR ILEANA JOHN KRISTY LANE MIRIAM NORMAN OLIVIA PAUL ROSA SERGIO TARA VICENTE WILLA XAVIER	ee MILL ya FAH bee o GIL mah ill ay AH nah  SIR gee oh vee CEN tay ZAY vier	ALVIN BARBARA COSME DALILA ERICK FLOSSIE GIL HENRIETTE IVO JULIETTE KIKO LORENA MANUEL NARDA OCTAVE PRISCILLA RAYMOND SONIA TICO VELMA WALLIS XINA	hen ree ETT  KEE ko low RAY na mahn WELL  AHK tave  SONE yah TEE koh	ALMA BORIS CRISTINA DOUGLAS ELIDA FAUSTO GENEVIEVE HERNAN ISELLE JULIO KARINA LOWELL MARIE NORBERT ODILE POLO RACHEL SIMON TRUDY VANCE WINNIE XAVIER	ELL ee dah FOW sto her NAHN ee SELL HOO lee o

**Table 3-3. Central Pacific Tropical Cyclone Names** 

COLUMN 1		COLUMN 2	
<u>Name</u>	<u>Pronunciation</u>	<u>Name</u>	<u>Pronunciation</u>
AKONI	ah-KOH-nee	AKA	AH-kah
EMA	EH-mah	EKEKA	eh-KEH-kak
HANA	HAH-nah	HALI	HAH-lee
IO	EE-oo	IOLANA	ee-OH-lah-nah
KELI	KEH-lee	KEONI	keh-ON-nee
LALA	LAH-lah	LI	LEE
MOKE	MOH-keh	MELE	MEH-leh
NELE	NEH-leh	NONA	NOH-nah
OKA	OH-kah	OLIWA	oh-LEE-vah
PEKE	PEH-keh	PAKA	PAH-kah
ULEKI	oo-LEH-kee	UPANA	oo-PAH-nah
WILA	VEE-lah	WENE	WEH-neh
COLUMN 3		COLUMN 4	
<u>Name</u>	<u>Pronunciation</u>	<u>Name</u>	Pronunciation
ALIKA	ah-LEE-kah	ANA	AH-nah
ELE	EH-leh	ELA	EH-lah
HUKO	HOO-koh	HALOLA	hah-LOH-lah
IOKE	ee-OH-keh	IUNE	ee-OO-neh
KIKA	KEE-kah	KIMO	KEE-moh
LANA	LAH-nah	LOKE	LOH-keh
MAKA	MAH-kah	MALIA	mah-LEE-ah
NEKI	NEH-kee	NIALA	nee-AH-lah
OLEKA	oh-LEH-kah	OKO	OH-koh
PENI	PEH-nee	PALI	PAH-lee
ULIA	oo-LEE-ah	ULIKA	oo-LEE-kah
WALI	WAH-lee	WALAKA	wah-LAH-kah

NOTE: Use Column 1 list of names until exhausted before going to Column 2, etc. All letters in the Hawaiian language are pronounced, including double or triple vowels.

Table 3-4. International Tropical Cyclone Names for the Western Pacific and South China Sea

	I	Ш	III	IV	V
Contributor	NAME	NAME	NAME	NAME	NAME
Cambodia	Damrey	Kong-rey	Nakri	Krovanh	Sarika
China	Longwang	Yutu	Fengshen	Dujuan	Haima
DPR Korea	Kirogi	Toraji	Kalmaegi	Maemi	Meari
HK, China	Kai-tak	Man-yi	Fung-wong	Choi-wan	Ma-on
Japan	Tembin	Usagi	Kammuri	Koppu	Tokage
Lao PDR	Bolaven	Pabuk	Phanfone	Ketsana	Nock-ten
Macau	Chanchu	Wutip	Vongfong	Parma	Muifa
Malaysia	Jelawat	Sepat	Rusa	Melor	Merbok
Micronesia	Ewiniar	Fitow	Sinlaku	Nepartak	Nanmadol
Philippines	Bilis	Danas	Hagupit	Lupit	Talas
RO Korea	Kaemi	Nari	Changmi	Sudal	Noru
Thailand	Prapiroon	Wipha	Mekkhala	Nida	Kulap
U.S.A.	Maria	Francisco	Higos	Omais	Roke
Viet Nam	Saomai	Lekima	Bavi	Conson	Sonca
Cambodia	Bopha	Krosa	Maysak	Chanthu	Nesat
China	Wukong	Haiyan	Haishen	Dianmu	Haitang
DPR Korea	Sonamu	Podul	Pongsona	Mindulle	Nalgae
HK, China	Shanshan	Lingling	Yanyan	Tingting	Banyan
Japan	Yagi	Kajiki	Kujira	Kompasu	Washi
Lao PDR	Xangsane	Faxai	Chan-hom	Namtheun	Matsa
Macau	Bebinca	Vamei	Linfa	Malou	Sanvu
Malaysia	Rumbia	Tapah	Nangka	Meranti	Mawar
Micronesia	Soulik	Mitag	Soudelor	Rananim	Guchol
Philippines	Cimaron	Hagibis	Imbudo	Malakas	Talim
RO Korea	Chebi	Noguri	Koni	Megi	Nabi
Thailand	Durian	Ramasun	Morakot	Chaba	Khanun
U.S.A.	Utor	Chataan	Etau	Aere	Vicente
Viet Nam	Trami	Halong	Vamco	Songda	Saola

**NOTE:** The official international name list was effective January 1, 2000. Names will be assigned in rotation starting with Damrey for the first tropical cyclone of the year 2000 which is of tropical storm strength or greater. When the last name in column 5 (Saola) is used, the sequence will begin again with the first name in column 1 (Damrey).

## 3.5. Alternate Warning Responsibilities.

**3.5.1. Transfer to Alternate.** In the event of impending or actual operational failure of a hurricane forecast center, tropical warning responsibilities will be transferred to an alternate facility in accordance with existing directives and retained there until resumption of responsibility can be made. Alternate facilities are as follows:

<u>PRIMARY</u>	<u>ALTERNATE</u>
TPC/NHC	National Centers for Environmental Prediction Hydrometeorological Prediction Center (HPC) Camp Springs, MD
СРНС	TPC/NHC
CARCAH	53rd Weather Reconnaissance Squadron (53 WRS)
JTWC	Fleet Numerical Meteorology and Oceanography Center (FLENUMETOCCEN), Monterey, CA
NWSO Tiyan, Guam	СРНС

- **3.5.2. Notification**. The NAVLANTMETOCCEN, Norfolk, and JTWC, Pearl Harbor, will be advised by TPC/NHC, CARCAH, and CPHC, as appropriate, of impending or actual transfer of responsibility by the most rapid means available. JTWC will advise CPHC and TPC/NHC of impending or actual transfer of JTWC responsibilities. In the event of an operational failure of CARCAH, direct communication is authorized between the 53 WRS and the forecast facility. Contact 53 WRS at DSN 597-2409/COM 601-377-2409 or through the Keesler AFB Command Post at DSN 597-4330/COM 601-377-4330 (ask for the 53 WRS).
- **3.6.** <u>Abbreviated Communications Headings</u>. Abbreviated communications headings are assigned to advisories on tropical and subtropical cyclones and other advisories based on depression numbers or storm name and standard communications procedures.

[NOTE: An abbreviated heading consists of three groups with ONE space between each of the groups. The first group contains a data type indicator (e.g., WT for hurricane), a geographical indicator (e.g. NT for Atlantic Basin), and a number. The second group contains a location identifier of the message originator (e.g., KNHC for TPC/NHC). The third group is a date-time group in UTC. An example of a complete header is: WTNT31 KNHC 180400.]

Abbreviated communications headers for the areas of responsibility follow:

# 3.6.1. Atlantic (see paragraph 3.6.3 also).

ABNT20 KNHC	Tropical Weather Outlook
ABNT30 KNHC	Tropical Weather Summary (monthly)
WTNT61 KNHC	Tropical Cyclone Update
WTNT51 KNHC	Tropical Cyclone Position Estimate
WONT41 KNHC	Special Tropical Disturbance Statement
FXUS01 KWBC	1-2 Day Discussion
FXUS02 KWBC	3-7 Day Discussion
FXUS04 KWBC	Precipitation Discussion

# 3.6.2. Pacific (see paragraph 3.6.3 also).

ABPZ20 KNHC	Tropical Weather Outlook (Eastern Pacific)
ABPZ30 KNHC	Tropical Weather Summary (monthly)
ACPN50 PHFO	Tropical Weather Outlook (Central Pacific)
ACPN60 PHFO	Tropical Weather Summary (monthly)
TXPN40 PHFO	Northern Hemisphere Tropical Cyclone Summary (Fixes)
TXPS40 PHFO	Southern Hemisphere Tropical Cyclone Summary (Fixes)
WTPZ51 KNHC	Tropical Cyclone Position Estimate (Eastern Pacific)
WTPA50 PHFO	Tropical Cyclone Position Estimate (Central Pacific)
WTPZ61 KNHC	Tropical Cyclone Update (Eastern Pacific)
WTPA60 PHFO	Tropical Cyclone Update (Central Pacific)
WOPZ41 KNHC	Special Tropical Disturbance Statement (Eastern Pacific)
ACPA80 PHFO	Special Tropical Disturbance Statement (Central Pacific)

**3.6.3. Numbering.** Depressions are numbered internally and storms are named internally, but the number in the abbreviated headings does not relate to either the internal number of the depression or the name of the storm. The first cyclone would have 21 and 31 in the abbreviated headings, the second cyclone would have 22 and 32, the sixth cyclone would have 21 and 31, etc. The abbreviated heading would not change when a depression was upgraded to storm status.

WTNT21-25 KNHC WTNT31-35 KWNH	Tropical Cyclone Forecast/Advisory (Atlantic) HPC Public Advisory (Atlantic)
WTNT41-45 KNHC	Tropical Cyclone Discussion (Atlantic)
WTNT71-75 KNHC	Tropical Cyclone Strike Probabilities (Atlantic)
WTPZ 21-25 KNHC	Tropical Cyclone Forecast/Advisory (Eastern Pacific)
WTPZ 31-35 KNHC	Tropical Cyclone Public Advisory (Eastern Pacific)
WTPZ41-45 KNHC	Tropical Cyclone Discussion (Eastern Pacific)
WTPA21-25 PHFO	Tropical Cyclone Forecast/Advisory (Central Pacific)
WTPA31-35 PHFO	Tropical Cyclone Public Advisory (Central Pacific)
WTPA 41-45 PHFO	Tropical Cyclone Discussion (Central Pacific)
WTPQ31-35 PGUM	Tropical Cyclone Public Advisory (Western Pacific)

#### 3.7. Hurricane Liaison Team (HLT).

**3.7.1. National Weather Service (NWS) Responsibilities.** The NWS supports the HLT through use of Tropical Prediction Center (TPC) meteorologists, Weather Forecast Office (WFO) personnel (typically warning coordination meteorologists and service hydrologists), and River Forecast Center (RFC) hydrologists. Eastern and Southern Region Headquarters will maintain a list of their available HLT candidates.

After HLT deactivation, the Hydrometeorological Prediction Center (HPC) will assume the briefing duties provided the remnants of the tropical cyclone remain a threat to inland areas. TPC and HPC will coordinate prior to the transfer. During the inland event HPC will coordinate with the appropriate WFOs and RFCs and when needed, hydrologists from the RFCs will provide hydrological briefings.

**3.7.2. Activation.** The HLT may be activated when a tropical cyclone in the Atlantic, Gulf of Mexico, Caribbean or eastern Pacific threatens the United States or its territories, and the Director or Deputy Director of TPC deems HLT assistance is required. TPC makes the request for activation by contacting the Federal Emergency Management Agency (FEMA) Operations Center (FOC). Upon FEMA's approval, the FOC will activate the HLT. The TPC Director or Deputy Director will contact the appropriate NWS Regional Director requesting meteorologic and/or hydrologic support. NWS personnel should arrive at TPC within 24 hours. The HLT will remain active until the hurricane threat has passed, at which time HLT operations will be terminated by FEMA. *However, if the storm moves inland and if significant rainfall is expected, the HLT may remain activated.* 

If the HLT is deactivated, the Hydrometeorological Prediction Center (HPC) will assume the briefing duties provided the remnants of the tropical cyclone remain a threat to inland areas. TPC and HPC will coordinate prior to the transfer. During the inland event, HPC will coordinate with the appropriate WFOs and RFCs and, when needed, hydrologists from the RFCs will provide hydrological briefings.

**3.7.3. Training.** Completing NWS/FEMA's distance learning training module, Community Hurricane Preparedness, is required by HLT members. The module can be taken via the Internet at: http://meted.ucar.edu/hurrican/chp/index.htm. Other training opportunities are strongly encouraged. They are: FEMA's "Introduction to Hurricane Preparedness" conducted at TPC for emergency mangers and NWS personnel, and FEMA's annual HLT training session held at TPC.

#### **3.7.4. Meteorologic Duties.** The HLT meteorologist will:

- Establish and maintain contact with the impacted WFOs, RFCs, and the HPC.
- Facilitate participation of the impacted NWS offices in conference calls, briefings, and in preparation and distribution of graphics.

- Provide meteorological interpretations on National Hurricane Center advisories (NHC), WFO hurricane local statements, HURREVAC products, and storm surge forecasts for federal, state and local agencies on request.
- Provide storm briefings via video/audio teleconferences for federal, state and local organizations.
- Respond to meteorology-related incoming calls from federal, state, and local emergency managers, and as appropriate, refer meteorologic inquires to the local WFO.

## **3.7.5. Hydrologic Duties.** The HLT hydrologist will:

- Establish and maintain contact with the impacted local WFOs, RFCs, and the HPC.
- Facilitate participation of the impacted NWS offices in conference calls, briefings, and in preparation and distribution of graphics.
- Provide hydrologic interpretation on NHC advisories, WFO hurricane local statements, and WFO and RFC hydrologic products for federal, state and local agencies on request.
- Provide technical support for RFC lead during hydrologic portion of video teleconference. In absence of the RFC, lead the hydrologic portion of the video teleconference.
- Respond to hydrology-related incoming calls from federal, state, and local emergency managers and as appropriate, refer hydrologic inquires to the local WFO.

#### **CHAPTER 4**

# NATIONAL WEATHER SERVICE PRODUCTS FOR THE DEPARTMENT OF DEFENSE

- **4.1.** General. The Department of Defense (DOD) and the Department of Commerce (DOC) weather forecasting, reconnaissance, and distribution agencies share technical information and some responsibilities. Mutually supportive relationships have developed over the years and have resulted in a mutual dependency. Due to the nature and distribution of DOD resources and operations, the DOD requires certain meteorological information beyond that available to the general public. Accordingly, the DOC provides DOD with special observations and advisories on tropical and subtropical storms threatening DOD resources or operations.
- **4.2.** Observations. The Tropical Prediction Center/National Hurricane Center (TPC/NHC) and Central Pacific Hurricane Center (CPHC) will make available to DOD all significant tropical and subtropical cyclone observations that they receive.

# 4.3. <u>Tropical Cyclone Forecast/Advisories.</u>

- **4.3.1. General.** The TPC/NHC and CPHC will provide to DOD forecasts and related information for tropical and subtropical weather disturbances of depression intensity or greater. Forecasts will include location, movement, intensity, and dimension of the disturbances. Tropical cyclone forecast/advisories will be disseminated through the National Weather Service (NWS) communications facility at Suitland, MD, *to the Automated Weather Network (AWN) hub at the Air Force Weather Agency, Offutt AFB, NE*, for further relay to DOD agencies. The DOD forecasters, who must give advice concerning an imminent operational decision, may contact the appropriate hurricane center forecaster (see Chapter 2) when published tropical cyclone forecast/advisories require elaboration. Telephone numbers for the hurricane centers are in Appendix I.
- **4.3.2. Tropical Cyclone Forecast/Advisory Issue Frequency.** The first tropical cyclone forecast/advisory will normally be issued when meteorological data indicate that a tropical or subtropical cyclone has formed. Subsequent advisories will be issued at 0300, 0900, 1500, and 2100 UTC from TPC/NHC and CPHC. The public advisories issued by the NWS Forecast Office (NWSO) Tiyan, Guam, are issued 1 hour after the JTWC guidance. Advisories will continue to be issued until the system is classified below the depression intensity level. In addition, special forecasts will be issued whenever the following criteria are met:
  - A significant change has occurred, requiring the issuance of a revised forecast package.
  - 7 Conditions require a hurricane or tropical storm watch or warning to be issued.

Remarks stating the reason for the special forecast or the relocation will be mandatory in all special forecasts or advisories that include a relocated position.

[NOTE: Tropical cyclone updates are permitted without the requirement of a special forecast, including when coastal warnings are cancelled. However, in some cases, a special forecast may follow.]

**4.3.3. Tropical Cyclone Forecast/Advisory Content.** Tropical cyclone forecast/advisories issued by the TPC/NHC and CPHC will contain appropriate information as shown in Figure 4-1. *The forecast will contain 12, 24, 36, 48, 72, 96, and 120-hour forecast positions.* A code string is appended at the end of the line "NATIONAL WEATHER SERVICE MIAMI FL." This is the Automated Tropical Cyclone Forecasting (ATCF) System Storm Identification Character String recognized by the WMO for tracking and verification of tropical cyclones. The ATCF storm identifier is three spaces after "FL" and uses the format below.

#### NATIONAL WEATHER SERVICE MIAMI FL BSNOYR

where: BS is the basin (AL, EP, or CP)

NO is the storm number (01, 02, 03,...99) YR is the last two digits of the year.

Tropical cyclone public advisories issued by the NWS Forecast Office, Tiyan, Guam, will contain appropriate information as shown in Figure 4-2.

**4.3.3.1. Definition of Wind Radii by Quadrant.** The working definition of the wind radius for a quadrant is: use the largest radius of that wind speed found in the quadrant. Example: TPC/NHC's quadrants are defined as NE (0E-90E), SE (90E-180E), SW (180E-270E), and NW (270E-360E). Given a maximum 34-knot radius of 150 nm at 0E, 90 nm at 120E, and 40 nm at 260E, the following line would be carried in the forecast/advisory: 150NE 90SE 40SW 150NW.

**4.3.3.2 Numbering of Tropical Cyclone Forecast/Advisories.** All tropical cyclone forecast/advisories will be numbered sequentially; for example,

Tropical Depression ONE Forecast/Advisory Number 1 Tropical Depression ONE Forecast/Advisory Number 2 Tropical Storm Anita Forecast/Advisory Number 3 Hurricane (Typhoon) Anita Forecast/Advisory Number 4 Tropical Depression Anita Forecast/Advisory Number 5

```
WTNT25 KNHC 230300
TCMAT5
HURRICANE ISIDORE FORECAST/ADVISORY NUMBER 28 NWS TPC/NATIONAL HURRICANE CENTER MIAMI FL A: 0300Z MON SEP 23 2002
                                                                                                  AL1002
A HURRICANE WARNING REMAINS IN EFFECT ALONG THE GULF OF MEXICO AND CARIBBEAN COASTS OF THE YUCATAN PENINSULA FROM CAMPECHE NORTH AND EASTWARD TO TULUM...INCLUDING THE ISLAND OF COZUMEL.
HURRICANE CENTER LOCATED NEAR 20.8N \, 89.5W AT 23/0300Z POSITION ACCURATE WITHIN \, 20 \, NM \,
PRESENT MOVEMENT TOWARD THE SOUTHWEST OR 220 DEGREES AT 4 KT
ESTIMATED MINIMUM CENTRAL PRESSURE 950 MB
ESTIMATED MINIMON CENTRAL PRESSURE 950 MB MAX SUSTAINED WINDS 90 KT WITH GUSTS TO 110 KT. 64 KT..... 45NE 25SE 25SW 45NW. 50 KT..... 75NE 50SE 50SW 75NW. 34 KT.....200NE 130SE 100SW 150NW. 12 FT SEAS..300NE 200SE 150SW 300NW.
WINDS AND SEAS VARY GREATLY IN EACH QUADRANT. RADII IN NAUTICA MILES ARE THE LARGEST RADII EXPECTED ANYWHERE IN THAT QUADRANT.
                                                                                                     RADII IN NAUTICAL
REPEAT...CENTER LOCATED NEAR 20.8N \, 89.5W AT 23/0300Z AT 23/0000Z CENTER WAS LOCATED NEAR 21.0N \, 89.4W
FORECAST VALID 23/1200Z 20.7N 90.3W MAX WIND 80 KT...GUSTS 100 KT. 64 KT... 40NE 20SE 25SW 40NW. 50 KT... 60NE 40SE 40SW 60NW.
                                60SE 60SW 150NW.
34 KT...180NE
FORECAST VALID 24/0000Z 21.0N 91.0W MAX WIND 95 KT...GUSTS 115 KT. 64 KT... 45NE 25SE 25SW 45NW. 50 KT... 75NE 50SE 50SW 75NW.
 34 KT...200NE 150SE 100SW 150NW.
FORECAST VALID 24/1200Z 21.8N 92.0W MAX WIND 115 KT...GUSTS 140 KT. 64 KT... 60NE 45SE 45SW 60NW. 50 KT...100NE 75SE 75SW 100NW. 34 KT...200NE 150SE 125SW 180NW.
FORECAST VALID 25/0000Z 22.8N 92.5W MAX WIND 125 KT...GUSTS 155 KT. 50 KT...100NE 100SE 755W 100NW. 34 KT...200NE 200SE 150SW 200NW.
FORECAST VALID 26/0000Z 25.0N 93.0W MAX WIND 125 KT...GUSTS 155 KT. 50 KT...100NE 100SE 75SW 100NW. 34 KT...200NE 200SE 150SW 200NW.
EXTENDED OUTLOOK. NOTE...ERRORS FOR TRACK HAVE AVERAGED NEAR 275 NM ON DAY 4 AND 375 NM ON DAY 5...AND FOR INTENSITY NEAR 20 KT EACH DAY
OUTLOOK VALID 27/0000Z 22.8N 9 MAX WIND 100 KT...GUSTS 120 KT.
OUTLOOK VALID 28/0000Z 25.0N 93.0W MAX WIND 90 KT...GUSTS 110 KT.
REQUEST FOR 3 HOURLY SHIP REPORTS WITHIN 300 MILES OF 20.8N 89.5W
NEXT ADVISORY AT 23/0900Z
FORECASTER PASCH
NNNN
```

Figure 4-1. Tropical cyclone forecast/advisory format

WTPQ31 PGUM 011600 BULLETIN SUPER TYPHOON STORMY ADVISORY NUMBER 14 NATIONAL WEATHER SERVICE OFFICE TIYAN GU 2AM LST MON NOV 02 1998

...STORMY HAS BEEN UPGRADED TO A SUPER TYPHOON...

TYPHOON WARNINGS REMAIN IN EFFECT FOR GUAM...ROTA...TINIAN AND SAIPAN IN THE MARIANA ISLANDS.

AT 1AM...1500Z...THE CENTER OF SUPER TYPHOON STORMY WAS LOCATED NEAR LATITUDE 13.0 DEGREES NORTH AND LONGITUDE 149.2 DEGREES EAST...OR ABOUT 300 MILES EAST OF GUAM.

STORMY IS MOVING TOWARD THE WEST-NORTHWEST AT 15 MPH... AND IS EXPECTED TO CONTINUE MOVING IN THE SAME DIRECTION FOR THE NEXT 24 HOURS. ON ITS PRESENT COURSE TYPHOON CONDITIONS WILL BEGIN TO AFFECT THE MARIANAS AROUND NOON TODAY.

MAXIMUM SUSTAINED WINDS ARE 150 MPH...WITH HIGHER GUSTS. TYPHOON FORCE WINDS EXTEND OUTWARD 60 MILES FROM THE CENTER AND TROPICAL STORM FORCE WINDS EXTEND OUTWARD 150 MILES FROM THE CENTER.

EXTREMELY HAZARDOUS SURF IN EXCESS OF 20 FEET AND TORRENTIAL RAINS OF 7 TO 9 INCHES ARE EXPECTED AS STORMY MOVES THROUGH THE MARIANAS TONIGHT. BEACH EROSION AND FLOODING OF LOW-LYING AREAS ARE LIKELY.

THIS IS A VERY POWERFUL TYPHOON AND IS A VERY SERIOUS THREAT TO THE MARIANAS. FINAL PREPARATIONS FOR THE ONSET OF DAMAGING WINDS...ESPECIALLY BY PEOPLE LIVING ALONG THE COASTLINE AND IN POORLY DESIGNED STRUCTURES...SHOULD BE COMPLETED IMMEDIATELY. RESIDENTS SHOULD SEEK SAFE SHELTER AND REMAIN INSIDE UNTIL THE ALL-CLEAR IS GIVEN BY CIVIL DEFENSE OFFICIALS.

REPEATING THE 1 AM POSITION...13.0 NORTH LATITUDE AND 149.2 EAST LONGITUDE MOVING WEST-NORTHWEST AT 15 MPH WITH MAXIMUM SUSTAINED WINDS OF 150 MPH.

AN INTERMEDIATE ADVISORY IS SCHEDULED TO BE ISSUED BY THE NATIONAL WEATHER SERVICE AT 5AM GUAM LST...FOLLOWED BY THE NEXT COMPLETE ADVISORY ISSUED AT 8AM LST.

NNNN

Figure 4-2. Tropical cyclone public advisory format

### **CHAPTER 5**

#### AIRCRAFT RECONNAISSANCE

- **5.1.** General. All Department of Commerce (DOC) tropical and subtropical cyclone aircraft reconnaissance needs will be requested and provided in accordance with the procedures of this chapter. As outlined in the Air Force Reserve Command (AFRC)/National Oceanic and Atmospheric Administration (NOAA) Memorandum of Agreement (see Appendix F), DOC has identified a requirement for, and the Department of Defense (DOD) maintains aircraft to support, up to five sorties per day (see Figure 5-1). Requirements exceeding five sorties will be accomplished on a "resources-permitting" basis. Congress has directed the DOD to fund an AFRC flying hour program of 1600 hours in support of hurricane reconnaissance coverage. In times of national emergency or war, some or all DOD reconnaissance resources may not be available to fulfill DOC needs. The Global Decision Support System (GDSS) JCS Priority Code for tasked, operational weather reconnaissance is **1A3** (IAW DOD Regulation 4500.9-R and Joint Publications 4-01 and 4-04). The Force Activity Designator (FAD)/Urgency of Need Designator (UND) Supply Priority Designator Determination code is **IIA2** (IAW Joint Publication 4-01 and Air Force Manual 23-110, Volume 2, Part 13, Attachment 3A-2.)
- **5.2.** Responsibilities. The DOD, through the AFRC's 53rd Weather Reconnaissance Squadron

(53 WRS), and DOC, through NOAA's Aircraft Operations Center (AOC), operate a complementary fleet of aircraft to conduct hurricane/tropical cyclone reconnaissance, synoptic surveillance, and research missions.

### **5.2.1. DOD.** The DOD is responsible for:

- Providing operational aircraft for vortex fixes and data, synoptic surveillance missions, and investigative flights in response to DOC needs.
- Developing operational procedures and deploying data buoys to satisfy DOC needs.
- **5.2.2. DOC.** The DOC is responsible for aircraft operations that may be requested to:
  - Provide synoptic surveillance soundings (see Figure 5-2).
  - Augment AFRC aircraft reconnaissance when DOC needs exceed the capabilities of DOD resources (see Figure 5-3).
  - Assume responsibility for hurricane reconnaissance over foreign airspace that may be restricted for military operations.
  - Conduct research flights.



Figure 5-1. WC-130 Weather Reconnaissance Aircraft



Figure 5-2. G-IV Weather Surveillance Aircraft



Figure 5-3. NOAA P-3 Weather Surveillance Aircraft

- **5.2.3 DOT.** The DOT is responsible for providing air traffic control services to aircraft when within airspace controlled by the FAA. This includes offshore oceanic airspace. To expedite the handling of reconnaissance aircraft, paragraph 5.5.4, Air Traffic Control Procedures, has been significantly revised to update and incorporate the procedures in the FAA/AFRC/NOAA Letter of Agreement (LOA) entitled, Meteorological Reconnaissance Flights, found in Appendix F.
- **5.3.** Control of Aircraft. Operational control of aircraft flying tropical and subtropical cyclone reconnaissance will remain with the operating agencies which own the aircraft.

## 5.4. Reconnaissance Requirements.

- **5.4.1. Meteorological Parameters.** Data needs in priority order are as follows:
  - Geographical position of the flight level vortex center (vortex fix) and relative position of the surface center, if known.
  - Center sea-level pressure determined by dropsonde or extrapolation from within 1,500 ft of the sea surface or from the computed 925 hPa or 850 hPa height.

- Minimum 700, 850 or 925 hPa height, if available.
- Wind profile data for surface and flight level.
- Temperature at flight level.
- Sea-surface temperature.
- Dew-point temperature at flight level.

## 5.4.2. Accuracy.

# **5.4.2.1.** Geographic Position.

- Aircraft position: within 3 nm.
- Storm surface center (wind/pressure): within 6 nm.
- Flight level storm center (wind/pressure): within 6 nm.

## 5.4.2.2. Wind Direction.

- Surface: within 10 deg.
- Flight level for winds greater than 20 kt: within 5 deg.

# **5.4.2.3.** Wind Speed.

- Surface: within 10 kt.
- Flight level: within 4 kt.

#### 5.4.2.4. Pressure Height.

- Surface: within 2 hPa.
- Flight level at or below 500 hPa: within 10 m.
- Flight level above 500 hPa: within 20 m.

## 5.4.2.5. Temperature.

- Sea surface: within IEC.
- Flight level: within IEC.

#### **5.4.2.6.** Dew-Point Temperature.

- From -20EC to +40EC: within IEC.
- Less than -20EC: within 3EC.

**5.4.2.7. Absolute Altitude:** Within 10 m.

## **5.4.2.8.** Vertical Sounding.

Pressure: within 2 hPa.Temperature: within 1EC.

• Dew-point temperature:

From -20EC to +40EC: within 1EC. Less than -20EC: within 3EC.

• Wind direction: within 10 deg. Wind speed: within 5 kt.

[NOTE: Present weather reconnaissance capabilities do not completely satisfy these requirements; data will be collected as close to stated requirements as possible.]

**5.4.3.** High Density/High Accuracy (HD/HA) Data Requirements. The HD/HA data include time, latitude, longitude, pressure altitude, D-value, radar altitude, peak winds, flight-level wind speed and direction, temperature, and dew-point temperature. All data provided in HDOB messages are 30-second averages, regardless of the interval at which the HDOB messages are reported. See Appendix G for HDOB message formats. The DOC requires rapid acquisition and transmission of tropical cyclone data, especially within the 24-hour period prior to landfall. If HD/HA capability is lost on an operational mission, the airborne meteorologist will immediately contact Chief, Aerial Reconnaissance Coordination, All Hurricanes (CARCAH) to determine data requirements for the remainder of the mission.

- **5.4.4.** Synoptic Surveillance Data Requirements. When required, the TPC/NHC will request mid- and/or upper-tropospheric sounding data on the periphery of systems approaching the United States. The TPC/NHC and HRD will coordinate to provide specific tracks including control points, control times and dropwindsonde frequency allocations to CARCAH for coordination with the reconnaissance units.
- **5.4.5. Required Frequency and Content of Observations.** Observation requirements are summarized in Table 5-1. Deviations to these requirements will be coordinated through CARCAH. Vortex and Supplemental Vortex message format and information is shown in Figure 5-4, Figure 5-5, Figure 5-6, and Table 5-2. Other data message formats and code breakdowns can be found in Appendix G.

Table 5-1. Requirement for aircraft reconnaissance data

	RECCO Section 1 plus 4ddff and 9VTTT as applicable	Vortex Data Message (VDM)	Supplemental Vortex Message (SVM)	Vertical Data WMO Temp Drop Code (FM37-VII)	High Density Observation (HDOB)
En route	Approx. every 30 minutes over water not to exceed 200 nm	NA	NA	Every 400 nm over water	None for WC-130H unless requested 30-sec interval for WC-130J
Invest area	Every 15 minutes and at major turn points	After closing a circulation	NA	NA	1-min interval for WC-130H 30-sec interval for WC-130J
Fix pattern	End points of Alpha pattern legs.  When necessary with radar fix information.	Each fix.  AOC may report limited data on intermediate fixes.	2 per mission	Each tasked fix at or above 700 mb. Intermediate fixes and eyewall modules as requested.	1-min interval for WC-130H 30-sec interval for WC-130J

### 5.5. Reconnaissance Planning and Flight Notification.

#### 5.5.1. DOC Requests for Aircraft Reconnaissance Data.

**5.5.1.1.** Coordination. The Tropical Prediction/National Hurricane Center (TPC/NHC) will coordinate with the Central Pacific Hurricane Center (CPHC) to determine a list of the total DOC requirements for data on tropical and subtropical cyclones or disturbances for the next 24-hour period (1100 to 1100 UTC) and an outlook for the succeeding 24-hour period. This coordinated request will be provided to CARCAH as soon as possible, but not later than 1630 UTC each day in the format of Figure 5-7. Amendments will be provided as required.

**5.5.1.2. Tropical Cyclone Plan of the Day.** From the coordinated DOC request, Figure 5-6, CARCAH will publish the Tropical Cyclone Plan of the Day (TCPOD). The format for the TCPOD is shown in Figure 5-8. When DOC reconnaissance needs exceed DOD and DOC resources, CARCAH will coordinate with the TPC/NHC to establish priorities of requirements.

**5.5.1.3. Anticipated Reconnaissance Requests.** Reconnaissance requests can be anticipated for a forecast or actual storm location.

- For the Atlantic, Gulf of Mexico, Caribbean, and Central Pacific areas, the requests can be:
  - < Up to four 6-hourly fixes per day when a storm is within 500 nm of landfall and west of 55EW in the Atlantic.
  - < Up to eight 3-hourly fixes per day when a storm is forecast to be within 300 nm of the U.S. coast, Hawaiian Islands, Puerto Rico, Virgin Islands, DOD installations, and other DOD assets when specified.
  - < Up to two synoptic surveillance missions per 24-hour period for potentially landfalling storms. Note: The 53 WRS does not view this as a change to current requirements. The 53 WRS will still be held to 5 sorties per day.
- In the Eastern Pacific, reconnaissance missions may be tasked when necessary to carry out warning responsibilities.
- Investigative flights may be requested for disturbances in areas defined above, i.e., one or two flights per day dependent upon proximity of landfall and upon known or suspected stage of development.
- Exceptions may be made when additional reconnaissance is essential to carry out warning responsibilities.

DA	TE	SCHEDULED FIX TIME	AIRCRAFT NUMBER	ARWO		
WX	WX MISSION IDENTIFICATION OB					
VO	VORTEX DATA MESSAGE					
Α		Z DATE AND TIME OF FIX				
	DEG MIN N S	LATITUDE OF VORTEX FI	X			
В	DEG MIN E W	LONGITUDE OF VORTEX	FIX			
С	MB	M MINIMUM HEIGHT AT STA	NDARD LEVEL			
D	ŀ	CT ESTIMATE OF MAXIMUM	SURFACE WIND OBSERY	VED		
Е	DEG N	M BEARING AND RANGE FR	OM CENTER OF MAXIMU	JM SURFACE W	IND	
F	DEG F	CT MAXIMUM FLIGHT LEVEL	WIND NEAR CENTER			
G	DEG N	M BEARING AND RANGE FR	OM CENTER OF MAXIMU	JM FLIGHT LEVE	L WIND	
Н	N	MINIMUM SEA LEVEL PRE FROM FLIGHT LEVEL. IF I				
	C/	M MAXIMUM FLIGHT LEVEL	TEMP/PRESSURE ALTIT	UDE OUTSIDE E	EYE	
J	C/	M MAXIMUM FLIGHT LEVEL	TEMP/PRESSURE ALTIT	UDE INSIDE EYE	<b>=</b>	
K	C/	C DEWPOINT TEMP/SEA SU	JRFACE TEMP INSIDE EY	/E		
L		EYE CHARACTER: Closed	d wall, poorly defined, oper	n SW, etc.		
М		Elliptical. Transmit orientati Transmit diameter in nautic - Elliptical eye, major axis 0	EYE SHAPE/ORIENTATION/DIAMETER. Code eye shape as: C -Circular; CO - Concentric; E-Elliptical. Transmit orientation of major axis in tens of degree, i.e., 01-010 to 190; 17-170 to 350. Transmit diameter in nautical miles. <i>Examples</i> : C8 - Circular eye 8 miles in diameter. EO9/15/5 - Elliptical eye, major axis 090-270, length of major axis 15 NM, length of minor axis 5NM. CO8-14 - Concentric eye, diameter inner eye 8 NM, outer eye 14 NM.			
Ν	-	FIX DETERMINED BY/FIX LEVEL. FIX DETERMINED BY: 1 - Penetration; 2 - Radar; 3 - Wind; 4 - Pressure; 5 - Temperature. FIX LEVEL (Indicate surface center if visible; indicate both surface and flight level centers only when same): 0 - Surface; 1 - 1500ft; 9-925mb; 8 - 850 mb; 7 - 700 mb; 5 - 500 mb; 4 - 400 mb; 3 - 300 mb; 2 - 200 mb; NA - Other.				
0	« N	IM NAVIGATION FIX ACCURA	NAVIGATION FIX ACCURACY/METEOROLOGICAL ACCURACY			
p	REMARKS	<b>_</b>				
-	MAX FL WIND	KT QI	IAD	Z		
		M (1500 FT/ 925 MB/ 850 MB/ DF		<del></del>		
				NTR		
	MAX FL TEMP	C/	NM FROM FL CNTR			
rema	INSTRUCTIONS: Items A through G (and H when extrapolated) are transmitted from the aircraft immediately following the fix. The remainder of the message is transmitted as soon as available for scheduled fixes and at the ARWO's discretion for unscheduled (intermediate) fixes.					

Figure 5-4. Vortex data message worksheet

		SUPPLEME	NTARY VORTE	( DATA MES	SAGE	
WX MISSION II	)				ОВ	
SUPPLEMENT	ARY VORTEX DATA	MESSAGE			LEGEND	
(L <sub>a</sub> L <sub>a</sub> L <sub>a</sub> )	(L <sub>o</sub> L <sub>o</sub> L <sub>o</sub> L <sub>o</sub> )	(jHHH)	(TTT <sub>d</sub> T <sub>d</sub> )	(ddfff)		
02	2	2	2		01 INDICATOR FOR DATA COLLECTED APPROXIMATELY 105 NM FROM STORM	
03	3	3	3		CENTER (INBOUND) OR APPROXIMATE- LY 15 NM FROM CENTER (OUTBOUND)	
04	4	4	4		OTHER INDICATORS (02/2, 03/3) FOR DATA AT APPROXIMATELY 15 NM INTER-	
05	5	5	5		VALS INBOUND OR OUTBOUND FROM STORM CENTER. INDICATORS MAY BE	
06	6	6	6		EXPANDED BEYOND 07(08,09) AS NECESSARY AT APPROXIMATELY 15NM	
07	7	7	7		INTERVALS.	
					MF = INDICATOR FOR MAXIMUM FLIGHT LEVEL WIND OBSERVED	
			+		fff = SPEED OF WIND IN KNOTS	
					dd = TRUE DIRECTION OF FLIGHT LEVEL	
MF (L <sub>a</sub> L <sub>a</sub> L <sub>a</sub> )	M (L°P°P°P)	MF (fff)			WIND SPEED IN TENS OF DEGREES	
OBS 01 AT: Z	OBS	AT Z	OBS 01 SFC	WND:	†	
01 (L <sub>a</sub> L <sub>a</sub> L <sub>a</sub> )	1 (L <sub>0</sub> L <sub>0</sub> L <sub>0</sub> L <sub>0</sub> )	1 (jHHH)	1 (TTT <sub>d</sub> T <sub>d</sub> )	(ddfff)	$TTT_dT_d = TEMP/DEWPOINT IN DEGREES$	
02	2	2	2		ČELSIUS: ADD 50 FOR NEGA- TIVE VALUES	
					jHHH = PRESSURE HEIGHT DATA IN REG FORMAT	
03	3	3	3		4	
04	4	4	4		$L_aL_aL_a$ = LATITUDE IN DEGREES/TENTHS	
05	5	5	5		L,L,L, = LONGITUDE IN DEGREES/ TENTHS	
00					/ = DATA UNKNOWN/UNOBTAINABLE	
06	6	6	6		1	
07	7	7	7		-	
(L <sub>a</sub> L <sub>a</sub> L <sub>a</sub> ) MF	(L <sub>o</sub> L <sub>o</sub> L <sub>o</sub> L <sub>o</sub> ) M	(fff) MF				
OBS 01 AT:	I IVI	IVII	OBS 07 S	SFC WND:	†	
REMARKS (en	Z OBS	AT	Z			
INLIMANNO (GIII	d of message)					

Figure 5-5. Supplementary vortex data message

Table 5-2. Vortex data message entry explanation

DATA ITEM	ENTRY
MISSION IDENTIFIER	As determined in Chapter 5, paragraph 5.7.6.
OBSERVATION NUMBER	A two digit number determined by the sequential order in which the observation is transmitted from the aircraft.
A (ALPHA)	Date and time (UTC) of the flight level center fix. If the flight level center cannot be fixed and the surface center is visible, enter the time of the surface center fix.
B (BRAVO)	The latitude and longitude of the center fix associated with item ALPHA. NOTE: If the surface center is fixable, enter bearing and range from the <i>FL</i> center in <i>Remarks</i> ; e.g., SFC CNTR 270/15 nm, if the centers are separated by over 5 nm.
C (CHARLIE)	Indicate the standard atmospheric surface e.g. 925, 850 or 700 hPa.
	The minimum height of the standard surface observed inside the center. If at 1,500 ft or below or not within 1,500 ft of a standard surface, enter NA.
D (DELTA)	The maximum surface wind observed during the inbound leg associated with this fix.
E (ECHO)	Bearing and range of the maximum surface wind observed (item DELTA) from the coordinates reported in item BRAVO.
F (FOXTROT)	The maximum flight level wind observed during the inbound leg associated with this fix. If a significant secondary maximum wind is observed, report it in remarks.

Table 5-2. Vortex data message entry explanation (continued)

G (GOLF)	Bearing and range of the maximum flight level wind observed (item FOXTROT) from the coordinates reported in item BRAVO.
H (HOTEL)	The minimum sea level pressure (SLP) to the nearest hectopascal observed at the coordinates reported in item BRAVO. Preface the SLP with "EXTRAP" (extrapolated) when the data are not derived from dropsonde or when the SLP is extrapolated from a dropsonde that terminated early. Clarify the difference in remarks (e.g., SLP EXTRAPOLATED FROM BELOW 1500 FEET/850 HPA/DROPSONDE).
I (INDIA)	MAX FLT LVL TEMPThis temperature is taken just outside the central region of a cyclone (i.e., just outside the eyewall or just beyond the maximum wind band). This temperature may not be the highest recorded on the inbound leg but is representative of the environmental temperature just outside the central region of the storm.
	PRESSURE ALTPressure altitude data (meters) are taken at the same location as the maximum temperature data reported in item INDIA.
J (JULIET)	MAX FLT LVL TEMPThe maximum temperature observed within 5 nm of the center fix coordinates. If a higher temperature is observed at a location more than 5 nm away from the flight level center (item BRAVO), it is reported in <i>Remarks</i> , including bearing and distance from the flight level center.
	PRESSURE ALTPressure altitude data (meters) are taken at the same location as the maximum temperature data reported in item JULIET.
K (KILO)	Dewpoint temperature/sea surface temperature are collected at the same location as the maximum temperature reported in item JULIET. Enter NA if not observed.

Table 5-2. Vortex data message entry explanation (continued)

L (LIMA)	Only report if at least 50 percent of the center has an eyewall, otherwise enter NA.  Closed wallif the center has 100 percent coverage with no eyewall weakness.  Open XXif the center has 50 percent or more but less than 100 percent coverage. State the direction of the eyewall weakness.
M (MIKE)	Self explanatory. Report only if item LIMA is reported, otherwise enter NA.
N (NOVEMBER)	Fix determined by: Always report 1. Report 2 if radar indicates curvature or banding consistent with fix location. Report 3 if recorded or observed winds indicate a closed center. Report 4 if the fix pressure is lower than all reported on the inbound leg. Report 5 if the fix temperature is at least higher than any reported on the inbound leg.
	Fix level: Report 0 alone if fix is made solely on surface winds. Report 0 and the flight-level code if the centers are within 5 nm of each other.
O (OSCAR)	Navigational and meteorological accuracy are reported as the upper limit of probable error. Meteorological accuracy is normally reported as one-half of the diameter of the light and variable wind center.
P (PAPA)	Remarks to enhance the data reported above. Required remarks include: (1) mission identifier and observation number; (2) the maximum flight level wind observed, time of observation, and the relative quadrant of the storm of the observed wind on the latest pass through any portion of the storm; (3) the method of deriving the central SLP when extrapolated; and (4) the bearing and range of the surface center and/or maximum flight level temperature if not within 5 nm of the flight level center.

<u>WC-130H</u> <u>WC-130J</u>

URNT12 KNHC 162129 URNT12 KNHC 161821 VORTEX DATA MESSAGE VORTEX DATA MESSAGE A. 16/21:16:20Z A. 16/1821Z B. 15 DEG 41 MIN N B. 15 DEG 30 MIN N 068 DEG 07 MIN W 68 DEG 53 MIN W C. NA MB 2743 M C. 700 MB 2818 M D. NA KT D. 70 KT E. NA DEG NM E. 263 DEG 13 NM F. 329 DEG 81 KT F. 121 DEG 087 KT G. 034 DEG 010 NM G. 263 DEG 53 NM H. EXTRAP 957 MB H. 967 MB I. 7 C/ 3056 M I. 10 C/3073 M J. 16 C/3040 M J. 18 C/ 3098 M K. 10 C/NA K. 8 C/ NA L. OPEN W L. OPEN SOUTH M. E34/30/20 M. E270/30/20 N. 12345/07 N. 12345/7 O. 0.02 / 3 NM O. 0.1/2 NM P. AF301 WXWXA LENNYTEST1 OB 05 P. AF866 1016A LENNY OB 07 MAX FL WIND 87 KT NE QUAD 21:13:30Z MAX FL WIND 81 KT W QUAD 1806Z SLP EXTRAP FROM 700 MB

URNT14 KNHC 161853 URNT14 KNHC 162152 SUPPLEMENTARY VORTEX DATA MESSAGE SUPPLEMENTARY VORTEX DATA MESSAGE 01154 10713 13080 11106 32035 **INBOUND** 02154 20710 23074 21008 32039 LAT LON jHHH TTDD ddfff 03154 30708 33074 31107 32031 01166 10672 13038 10606 16031 04154 40705 43064 41008 32036 02164 20674 23019 20906 17050 05154 50703 53052 51007 33042 03162 30676 33985 30707 15052 06154 60700 63029 61007 34056 04161 40678 43954 40909 16059 07154 70697 73006 70909 35045 05159 50680 53868 51009 14073 MF154 M0698 MF081 MF158 M0680 MF087 OBS 01 AT 1746Z OBS 01 AT 20:53:20Z OBS 07 AT 1810Z OBS 05 AT 21:12:00Z OBS 01 SFC WND 01030 OBS 01 SFC WND ///// 01156 10687 13852 11509 13040 **OUTBOUND** 02158 20686 23937 21010 14082 LAT LON jHHH TTDD ddfff 03160 30684 33001 31010 16060 01155 10683 13815 11605 32096 04162 40682 43028 41109 16046 02153 20685 23929 20909 30089 05163 50680 53041 51008 17045 03152 30687 33990 31008 31071 04150 40689 43018 41006 31060 06165 60678 63046 61006 17055 07167 70676 73058 70908 17052 05148 50691 53041 50909 30048 MF158 M0686 MF091 06146 60692 63050 61007 29046 OBS 01 AT 1825Z 07145 70694 73056 70908 28048 OBS 07 AT 1849Z MF155 M0684 MF101 OBS 07 SFC WND ///// OBS 01 AT 21:20:50Z RMK AF866 1016A LENNY OB 11 OBS 07 AT 21:49:40Z OBS 07 SFC WND 27045 RMK AF301 WXWXA LENNYTEST1 OB 07

Figure 5-6. Example Vortex Data Messages (VDM) and Supplementary Vortex Data Messages (SVDM) for the WC-130H and WC-130J

NHOP COORDINATED REQUEST FOR AIRCRAFT RECONNAISSANCE					
Milo	COOKDINATED	KEROLOT FOR AIRON	ALT RESONNA	_	_ Original _ Amendment Check One)
I. ATLANTIC REQUIREM	ENTS				
STORM NAME DEPRESSION # SUSPECT AREA	FIX OR ON STATION TIME	COORDINATES	FLIGHT PATTERN	FCST MVMT	NHC PRIORITY
GULFSTREAM SUCCEEDING DAY OU	ITLOOK				
REMARKS					
II. PACIFIC REQUIREMEN	TS				
STORM NAME DEPRESSION # SUSPECT AREA	FIX OR ON STATION TIME	COORDINATES	FLIGHT PATTERN	FCST MVMT	NHC PRIORITY
SUCCEEDING DAY OL	TLOOK				
REMARKS					
III. DISTRIBUTION					
A. TO CARCAH BY 1 B. Date7 C. 53 WRSA	630Z OR AMEND A Time FC OCOti	T ANY TIME STR INITIAL ner	_		

Figure 5-7. NHOP coordinated request for aircraft reconnaissance

TROPICAL CYCLONE PLAN OF THE DAY FORMATATLANTIC AND CENTRAL PACIFIC OCEANS							
FM: CARCAH NATIONAL HURRICANE	FM: CARCAH, NATIONAL HURRICANE CENTER, MIAMI, FL						
TO: (AFRC-APPROVED ADDRESSEES							
,	, (						
SUBJECT: THE TROPICAL CYCLONE PLAN	NOF THE DAY Z (MONTH) (YE						
I. ATLANTIC REQUIREMENTS							
1. (STORM NAME, DEPRESSIO	N, SUSPECT AREA)	or (NEGATIVE RECON REQUIREMENTS)					
FLIGHT ONE (NHC P	RIORITY, if applicable	e)					
A	Z	FIX/INVEST TIME					
	_						
		MOOION IDENTIFIED					
В		MISSION IDENTIFIER					
C		DEPARTURE TIME					
D E		FORECAST POSITION  TIME ON STATION					
F		ALTITUDE(S) ON STATION					
г G.		REMARKS (if needed)					
GFLIGHT TWO (if applie		,					
2. (SECOND SYSTEM, if applical		,					
		•					
	OUTLOOK FOR SUCCEEDING DAY (NHC PRIORITY, if applicable)  A. POSSIBLE (Unit) ON STATION REQUIREMENT NEAR (Location)  AT (Time) Z.						
II. PACIFIC REQUIREMENTS (Same as in ATLANTIC)							

Figure 5-8. Tropical cyclone plan of the day format

### 5.5.2. DOD and DOC Reconnaissance Aircraft Responsiveness.

- **5.5.2.1. Requirement Notification.** Notification of requirements must precede tasked-on-station time by at least 16 hours plus en route time to the area of concern.
- **5.5.2.2. Prepositioning.** The "Succeeding Day Outlook" portion of the TCPOD provides advance notification of requirements and authorizes units to preposition aircraft to forward operating locations. For missions requiring prepositioning, the "Succeeding Day Outlook" may not provide adequate advance notification. In this situation, an "Additional Day Outlook" may be included in the TCPOD to authorize units to preposition aircraft.
- **5.5.2.3. Resources Permitting.** When circumstances preclude the appropriate notification lead time, the requirement will be levied as "resources permitting." When a "resources permitting" requirement is levied in an amendment, the TPC/NHC will indicate the priority of all existing or remaining requirements.
- **5.5.2.4. Emergency Requirement.** If a storm develops unexpectedly and could cause a serious threat to lives and property within a shorter time than provided for in the paragraphs above, CARCAH will contact the reconnaissance units, or higher headquarters, as appropriate, and request assistance in implementing emergency procedures not covered in this plan. The TPC/NHC and CPHC directors have authority to declare an emergency.

### 5.5.3. Reconnaissance Tropical Cyclone Plan of the Day.

- **5.5.3.1. Preparation.** CARCAH will coordinate the TCPOD (Figure 5-8) daily during the period from June 1 to November 30 and at other times during the year as required. Transmitted TCPODs will be serially numbered each season.
  - CARCAH will coordinate the TCPOD with TPC/NHC, the 53 WRS, and NOAA AOC before publication.
  - The TCPOD will list all DOC and DOD required tropical and subtropical cyclone operational reconnaissance. Research missions will be listed in remarks when available by transmission time.
  - The DOD-required tropical or subtropical cyclone reconnaissance missions in the Atlantic or the Pacific west to 180E will be identified in the TCPOD as USN or USAF requirements.
  - Amendments to the TCPOD will be published only when requirements change. When amended, the impact on each listed flight will be identified; i.e., No Change, Change Added, or Cancel.

**5.5.3.2. Dissemination.** The TCPOD will be made available to appropriate agencies, such as FAA, DOD, and NOAA, that provide support to or control of reconnaissance aircraft or are a part of the tropical cyclone warning service. Under normal circumstances, the TCPOD will be disseminated by 1900 UTC each day including weekends and holidays. If there are no current day or succeeding-day reconnaissance requirements, a negative report, which covers the appropriate time frame, will be disseminated. Amendments will be disseminated as required.

[NOTE: The TCPOD is disseminated under the header "MIAREPRPD" for AWIPS users and "NOUS42 KNHC" for AWDS users. The TCPOD can be accessed via the Internet at www.hurricanehunters.com/wxdata.htm, then click on Plan of the Day or via the Tropical Prediction Center/National Hurricane Center homepage at www.nhc.noaa.gov, then click on aircraft reconnaissance and then on Plan of the Day.]

### 5.5.4. Air Traffic Control (ATC) Clearances.

- **5.5.4.1. Air Traffic Control Clearances.** Flight plans for reconnaissance and research flights shall be filed with the FAA as soon as practicable before departure time.
- **5.5.4.2. Prior Coordination.** The 53 WRS/DOO, AOC Flight Operations Division, and the appropriate NASA facility shall contact the Air Traffic Control System Command Center (ATCSCC) at (703) 708-5140/5144 as soon as possible prior to an NHOP/NWSOP reconnaissance, surveillance, or research mission, and provide the following information:
  - Mission call sign.
  - Departure point and estimated time of departure.
  - Approximate route to be flown.
  - Requested altitude(s).
  - Any special requests.

They shall also contact the affected Air Route Traffic Control Center (ARTCC), or the ATCSCC shall contact the affected ARTCCs, if requested to do so. In addition, the 53 WRS, AOC, and NASA shall transmit via facsimile the information in Appendix D to the U.S. NOTAM office no later than 2 hours prior to departure, or as soon as possible. Transmittal of NOTAM information to the NOTAM office via other electronic means must be agreed upon in advance by the NOTAM office.

- **5.5.4.2.1.** The 53 WRS shall only use the call sign "Teal ##," AOC shall only use "NOAA ##," and NASA shall only use "NASA ##." ATC will provide TEAL and NOAA aircraft priority handling when specifically requested.
- **5.5.4.3. Air Traffic Control (ATC) Separation.** The FAA will provide ATC services and separation from nonparticipating aircraft on instrument flight rules to the 53 WRS, AOC, and NASA aircraft operating in other than Class G airspace. Aircraft not flying on instrument flight rules may be operating near the storm environment; therefore, adherence to ATC clearances

is mandatory for safety. When appropriate, military pilots shall clearly state to ATC that a segment of flight will be conducted under the provisions of "due regard."

- **5.5.4.3.1.** It is the responsibility of the aircraft commander to remain clear of obstacles and nonparticipating aircraft when operating in Class G airspace.
- **5.5.4.3.2.** The 53 WRS, AOC, and NASA are responsible for ensuring that air traffic clearances and messages are relayed to/from the FAA in an accurate manner when those relays are initiated by the 53 WRS, AOC, and NASA and are routed through other than Aeronautical Radio, Inc. (ARINC).
- **5.5.4.3.3.** CARCAH will advise the 53 WRS, AOC, and NASA operations centers whenever more than one PARTICIPATING AIRCRAFT will be in the area of interest at the same time. The respective operations centers will advise the affected flight crews.
- **5.5.4.3.4.** PARTICIPATING AIRCRAFT crews will set 29.92 (inches hg) in at least one pressure altimeter. When contact is made with other PARTICIPATING AIRCRAFT, crews will confirm (as a minimum) other aircraft's pressure altitude, geographic position, and true heading. Crews will not fly within 2,000 feet (vertical) of other participants operating in the same area of interest without concurrence of other PARTICIPATING AIRCRAFT.
- **5.5.4.4. Assigned Altitudes.** When storm aircraft are unable to maintain assigned altitudes due to turbulence, ATC shall be advised. When deviation from assigned altitude is required, the pilot shall coordinate with ATC and obtain a clearance prior to changing altitudes. When numerous changes in altitude will be required, the pilot should request a "block altitude" clearance from ATC. Any deviations from ATC clearance shall first be coordinated with the appropriate ATC facility.
- **5.5.4.5. Release of Dropsondes.** During NHOP missions and when operationally feasible, dropsonde instrument releases from FL 190 or higher and sensor activation shall be coordinated with the appropriate *ARTCC/CERAP* by advising of a pending drop or sensor activation at least 10 minutes prior to the event when in direct radio contact with ATC. When contact with ATC is via ARINC, event coordination shall be included with the position report prior to the point where the action will take place, unless all instrument release points have been previously relayed to the affected ATC center(s). Example: "Teal 63, SLATN at 1215, FL290 block 310, estimating FLANN at 1250, CHAMP next; Weather instrument release at FLANN." Contact between participating aircraft will be made using the frequencies listed in paragraph 5.9.3.
- **5.5.4.5.1.** During NHOP missions, commencing 5 minutes prior to release of dropsondes from FL190 or higher, the aircraft commander will broadcast in the blind on radio frequencies 121.5 MHZ and 243.0 MHZ to advise any traffic in the area of the impending drop. Pilots shall not make these broadcasts if they will interfere with routine ATC communications, such as in the vicinity of an airport approach control facility. The aircraft commander is responsible for

determining the content and duration of a broadcast, concerning a dropsonde release or sensor activation.

- **5.5.4.5.2.** The aircraft commander is the sole responsible party for all dropsonde releases or activation of sensors. Aircraft commanders will insure coordination with other PARTICIPATING AIRCRAFT prior to sensor activation or dropwindsonde release.
- **5.5.4.6. ATC Communications Backup.** When 53 WRS or AOC flights are unable to contact ATC to request an en route clearance, a clearance request may be relayed through the Chief, Aerial Reconnaissance Coordination, All Hurricanes (CARCAH) or the 53 WRS Mission Commander/Supervisor of Flying. This backup procedure will only be used to preclude a potential emergency or safety-related situation.
- **5.5.4.7. Hurricane/Tropical Cyclone (NHOP) Mission Procedures.** PARTICIPATING AIRCRAFT will comply with procedures in the NHOP in order to provide separation from other PARTICIPATING AIRCRAFT.

#### 5.6. Reconnaissance Effectiveness Criteria.

**5.6.1. General.** Specified reconnaissance times are established to allow sufficient time for the forecaster to analyze the data before issuing an advisory. Every effort should be made to obtain data at scheduled times. The following criteria will be used to assess reconnaissance mission effectiveness:

## **5.6.1.1.** Tropical Cyclone Fix Mission.

- ON-TIME. The fix is made not earlier than 1 hour before nor later than ½ hour after scheduled fix time.
- EARLY. The fix is made from 1 hour before scheduled fix time to one-half of the time interval to the preceding scheduled fix, not to exceed 3 hours.
- LATE. The fix is made within the interval from ½ hour after scheduled fix time to one-half of the time interval to the succeeding scheduled fix, not to exceed 3 hours.
- MISSED. Data are not obtained within the parameters specified for on-time, early, or late.

[NOTE: Appropriate credit will be given when the aircraft arrives in the requested area but is unable to locate a center due to storm dissipation or rapid movement. Credit will also be given for radar fixes if penetration is not possible due to geographic or other flight restrictions.]

### 5.6.1.2. Tropical Cyclone Investigative Missions.

- ON-TIME. An observation must be taken within 250 nm of the specified coordinates by the scheduled time.
- LATE. An observation is taken within 250 nm of the specified coordinates after the scheduled time but not later than the scheduled time plus 2 hours.
- MISSED. When the aircraft fails to be within the 250 nm of the specific coordinates by the scheduled time plus 2 hours or is unable to provide meaningful data.

### **5.6.1.3.** Synoptic Surveillance Missions.

- SATISFIED. Requirements are considered satisfied upon completion
  of the assigned track and the acquired dropwindsonde data are
  transmitted from the aircraft prior to the HPC/MPC deadline for
  synoptic analysis.
- MISSED. When the requirements listed above are not satisfied.
- **5.6.2. Mission Assessment.** The TPC/NHC or CPHC will provide CARCAH a written assessment of the reconnaissance mission anytime its timeliness or quality is outstanding or substandard (see Figure 5-9). Mission requirements levied as "resources permitting" will not be assessed for timeliness but may be assessed for quality of data gathered.
- **5.6.3. Summaries.** CARCAH will maintain monthly and seasonal reconnaissance summaries, detailing requirements tasked by TPC/NHC and CPHC and missions accomplished.

#### 5.7. Aerial Reconnaissance Weather Encoding, Reporting, and Coordination.

- **5.7.1. Vortex Data.** A vortex data message (Figure 5-4) will be prepared for all scheduled fixes, using all observed vortex fix information. For intermediate fixes, limited vortex data may be transmitted, depending upon availability of information and forecaster requirements.
- **5.7.2. Center Fix Data**. When proximity to land, air traffic control restriction, or other factors prevent actual penetration of the vortex by the reconnaissance aircraft, it is permissible to fix the cyclone by radar. All aircraft radar fix reports will be made in plain text and appended to a RECCO observation taken at fix time or to a supplementary vortex data message completed up to the time of the radar fix, e.g., RADAR CENTER FIX 21.5N 83.0W, POOR RADAR PRESENTATION, NAV ACCURACY 5NM. The remark stating the type of radar fix and quality of the radar presentation is in accordance with Chapter 7, paragraph 7.3.2.

**5.7.3. Peripheral Data.** Storm penetration and collection of peripheral data will normally begin at the operational altitude approximately 105 nm from the center as determined by the flight meteorologist. The Supplementary Vortex Data Message (Figure 5-5) will be encoded and reported as specified in Table 5-1.

MEMORANDUM FOR: OL-A, 53WRS/CARCA	АН		
FROM: (Director, NHC, CPHC)			
SUBJECT: Mission (Mission Identifier)	Evaluation		
PUBLISHED REQUIREMENTS:			
Premission Coordinates (As Updated F	Prior to TKO)	N	W
Flight Pattern			
Mission Requirements Times			
RECONNAISSANCE MISSION PERFORMAN	CE:		
Flight Flown:	Completely	Partially	Other
Horizontal Data Coverage:	Complete	Timely Untimely	Accurate
Vertical Data Coverage:	Complete Incomplete	Timely Untimely	Accurate
Requirements Accomplished:	On Time Missed	Early	Late
OVERALL MISSION EVALUATION:			
OUTSTANDING			
UNSATISFACTORY	FOR:		
COMPLETENESS	TIMELINESS	ACCUR	ACY
EQUIPMENT	PROCEDURES	OTHER	
REMARKS: (Brief but specific)			
(Bitter out specific)			
FORECASTER'S SIGNATURE			

Figure 5-9. Mission evaluation form

- **5.7.4. Mission Coordination.** Mission coordination for all missions will be accomplished through CARCAH. Meteorological discussions for Central Pacific missions may be accomplished directly with the CPHC; however, any changes to tasking will be accomplished through CARCAH.
- **5.7.5. Post-flight Debriefing.** Unless otherwise directed, the flight meteorologist will provide either an airborne or post-flight debriefing to the appropriate hurricane center through CARCAH to ensure all observations were received and understood.

**5.7.6. Mission Identifier.** Regular weather and hurricane reconnaissance messages will include the five-digit agency/aircraft indicator followed by the CARCAH-assigned mission/storm-system indicator. Elements of the mission identifier follow:

Agency/Aircraft	Mission Storm Sy	stem Indicator		
Agency + Aircraft Number <sup>1,2</sup>		Two-digit depression number or two-letter identifier if not a depression or greater assions, WXWX, or for a ion or stronger, WX+	Location A,E,C,or W <sup>3</sup>	Storm name or mission type (i.e., CYCLONE, or INVEST)
	depression number	-EXAMPLES-		
AF966 0201C CYCLON	ΙE	(USAF aircraft 966 on depression number 1 in as specified in the TCP	the Central Pacifi	-
AF984 0403E CARLOS		(USAF aircraft 984 or depression 3 which for acquired the name Carl	med in the Easte	-
NOAA2 01CCA INVES	Т	(NOAA aircraft 42RF of the third suspect area in Caribbean.)		•
NOAA3 WX01A AGNE	ES	(NOAA aircraft 43RF AGNES.)	on a non-taske	d mission into

<sup>&</sup>lt;sup>1</sup> AF plus last 3 digits of tail number

<sup>&</sup>lt;sup>2</sup> NOAA, plus last digit of aircraft registration number

<sup>&</sup>lt;sup>3</sup> A=Atlantic, Caribbean, or Gulf of Mexico, E=Eastern Pacific, C=Central Pacific, W=Western Pacific

**5.7.7. Observation Numbering and Content.** The mission identifier will be the first mandatory remark followed by the observation number. All observations (RECCO, vortex, supplemental, and dropsonde) from the first to the last will be numbered sequentially. HDOBs will be automatically numbered sequentially but separately from other observations. When an aircraft is diverted from its original mission to fulfill TPC/NHC requirements, conclude the original mission by using the last report remark. The next observation from the diverted aircraft will use the CARCAH-assigned mission identifier, will be numbered OB 01, and will include the time of diversion.

#### -EXAMPLE-

#### RMK AF987 01BBA INVEST OB 01 DPTD AF987 WX WXA AT 05/1235Z

**5.8.** Operational Flight Patterns. This section details the operational flight patterns that provide vortex and peripheral data on tropical and subtropical cyclones.

#### 5.8.1. Flight Pattern ALPHA Operational Details.

**5.8.1.1. Flight Levels and Sequence.** Flight levels will normally be 1,500 ft, 925 hPa, 850 hPa, or 700 hPa, depending on data requirements and flight safety. Legs will normally be 105 nm long and flown on intercardinal tracks (45 degrees off cardinal tracks). The flight sequence is shown in Figure 5-10. The pattern can be started at any intercardinal point and then repeated throughout the mission. Prior to starting an inbound or outbound track the aircrew should evaluate all available data, e.g., radar presentation, satellite photo, for flight safety. Once started on course, every effort should be made to maintain a straight track and the tasked altitude. A horizontal observation is required at each leg end point. This data is transmitted immediately. The ALPHA pattern may be modified to satisfy unique customer requirements (such as extending legs to examine the wind profile of a strong storm) or because of proximity of land or warning areas.

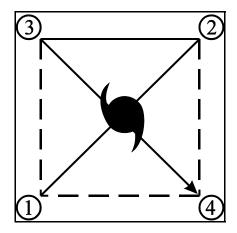


Figure 5-10. Flight pattern ALPHA

- **5.8.1.2. Vortex fix data.** On each transit of the center a fix will be made and a vortex data message completed, using data gathered on the inbound track since the previous fix and will be transmitted immediately. Center dropsonde data will also be provided for scheduled fixes made at 700 hPa or above. The dropsonde will be released at the flight-level center coordinates (item BRAVO of the vortex data message). For fixes when dropsonde-measured SLP is not available, extrapolated SLP will be computed and reported.
- **5.8.1.3. Supplementary Vortex Messages (SVDM).** Two SVDM (one ALPHA pattern) will normally be provided per fix mission. Requests for additional SVDM will be directed to CARCAH. When high density data is not available, supplementary vortex data messages will be provided with each fix.
- **5.8.2. Investigative Missions.** An investigative mission is tasked on tropical disturbances to determine the existence or non-existence of a closed circulation, supply reconnaissance observations in required areas, and locate the vortex center, if any.
- **5.8.2.1. Flight Levels.** Flight level will normally be at or below 1,500 ft absolute altitude but may be adjusted as dictated by data requirements, meteorological conditions, or flying safety factors.
  - **5.8.2.2. Vortex Fix.** A vortex data message is required if a vortex fix is made.
- **5.8.2.3.** Closed Circulation. A closed circulation is supported by at least one sustained wind reported in each quadrant of the cyclone. Surface winds are preferred.
- **5.8.2.4. Flight Pattern.** The preferred approach is to fly to the tasked coordinates of the forecasted center and then execute a pattern as observed conditions dictate. Suggested patterns are the X, Box, or Delta patterns, but the flight meteorologist may choose any approach. See Figure 5-11. Turns are usually made to take advantage of tailwinds whenever possible.

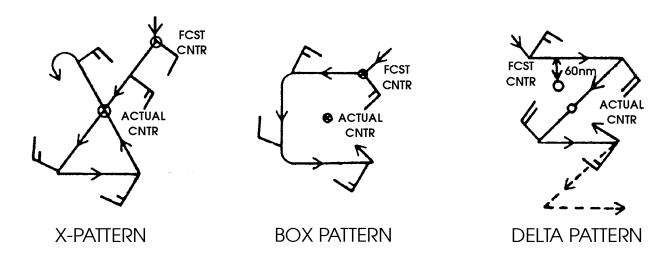


Figure 5-11. Suggested patterns for investigative missions

- On the X pattern, the aircraft is turned to head directly towards the center, as indicated by the surface or flight level winds. The aircraft is flown through the calm center until winds from the opposite direction occur (second quadrant). The aircraft is then turned to a cardinal heading until a wind shift occurs (third quadrant). Finally, the aircraft is turned towards the center and flown straight through the center to the last quadrant.
- On the Box pattern, the aircraft is flown on cardinal headings around the suspected center. The track resembles three sides of a square.
- On the Delta pattern, the aircraft is flown on a cardinal heading to pass 60 nm from the forecasted center. After observing a wind shift (second quadrant) the aircraft is turned to pass through the center until winds from the opposite direction occur (third quadrant). Finally, the aircraft is turned on a cardinal heading (parallel to the initial heading) to pick up the fourth quadrant winds. If data indicate that the aircraft is far north of any existing circulation, the pattern is extended as shown by the dashed lines.

[NOTE: The depicted pattern may be converted to a mirror image if entry is made from a different direction.]

- **5.8.3. Synoptic Surveillance Missions.** A synoptic surveillance mission is tasked to measure the large-scale wind and thermodynamic fields within approximately 800 nautical miles of tropical cyclones. Specific flight tracks will vary depending on storm location and synoptic situation, and multiple aircraft may be required to satisfy surveillance mission requirements.
- **5.8.4.** Eyewall and Outer-Wind Field Sampling Modules. These are patterns of dropwindsonde releases designed to measure the maximum surface wind, as well as the extent of hurricane and tropical storm force surface winds. They are meant to be flown using the operational alpha pattern. Dropwindsonde releases in these modules are in addition to any other releases required by *Table 5-1*.
- **5.8.4.1. Eyewall Module.** While executing a standard alpha pattern to satisfy a fix requirement, one sounding will be taken during each inbound and outbound passage through the eyewall (except as noted below), for a total of four soundings. The releases should be made at or just inward (within 1-2 km) of the flight-level radius of maximum wind (RMW). If the radar presentation is suitable, the inner edge of the radar eyewall may be used to identify the release point. If possible, and when resources and safety permit, two dropwindsondes, spaced less than 30 seconds apart, should be deployed on the inbound leg on the side of the storm believed to have the highest surface winds (normally the right-hand side). In this case, the outer of the two releases should be made at the RMW, with the second release following as soon as possible. Typically, the eyewall module will be tasked within 48 hours of a forecasted hurricane landfall.

**5.8.4.2 Outer-Wind Field Module.** On an alpha pattern, deploy dropwindsondes at 50 nm intervals from the center on each of two successive inbound and outbound legs, outward to 200 nm. A release should also be made at the midpoint of the cross (downwind) leg, for a total of 17 soundings. The length of the legs and the sounding interval may be adjusted, depending on the size of the storm.

#### 5.9. Aircraft Reconnaissance Communications.

- **5.9.1. General.** The 53 WRS WC-130 and NOAA WP-3D aircraft will normally transmit reconnaissance observations via the Air Force Satellite Communications System (AFSATCOM), commercial SATCOM or high frequency (HF) radio phone patch. Figures 5-12 and 5-13 depict the ASDL and AFSATCOM communications links. The NOAA G-IV will normally transmit WMO Temp Drop messages via commercial SATCOM. Flight meteorologists should contact CARCAH following the first fix, and periodically throughout the mission.
- **5.9.2. Air-to-Ground Communications (HF Radio).** The weather reconnaissance crew may relay weather data via direct telephone patch to the weather data monitor. Monitors will evaluate these reports and disseminate them through the Air Force's Automated Weather Network (AWN) or to the weather communications facility at Suitland, Maryland. When requested, aeronautical stations will provide a discrete frequency for mission use, if possible. Specific radio procedures and terminology will comply with Allied Communications Publication 125, Standard Telephone and Radio Procedures. The use of IMMEDIATE precedence for transmission of hurricane reconnaissance data is authorized because of the perishable nature and potential operational impact of weather data. Data will be routed by direct phone patch between the aircraft and CARCAH.
- **5.9.3. Air-to-Air Communications.** When more than one aircraft is known to be operating in a particular area of interest, the following frequencies will be used for airplane-to-airplane communications and coordination unless otherwise directed by air traffic control:

Primary: VHF 123.05 MHZ

• Secondary: UHF 304.8 MHZ

• Back-up: HF 4701 KHz USB

**5.9.4.** Aircraft-to-Satellite Data Link (ASDL) Equipped Aircraft. Aircraft equipped with ASDL have the option to utilize the ASDL system. Prior to the beginning of the hurricane season, each ASDL-equipped aircraft will perform a ground or airborne test of the equipment and data ground handling procedures to determine the equipment reliability, transmission errors, and time lapse between transmission of the data from the aircraft and receipt of the data by the hurricane forecaster. Test data will be forwarded to the Chairman, Working Group for Hurricane and Winter Storms Operations and Research.

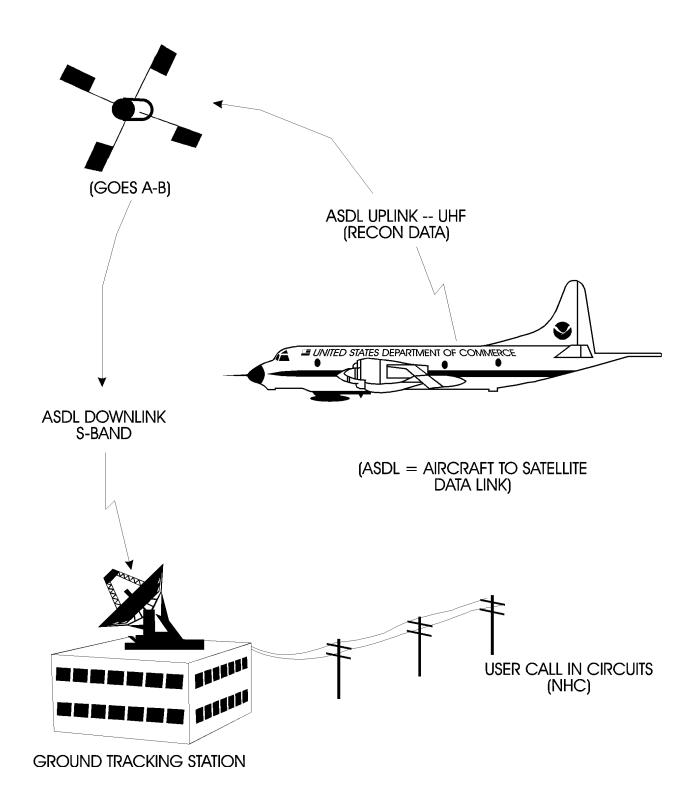


Figure 5-12. Schematic of aircraft-to-satellite data link for NOAA P-3 aircraft

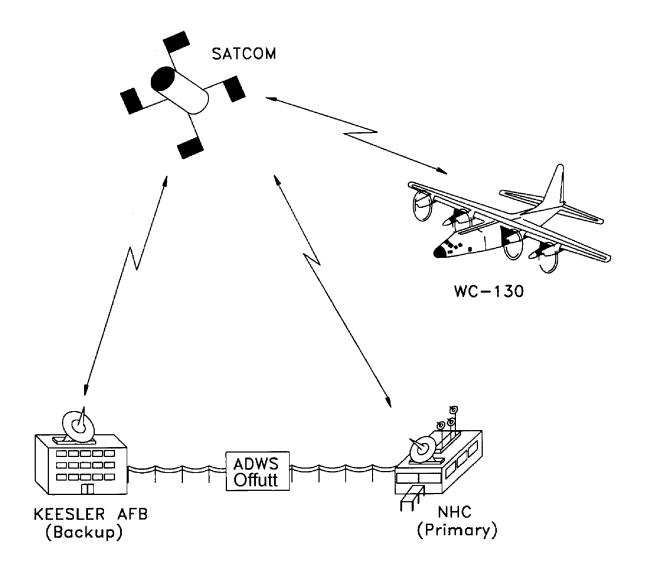


Figure 5-13. Schematic of aircraft-to-satellite data link for AFRC WC-130 aircraft

#### **CHAPTER 6**

#### SATELLITE SURVEILLANCE OF TROPICAL AND SUBTROPICAL CYCLONES

# 6.1. Satellites.

**6.1.1. Geostationary Operational Environmental Satellite (GOES).** Using modern 3-axis stabilization for orbit control, *GOES-12* at 75EW and GOES-10 at 135EW support the operational two-GOES constellation. Independent imager and sounder instruments eliminate the need to time share, yielding an increase in spatial coverage of image and sounder data at more frequent scanning intervals. The GOES also provides higher resolution and additional spectral channels than its predecessor, affording the hydrometeorological community improvements in detection, monitoring, and analysis of developing tropical cyclones. From 135EW and 75EW, routine GOES satellite data coverage is extensive, stretching from the central Pacific through the Americas to the eastern Atlantic, including the vital breeding grounds for tropical cyclones.

Routinely, each GOES schedule provides two views of the CONUS (GOES-10 view is termed PACUS) every 30 minutes. More frequent interval scans can be employed to support NOAA's warning programs, including the tracking of tropical and subtropical cyclones. Government agencies and the private sector have access to digital data transmissions directly from NOAAPORT or directly from GOES.

The current series of GOES satellites provide satellite data generated from full resolution, and imager and sounder data. Imagery at 1, 4, and 8 km resolution is available for daytime and nighttime applications. The increased resolution of the satellite imagery is a vast improvement from previous satellites. Visible data are available at 1 km, "near infrared" (channel 2 data) as well as the infrared channels 4 and 5 are available at 4 km resolution, and water vapor (channel 3) is available at 8 km resolution on GOES-10 and 4 km resolution on GOES-12. Channel 2 data are valuable for the detection of low clouds, fog, stratus, and surface hot spots; channel 5 data, available on GOES-10, in combination with data from channels 2 and/or 4 are useful for detecting volcanic ash in the atmosphere. On GOES-12, channel 5 is replaced by a new 13.3 micron channel 6 that detects the presence of CO<sub>2</sub>. Channel 6 improves the measurement of the height of clouds and volcanic ash, thus improving computer model forecasts and ash warnings to the aviation community. The digital data may be enhanced to emphasize different features as desired. A suite of digital data and products is available to users in the National Weather Service (NWS), the National Environmental Satellite, Data, and Information Service (NESDIS), other Federal agencies, the academic community, and many private agencies, both national and international. These data are made available through NOAAPORT, RAMSDIS, the Internet, and other means such as local networks.

**6.1.1.1. GOES-12.** GOES-12, *launched July 23, 2001*, supports the GOES-East station at 75EW and serves NOAA operations, to include the TPC/NHC, other Federal agencies, and the private sector. Various imager channels at higher resolutions are being utilized to monitor the intensification and movement of tropical cyclones over the Atlantic Ocean and a portion of the East

Pacific. In particular, greater detail in the imagery facilitates tropical cyclone monitoring and analysis, and the use of the 3.9 micron channel to the GOES imager has vastly improved the detection of low-level circulation centers at night to assist in storm positioning. Rretrievals from the GOES sounder are now being incorporated into NCEP's numerical models to improve model output. In addition, sounder data are being exploited to generate derived product imagery such as total precipitable water, atmospheric stability indices, and surface and cloud temperatures.

During the 1996 hurricane season, NESDIS instituted a specialized *GOES-East* sounder schedule consisting of four sectors covering distinct areas of the Atlantic Ocean. Of the four sounder sectors, the CONUS sector is scanned every hour and covers the northern Gulf of Mexico and the east coast of the United States. During routine scanning operations, of the other 3 sounder sectors (the Gulf of Mexico, North Atlantic, and the East Carribean) the Gulf of Mexico sector is designated as the "primary OCONUS" (off CONUS) sector and is scanned 4 times in a 6 hour period, while the other two sectors are only scanned once in every 6 hour period. Event driven, this "primary OCONUS" sounder sector can be changed by the TPC/NHC. The "primary" OCONUS sector provides frequent scans over the area of interest to generate experimental sounder winds (identifies steering currents) and provide moisture and temperature retrievals. Sounder winds are made available to TPC/NHC as a forecasting tool by the Cooperative Institute for Mesoscale Meteorological Studies (CIMSS), University of Wisconsin.

- **6.1.1.2. GOES-10.** GOES-10, a clone of GOES-8, was launched on April 24, 1997, and supports the GOES-West station at 135EW. The spacecraft carries the same specified imager and sounder instruments as GOES-8 and GOES-9. *Due to failure of GOES-9 described below*, GOES-10 was declared operational in July 1998 and was moved to 135EW. The routine scanning mode of GOES-10 provides coverage of the Northern and Southern Hemisphere eastern Pacific Ocean as well as the western United States. The GOES-West satellite also supports the missions of both the TPC/NHC and the CPHC, and provides coverage of developing tropical cyclones over the East and Central Pacific. The DOD and other Federal agencies are also supported.
- **6.1.1.3. GOES-9.** GOES-9, launched May 23, 1995, was replaced by GOES-10 as the operational satellite located at 135EW due to its imminent failure. While the satellite has some momentum wheel problems, GOES-9 is capable of performing operations and will replace the Japanese Meteorological Society's (JMA) GMS-5 over the west Pacific in mid-2003.
- **6.1.1.4. GOES-11.** GOES-11 was launched on May 3, 2000. GOES-11 is also a clone of GOES-8 and carries the same imager and instrumentation capabilities as GOES-8 and GOES-10. GOES-11 is stored on orbit until required to replace either of the older operational satellites.
- **6.1.1.5. GOES-8.** GOES-8 was launched on April 13, 1994 and is stored on orbit as a secondary backup to the operational satellites.

(NOTE: Sounding schedules can be obtained at http://www.ssd.noaa.gov/PS/SATS/eclipse.html)

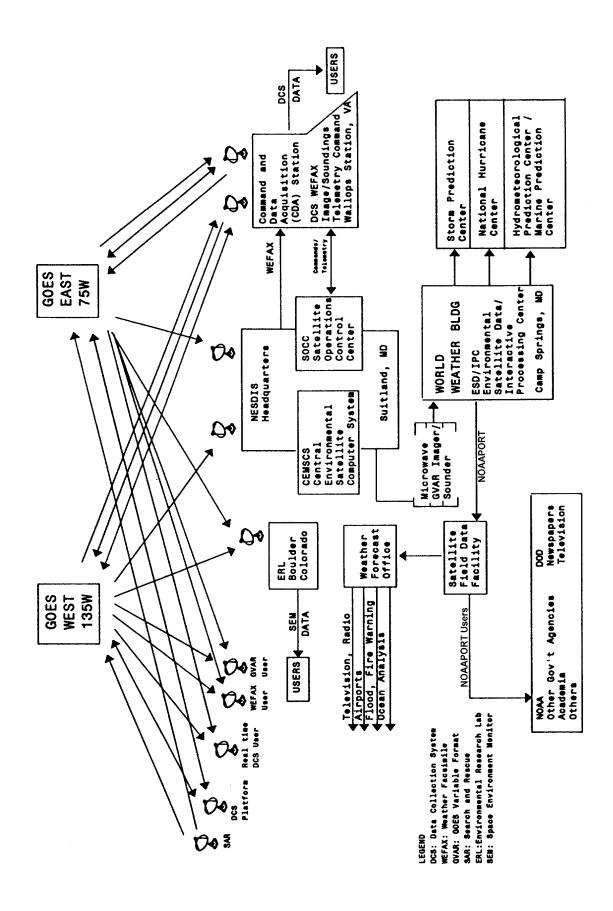


Figure 6-1. The GOES satellite system

**6.1.2. EUMETSAT Meteosat Geostationary Satellites**. Meteosat-7 provides vital coverage of developing tropical waves off the African Coast and western Atlantic Ocean. Conventionally, the full disk IR, visible (VIS), and water vapor imagery have a 5 km resolution whereas specialized VIS sectors provide a maximum 2.5 km resolution. The digital data are transmitted to NESDIS and NCEP at the NOAA Science Center (NSC) in Camp Springs, MD, every half hour. They are also transmitted to the TPC and the Storm Prediction Center (SPC). Meteosat WEFAX data are also available and distributed via the GOES WEFAX system and through NOAAPORT as part of a northern hemisphere *composite image*.

In December 1995, EUMETSAT, the program administrator, began encrypting digital Meteosat data 24 hours per day to regulate use within Europe. Based on international data policy agreements, U.S. non-government users are allowed access via a domestic satellite to non-encrypted Meteosat data 8 times per day at synoptic times; at other times, the data are encrypted. Hence, if half-hourly transmissions are required to support operational requirements, it is necessary for users to register with EUMETSAT to acquire decryption devices for installation at their local site (NOAA/DOD and other U.S. government agencies are registered). The Meteosat Second Generation (MSG) satellite, launched August 28, 2002, is scheduled to replace Meteosat 7 no earlier than the end of 2003. MSG provides a vast improvement of the imaging capabilities over Meteosat-7 with over twice the number of imaging channels and better resolution. See http://www.eumetsat.de/for more information.

6.1.3. National Oceanic and Atmospheric Administration (NOAA) Polar-Orbiting Satellites. Two primary operational NOAA polar orbiting satellites, NOAA-16 and NOAA-17, provide image coverage four times a day over a respective area in 6 spectral channels (however only 5 channels can be supported at one time; channel switching is used to support the 6th channel). These satellites cross the U.S. twice per day at 12-hour intervals for each geographical area near the Equatorial crossing times listed in Table 6-1. NOAA-16 and NOAA-17 provide the same capabilities as previous NOAA satellites, except for the addition of an Advanced Microwave Sounder Unit (AMSU). Data are available via direct readout--high resolution picture transmission (HRPT) or automatic picture transmission (APT)--or central processing. Data from the Advanced Very High Resolution Radiometer (AVHRR) are available on a limited basis through the GOES distribution system (Figure 6-1). The Air Force Weather Agency (AFWA), Offutt AFB, NE, receives global NOAA imagery data direct from central readout sites on a pass-by-pass basis. The Command and Data Acquisition (CDA) stations at Fairbanks, AL, and Wallops, VA, acquire recorded global area coverage data, and then route the data to NESDIS computer facilities in Suitland, MD, where the data are processed and distributed to the NOAA, the DOD, and private communities. Ground equipment installed at various NWS regions including Kansas City and Miami (TPC), enable direct readout and data processing of AVHRR data from NOAA-16 and NOAA-17. The high resolution polar data and products generated at TPC complement other satellite data sources to support tropical mission objectives.

**6.1.3.1. NOAA-15.** NOAA-15 is used as a backup satellite; however, it continues to provide imagery and products. Once NOAA-17 became operational, some users had continued requirements for some specific NOAA-15 data. NOAA-15 has an AMSU and an AVHRR shortwave

channel at 1.6 microns, which NOAA-17 does not. Some sounder-based derived products include rain rate and total precipitable water.

- **6.1.3.2. NOAA-16.** NOAA-16 is in full operational use with the same capabilities as NOAA-15.
- 6.1.3.3. NOAA-17. NOAA-17, launched June 24, 2002, is in full operational use with the same capabilities, except as described above, as NOAA-15 and NOAA-16.

#### 6.2. National Weather Service (NWS) Support.

- **6.2.1. Station Contacts.** The GOES imagery is available in support of the surveillance of tropical and subtropical cyclones at specific NWS offices. Satellite meteorologists can be contacted at these offices; telephone numbers are in Appendix I.
- **6.2.2. Products.** In addition to the satellite-related products listed in paragraphs 3.6.1, 3.6.2, and 3.6.3, there are two additional satellite products issued by the centers and their alternates.
- **6.2.2.1. Satellite Tropical Weather Discussions.** TPC/NHC issues these discussions four times a day. They describe significant features from the latest surface analysis and significant weather areas for the Gulf of Mexico, the Caribbean, and between the equator and 32EN in both the Atlantic and eastern Pacific east of 140EW. CPHC issues these discussions twice a day. They describe significant features from the latest surface analysis and significant weather areas for the central north and south Pacific from 140EW to 180E, and for the western north and south Pacific from 100EE to 180E. Plain Language is used.
- **6.2.2.2. Satellite Interpretation Message.** CPHC issues these messages four times a day to describe synoptic features and significant weather areas in the vicinity of the Hawaiian Islands. FAA contractions are used.
- **6.2.3. Satellite Tropical Weather Discussion.** The Miami and Honolulu WSFOs distribute satellite discussions for prescribed oceanic regions at the times indicated in Table 6-1. The Miami WSFO is responsible for the tropical regions of the Atlantic and Eastern Pacific; Honolulu WSFO monitors the tropical regions of the Central and Western Pacific. These satellite discussions describe significant weather in tropical regions including tropical storm activity over the Atlantic, Eastern Pacific, Central Pacific, and Western Pacific Oceans.
- **6.3.** NESDIS Satellite Analysis Branch (SAB). The SAB operates 24 hours a day to provide satellite support to the HPC/MPC, TPC, CPHC, JTWC, and other worldwide users. SAB coordinates, as conditions warrant, four times per day with TPC and CPHC, relaying pertinent information on tropical cyclone development, including location, tracking, and intensity analysis. A Satellite Weather Bulletin for the Indian Ocean and West Pacific Ocean, providing current position and current intensity of tropical cyclones, is also disseminated four times per day at the times indicated in Table 6-1. A satellite tropical disturbance summary for the Indian Ocean,

including location and current intensity of tropical storms, is also disseminated twice per day at the times indicated in Table 6-1. For numerical model input and forecasting applications, data from high density cloud motion wind vectors, high density water vapor wind vectors, four layers of derived precipitable water from sounder moisture retrievals, and tropical rainfall estimates are provided to HPC and TPC. Telephone numbers for the SAB are located in Appendix H.

- **6.4.** Air Force Support and the Defense Meteorological Satellite Program (DMSP). Data covering the *National Hurricane Operations Plan* areas of interest are received centrally at the Air Force Weather Agency (AFWA) and locally at several direct readout sites. The USAF uses all available meteorological satellite data when providing fix and intensity information to NWS hurricane forecasters. The DOD will provide DMSP coverage of tropical and subtropical cyclones whenever possible.
- **6.4.1. North Atlantic and Eastern Pacific Surveillance.** AFWA readouts will augment NESDIS surveillance for the North Atlantic and Eastern Pacific. AFWA will, resources permitting, transmit *four daily electronic text bulletins*, describing the location and intensity classification of the system, using format shown in Figure 6-2 to the TPC/NHC on organized disturbances evident at the tropical classification of one point five (T-1.5) or higher. AFWA will, resources permitting, provide gale wind radius analysis utilizing SSM/I data for all systems with maximum intensities greater than 50 kt.
- **6.4.2. Central Pacific Surveillance.** AFWA will maintain the capability to provide surveillance support cited in para 6.4.1 to the CPHC. The 17 OWS/WXJ (JTWC Satellite Operations) will provide fix and intensity information to the CPHC on systems upon request.

Table 6-1. Communications headings for satellite tropical weather discussion summaries

WMO HEADING	TIME ISSUED	OCEANIC AREA	TYPE OF DATA
ACPA40 PHFO	2200 UTC	Central Pacific (north and south) from 180° to 140°W	VIS/IR
ACPW40 PHFO	2200 UTC	Western Pacific (north and south) from 100°E to 180°	VIS/IR
ATHW40 PHFO	0030, 0530, 1230, 1830 UTC	Vicinity of the Hawaiian Islands	VIS/IR
AXNT20 KNHC	0000,0600, 1200,1800 UTC	Atlantic Ocean South of 32EN to Equator Caribbean, Gulf of Mexico	VIS/IR
AXPZ20 KNHC	0135, 0735 1335, 1935 UTC	Eastern Pacific South of 32EN to the Equator east of 140E W	VIS/IR
TCIO11 KWBC TCIO10 KWBC	2200 UTC 1000 UTC	Indian Ocean Indian Ocean	IR Night VIS/IR Day
WWPN20 KWBC	0400, 1000, 1600, 2200 UTC	West Pacific Ocean	VIS/IR
WWPS20 KWBC	0400, 1000, 1600, 2200 UTC	South Pacific Ocean	VIS/IR
WWIO20 KWBC	0400, 1000, 1600, 2200 UTC	North Indian Ocean	VIS/IR
WWIO21 KWBC	0400, 1000, 1600, 2200 UTC	South Indian Ocean	VIS/IR

A CYCLONE DESIGNATOR	A.	Designator of tropical cyclone category including name/number. When a cloud system has not yet been designated by name/number enter TROPICAL DISTURBANCE.		
		Sample entry: TROPICAL STORM AMY (15)		
B DATE/TIME (Z) OF FIX	В.	Date and nodal crossing time in Zulu; round time to nearest minute. Sample entry: 252303Z.		
C LATITUDE OF POSITION	C.	Latitude to nearest tenth of degree (N or S), followed by checksum. Sample entry: 29.9N/0		
D LONGITUDE OF POSITION	D.	Longitude to nearest tenth of degree followed by checksum. Sample entry: 56.7 W/8		
E VIS/IR POSITION CODE NUMBER SSM/I CONFIDENCE NUMBER	E.	Enter SSM/I Confidence Number and source of data (DMSP, NOAA, etc.). Spell out VIS/IR Position Code Number (PCN). Select MI Confidence Number and PCN number from code below:		
		GEOGRAPHICAL GRIDDING ONE: eye fix  EPHEMERIS GRIDDING TWO: eye fix		
		THREE: well defined FOUR: well defined circulation		
		center center FIVE: poorly defined SIX: poorly defined		
		circulation circulation center center		
		Sample entry: MI4/DMSP/SIX		
F DVORAK CLASSIFICATION	F.	Dvorak classification for storm intensity as described in NOAA Technical Report NESDIS 11. Dvorak classification will be made a minimum of twice each day based on infrared and/or visual data. If a new Dvorak classification number cannot be derived, use the last reported number. Include in parentheses the date and nodal time of the data on which the Dvorak analysis is based.		
		Sample entry: T 4.5/4.5/D1.0/25HRS (252305Z)		
G REMARKS	G.	Include information, as appropriate, on data type, eye characteristics, spiral rainbands, unexpected changes in storm movement, departures from Dvorak (modeled) intensities, etc.		
H NADIR REFERENCE DISTANCE	H.	Include crosstrack distance in degrees latitude between fix center and satellite nadir subtrack.		
		Sample Entry: Center WAS 5.4 DEG EAST OF NADIR		
I GALE WIND RADIUS ANALYSIS	I.	Experimental gale wind (34kt) radius boundary utilizing image mapped SSM/l ocean surface wind speed algorithm estimates.		
		Sample Entry: Gale Wind Radius Anal-Boundary Compass Points		
		DIR DIST-NM LAT LONG		
		1. N 140 29.4N 88.2W 2. NE 130 28.9N 86.6W		
		2. NE 130 28.9N 86.6W 3. E 80 27.0N 86.7W		
		4. SE 65 26.2N 87.4W		
		5. S 65 25.9N 88.2W		
		6. SW 65 26.3N 89.3W 7. W 80 27.0N 89.7W		
		7. W 80 27.0N 89.7W		

Figure 6-2. Center fix data form and message format (satellite)

# **6.5.** <u>Satellites and Satellite Data Availability for the Current Hurricane Season.</u> Table 6-2 lists satellite capabilities for the current hurricane season.

Table 6-2. Satellite and satellite data availability for the current hurricane season

SATELLITE	TYPE OF DATA	LOCAL TIME	PRODUCTS
GOES-8 (on-orbit storage) GOES-9 drifting to 155EE to replace GMS-5 GOES-11 at 112EW GOES-12 at 75EW	Multispectral Imager and Sounder  5 Channels for Imager  19 Channels for Sounder	Every 30 min, in Routine Scan Mode, provides 3 sectors with prescribed coverages: Northern Hemisphere (NH) or Extended NH; CONUS or PACUS; and Southern Hemisphere. Exception is transmission of full disk every 3 hours. (Available Rapid Scan Operations yield increased transmissions to 7.5 minute intervals to capture rapidly changing, dynamic weather events).	1. 1, 2, 4, and 8 km resolution visible standard sectors. 2. 4 km equivalent resolution IR sectors. 3. Equivalent and full resolution IR enhanced imagery. 4. Full disk IR every 3 hours. 5. 8 km water vapor sectors. 6. Quantitative precipitation estimates; high density cloud and water vapor motion wind vectors; and experimental visible and sounder winds. 7. Operational moisture sounder data (precipitable water) in four levels for inclusion in NCEP numerical models. Other sounder products including gradient winds, vertical temperature and moisture profiles, midlevel winds, and derived product imagery (precipitable water, lifted index, and surface skin temperature). 8. Tropical storm monitoring and derivation of intensity analysis. 9. Volcanic ash monitoring and dissemination of Volcanic Ash Advisory Statements. 10. Daily northern hemisphere snow cover analysis. 11. Twice daily fire and smoke analysis over specific areas within CONUS.

Table 6-2. Satellite and satellite data availability for the current hurricane season (continued)

SATELLITE	TYPE OF DATA	LOCAL TIME	PRODUCTS
METEOSAT-7	Multi-spectral Spin-Scan Radiometer	Full disk image every half hour	<ol> <li>2.5 km resolution digital VIS imagery; 5 km resolution digital IR imagery.</li> <li>5 km resolution VIS and IR WEFAX imagery.</li> <li>5 km water vapor imagery.</li> <li>Tropical storm monitoring and derivation of intensity analysis.</li> </ol>
NOAA-17	AVHRR; GAC and LAC (recorded); HRPT (direct);	1010D <sup>1</sup> /2210A <sup>2</sup>	1. 1 km resolution HRPT and Local Area Coverage (LAC) data.
NOAA-16	AMSU; HIRS	0159D/1359A	2. 4 km resolution APT and Global Area Coverage (GAC) data.
NOAA-15		0655D/1855A	3. Mapped imagery. 4. Unmapped imagery (all data types) at DMSP sites. 5. Sea-surface temperature analysis. 6. Soundings. 7. Moisture profiles. 8. Remapped GAC sectors. 9. Sounding-derived productstotal precipitable water, rain rate, and surface winds under sounding 10. Daily northern hemisphere snow cover analysis. 11. Twice daily fire and smoke analysis over specific areas within CONUS.

<sup>&</sup>lt;sup>1</sup> D - descending

<sup>&</sup>lt;sup>2</sup> A - ascending

Table 6-2. Satellite and satellite data availability for the current hurricane season (continued)

SATELLITE	TYPE OF DATA	LOCAL TIME	PRODUCTS
DMSP F-12	OLS Imagery (direct only), SSM/I (non- functional), SSM/T- 1 (non-functional), SSM/T-2 (direct only)	0635D/1835A	1. 0.3 nm (regional) and 1.5 nm (global) resolution (visual and infrared) imagery available via stored data recovery through AFWA.  2. Regional coverage at 0.3 nm and 1.5 nm resolution
DMSP F-13	OLS Imagery (recorded and direct), SSM/I, SSM/T-1	0620D/1820A	(visual and infrared) imagery available from numerous DOD tactical terminals. 3. SSM/T-1, SSM/T-2, SSM/I data transmitted to
DMSP F-14	OLS Imagery (recorded and direct), SSM/I, SSM/T-1 (inop), SSM/T-2	0805D/2005A	NESDIS and FNMOC from AFWA.
DMSP F-15	OLS Imagery (recorded and direct), SSM/I, SSM/T-1, SSM/T-2	0930D/2130A  Note: Times are accurate to +/- 5 minutes	

**6.6.** Current Intensity and Tropical Classification Number. The current intensity (C.I.) number relates directly to the intensity of the storm. The empirical relationship between the C.I. number and a storm's wind speed is shown in Table 6-3. The C.I. number is same as the tropical classification number (T-number) during the development stages of a tropical cyclone but is held higher than the T-number while a cyclone is weakening. This is done because a lag is often observed between the time a storm pattern indicates weakening has begun and the time when the storm's intensity decreases. An added benefit of this rule is the stability it adds to the analysis when short-period fluctuations in the cloud pattern occur. In practice, the C.I. number is not lowered until the T-number has shown weakening for 12 hours or more.

Table 6-3. The empirical relationship\* between the C.I. number and the maximum wind speed and the relationship between the T-number and the minimum sea-level pressure

C.I. NUMBER	MAXIMUM	T-NUMBER	MINIMUM S	EA-LEVEL PRESSURE
	WIND SPEED		(Atlantic)	(NW Pacific)
1	25 kt	1		
1.5	25	1.5		
2	30	2	1009 hPa	1000 hPa
2.5	35	2.5	1005	997
3	45	3	1000	991
3.5	55	3.5	994	984
4	65	4	987	976
4.5	77	4.5	979	966
5	90	5	970	954
5.5	102	5.5	960	941
6	115	6	948	927
6.5	127	6.5	935	914
7	140	7	921	898
7.5	155	7.5	906	879
8	170	8	890	858

<sup>\*</sup>Dvorak, V, 1984: Tropical Cyclone Intensity Analysis Using Satellite Data. NOAA Tech Report NESDIS 11, Washington, D.C.

#### **CHAPTER 7**

#### SURFACE RADAR REPORTING

- **7.1.** General. Radar observations of tropical cyclones will be made at Department of Defense (DOD), National Weather Service (NWS), and Federal Aviation Administration (FAA) Weather Surveillance Radar-1988 Doppler (WSR-88D) facilities. Participating radar sites are listed in Table 7-1.
- **7.2.** The WSR-88D. The WSR-88D is a computerized radar data collection and processing system. The design and implementation of the WSR-88D was a joint effort of the DOD, NWS, and FAA, and the utilization of the radar continues to be governed by tri-agency agreement. The WSR-88D is an S-band (10-cm), coherent radar, with a nominal beam width of 1 degree. The maximum data ranges are 248 n mi. (reflectivity) and 124 n mi. (velocity). Radar scanning strategies are selectable, using predetermined volume coverage patterns (VCP). The VCP in use depends upon which weather phenomena are under surveillance. Once the radar data has been collected, it is processed automatically at the radar site by a suite of algorithms which provide graphical products for forecaster use. TPC/NHC, as an external user, obtains these products through a dial-up connection. CPHC controls and operates four WSR-88Ds in Hawaii and obtains products directly.
- **7.3.** Procedures. As a tropical cyclone approaches, TPC/NHC uses the WSR-88D to perform radar center-fixing and to obtain other diagnostic information. Therefore, it is important to optimize WSR-88D performance for tropical cyclones and to allow other users, especially the TPC/NHC, access to radar products in the area of landfall. Most of the changes must be issued through the Master System Control Function (MSCF), Human Computer Interface (HCI). To facilitate this process, TPC/NHC in cooperation with the Radar Operations Center (ROC) has developed an operations plan for use during tropical cyclone events. The current tropical cyclone operations plan is available as a sub-link to the National Hurricane Operations Plan on the OFCM web site at http://www.ofcm.gov/homepage/text/pubs.htm. It is also available via fax from the ROC Hotline (1-800-643-3363).
- **7.3.1.** Radar Observation Requirements, WSR-88D. Chief among the requirements is the appropriate display of hurricane-force winds. The WSR-88D, with default settings, will not display winds greater than 64 knots. Changes must be made at the radar site, guided by the WSR-88D Tropical Cyclone Operations Plan, in order to deal effectively with hurricane conditions. The physical characteristics of the tropical cyclone are best represented by use of the precipitation mode, usually VCP 11 or 21, depending upon range. Radar characteristics of hurricanes are given in Federal Meteorological Handbook Number 11 (FMH-11), Part B, Chapter 9. Further discussion of product usage appears in FMH-11, Part D, Unit Description and Operational Applications. A recommended product list appears in FMH-11 Part D, Application versus Product Table 4-1.

**Table 7-1. Participating radar stations**<sup>1</sup>

LOCATION	RADAR TYPE	LATITUDE	LONGITUDE
N		ER SERVICE RADARS	
	-		
Albany, NY	WSR-88D	42E35' N	74E04' W
Atlanta, GA	WSR-88D	33E22' N	84E34' W
Binghamton, NY	WSR-88D	42E12' N	75E59' W
Birmingham, AL	WSR-88D	33E10' N	86E46' W
Boston, MA	WSR-88D	41E57' N	71E08' W
Brandon/Jackson, MS	WSR-88D	32 <i>E</i> 17′ N	89 <i>E</i> 59′ W
Brownsville, TX	WSR-88D	25E55' N	97E25' W
Caribou, ME	WSR-88D	46E02' N	67E48' W
Charleston, SC	WSR-88D	32E33' N	80E47' W
Columbia, SC	WSR-88D	32E39' N	81E03' W
Corpus Christi, TX	WSR-88D	27E47' N	97E31' W
Ft. Worth, TX	WSR-88D	32E34' N	97E18' W
Greer, SC	WSR-88D	34E53' N	82E13' W
Houston, TX	WSR-88D	29E28' N	95E05' W
Huntsville/Hytop, AL	WSR-88D	34E56' N	86 <i>E</i> 05′ W
Jacksonville, FL	WSR-88D	30E29' N	81E42' W
Key West, FL	WSR-88D	24E36' N	81E42' W
Lake Charles, LA	WSR-88D	30E07' N	93E13' W
Melbourne, FL	WSR-88D	28E07' N	80E39' W
Miami, FL	WSR-88D	25E37' N	80E25' W
Mobile, AL	WSR-88D	30E41' N	88E15' W
Morehead City, NC	WSR-88D	34E46' N	76E53' W
New Orleans/Baton Rouge LA		30E20' N	89E50' W
New York City, NY	WSR-88D	40E52' N	72E52' W
Philadelphia, PA	WSR-88D	39E57' N	74E25' W
Portland, ME	WSR-88D	43E53' N	70E15' W
Raleigh/Durham, NC	WSR-88D	35E40' N	78E29' W
Roanoke, VA	WSR-88D	37E01' N	80E16' W
San Antonio, TX	WSR-88D	30E43' N	97E23' W
Shreveport, LA	WSR-88D	32E27' N	93E50' W
State College, PA	WSR-88D	40E55' N	78E00' W
Sterling, VA	WSR-88D	38E58' N	77E29' W
Tallahassee, FL	WSR-88D	30E24' N	84E20' W
Tampa, FL	WSR-88D	27E42' N	82E24' W
Wakefield, VA	WSR-88D	36E59' N	77E00' W
Wilmington, NC	WSR-88D	33E59' N	78E26' W

<sup>&</sup>lt;sup>1</sup>The criterion for selection is that the radar site lie within approximately 124 n mi (maximum velocity range) of the coastline.

# NATIONAL WEATHER SERVICE RADARS $\underline{\text{U.S. Southwest}}$

Phoenix, AZ	WSR-88D	33E17' N	111E40' W
San Diego, CA	WSR-88D	33E49' N	117E38' W
Tucson, AZ	WSR-88D	31E57' N	110E54' W
Yuma, AZ	WSR-88D	32E40' N	114E37' W
	ΕΔΑ ΡΔΙ	DARS	

#### FAA RADARS

Molokai, HI	WSR-88D	21E08'N	157E11'W
Kohala, HI	WSR-88D	20E06'N	155E45'W
San Juan, PR	WSR-88D	18E07'N	66E05'W
South Hawaii, HI	WSR-88D	19E06'N	155E34'W
South Kauai, HI	WSR-88D	21E54'N	159E33'W

# DEPARTMENT OF DEFENSE U.S. Gulf and Atlantic coast

Columbus AFB, MS	WSR-88D	33E54'N	88 <i>E</i> 20′W
Dover AFB, DE	WSR-88D	38E50'N	75E26'W
Eglin AFB, FL	WSR-88D	30E34'N	85E55'W
Fort Hood, TX	WSR-88D	30E43'N	97E23'W
Fort Polk, LA	WSR-88D	31E09'N	92E58'W
Fort Rucker, AL	WSR-88D	31E28'N	85E28'W
Maxwell AFB, AL	WSR-88D	32E32'N	85E47'W
Moody AFB, GA	WSR-88D	30E33'N	83E00'W
Robins AFB, GA	WSR-88D	32E40'N	83E21'W

(NHC has dial-in access to the above DOD sites.)

- **7.3.2. Central Region Report.** The following fix definitions and criteria are used in reporting WSR-88D tropical cyclone radar observations:
  - If the central region of a storm is defined by an identifiable circular, or nearly circular, wall cloud with an echo-free center, the fix (the geometric center) is reported as an "EYE".
  - If the central region is recognizable, but not well-defined by a wall cloud (as in the case of a tropical storm), it is reported as a "CENTER."
  - When the eye or center is only occasionally recognizable or some other central region uncertainty exists, the eye or center is reported as "PSBL EYE" or "PSBL CENTER."
  - Remarks stating the degree of confidence will be included and will be classified as either "good," "fair," or "poor." If an eye is present, a "good" fix is reported when the eye is symmetrical--virtually surrounded by wall cloud; a "poor" fix is reported when the eye is asymmetrical--less than 50 percent surrounded by wall cloud; a "fair" fix is reported to express a degree of confidence between "good" and "poor." Note that a partial eyewall may be the result of excessive range from the radar, or represent the true structure of the system. Doppler velocities will, in general, increase confidence in the center position and, if available, should always be examined prior to establishing a fix.
- **7.3.3. Transmission of Radar Reports.** When the tropical cyclone is within 200 n mi of a WSR-88D, and the center fix is considered reliable, the appropriate tropical cyclone warning center (TPC/NHC or CPHC) may issue a tropical cyclone position estimate (AFOS category TCE) between 2-hourly intermediate advisories. Note that although the issuance of this product depends upon the quality of the radar fix, other data sources such as aircraft reconnaissance may be blended with the radar estimate to obtain a position. Thus, a radar position established on one particular radar may appear to disagree with the TCE position, but has in fact been taken into consideration.

In the case of communications failure, and the event that TPC/NHC cannot obtain the necessary radar data, the local NWS Weather Forecast Office may be called upon to estimate the radar position and render qualitative assessment of the circulation.

Other radar facilities not having weather transmission capability but wishing to provide information deemed important, should call the nearest NWS Weather Forecast Office or the TPC/NHC.

#### **CHAPTER 8**

# NATIONAL DATA BUOY CAPABILITIES AND REQUIREMENTS

#### 8.1. General.

- **8.1.1.** Automated Reporting Stations. The National Data Buoy Center (NDBC) maintains automated reporting stations in the Gulf of Mexico, in coastal areas and deep ocean of the Atlantic and Pacific Oceans, and in the Great Lakes. These data acquisition systems collect real-time meteorological and oceanographic measurements for operations and research purposes. Moored buoy station locations and configurations are given in Table 8-1. The locations of Coastal-Marine Automated Network (C-MAN) stations are listed in Table 8-2. The locations, operational status, and measurement capability of all moored buoys and C-MAN stations can be obtained on-line via NDBC's home page on the World Wide Web (www) at <a href="http://www.ndbc.noaa.gov">http://www.ndbc.noaa.gov</a>. Specific questions may be addressed to NDBC Observing Systems Branch, Stennis Space Center, Mississippi 39529-6000, phone 228-688-3134.
- **8.1.2. Data Acquisition.** Moored buoy and C-MAN stations routinely acquire, store, and transmit data every hour; a few selected stations report more frequently. Data obtained operationally include sea level pressure, wind speed and direction, peak wind, and air temperature. Sea surface temperature and wave spectra data are measured by all moored buoys and a limited number of C-MAN stations. Relative humidity is measured at several stations. Ocean currents and salinity are measured at a few coastal stations.

NDBC has begun to acquire, quality control, encode, and distribute data from regional coastal ocean observing systems. Information on these systems may be obtained from their respective web sites that are linked to <a href="https://www.ndbc.noaa.gov">www.ndbc.noaa.gov</a>.

# 8.1.3. Drifting Buoys.

- **8.1.3.1. NDBC.** NDBC is capable of acquiring, preparing, and deploying drifting buoys; however, an operational drifting buoy requirement has not been identified or funded.
- **8.1.3.2. Navy.** Since 1998, the Naval Oceanographic Office (NAVOCEANO) has deployed meteorological drifting buoys to report surface meteorological and oceanographic measurements, for operational purposes, as tropical systems move through data sparse regions tracking toward the U.S. East Coast. Additionally, Navy drifting buoys have been deployed in the Intertropical Convergence Zone (ITCZ). The drifting buoy measurements, which are available to tropical forecasters, provide invaluable input for defining tropical storm movement and intensity, improve forecast model initialization, and give tropical forecasters a much better sense of storm characteristics and track as they approach the fleet concentration areas of Jacksonville, FL, and Norfolk, VA. Drifting buoys typically have a life span of 1 to 2 years, and the data are available through the NAVOCEANO homepage and through standard World Meteorological Organization (WMO) data sources.

NAVOCEANO acquires, prepares, and deploys drifting meteorological buoys based on operational requirements identified by Commander-in-Chief, Atlantic Fleet (CINCLANTFLT). Currently, CINCLANTFLT has identified the Navy's drifting buoy support as a standing requirement to support fleet safety, assist in fleet sortie decisions, and enhance tropical weather preparedness.

- **8.2.** Requests for Drifting Buoy Deployment. Drifting buoy deployments should be coordinated through the Department of Commerce (DOC), National Oceanic and Atmospheric Administration (NOAA). They will request deployment, through the Office of the Federal Coordinator for Meteorology (OFCM), by the 53rd Weather Reconnaissance Squadron (53 WRS) via HQ Air Force Reserve Command (AFRC). Deployments in advance of a U.S. land-threatening hurricane require a 36- to 48-hour notification.
- **8.2.1.** Tropical Prediction Center/National Hurricane Center (TPC/NHC). TPC/NHC forecasters will issue through the Tropical Cyclone Plan of the Day (TCPOD) an alert or outlook for drifting buoy deployment 48 hours before the planned deployment. Hard tasking for the deployment will be issued 14 hours before the event via the TCPOD.
- **8.2.2. Deployment of Buoys.** DOC may request the deployment of up to four drifting buoys between 185 and 333 km (100 and 180 nmi) from the storm center, depending on the dynamics of the storm system. DOC will ensure the buoys and mission-related DOC personnel are available for pickup by AFRC aircraft. The specific DOC request for placement of the buoys will depend on several factors, including:
  - Characteristics of the storm, including size, intensity, and velocity.
  - Storm position relative to the coast and population centers.
- **8.2.3. Deployment Position.** The final deployment position will be provided before the flight crew briefing. Two examples of possible buoy deployment patterns are shown in Figure 8-1.
- **8.3.** Communications. Moored buoy and C-MAN data are transmitted via NOAA Geostationary Operational Environmental Satellite (GOES) to the National Environmental Satellite, Data, and Information Service (NESDIS) and then are relayed to the NWS Telecommunications Gateway (NWSTG) for processing and dissemination. Moored buoy observations are formatted into the World Meteorological Organization (WMO) FM13-IX SHIP code. The SHIP code is defined in Federal Meteorological Handbook 2, Surface Synoptic Codes. C-MAN measurements are formatted into C-MAN code, which is very similar to the WMO FM12-IX SYNOP code. Code forms are shown in Table 8-3. The C-MAN code is contained in the C-MAN Users' Guide, which is available from NDBC. Drifting buoy data are sent through the NOAA Polar Orbiting Environmental Satellites (POES) to the U.S. Argos Global Processing Center, Largo, MD. Service Argos processes and formats the data into WMO FM18 BUOY code defined in the WMO *Manual on Codes*, Volume I. The messages are routed to the NWSTG for distribution.

Table 8-1. Moored buoy locations and configurations

			HULL SIZE	ANEMOMETER HEIGHT
SITE	STATION ID	LOCATION	(m)	(m)
GULF OF MEXICO	42001	25.9E N., 89.7E W.	10	10
	42002	25.9E N., 93.6E W.	10	10
	42003	25.9E N., 85.9E W.	10	10
	42007	30.1E N., 88.8E W.	3	5
	42019	27.9E N., 95.4E W.	3	5
	42020	26.9E N., 96.7E W.	3	5
	42035	29.2E N., 94.4E W.	3	5
	42036	28.5E N., 84.5E W.	3	5
	42039¹	28.8E N., 86.0E W.	3	5
	$42040^{1}$	29.2E N., 88.2E W.	3	5
ATLANTIC OCEAN	41001	34.7E N., 72.6E W.	6	5
TITE HATTE OCE HA	41002	32.3E N., 75.2E W.	6	5
	41004	32.5E N., 79.1E W.	3	5
	41004	31.4E N., 80.9E W.	3	5
	41009 <sup>1</sup>		3	5
	$41009$ $41010^{1}$	28.5E N., 80.2E W. 28.9E N., 78.5E W.	6	5
		· ·		
	41012	30.0EN., 80.50EW.	3	5
	44004	38.5E N., 70.7E W.	6	5
	44005	42.9E N., 68.9E W.	6	5
	44007	43.5E N., 70.1E W.	3	5
	44008	40.5E N., 69.4E W.	3	5
	44009	38.5E N., 74.7E W.	3	5
	44011	41.1E N., 66.6E W.	6	5
	44013	42.4E N., 70.7E W.	3	5
	$44014^{1}$	36.6E N., 74.8E W.	3	5
	44017	40.7EN., 72.0E W.	3	5
	44018	41.3EN., 69.2EW.	3	5
	44025	40.3E N., 73.2E W.	3	5
PACIFIC OCEAN	46002	42.5E N., 130.3E W.	6	5
(BETWEEN 10EN.	46011	34.9E N., 120.9E W.	3	5
AND 40EN.)	46012	37.4E N., 122.7E W.	3	5
	46013	38.2E N., 123.3E W.	3	5
	46014	39.2E N., 124.0E W.	3	5
	460231	34.7E N., 121.0E W.	3	5
	46025	33.8E N., 119.1E W.	3	5
	46026	37.8E N., 122.8E W.	3	5
	46028	35.7E N., 121.9E W.	3	5
	46042	36.8E N., 122.4E W.	3	5
	46047	32.4E N., 119.5E W.	3	5
	46053	34.2E N., 119.8E W.	3	5
	46054 <sup>1</sup>	34.3E N., 120.4E W.	10	10
		38.0E N., 130.0E W.		
	46059	*	6	5
	460621	35.1E N., 121.0E W.	10	10
	46063	34.3E N., 120.7E W.	6	5
	51001	23.4E N., 162.3E W.	6	6
	51002	17.2E N., 157.8E W.	6	6
	51003	19.2E N., 160.7E W.	6	6
	51004	17.4E N., 152.5E W.	6	5

<sup>&</sup>lt;sup>1</sup>Temporary site established with other special funding.

Table 8-2. C-MAN sites

		C WHIT SILES	
SITE	STATION ID	LOCATION	STATION NAME
GULF OF MEXICO	BURL1	28.9E N., 89.4E W.	Southwest Pass, LA
	CDRF1	29.1E N., 83.0E W.	Cedar Key, FL
	CSBF1 <sup>2</sup>	29.7E N., 85.4E W.	Cape San Blas, FL
	DPIA1	30.3E N., 88.1E W.	Dauphin Island, AL
	DRYF1	24.6E N., 82.9E W.	Dry Tortugas, FL
	GDIL1	29.3E N., 90.0E W.	Grand Isle, LA
	KTNF1	29.8E N., 83.6E W.	Keaton Beach, FL
	LONF1	24.8E N., 80.9E W.	Long Key, FL
	PTAT2	27.8E N., 97.1E W.	Port Aransas, TX
	SRST2	29.7E N., 94.1E W.	Sabine, TX
	VENF1	27.1E N., 82.4E W.	Venice, FL
ATLANTIC OCEAN	ALSN6	40.5E N., 73.8E W.	Ambrose Light, NY
	BUZM3	41.4E N., 71.0E W.	Buzzards Bay, MA
	CHLV2	36.9E N., 75.7E W.	Chesapeake Light, VA
	CLKN7	34.6E N., 76.5E W.	Cape Lookout, NC
	DSLN7 <sup>3</sup>	35.2E N., 75.3E W.	Diamond Shoals, NC
	DUCN7	36.2E N., 75.8E W.	Duck Pier, NC
	FBIS1	32.7E N., 79.9E W.	Folly Island, SC
	FPSN7 <sup>3</sup>	33.5E N., 77.6E W.	Frying Pan Shoals, NC
	FWYF1	25.6E N., 80.1E W.	Fowey Rocks, FL
	IOSN3	43.0E N., 70.6E W.	Isle of Shoals, NH
	LKWF1	26.6E N., 80.0E W.	Lake Worth, FL
	MDRM1	44.0E N., 68.1E W.	Mt. Desert Rock, ME
	MISM1	43.8E N., 68.9E W.	Matinicus Rock, ME
	MLRF1	25.0E N., 80.4E W.	Molasses Reef, FL
	SANF1	24.5E N., 81.9E W.	Sand Key, FL
	SAUF1	29.9E N., 81.3E W.	St. Augustine, FL
	SMKF1	24.6E N., 81.1E W.	Sombrero Key, FL
	SPGF1	26.7E N., 79.0E W.	Settlement Point, GBI
	TPLM2	38.9E N., 76.4E W.	Thomas Point, MD
EASTERN PACIFIC OCEAN	CARO3	43.3E N., 124.4E W.	Cape Arago, OR
(SOUTH OF 45E N.)	NWPO3	44.6E N., 124.1E W.	Newport, OR
	PTAC1	39.0E N., 123.7E W.	Point Arena, CA
	PTGC1	34.6E N., 120.6E W.	Point Arguello, CA
Im 2	. 1 6 11	*	

<sup>&</sup>lt;sup>1</sup>Temporary site established with other special funding.
<sup>2</sup>Station is expected to be moved offshore. Approximately 2 nmi S. at present location by 6/1/01.
<sup>3</sup> Station is expected to be removed in summer 2003 and replaced by a moored buoy in the vicinity.

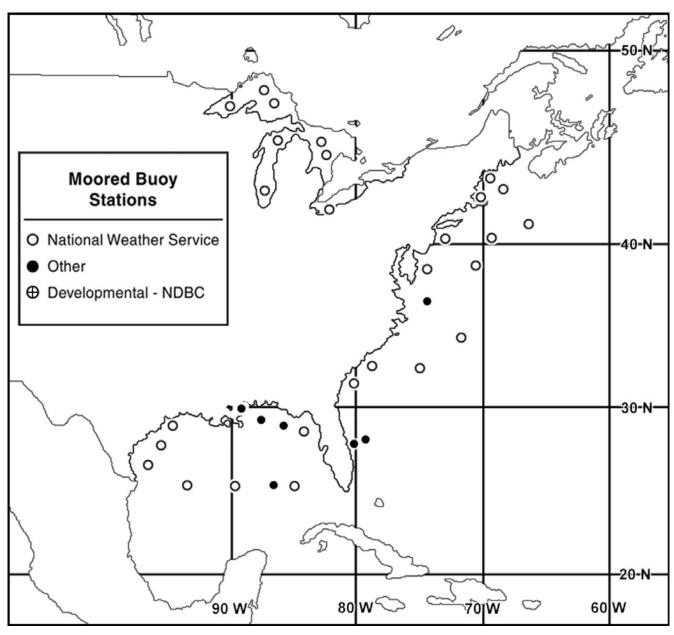


Figure 8-1. NDBC moored buoy locations in the Atlantic Ocean, the Gulf of Mexico, and the Great Lakes

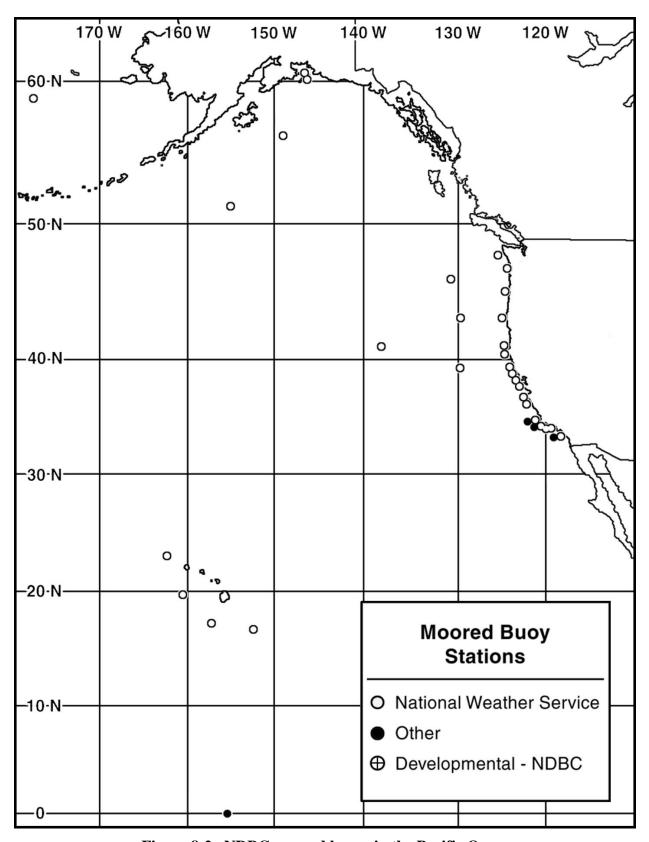


Figure 8-2. NDBC moored buoys in the Pacific Ocean

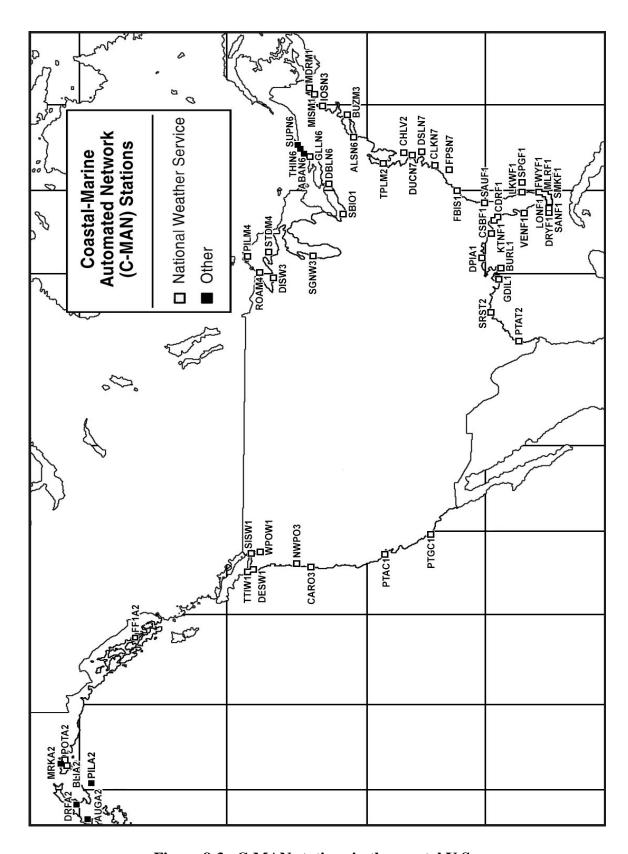


Figure 8-3. C-MAN stations in the coastal U.S.

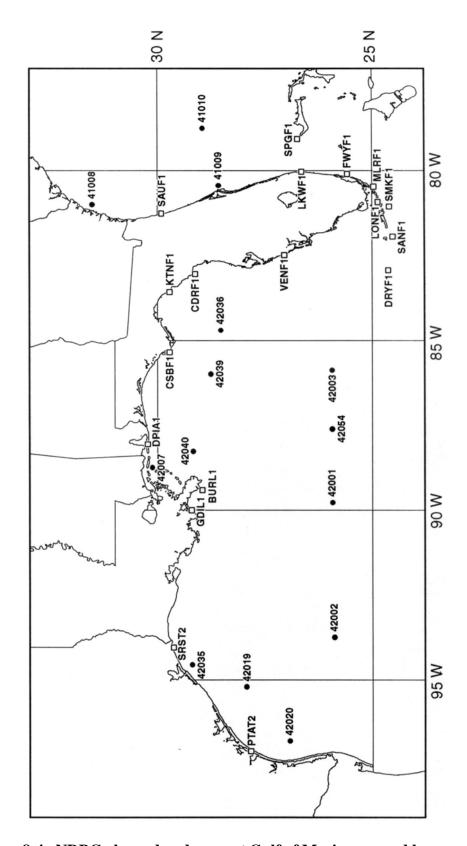


Figure 8-4. NDBC planned and current Gulf of Mexico moored buoy network

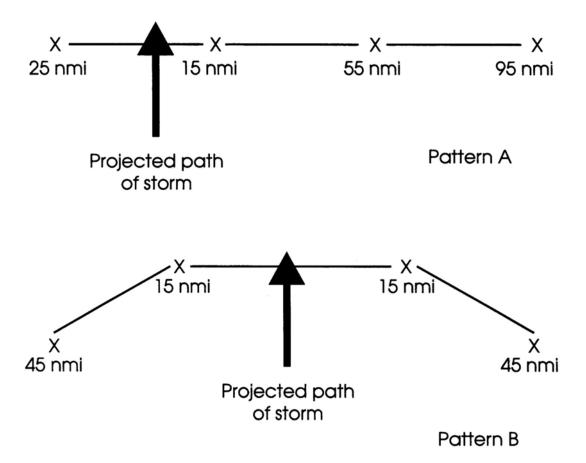


Figure 8-5. Drifting data buoy deployment patterns

FORM	CODE		
FM13IX (SHIP)	$M_i M_i M_j M_j A_1 b_w n_b n_b YYGG i_w 99 L_a L_a L_a Q_c L_o L_o L_o$		
REPORT OF SYNOPTIC SURFACE OBSERVATION FROM A SEA STATION (AUTOMATIC WEATHER STATION)	$i_{r}i_{x}/\!/\!/ /ddff\ 1s_{n}TTT\ (2s_{n}T_{d}T_{d}T_{d})\ 3P_{o}P_{o}P_{o}P_{o}P_{o}\ 4PPPP\ 5appp\ 9GGgg$		
	$22200 \; Qs_sT_wT_wT_w \; 1P_{wa}P_{wa}H_{wa}H_{wa} \\ To \; H_{wa}H_{wa}H_{wa}$		
	333 912ff (oofff)		
	555 11fff 22fff (3GGgg 4dd $f_m f_m$ )		
	$(6G_cG_cg_cg_c\ d_1d_1d_1f_1f_1\ d_6d_6d_6f_6f_6f_6)\ d_2d_2d_2f_2f_2f_2\ d_3d_3d_3f_3f_3\ d_4d_4d_4f_4f_4\ d_5d_5d_5f_5f_5$		
U.S. NATIONAL	CMAN YYGGi <sub>w</sub>		
(C-MAN LAND STATION) MODIFIED FM12-IX SYNOP	$XXXXn_t \ i_R i_x hVV \ Nddff \ (oofff) \ 1s_n TTT \ 2s_n T_d T_d T_d \ 3P_o P_o P_o P_o 4PPPP \\ 5appp \ 6RRRt_R \ 9GGgg$		
	$222 /\!/ os_n T_w T_w T_w 1_{wa} P_{wa} P_{wa} H_{wa} H_{wa} To H_{wa} H_{wa} H_{wa}$		
	333 912ff (oofff)		
	$444 1 P_{av} P_{av} P_{av} /$		
	555 11fff 22fff (3GGgg) ( $4ddf_mf_mf_m$ )		
	$(6G_cG_cg_cg_c\ d_1d_1d_1f_1f_1\ d_6d_6d_6f_6f_6)\ d_2d_2d_2f_2f_2f_2\ d_3d_3d_3f_3f_3\ d_4d_4d_4f_4f_4\ d_5d_5d_5f_5f_5\ (TIDE1111)$		
FM18 BUOY	$ZZYY\;A_1\;b_wn_bn_bN_b\;YYMMJ\;GGggi_w\;Q_c\;L_aL_aL_aL_aL_aL_aL_oL_oL_oL_oL_o\;6Q_1\;Q_t\;O_d\;/$		
REPORT OF A DRIFTING BUOY OBSERVATION	$\frac{111}{Q_d}Q_x \underbrace{O}ddff(\underline{1}_{SN} TTT) [(2_{SN}T_dT_dT_d) \text{ or } (\underline{29} \text{ uuu})] (\underline{3}P_oP_oP_oP_o) (\underline{4}PPPP) (\underline{5}appp)$ $222Q_dQ_x (\underline{O}S_nT_wT_wT_w) (1P_waP_waH_{wa}H_{wa}) (2OP_waP_waP_{wa}) (21H_{wa}H_{wa}H_{wa})$		
	$\frac{232Q_{d}Q_{x}}{2} \left( \frac{Q_{s_{1}}I_{w_{1}}I_{$		
	$\begin{array}{cccc} & & & \\ & 2z_nz_nz_nz_n & 3T_nT_nT_n & 4S_nS_nS_nS_n) \\ (66k_69k_3 & 2z_oz_oz_o & d_od_oc_oc_oc_o \end{array}$		
	$444\ (\underline{1}Q_{p}Q_{2}Q_{Tw}Q_{4})\ (\underline{2}Q_{N}Q_{L}/\!/)\ [(Q_{c}L_{a}L_{a}L_{a}L_{a}L_{a}L_{o}L_{o}L_{o}L_{o}L_{o}$ or (YYMMJ GGgg/)] $(8V_{i}V_{i}V_{i}V_{i})\ (9_{1d}Z_{d}Z_{d}Z_{d}Z_{d})$		

#### **CHAPTER 9**

#### MARINE WEATHER BROADCASTS

- **9.1.** General. The Department of Transportation's United States Coast Guard (USCG) broadcasts forecast products that include information on tropical cyclones issued by the National Hurricane Center and the Central Pacific Hurricane Center. The broadcast of these products supports the U.S. participation in the Global Maritime Distress and Safety System, which provides the communications support to the International Maritime Organization's (IMO) global search and rescue plan.
- 9.2. Global Maritime Distress and Safety System (GMDSS). The goals of GMDSS are to provide more effective and efficient emergency and safety communications, and to disseminate maritime safety information to all ships on the world's oceans regardless of location or atmospheric conditions. These goals are defined in the International Convention for the Safety of Life at Sea (SOLAS) 1974. GMDSS is based upon a combination of satellite and terrestrial radio services and has changed international distress communications from being primarily ship-to-ship based to ship-to-shore (rescue coordination center) based. GMDSS provides for automatic distress alerting and locating, and requires ships to receive broadcasts of maritime safety information which could prevent a distress from happening in the first place. The NWS participates directly in the GMDSS by preparing weather forecasts and warnings for broadcast via two primary GMDSS systems-NAVTEX and Inmarsat-C SafetyNET.
- **9.2.1. NAVTEX**. NAVTEX is an international, automated system for instantly distributing maritime navigational warnings, weather forecasts and warnings, search and rescue notices, and similar information to ships. It has been designated by the IMO as the primary means for transmitting coastal urgent marine safety information to ships worldwide. NAVTEX is broadcast from the 12 USCG stations. Coverage is reasonably continuous along the east, west, and Gulf coasts of the United States, as well as the area around Kodiak, Alaska, Guam, and Puerto Rico. Typical NAVTEX transmissions range from 200-400 nm.
- **9.2.2. SafetyNET**. Satellite systems operated by the International Mobile Satellite Organization (Inmarsat) are an important element of the GMDSS. Inmarsat-C provides ship/shore, shore/ship, and ship/ship store-and-forward data and telex messaging; the capability for sending preformatted messages to a rescue coordination center; and the SafetyNET service. The Inmarsat-C SafetyNET service is a satellite-based worldwide maritime safety information broadcast service of high seas weather warnings, navigational warnings, radionavigation warnings, ice reports and warnings generated by USCG-conducted International Ice Patrol, and other information not provided by NAVTEX.

- **9.3.** Coastal Maritime Safety Broadcasts. In addition to NAVTEX, the USCG and other government agencies broadcast maritime safety information, using a variety of different radio systems to ensure coverage of different ocean areas for which the United States has responsibility and to ensure all ships of every size and nationality can receive this vital safety information.
- **9.3.1. VHF Marine Radio**. The USCG broadcasts nearshore and storm warnings of interest to the mariner on VHF channel 22A (157.1 MHZ) following an initial call on the distress, safety, and calling channel 16 (156.8 MHZ). Broadcasts are made from over 200 sites, covering the coastal areas of the U.S., including the Great Lakes, major inland waterways, Puerto Rico, Alaska, Hawaii, and Guam. All ships in U.S. waters over 20 meters in length are required to monitor VHF channel 16 and must have radios capable of tuning to the VHF simplex channel 22A. Typical coverage is 25 nm offshore.
- **9.3.2. Medium Frequency Radiotelephone (Voice)**. The USCG broadcasts offshore forecasts and storm warnings of interest to mariners on 2670 kHz, after first being announced on the distress, safety, and calling frequency 2182 kHz.
- **9.3.3. NOAA Weather Radio**. The NOAA Weather Radio network continually broadcasts coastal and marine forecasts on frequencies near 162 MHZ. Recorded voice broadcasts are in the process of transitioning to voice synthesis. The network provides near-continuous coverage of the coastal U.S., Great Lakes, Hawaii, Guam, and the populated Alaska coastline. Typical coverage is 25 nm offshore.
- **9.4.** <u>High Seas Broadcasts</u>. NWS high seas weather forecasts and warnings are also available on the following high frequency (HF) broadcasts.
- **9.4.1. HF Radiotelephone (Voice)**. Weather forecasts and warnings for the high seas are broadcast over scheduled HF radiotelephone channels from USCG communications stations using a very distinctive and recognizable computer-synthesized voice. Limited offshore forecasts are also available.
- **9.4.2. HF Radiofacsimile**. The USCG broadcasts NWS high seas weather maps from five communications stations--Boston, MA (NMF); Point Reyes, CA (NMC); New Orleans, LA (NMG), Honolulu, HI (KVM-70) (a DOD station); and Kodiak, AK (NOJ). Limited satellite imagery, sea surface temperature maps, and text forecasts are also available.
- **9.4.3. HF Radiotelex (HF SITOR)**. High seas forecasts in text format, recognized by the GMDSS, are broadcast over scheduled GMDSS HF narrow-band direct printing channels from USCG communications stations. Limited offshore forecasts are also available.
- **9.4.4. WWV, WWVH HF Voice (Time Tick)**. Atlantic high seas warnings are broadcast at 7 and 8 minutes past the hour over WWV (Boulder, CO) on the following HF frequencies: 2.5, 5, 10, 15, and 20 MHZ; Pacific high seas warnings are broadcast at 9 minutes past the hour. Pacific high seas warnings are broadcast from 48-51 minutes past the hour over WWVH (Honolulu, HI) at

- 2.5, 5, 10, and 15 MHZ. These are the National Institute of Standards and Technology (NIST) standard time/frequency broadcasts.
- **9.5.** <u>Additional Information</u>. Further information concerning these broadcasts, including schedules, frequencies, and links to products can be found at the following Internet web pages: www.nws.noaa.gov/om/marine/home.htm and www.navcen.uscg.mil/marcomms/marcomms.htm. In addition, NIMA Publication 117, Radionavigation Aids, contains detailed information on maritime safety information broadcasts within the U.S. and worldwide. This publication is available from the Superintendent of Documents; it can be ordered by calling 1-202-512-1800 or by visiting the Internet site at http://bookstore.gpo.gov.

#### **CHAPTER 10**

#### **PUBLICITY**

- **10.1.** News Media Releases. News media releases, other than warnings and advisories, for the purpose of informing the public of the operational and research activities of the Departments of Commerce, Defense, and Transportation should reflect the joint effort of these agencies by giving due credit to the participation of other agencies.
- **10.2. Distribution.** Copies of these releases should be forwarded to the following agencies:
  - 7 NOAA Office of Public Affairs Herbert C. Hoover Building 14th and Constitution Avenue, N.W. Washington, DC 20230
  - Commander, Naval Meteorology and Oceanography Command 1100 Balch Boulevard Stennis Space Center, MS 39529-5005
  - 7 Hq Air Force Reserve Command (AFRC/PA) Robins AFB, GA 31093
  - 7 The Joint Chiefs of Staff (J3/JRC) Washington, DC 20318-3000
  - 7 Federal Aviation Administration (APA-310)800 Independence Avenue, S.W.Washington, DC 20591
  - 7 Director, NOAA Aircraft Operations CenterP.O. Box 6829MacDill AFB, FL 33608-0829
  - 7 Federal Coordinator for Meteorology Suite 1500, 8455 Colesville Road Silver Spring, MD 20910

# **APPENDIX A**

# LOCAL NATIONAL WEATHER SERVICE (NWS) OFFICE PRODUCTS

- **A.1** Hurricane/Typhoon Local Statements (HLS). WFOs with coastal county responsibilities will issue these unnumbered products which are very specific and designed to inform media, local decision makers, and the public on present and anticipated storm effects in their county warning area (CWA) and adjacent coastal waters. Keep HLSs as succinct as possible.
- **A.1.1 Issuance Criteria.** WFOs with coastal responsibility will issue a HLS when its area of responsibility is affected by a tropical cyclone watch/warning or evacuation orders. Coastal WFOs have the option as to which of their inland counties will be included in a HLS. It is a regional option if inland WFOs issue HLSs. If an Inland Tropical Storm/Hurricane Wind Watch or Warning is issued, it will be issued under the non-precipitation warning product (NPW). Refer to section A.3.
- **A.1.2 Issuance/Valid Times**. When a tropical storm or hurricane is close to the coast, issue HLSs every 2 to 3 hours or more frequently as circumstances warrant. Do not release HLSs immediately before an advisory unless information is coordinated with the appropriate Tropical Cyclone Center and, for watches or warnings, the valid initiation time is specified. HLSs do not need to immediately follow the issuance of a new hurricane advisory. Issuing HLSs midway between advisories maintains a steady flow of information to the media and the public. Whenever a new advisory changes the potential impact on a local area, information needs to be distributed in a fresh HLS as soon as possible. Routine HLSs may cease when the tropical cyclone is no longer a threat to an office's CWA. *HLSs are valid at the time of issuance until a subsequent HLS is issued which is at a minimum every 6 hours*.
- **A.1.3 Content.** HLSs will add localized details to Tropical Cyclone Center's advisory releases and should not conflict with or repeat advisory information not directly applicable to the local office's CWA. Before the first HLS, use public information statements (PNS) to inform the public on routine hurricane preparedness information. The first HLS can also contain standard preparedness messages. Information may be added to the end of the HLS describing where additional storm information can be found in supporting Center's TCP and TCM as well as PNSs and NOWs (Short Term Forecast) issued by the local office.

HLSs should use tropical cyclone position estimates between advisories when appropriate. When tropical cyclones threaten the Samoas (American Samoa and Samoa), the two local offices will coordinate with RSMC Nadi, CPHC, and with each other to determine the best integrated and internally consistent forecast of conditions expected in the area.

The following table defines which products are issued via the normal suite of product headers during tropical cyclone watches/warnings and those products superceded by tropical cyclone watches/warnings and carried in a HLS. Severe thunderstorm warnings can be issued as stand-alone products at the discretion of the WFO. However, their use should be confined to peripheral events, such as outer rainbands, prior to sustained tropical storm or hurricane strength winds. Stand-alone

special marine warnings will only be issued for tornadoes over water during tropical cyclone watch/warning situations. Issue initial inland tropical storm wind or inland hurricane wind watches/warnings as a standalone product; however, subsequent updates may be carried within the body of the HLS.

**HLS Product Table** 

Product	Tropical Cyclone Watch/Warning	
	HLS	Stand-alone
Flash Flood Watch/Warning/Statement		X
Flood Warning		X
Tornado Warning		X
Inland Tropical Storm Wind or Inland Hurricane Wind Watch/Warning		$X^1$
Severe Thunderstorm Warning		$X^2$
Coastal Flood Watch/Warning/Statement	X	
Special Marine Warning		$X^3$
Severe Weather Statement		X
Marine Weather Statement		X
Special Weather Statement	X	
SurfZone Forecast/Surf Forecast	X	
High Surf Advisory/Warning (WFO Honolulu)	X	

<sup>&</sup>lt;sup>1</sup>Issue all initial watches and warnings and cancel the watch/warning as a standalone product; however, updates will be carried within the body of the HLS.

**A.1.4 Format.** Use the standardized format with "headlines by hazard." As appropriate, product header options are "Hurricane Local Statement", "Tropical Storm Local Statement," or "Tropical Depression Local Statement." Prepare each section of the HLS by a content/topic header set off by three dots before and after each header. Prioritize and adjust the order to focus on the greatest threat and the most important information impacting the area.

<sup>&</sup>lt;sup>2</sup>Can be issued as a stand-alone product at discretion of forecast offices prior to the onset of sustained tropical storm or hurricane force winds.

<sup>&</sup>lt;sup>3</sup>For tornadoes over water only, otherwise combine with HLS.

#### A.1.5 Essential contents of Hurricane Local Statements:

#### ...Headline...

Concise lead sentence or headline.

#### ...Areas Affected...

Details of which counties, parishes, or cities are included in the HLS.

# ...Watches/Warnings...

Watches and warnings in effect and counties or parishes to which they apply.

### ...Storm Information...

Present location, movement, and winds and expected time of onset of tropical storm/hurricane/typhoon force winds. Give timing of impacts in ranges or general terms such as "afternoon," "evening," and so on. Use the tropical cyclone forecast/advisory as guidance.

# ...Precautionary/Preparedness Actions...

Short-term precautionary actions and times they should be completed.

This includes any evacuation recommendations contained in the advisory or stated by local authorities. Listing these actions is particularly important once a tropical cyclone watch or warning is announced.

# ...Storm Surge Flood and Storm Tide Impacts...

Storm surge and storm tide (storm surge plus astronomical tide)

information, including times various heights are expected, present heights, and their locations. Storm surge information must agree with Tropical Cyclone Center forecasts as included in the advisories. Include storm tide information because local officials might not have access to tide tables. Reference storm tide forecasts to appropriate datums understood by local authorities. For many portions of the coast, this would be mean sea level although some areas use mean lower low water.

#### ...Wind Impacts...

Present winds and expected time of onset of tropical storm or hurricane force winds. (Use the tropical cyclone forecast/advisory as guidance.)

#### ...Other Impacts...(Substitute appropriate header to reflect most important threat)

Any required statements on potential tornado and flood/flash flood threats, rip currents, beach erosion, high wind warnings inland, etc.

#### ...Probability of Hurricane/Tropical Storm Conditions...

Information on probability of hurricane/typhoon/tropical storm conditions is optional.

### ...Next Update...

Time of next or final statement.

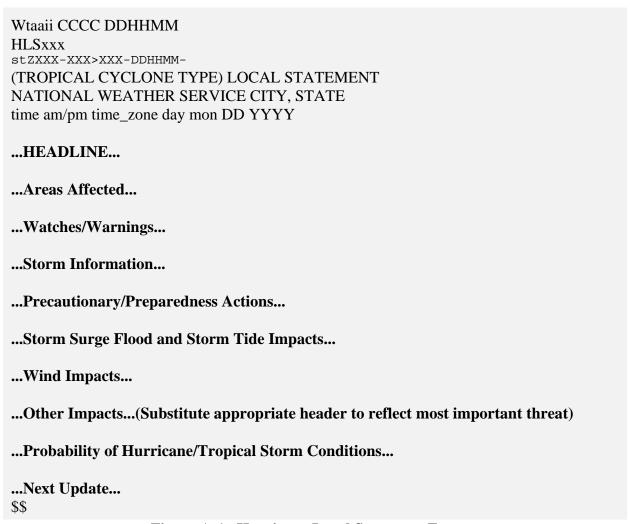


Figure A-1. Hurricane Local Statement Format

**A.1.6 Relationship of HLSs to the NOW.** The NOW is a stand-alone product focused on conditions impacting the office's CWA for the next 0 to 6 hours. It will complement the HLS by providing critical storm information in the first eight lines.

- A.2 Tornado and Flash Flood Warnings (TOR/FFW). Issue warnings when conditions warrant.
- A.3 Inland Tropical Storm/Hurricane Wind Watch or Warning (NPW). When a tropical cyclone is expected to remain at tropical storm or hurricane intensity inland, local NWS forecast offices will issue inland tropical storm or hurricane wind watches and warnings under the non-precipitation weather product (NPW). The NPW will be exclusively used for this product's issuance and cancellation. However, subsequent statements, such as updates, will be placed in the HLS. A headline will be "Inland Tropical Storm Wind Watch (or Warning)" or "Inland Hurricane Wind Watch (or Warning)." Watches should not normally be issued beyond the second period of the forecast or warnings beyond the first period. Use the wind fields from the Tropical Cyclone Forecast/Advisory as guidance. When the effects of the tropical cyclone can be clearly described to the public and not lead to confusion, inland sections of *coastal* counties may be placed under inland tropical storm/hurricane wind watch or warning versus using tropical cyclone watches or warnings. Coordination will occur with all impacted offices and NHC before issuance. The appropriate forecasts and statements will highlight watches and warnings.
- **A.4** <u>Inland Tropical Storm/Hurricane Wind Watch or Warning for Subtropical Storms.</u> WFOs will issue an inland tropical storm wind watch or warning, or inland hurricane wind watch or warning when a subtropical storm is expected to spread tropical storm or hurricane force winds inland.
- **A.5** <u>Post-Tropical Cyclone Reports (PSH)</u>. All WFOs issuing HLSs will prepare post-storm reports. Non-coastal offices issuing inland tropical storm/hurricane wind watches or warnings will also submit reports. At the request from Tropical Cyclone Center(s) through the appropriate regions, other WFOs will prepare post-storm reports. Transmit the reports within 5 days following the transmission of the last HLS or inland tropical storm/hurricane wind watches or warnings addressed to the appropriate Tropical Cyclone Center or National Center and a copy to WSH, W/OS21. Inland offices impacted by a tropical cyclone or its remnants will provide the same information via a Storm Data Report (LSR). Amend reports as needed.
- **A.5.1** Content. Include the following items in the initial report and in any subsequent updated reports:
  - Wind data: Report highest 1-minute sustained surface wind speed (knots), peak gust (knots), and date/times of occurrence in UTC. Specify anemometer height (feet) if other than 33 feet and duration (minutes) if other than a 1-minute sustained average. Report all NWS, DOD, and Federal Aviation Administration official observing sites in a NWS office's CWA including ASOS sites, all NOAA buoy and Coastal Marine Automated Network (C-MAN) stations in the office's CWA, and all other reliable data collected by government sources or other institutions in the office's CWA. These include reports from stations maintained by the U. S. Coast Guard; state, county, and local governments; universities; private companies; and experimental networks. List adjusted speeds corrected for instrument type and speed range if known. Data reports from the public are

optional. However, NWS offices should encourage these data and include them in the PSH when considered reliable.

- <u>Pressure data</u>: Report lowest sea level pressure (millibars), and date/time of occurrence (UTC). Report data from all sources given in Section a.
- <u>Storm total rainfall</u>: Report amount (inches) and duration (dates). In addition, list maximum 1-, 6-, 12-, and 24-hour amounts (inches) identifying date/time (UTC) of occurrence. Report data from all sources given in Section a.
- <u>Maximum storm tide heights</u>: Reference storm tide to appropriate datums understood by local authorities. For many portions of the coast, this would be National Geodetic Vertical Datum although some areas use mean lower low water. Report storm tide in feet above the datum, and storm surge in feet above the normal, predicted (astronomical) tide level). Identify location and date/time (UTC) of occurrence where possible.
- Extent of beach erosion: As appropriate.
- <u>Flooding and/or flash flooding in CWA</u>: Report to include date/times (UTC) and locations of occurrence.
- <u>Tornadoes in CWA</u>: Report (times and locations).
- <u>Storm effects</u>: Such as deaths, injuries, dollar damages, number of people evacuated, etc., within an office's CWA.

**A.6** <u>Information for Service Assessments</u>. WFOs will forward a copy of media reports, especially newspaper clippings (online and printed) representative of the event and its impacts. Send reports to the appropriate RH and TPC within 7 days following the issuance of the last product concerning the storm. Reports do not have to include all interviews or radio or television spots concerning the landfall event in each local office's CWA.

**A.7** <u>Local Storm Reports (LSR)</u>. WFOs will prepare these reports in accordance with LSR instructions.

**A.8** <u>Correction Procedures.</u> Tropical cyclone centers and WFOs should correct products using the following format:

WTNT KNHC 161441 CCA TCDAT1

TROPICAL STORM ARTHUR DISCUSSION NUMBER 8...CORRECTED NWS TPC/NATIONAL HURRICANE CENTER MIAMI FL 11 AM EDT TUE JULY 16 2002

CORRECTED FOR (GIVE REASON)

TEXT FOLLOWS....

CCA - If a second correction is necessary, the "A" becomes a "B" (CCB). "CORRECTED FOR" is optional but encouraged.

# A.9 Product Examples.

#### **EXAMPLE: HURRICANE LOCAL STATEMENT**

WTUS84 KBRO 141603 HLSBRO TXZ251-254>257-141900-HURRICANE LOCAL STATEMENT NATIONAL WEATHER SERVICE BROWNSVILLE TX 1100 AM CDT MON AUG 14 2000

...DEPRESSION STRENGTHENS TO TROPICAL STORM BERYL...
...HURRICANE WARNINGS ARE POSTED FOR THE LOWER TEXAS COAST...

THIS STATEMENT DETAILS SPECIFIC PREPAREDNESS AND SAFETY ACTIONS TO BE TAKEN IN THE DEEP SOUTH TEXAS COUNTIES OF CAMERON...WILLACY...AND KENEDY.

#### ...FLOOD INFORMATION...

BERYL HAS THE POTENTIAL OF PRODUCING TORRENTIAL RAINFALL THAT COULD CAUSE FLOODING ACROSS DEEP SOUTH TEXAS AS IT MOVES INLAND BECAUSE OF IT'S VERY SLOW SPEED. IT IS FORECAST TO MOVE AT ONLY 5 MPH. AT THIS TIME...ABOUT 5 TO 10 INCHES OF RAINFALL IS EXPECTED. HOWEVER... RAINFALL AMOUNTS COULD BE EVEN HIGHER. A FLASH FLOOD WATCH WILL LIKELY BE ISSUED THIS AFTERNOON TO BE IN EFFECT TONIGHT AND TUESDAY FOR ALL OF DEEP SOUTH TEXAS.

REMEMBER THAT IN THE PAST 30 YEARS INLAND FLOODING FROM TROPICAL CYCLONES HAVE KILLED MORE PEOPLE EACH YEAR THAN ANY OTHER TROPICAL WEATHER PHENOMENA. PLEASE...IF YOU ENCOUNTER A FLOODED ROADWAY...TURN AROUND AND FIND AN ALTERNATE ROUTE.

# ...STORM SURGE...

HURRICANE TIDES OF 1 TO 3 FEET ABOVE NORMAL WILL FLOOD BEACHES AND LOW LYING AREAS OF SOUTH PADRE ISLAND BEGINNING EARLY TUESDAY MORNING.

A STORM SURGE OF 2 TO 5 FEET CAN BE EXPECTED NEAR AND TO THE NORTH OF WHERE THE HURRICANE MAKES LANDFALL. PERSONS LIVING IN TRAILERS OR MOBILE HOMES IN WILLACY...CAMERON...AND KENEDY COUNTIES SHOULD CONSIDER LOCKING UP THEIR HOMES...TURNING OFF UTILITIES AND LEAVING FOR INLAND AREAS UNTIL THE STORM HAS PASSED IF LOCAL OFFICIALS CALL FOR EVACUATION.

ABOVE NORMAL TIDES AND HIGH SURF WILL CAUSE CONSIDERABLE BEACH EROSION. STRONG RIP CURRENTS ARE EXPECTED...AND GOING INTO THE GULF WATERS NOW COULD RESULT IN DROWNING OR BEING SWEPT INTO THE OPEN WATERS. SMALL CRAFT SHOULD BE IN DRY STORAGE...AND SHRIMPING AND OTHER COMMERCIAL VESSELS SHOULD BE IN TRADITIONAL SAFE HARBORS. CRAFT LEFT IN THE WATER...ESPECIALLY THE SHRIMP BASIN WHICH IS EXPOSED TO STRONG WINDS...SHOULD BE WELL SECURED TO MINIMIZE DAMAGE FROM ROLLING FORCES CAUSED BY HIGH WINDS AND WAVES. WITH THE EXPECTATION OF HIGH WINDS BY TUESDAY...ATTEMPTS TO SECURE BOATS AND GENERAL PREPAREDNESS SHOULD BEGIN NOW.

### ...WIND INFORMATION...

AT 1000 AM THE WINDS WERE 50 MPH WITH HIGHER GUSTS. WINDS ARE EXPECTED TO INCREASE STEADILY TONIGHT ALONG THE LOWER TEXAS COAST...AND COULD REACH HURRICANE FORCE ON TUESDAY IF BERYL CONTINUES TO STRENGTHEN. IF THE EYE OF A HURRICANE PASSES OVER THE AREA...WINDS WILL DROP SUDDENLY...POSSIBLY TO NEAR CALM...AND SKIES WILL CLEAR. DO NOT MISTAKE THIS FOR THE END OF THE STORM. THE WINDS WILL RETURN SUDDENLY...AND JUST AS STRONG...WITHIN MINUTES TO UP TO AN HOUR FROM THE OPPOSITE DIRECTION.

#### ...TORNADOES...

TORNADOES ARE ALWAYS POSSIBLE WITH THE ADVANCE OF HURRICANE GENERATED WINDS AND THUNDERSTORMS AND RESIDENTS SHOULD BE ALERT TO THIS POSSIBILITY.

THE NEXT STATEMENT IS SCHEDULED FOR 1 PM CDT...BUT MAY BE RELEASED SOONER IF NEEDED.

STAY TUNED TO NOAA WEATHER RADIO OR LOCAL NEWS SOURCES FOR THE LATEST UPDATES ON BERYL.

(ATTENTION BROADCASTERS...THIS STATEMENT IS LONG AND YOUR LISTENERS MAY MISS IMPORTANT DETAILS IF IT IS ALWAYS READ IN IT'S ENTIRETY. PLEASE READ EXCERPTS AT FREQUENT INTERVALS THROUGH THE HOUR.)

# **EXAMPLE: SHORT TERM FORECAST (NOWCAST)**

FPUS71 KMOB 192130 NOWMOB SHORT TERM FORECAST NATIONAL WEATHER SERVICE MOBILE AL 430 PM CDT SAT AUG 19 1995

ALZ051>064-MSZ067-075-076-078-079-192330-

#### .NOW...

...HURRICANE GARY WILL MOVE ACROSS BALDWIN AND MOBILE COUNTIES BY 530 PM... SUSTAINED WINDS ABOVE 80 MPH WITH HIGHER GUSTS AND TORRENTIAL RAINFALL CAN BE EXPECTED AS THE RAIN BAND MOVES ACROSS. THE RAIN BAND SHOULD WEAKEN SLIGHTLY AS IT MOVES ACROSS CLARKE...WASHINGTON...AND GEORGE COUNTIES BY 6 PM. BUT PEOPLE IN THESE COUNTIES SHOULD EXPECT WIND GUSTS TO NEAR HURRICANE FORCE AND EXTREMELY HEAVY RAINFALL.

SCATTERED AREAS OF MODERATE TO HEAVY RAINFALL WILL CONTINUE ACROSS SOUTHERN ALABAMA AND MISSISSIPPI THROUGH 6 PM. BANDS OF STRONG STORMS WILL MOVE NORTHWESTWARD ACROSS THE AREA. EAST WINDS OF 30-40 MPH AND HEAVY RAIN WILL PERSIST WITH STRONGER WINDS AND HEAVIER RAINFALL NEAR THE RAIN BANDS. TEMPERATURES ACROSS THE REGION WILL REMAIN IN THE 70S.

#### **EXAMPLE: INLAND HURRICANE WIND WARNING**

WWUS45 KHGX 101030 NPWHOU

URGENT - WEATHER MESSAGE NATIONAL WEATHER SERVICE HOUSTON-GALVESTON TX 600 AM CDT FRI SEP 10 1995

...AN INLAND HURRICANE WIND WARNING IN EFFECT FOR SOUTHEAST TEXAS...

HURRICANE FRED...LOCATED 60 MILES SOUTHEAST OF GALVESTON TX AT 6 AM CDT...IS MOVING TO THE NORTH NORTHWEST AT 10 MPH AND IS EXPECTED TO MAKE LANDFALL AROUND NOON CDT ON THE UPPER TEXAS COAST. FRED IS THEN FORECAST TO CONTINUE ON A NORTH NORTHWEST COURSE MOVING ACROSS HOUSTON AND REACHING THE SAN JACINTO NATIONAL FOREST BY LATE AFTERNOON. SUSTAINED WINDS OF 100 MPH WITH GUSTS TO 120 MPH SHOULD BEGIN SWEEPING ACROSS THE UPPER TEXAS COAST BY LATE MORNING.

TXZ177>179-197>199-210>212-102200-WALKER-SAN JACINTO-POLK-WASHINGTON-GRIMES-MONTGOMERY-COLORADO-AUSTIN-WALLER-

...INLAND HURRICANE WIND WARNING...

WINDS ARE EXPECTED TO RAPIDLY INCREASE TO 50 TO 60 MPH BY 12 NOON AND 80 MPH WITH GUSTS TO 100 MPH BY MID AFTERNOON. 75 MPH WINDS WITH HIGHER GUSTS ARE LIKELY AS FAR INLAND AS HUNTSVILLE...NAVASOTA...AND LAKE LIVINGSTON BY LATE AFTERNOON.

BE PREPARED FOR NUMEROUS DOWNED TREES AND WIRES. DO NOT CROSS DOWNED WIRES...WHICH MAY STILL BE LIVE.
\$\$

TXZ226-227-235-213-200-102200-WHARTON-FORT BEND-JACKSON-HARRIS-LIBERTY-

...INLAND HURRICANE WIND WARNING... WINDS FROM WHARTON TO HOUSTON AND LIBERTY ARE EXPECTED TO INCREASE TO 50 TO 60 MPH THIS MORNING AND 90 MPH WITH GUSTS TO NEAR 110 MPH BY MIDDAY...DECREASING TO 50 TO 60 MPH LATE THIS AFTERNOON.

FLYING DEBRIS WILL POSE A MAJOR THREAT TO ALL STRUCTURES IN THE WARNED AREA...ESPECIALLY GLASS FROM HIGH-RISE BUILDINGS IN DOWNTOWN HOUSTON. PEOPLE LIVING IN MOBILE HOMES AND THOSE CONCERNED ABOUT THE ABILITY OF THEIR HOMES TO WITHSTAND HURRICANE WINDS SHOULD MOVE TO A STRONG BUILDING OR SHELTER IMMEDIATELY. BE PREPARED FOR NUMEROUS DOWNED TREES AND WIRES. TAKE SHELTER IN SMALL INTERIOR ROOMS OR REINFORCED STRUCTURES. \$\$

# APPENDIX B

# DEFINING POINTS FOR TROPICAL CYCLONE WATCHES/WARNINGS

La Pesca, MX	23.76EN 97.78EW	St. Marks, FL	30.11EN 84.21EW
Rio San Fernando, MX	25.00EN 97.60EW	Aucilla River, FL	30.05EN 83.92EW
<b>Brownsville, TX</b>		Steinhatchee River, FL	29.70EN 83.40EW
Brownsville, TX	25.95EN 97.16EW	Suwanee River, FL	29.30EN 83.17EW
Port Mansfield, TX	26.59EN 97.29EW	Tampa Bay, FL	
Baffin Bay, TX	27.29EN 97.37EW	Suwanee River, FL	29.30EN 83.17EW
Corpus Christi, TX	_,,_,_,	Yankeetown, FL	29.03EN 82.74EW
Baffin Bay, TX	27.29EN 97.37EW	Bayport, FL	28.54EN 82.65EW
Corpus Christi, TX	27.67EN 97.19EW	Anclote Key, FL	28.18EN 82.85EW
Port Aransas, TX	27.83EN 97.08EW	Tarpon Springs, FL	28.15EN 82.77EW
Port O'Connor, TX	28.40EN 96.39EW	Anna Maria Island, FL	27.53EN 82.75EW
Houston, TX		Longboat Key, FL	27.39EN 82.64EW
Port O'Connor, TX	28.40EN 96.39EW	Englewood, FL	26.94EN 82.38EW
Matagorda, TX	28.63EN 95.93EW	Boca Grande, FL	26.72EN 82.27EW
Sargent, TX	28.75EN 95.60EW	Bonita Beach, FL	26.33EN 81.85EW
Freeport, TX	28.93EN 95.33EW	Miami, FL (Gulf)	
San Luis Pass, TX	29.08EN 95.13EW	Bonita Beach, FL	26.33EN 81.85EW
High Island, TX	29.57EN 94.39EW	Chokoloskee, FL	25.80EN 81.36EW
Lake Charles, LA		East Cape Sable, FL	25.15EN 81.08EW
High Island, TX	29.57EN 94.39EW	Flamingo, FL	25.14EN 80.93EW
Sabine Pass, TX	29.71EN 93.85EW	Key West, FL (Gulf)	
Cameron, LA	29.80EN 93.30EW	Flamingo, FL	25.14EN 80.93EW
Intracoastal City, LA	29.62EN 92.04EW	Dry Tortugas, FL	24.66EN 82.86EW
Morgan City, LA	29.49EN 91.29EW	Key West, FL	24.55EN 81.81EW
New Orleans, LA		Seven Mile Bridge, FL	24.70EN 81.15EW
Morgan City, LA	29.49EN 91.29EW	Craig Key, FL	24.83EN 80.77EW
Grand Isle, LA	29.25EN 89.96EW	Key Largo, FL	25.09EN 80.44EW
Mouth of Mississippi		Ocean Reef, FL	25.32EN 80.26EW
River, LA	29.12EN 89.11EW	Miami, FL (Atlantic)	
Mouth of Pearl		Ocean Reef, FL	25.32EN 80.26EW
River, LA	30.15EN 89.60EW	Florida City, FL	25.45EN 80.33EW
Pascagoula, MS	30.37EN 88.55EW	Golden Beach, FL	25.97EN 80.12EW
Mobile, AL		Hallandale Beach, FL	25.99EN 80.13EW
Pascagoula, MS	30.37EN 88.55EW	Deerfield Beach, FL	26.32EN 80.10EW
MS/AL Border	30.40EN 88.40EW	Boca Raton, FL	26.36EN 80.07EW
AL/FL Border	30.28EN 87.50EW	Jupiter Inlet, FL	26.95EN 80.07EW
Fort Walton Beach, FL	30.41EN 86.62EW	Melbourne, FL	
Destin, FL	30.39EN 86.50EW	Jupiter Inlet, FL	26.95EN 80.07EW
Tallahassee, FL		Stuart, FL	27.21EN 80.18EW
Destin, FL	30.39EN 86.50EW	Fort Pierce, FL	27.46EN 80.30EW
Panama City, FL	30.12EN 85.70EW	Vero Beach, FL	27.66EN 80.37EW
Indian Pass, FL	29.68EN 85.27EW	Sebastian Inlet, FL	27.84EN 80.43EW
Apalachicola, FL	29.73EN 84.99EW	Cocoa Beach, FL	28.32EN 80.61EW
Ochlockonee River, FL	29.95EN 84.40EW	Titusville, FL	28.64EN 80.63EW

New Smyrna Beach, FL	29.03EN 80.89EW	Tidal Potomac,	
Flagler Beach, FL	29.47EN 81.13EW	Key Bridge, MD	38.89EN 77.07EW
Jacksonville, FL	25.1721 01.132 1	Chesapeake Bay,	30.07211 77.07211
Flagler Beach, FL	29.47EN 81.13EW	Drum Point, MD	39.33EN 76.42EW
St. Augustine, FL	29.89EN 81.31EW	Chesapeake Bay,	0,100=1, 701.1=1,
Fernandina Beach, FL	30.66EN 81.45EW	North Beach, MD	38.70EN 76.53EW
Altamaha Sound, GA	31.30EN 81.29EW	Chesapeake Bay,	70.002
Charleston, SC		Sandy Point, MD	39.02EN 76.40EW
Altamaha Sound, GA	31.30EN 81.29EW	Chesapeake Bay,	
Savannah River, GA	32.04EN 80.86EW	Pooles Island, MD	39.29EN 76.27EW
Edisto Beach, SC	32.40EN 80.33EW	Mt. Holly, NJ	
South Santee River, SC	33.12EN 79.27EW	Cape Henlopen, DE	38.80EN 75.09EW
Wilmington, NC		Cape May, NJ	38.93EN 74.90EW
South Santee River, SC	33.12EN 79.27EW	Great Egg Inlet, NJ	39.29EN 74.54EW
Murrells Inlet, SC	33.56EN 79.00EW	Little Egg Inlet, NJ	39.49EN 74.31EW
Little River Inlet, SC	33.85EN 78.55EW	Manasquan Inlet, NJ	40.10EN 74.03EW
Cape Fear, NC	33.87EN 77.94EW	Delaware Bay north/sout	
Surf City, NC	34.44EN 77.50EW	Slaughter Beach, DE to	38.91EN 75.30EW
Morehead City, NC		East Point, NJ	39.19EN 75.02EW
Surf City, NC	34.44EN 77.50EW	Sandy Hook, NJ	40.46EN 74.00EW
New River Inlet, NC	34.32EN 77.34EW	New York City, NY	
Bogue Inlet, NC	34.39EN 77.11EW	Sandy Hook, NJ	40.46EN 74.00EW
Cape Lookout, NC	34.58EN 76.55EW	Fire Island Inlet, LI, NY	40.63EN 73.30EW
Ocracoke Inlet, NC	35.06EN 76.00EW	Moriches Inlet, LI, NY	40.77EN 72.75EW
Cape Hatteras, NC	35.22EN 75.52EW	Montauk Point, LI, NY	41.07EN 71.86EW
Organ Inlat NC	35.76EN 75.50EW	Port Jefferson Harbor,	
Oregon Inlet, NC	33.70EN 73.30EW	ron jenerson maroor,	
(The inclusion of Pamlic		LI, NY	40.95EN 73.08EW
•	o and Albemarle		40.95EN 73.08EW 41.30EN 72.91EW
(The inclusion of Pamlic	o and Albemarle	LI, NY	
(The inclusion of Pamlic Sounds should be on a ca	o and Albemarle	LI, NY New Haven, CT	41.30EN 72.91EW
(The inclusion of Pamlic Sounds should be on a ca Currituck Beach	o and Albemarle ase-by-case basis).	LI, NY New Haven, CT Watch Hill, RI	41.30EN 72.91EW
(The inclusion of Pamlic Sounds should be on a can Currituck Beach Light, NC Wakefield, VA Currituck Beach	o and Albemarle ase-by-case basis).	LI, NY New Haven, CT Watch Hill, RI <b>Boston, MA</b>	41.30EN 72.91EW 41.31EN 71.86EW 41.31EN 71.86EW 41.35EN 71.49EW
(The inclusion of Pamlic Sounds should be on a can Currituck Beach Light, NC Wakefield, VA Currituck Beach Light, NC	o and Albemarle ase-by-case basis).	LI, NY New Haven, CT Watch Hill, RI <u>Boston, MA</u> Watch Hill, RI	41.30EN 72.91EW 41.31EN 71.86EW 41.31EN 71.86EW 41.35EN 71.49EW 41.45EN 71.20EW
(The inclusion of Pamlic Sounds should be on a can Currituck Beach Light, NC Wakefield, VA Currituck Beach	o and Albemarle ase-by-case basis).  36.38EN 75.83EW	LI, NY New Haven, CT Watch Hill, RI Boston, MA Watch Hill, RI Point Judith, RI Westport, MA Woods Hole, MA	41.30EN 72.91EW 41.31EN 71.86EW 41.31EN 71.86EW 41.35EN 71.49EW 41.45EN 71.20EW 41.52EN 70.69EW
(The inclusion of Pamlic Sounds should be on a can Currituck Beach Light, NC Wakefield, VA Currituck Beach Light, NC	o and Albemarle ase-by-case basis). 36.38EN 75.83EW 36.38EN 75.83EW 36.55EN 75.87EW 37.11EN 75.90EW	LI, NY New Haven, CT Watch Hill, RI  Boston, MA Watch Hill, RI Point Judith, RI Westport, MA Woods Hole, MA Chatham, MA	41.30EN 72.91EW 41.31EN 71.86EW 41.31EN 71.86EW 41.35EN 71.49EW 41.45EN 71.20EW 41.52EN 70.69EW 41.66EN 69.95EW
(The inclusion of Pamlic Sounds should be on a care Currituck Beach Light, NC Wakefield, VA Currituck Beach Light, NC NC/VA State Line	o and Albemarle ase-by-case basis). 36.38EN 75.83EW 36.38EN 75.83EW 36.55EN 75.87EW	LI, NY New Haven, CT Watch Hill, RI  Boston, MA Watch Hill, RI Point Judith, RI Westport, MA Woods Hole, MA Chatham, MA Plymouth, MA	41.30EN 72.91EW 41.31EN 71.86EW 41.31EN 71.86EW 41.35EN 71.49EW 41.45EN 71.20EW 41.52EN 70.69EW 41.66EN 69.95EW 41.98EN 70.65EW
(The inclusion of Pamlic Sounds should be on a calcurrituck Beach Light, NC  Wakefield, VA  Currituck Beach Light, NC  NC/VA State Line Cape Charles Light, VA	o and Albemarle ase-by-case basis). 36.38EN 75.83EW 36.38EN 75.83EW 36.55EN 75.87EW 37.11EN 75.90EW	LI, NY New Haven, CT Watch Hill, RI  Boston, MA Watch Hill, RI Point Judith, RI Westport, MA Woods Hole, MA Chatham, MA Plymouth, MA Gloucester, MA	41.30EN 72.91EW 41.31EN 71.86EW 41.31EN 71.86EW 41.35EN 71.49EW 41.45EN 71.20EW 41.52EN 70.69EW 41.66EN 69.95EW
(The inclusion of Pamlic Sounds should be on a car Currituck Beach Light, NC  Wakefield, VA  Currituck Beach Light, NC  NC/VA State Line Cape Charles Light, VA  Parramore Island, VA  Chincoteague, VA  Chesapeake Bay, New P	o and Albemarle ase-by-case basis). 36.38EN 75.83EW 36.38EN 75.83EW 36.55EN 75.87EW 37.11EN 75.90EW 37.53EN 75.63EW 37.93EN 75.32EW oint	LI, NY New Haven, CT Watch Hill, RI  Boston, MA Watch Hill, RI Point Judith, RI Westport, MA Woods Hole, MA Chatham, MA Plymouth, MA Gloucester, MA Merrimack River, MA	41.30EN 72.91EW 41.31EN 71.86EW 41.31EN 71.86EW 41.35EN 71.49EW 41.45EN 71.20EW 41.52EN 70.69EW 41.66EN 69.95EW 41.98EN 70.65EW
(The inclusion of Pamlic Sounds should be on a car Currituck Beach Light, NC  Wakefield, VA  Currituck Beach Light, NC  NC/VA State Line Cape Charles Light, VA  Parramore Island, VA  Chincoteague, VA  Chesapeake Bay, New Po	o and Albemarle ase-by-case basis). 36.38EN 75.83EW 36.38EN 75.83EW 36.55EN 75.87EW 37.11EN 75.90EW 37.53EN 75.63EW 37.93EN 75.32EW	LI, NY New Haven, CT Watch Hill, RI  Boston, MA  Watch Hill, RI Point Judith, RI Westport, MA Woods Hole, MA Chatham, MA Plymouth, MA Gloucester, MA Merrimack River, MA Portland, ME	41.30EN 72.91EW 41.31EN 71.86EW 41.31EN 71.86EW 41.35EN 71.49EW 41.45EN 71.20EW 41.52EN 70.69EW 41.66EN 69.95EW 41.98EN 70.65EW 42.57EN 70.66EW 42.84EN 70.82EW
(The inclusion of Pamlic Sounds should be on a car Currituck Beach Light, NC  Wakefield, VA  Currituck Beach Light, NC  NC/VA State Line Cape Charles Light, VA  Parramore Island, VA  Chincoteague, VA  Chesapeake Bay, New Pone Comfort, VA  Chesapeake Bay,	o and Albemarle ase-by-case basis). 36.38EN 75.83EW 36.38EN 75.83EW 36.55EN 75.87EW 37.11EN 75.90EW 37.53EN 75.63EW 37.93EN 75.32EW oint 37.30EN 76.28EW	LI, NY New Haven, CT Watch Hill, RI  Boston, MA Watch Hill, RI Point Judith, RI Westport, MA Woods Hole, MA Chatham, MA Plymouth, MA Gloucester, MA Merrimack River, MA Portland, ME Merrimack River, MA	41.30EN 72.91EW 41.31EN 71.86EW 41.31EN 71.86EW 41.35EN 71.49EW 41.45EN 71.20EW 41.52EN 70.69EW 41.66EN 69.95EW 41.98EN 70.65EW 42.57EN 70.66EW 42.84EN 70.82EW
(The inclusion of Pamlic Sounds should be on a car Currituck Beach Light, NC  Wakefield, VA  Currituck Beach Light, NC  NC/VA State Line Cape Charles Light, VA Parramore Island, VA Chincoteague, VA Chesapeake Bay, New Po	o and Albemarle ase-by-case basis). 36.38EN 75.83EW 36.38EN 75.83EW 36.55EN 75.87EW 37.11EN 75.90EW 37.53EN 75.63EW 37.93EN 75.32EW oint	LI, NY New Haven, CT Watch Hill, RI  Boston, MA Watch Hill, RI Point Judith, RI Westport, MA Woods Hole, MA Chatham, MA Plymouth, MA Gloucester, MA Merrimack River, MA Portland, ME Merrimack River, MA Portsmouth, NH	41.30EN 72.91EW 41.31EN 71.86EW 41.31EN 71.86EW 41.35EN 71.49EW 41.45EN 71.20EW 41.52EN 70.69EW 41.66EN 69.95EW 41.98EN 70.65EW 42.57EN 70.66EW 42.84EN 70.82EW 43.06EN 70.70EW
(The inclusion of Pamlic Sounds should be on a car Currituck Beach Light, NC  Wakefield, VA  Currituck Beach Light, NC  NC/VA State Line Cape Charles Light, VA Parramore Island, VA Chincoteague, VA Chesapeake Bay, New P Comfort, VA Chesapeake Bay, Windmill Point,VA Chesapeake Bay,	o and Albemarle ase-by-case basis). 36.38EN 75.83EW 36.38EN 75.83EW 36.55EN 75.87EW 37.11EN 75.90EW 37.53EN 75.63EW 37.93EN 75.32EW oint 37.30EN 76.28EW	LI, NY New Haven, CT Watch Hill, RI  Boston, MA Watch Hill, RI Point Judith, RI Westport, MA Woods Hole, MA Chatham, MA Plymouth, MA Gloucester, MA Merrimack River, MA Portland, ME Merrimack River, MA Portsmouth, NH Portland, ME	41.30EN 72.91EW 41.31EN 71.86EW 41.31EN 71.86EW 41.35EN 71.49EW 41.45EN 71.20EW 41.52EN 70.69EW 41.66EN 69.95EW 41.98EN 70.65EW 42.57EN 70.66EW 42.84EN 70.82EW 43.06EN 70.70EW 43.64EN 70.20EW
(The inclusion of Pamlic Sounds should be on a car Currituck Beach Light, NC  Wakefield, VA  Currituck Beach Light, NC  NC/VA State Line Cape Charles Light, VA Parramore Island, VA Chincoteague, VA Chesapeake Bay, New Po	o and Albemarle ase-by-case basis). 36.38EN 75.83EW 36.38EN 75.83EW 36.55EN 75.87EW 37.11EN 75.90EW 37.53EN 75.63EW 37.93EN 75.32EW oint 37.30EN 76.28EW	LI, NY New Haven, CT Watch Hill, RI Boston, MA Watch Hill, RI Point Judith, RI Westport, MA Woods Hole, MA Chatham, MA Plymouth, MA Gloucester, MA Merrimack River, MA Portland, ME Merrimack River, MA Portland, ME Rockland, ME	41.30EN 72.91EW 41.31EN 71.86EW 41.31EN 71.86EW 41.35EN 71.49EW 41.45EN 71.20EW 41.52EN 70.69EW 41.66EN 69.95EW 41.98EN 70.65EW 42.57EN 70.66EW 42.84EN 70.82EW 43.06EN 70.70EW 43.64EN 70.20EW 44.10EN 69.10EW
(The inclusion of Pamlic Sounds should be on a car Currituck Beach Light, NC  Wakefield, VA  Currituck Beach Light, NC  NC/VA State Line Cape Charles Light, VA  Parramore Island, VA  Chincoteague, VA  Chesapeake Bay, New Poncomfort, VA  Chesapeake Bay,  Windmill Point, VA  Chesapeake Bay,  Smith Point, VA  Sterling, VA	o and Albemarle ase-by-case basis). 36.38EN 75.83EW 36.38EN 75.83EW 36.55EN 75.87EW 37.11EN 75.90EW 37.53EN 75.63EW 37.93EN 75.32EW oint 37.30EN 76.28EW 37.61EN 76.28EW	LI, NY New Haven, CT Watch Hill, RI  Boston, MA  Watch Hill, RI Point Judith, RI Westport, MA Woods Hole, MA Chatham, MA Plymouth, MA Gloucester, MA Merrimack River, MA Portland, ME Merrimack River, MA Portsmouth, NH Portland, ME Rockland, ME Stonington, ME	41.30EN 72.91EW 41.31EN 71.86EW 41.31EN 71.86EW 41.35EN 71.49EW 41.45EN 71.20EW 41.52EN 70.69EW 41.66EN 69.95EW 41.98EN 70.65EW 42.57EN 70.66EW 42.84EN 70.82EW 43.06EN 70.70EW 43.64EN 70.20EW
(The inclusion of Pamlic Sounds should be on a car Currituck Beach Light, NC  Wakefield, VA  Currituck Beach Light, NC  NC/VA State Line Cape Charles Light, VA Parramore Island, VA Chincoteague, VA Chesapeake Bay, New Poncomfort, VA Chesapeake Bay, Windmill Point, VA Chesapeake Bay, Smith Point, VA  Sterling, VA Chesapeake Bay, Chesapeake Bay, Chesapeake Bay, Chesapeake Bay, Chesapeake Bay,	o and Albemarle ase-by-case basis).  36.38EN 75.83EW  36.38EN 75.83EW  36.55EN 75.87EW  37.11EN 75.90EW  37.53EN 75.63EW  37.93EN 75.32EW  oint  37.30EN 76.28EW  37.61EN 76.28EW  37.89EN 76.24EW	LI, NY New Haven, CT Watch Hill, RI  Boston, MA Watch Hill, RI Point Judith, RI Westport, MA Woods Hole, MA Chatham, MA Plymouth, MA Gloucester, MA Merrimack River, MA Portland, ME Merrimack River, MA Portsmouth, NH Portland, ME Rockland, ME Stonington, ME Caribou, ME	41.30EN 72.91EW 41.31EN 71.86EW 41.31EN 71.86EW 41.35EN 71.49EW 41.45EN 71.20EW 41.52EN 70.69EW 41.66EN 69.95EW 41.98EN 70.65EW 42.57EN 70.66EW 42.84EN 70.82EW 43.06EN 70.70EW 43.64EN 70.20EW 44.10EN 69.10EW 44.16EN 68.67EW
(The inclusion of Pamlic Sounds should be on a car Currituck Beach Light, NC  Wakefield, VA  Currituck Beach Light, NC  NC/VA State Line Cape Charles Light, VA Parramore Island, VA Chincoteague, VA Chesapeake Bay, New Pocomfort, VA Chesapeake Bay, Windmill Point, VA Chesapeake Bay, Smith Point, VA  Sterling, VA Chesapeake Bay, Smith Point, VA	o and Albemarle ase-by-case basis). 36.38EN 75.83EW 36.38EN 75.83EW 36.55EN 75.87EW 37.11EN 75.90EW 37.53EN 75.63EW 37.93EN 75.32EW oint 37.30EN 76.28EW 37.61EN 76.28EW	LI, NY New Haven, CT Watch Hill, RI  Boston, MA Watch Hill, RI Point Judith, RI Westport, MA Woods Hole, MA Chatham, MA Plymouth, MA Gloucester, MA Merrimack River, MA Portland, ME Merrimack River, MA Portsmouth, NH Portland, ME Rockland, ME Stonington, ME Caribou, ME Stonington, ME	41.30EN 72.91EW 41.31EN 71.86EW 41.31EN 71.86EW 41.35EN 71.49EW 41.45EN 71.20EW 41.52EN 70.69EW 41.66EN 69.95EW 41.98EN 70.65EW 42.57EN 70.66EW 42.84EN 70.82EW 43.06EN 70.70EW 43.64EN 70.20EW 44.10EN 69.10EW 44.16EN 68.67EW
(The inclusion of Pamlic Sounds should be on a car Currituck Beach Light, NC  Wakefield, VA  Currituck Beach Light, NC  NC/VA State Line Cape Charles Light, VA Parramore Island, VA Chincoteague, VA Chesapeake Bay, New Porcomfort, VA Chesapeake Bay, Windmill Point, VA Chesapeake Bay, Smith Point, VA  Sterling, VA Chesapeake Bay, Smith Point, VA  Chesapeake Bay, Smith Point, VA	o and Albemarle ase-by-case basis).  36.38EN 75.83EW  36.38EN 75.83EW  36.55EN 75.87EW  37.11EN 75.90EW  37.53EN 75.63EW  37.93EN 75.32EW oint  37.30EN 76.28EW  37.61EN 76.28EW  37.89EN 76.24EW	LI, NY New Haven, CT Watch Hill, RI  Boston, MA Watch Hill, RI Point Judith, RI Westport, MA Woods Hole, MA Chatham, MA Plymouth, MA Gloucester, MA Merrimack River, MA Portland, ME Merrimack River, MA Portsmouth, NH Portland, ME Rockland, ME Stonington, ME Caribou, ME Stonington, ME Bar Harbor, ME	41.30EN 72.91EW 41.31EN 71.86EW 41.31EN 71.86EW 41.35EN 71.49EW 41.45EN 70.69EW 41.52EN 70.69EW 41.66EN 69.95EW 41.98EN 70.65EW 42.57EN 70.66EW 42.84EN 70.82EW 43.06EN 70.70EW 43.64EN 70.20EW 44.10EN 69.10EW 44.16EN 68.67EW 44.39EN 68.20EW
(The inclusion of Pamlic Sounds should be on a car Currituck Beach Light, NC  Wakefield, VA  Currituck Beach Light, NC  NC/VA State Line Cape Charles Light, VA Parramore Island, VA Chincoteague, VA Chesapeake Bay, New Poord Comfort, VA Chesapeake Bay, Windmill Point, VA Chesapeake Bay, Smith Point, VA  Sterling, VA Chesapeake Bay, Smith Point, VA  Chesapeake Bay, Smith Point, VA  Tidal Potomac, Cobb Island, MD	o and Albemarle ase-by-case basis).  36.38EN 75.83EW  36.38EN 75.83EW  36.55EN 75.87EW  37.11EN 75.90EW  37.53EN 75.63EW  37.93EN 75.32EW  oint  37.30EN 76.28EW  37.61EN 76.28EW  37.89EN 76.24EW	LI, NY New Haven, CT Watch Hill, RI  Boston, MA Watch Hill, RI Point Judith, RI Westport, MA Woods Hole, MA Chatham, MA Plymouth, MA Gloucester, MA Merrimack River, MA Portland, ME Merrimack River, MA Portsmouth, NH Portland, ME Rockland, ME Stonington, ME Caribou, ME Stonington, ME	41.30EN 72.91EW 41.31EN 71.86EW 41.31EN 71.86EW 41.35EN 71.49EW 41.45EN 71.20EW 41.52EN 70.69EW 41.66EN 69.95EW 41.98EN 70.65EW 42.57EN 70.66EW 42.84EN 70.82EW 43.06EN 70.70EW 43.64EN 70.20EW 44.10EN 69.10EW 44.16EN 68.67EW
(The inclusion of Pamlic Sounds should be on a car Currituck Beach Light, NC  Wakefield, VA  Currituck Beach Light, NC  NC/VA State Line Cape Charles Light, VA Parramore Island, VA Chincoteague, VA Chesapeake Bay, New Porcomfort, VA Chesapeake Bay, Windmill Point, VA Chesapeake Bay, Smith Point, VA  Sterling, VA Chesapeake Bay, Smith Point, VA  Chesapeake Bay, Smith Point, VA	o and Albemarle ase-by-case basis).  36.38EN 75.83EW  36.38EN 75.83EW  36.55EN 75.87EW  37.11EN 75.90EW  37.53EN 75.63EW  37.93EN 75.32EW oint  37.30EN 76.28EW  37.61EN 76.28EW  37.89EN 76.24EW	LI, NY New Haven, CT Watch Hill, RI  Boston, MA Watch Hill, RI Point Judith, RI Westport, MA Woods Hole, MA Chatham, MA Plymouth, MA Gloucester, MA Merrimack River, MA Portland, ME Merrimack River, MA Portsmouth, NH Portland, ME Rockland, ME Stonington, ME Caribou, ME Stonington, ME Bar Harbor, ME	41.30EN 72.91EW 41.31EN 71.86EW 41.31EN 71.86EW 41.35EN 71.49EW 41.45EN 70.69EW 41.52EN 70.69EW 41.66EN 69.95EW 41.98EN 70.65EW 42.57EN 70.66EW 42.84EN 70.82EW 43.06EN 70.70EW 43.64EN 70.20EW 44.10EN 69.10EW 44.16EN 68.67EW 44.39EN 68.20EW



Figure B-1. Tropical Cyclone Break Points for the Northeast



Figure B-2. Tropical Cyclone Break Points for the Southeast

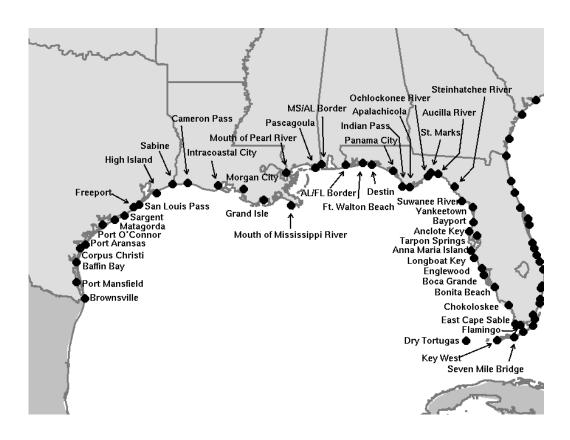


Figure B-3. Tropical Cyclone Break Points for the Gulf of Mexico

## **APPENDIX C**

## JOINT TYPHOON WARNING CENTER (JTWC) BULLETINS

Below are the abbreviated communications headers and titles for the products for which JTWC is responsible. A brief description of each product, to include scheduled transmission times, is available in USCINCPACINST 3140.1 (series)–JTWC's governing instruction.

ABIO 10 PGTW	Significant Weather Advisory, Indian Ocean
ABPW 10 PGTW	Significant Weather Advisory, Western Pacific Ocean
WTPN 21-26 PGTW	Tropical Cyclone Formation Alert, Northwest Pacific Ocean
WTPN 31-36 PGTW	Tropical Cyclone Warning, Northwest Pacific Ocean
WDPN 31-36 PGTW	Prognostic Reasoning Bulletin, Northwest Pacific Ocean
WTIO 21-25 PGTW	Tropical Cyclone Formation Alert, North Indian Ocean
WTIO 31-35 PGTW	Tropical Cyclone Warning, North Indian Ocean
WTPS 21-25 PGTW	Tropical Cyclone Formation Alert, Southwest Pacific Ocean
WTPS 31-35 PGTW	Tropical Cyclone Warning, Southwest Pacific Ocean
WTXS 21-26 PGTW	Tropical Cyclone Formation Alert, South Indian Ocean
WTXS 31-36 PGTW	Tropical Cyclone Warning, South Indian Ocean
WTPN 21-25 PHNC	Tropical Cyclone Formation Alert, Northeast Pacific Ocean
WTPN 31-35 PHNC	Tropical Cyclone Warning, Northeast Pacific Ocean
FKPN 31-35 PHNC	Prognostic Reasoning Bulletin, Northeast Pacific Ocean
WTPS 21-25 PHNC	Tropical Cyclone Formation Alert, Southeast Pacific Ocean
WTPS 31-35 PHNC	Tropical Cyclone Warning, Southeast Pacific Ocean

## APPENDIX D

# FORMAT FOR NHOP/NWSOP FLIGHT INFORMATION FOR INTERNATIONAL AND DOMESTIC NOTAM ISSUANCE

Flight information shall be sent to the NOTAM office *via facsimile* for dissemination as an International and Domestic NOTAM in the following format (Note: The request is made for a domestic NOTAM which will then automatically makes its way into the international NOTAM system):

## Header

## Request a Domestic NOTAM be Issued

- A. Affected Center(s). This field will include all affected ARTCCs in 3-letter identifier format; e.g., ZNY, ZOA, ZAN. Synoptic track flights will probably utilize more than one ARTCC, and any adjacent ARTCC should be included when the flight track is within 100 miles of the adjacent center's airspace. Flights that are flying in the storm environment will utilize the ARTCC whose airspace is mostly affected.
- B. Start Time (YYMMDDZZZZ). For example, 0006011600. This time would correspond to the entry time on a reconnaissance track or time at the storm fix latitude/longitude.
- C. Ending Time (YYMMDDZZZZ). This would be the completion time of reconnaissance track or the time exiting the storm environment.
- E.\* Text. This field is free form and should include the following information: route of flight for the <u>mission portion</u> (latitude/longitude, fixes, airways), type of activity (laser, dropsonde, etc.), frequency/location of deployment, broadcast frequencies, any other pertinent information that may concern other flights. *Include a unit/agency phone number and point of contact for possible questions*.
- F. Lower Altitude (during mission). Use "Surface" since the dropsonde is the "reason" for the NOTAM as much or more so than the aircraft altitude.
- G. Upper Altitude (during mission). For example, FL450.

If only one altitude is to be used, then F and G may be combined. If altitude is going to vary throughout the mission, utilize "see text" and the information can be inserted there and the altitudes may be explained in field E.

\* Note that there is no paragraph "D". It is reserved for FAA use.

## NOTES:

- 1. Only ICAO approved contractions may be used.
- 2. Using this format will help ensure timely and accurate information dissemination.

## APPENDIX E

## SAFFIR-SIMPSON HURRICANE SCALE

<u>Saffir/Simpson Hurricane Scale (SSHS)</u>. A scale ranging from one to five based on the hurricane's present intensity. This can be used to give an estimate of the potential property damage and flooding expected along the coast from a hurricane. This scale may be used in public hurricane releases although the SSHS may not be applicable for all geographical areas; e.g., Hawaii and Guam. In practice, sustained surface wind speed (1-minute average) is the parameter that determines the category since storm surge is strongly dependent on the slope of the continental shelf.

- ONE. Winds 74-95 mph (64-82 kts). No real damage to building structures. Damage primarily to unanchored mobile homes, shrubbery, and trees. Also, some coastal flooding and minor pier damage.
- <u>TWO</u>. <u>Winds 96-110 mph (83-95 kts)</u>. Some roofing material, door, and window damage of buildings. Considerable damage to vegetation and mobile homes. Flooding damages piers, and small craft in unprotected anchorages break moorings.
- THREE. Winds 111-130 mph (96-113 kts). Some structural damage to small residences and utility buildings with a minor amount of curtainwall failures. Mobile homes are destroyed. Flooding near the coast destroys smaller structures with larger structures damaged by floating debris. Terrain may be flooded well inland.
- <u>FOUR.</u> Winds 131-155 mph (114-135 kts). More extensive curtainwall failures with some complete roof structure failure on small residences. Major erosion of beach areas. Terrain may be flooded well inland.
- <u>FIVE.</u> Winds greater than 155 mph (>135 kts). Complete roof failure on many residences and industrial buildings. Some complete building failures with small utility buildings blown over or away. Flooding causes major damage to lower floors of all structures near the shoreline. Massive evacuation of residential areas may be required.

Note 1: A "major" hurricane is one that is classified as a Category 3 or higher.

## **APPENDIX F**

## OFFICIAL INTERAGENCY AGREEMENTS

The following enclosure is the Memorandum of Agreement (MOA) between the Air Force Reserve Command (AFRC) and the National Oceanic and Atmospheric Administration (NOAA), October 12, 2000. The purpose of this agreement is to establish policies, principles, and procedures under which the AFRC and NOAA provide aircraft weather reconnaissance and surveillance in support of NOAA's tropical cylone forecast, warning, and research missions.

## MEMORANDUM OF AGREEMENT

## **BETWEEN**

## THE UNITED STATES AIR FORCE RESERVE COMMAND

## AND

## THE NATIONAL OCEANIC AND ATMOSPHERIC ADMINISTRATION

PURPOSE: The National Oceanic and Atmospheric Administration (NOAA), an agency of the Department of Commerce, does not have the capability to fully support all operational requirements in support of tropical cyclone and winter storm aerial reconnaissance. This memorandum of agreement establishes policies, principles, and procedures under which the Air Force Reserve Command (AFRC) will provide aircraft weather reconnaissance support to NOAA. NOAA and AFRC enters into this agreement pursuant to its authority under 15 U.S.C. 313.

## 1. REFERENCES:

- a. National Hurricane Operations Plan (NHOP)
- b. National Winter Storms Operations Plan (NWSOP)
- c. Department of Defense Appropriations Act, 2000
- 2. <u>BACKGROUND</u>: The Air Force Reserve Command (AFRC) maintains 10 WC-130s to meet the Department of Commerce (DOC) aircraft reconnaissance requirements. AFRC will conduct up to five (5) sorties per day in support of NHOP requirements and up to two (2) sorties per day in support of NWSOP requirements. The Department of Defense (DOD), through AFRC, will bear all costs directly attributed to providing aircraft weather reconnaissance support. Support will be limited to the number of AFRC congressionally funded aircraft flying hours per year.
  - a. Total flying hours used to support the weather reconnaissance mission are set annually in the DOD Appropriations Act. The 53rd Weather Reconnaissance Squadron (53 WRS) manages the flying hour program.
  - b. The operational area for AFRC weather reconnaissance includes the Atlantic Ocean, Gulf of Mexico, the Caribbean Sea, and the North Pacific Ocean east of the international date line, as outlined in the NHOP and the NWSOP.
  - c. The 53 WRS will be capable of operating from two (2) deployed locations, as well as from home station, simultaneously, supporting a maximum of five tropical cyclone

sorties per day or two winter storm sorties per day.

3. <u>IMPLEMENTATION</u>: Implementation details are contained in "GENERAL PROVISIONS."

## 4. GENERAL PROVISIONS:

- a. AFRC agrees:
  - 1) Within the limits of military capability, to meet NOAA's requirements for aerial weather reconnaissance in accordance with the NHOP and NWSOP.
  - 2) To provide at the Tropical Prediction Center/National Hurricane Center (TPC/NHC) the staff and equipment required to support the mission of the Chief, Aerial Reconnaissance Coordination, All Hurricanes (CARCAH). CARCAH provides 24-hour telecon/aircraft SATCOM operational interface between NOAA/TPC/NHC and AFRC/53WRS for NHOP and NWSOP taskings. CARCAH is a subunit of and reports directly to the 53WRS.
- b. NOAA agrees to promptly notify AFRC/53WRS of the requirements for tropical cyclone or winter storm mission taskings in accordance with the NHOP and the NWSOP. Tropical cyclone missions will be tasked by the Director, TPC/NHC. Winter storm missions will be tasked by the Director, National Centers for Environmental Prediction.
- c. AFRC recognizes the obligation to support winter storm operations and associated research projects as delineated by the DOD Appropriations Act and the NWSOP. Support to research projects will be contingent upon aircraft availability.
- 5. <u>MOBILIZATION</u>: In times of national emergency or war, some or all AFRC/53WRS reconnaissance resources may not be available to fulfill DOC/NOAA needs.
- 6. <u>EFFECTIVE AND TERMINATION DATES</u>: This memorandum will become effective on the date signed by the last approving official. The parties will review this memorandum of agreement at least once every three years to determine whether it should be revised, amended, or cancelled. Amendments or revisions to this agreement require the mutual consents of the parties.

## 7. COORDINATION:

The agency contacts for coordination of the activities under this MOU are:

AOC: CAPT Robert W. Maxson, NOAA, Aircraft Operations Center, DOC, MacDill AFB, Florida; phone: (813) 828-3310 ext. 3001; fax: (813) 828-3266 E-mail Bob.W.Maxson@NOAA.gov

Ms. Julie Robertson, (813) 828-3310 ext. 3010; fax: (813) 828-8923 E-mail Julie.A.Robertson@NOAA.gov

## AFRC:

HQ AFRC/DOOX

DSN 497-1161; Commercial (228)327-1161

403 WG/XPL

SSgt Clarence Hester Jr., Logistics Plans Manager

Keesler AFB, MS

DSN 597-3521; Commercial (228) 377-3521

Fax DSN 597-4624; Commercial (228) 377-3521

Email: Clarence.Hester@keesler.af.mil

**53 WRS** 

Lt Col Dennis L. Price, Director of Operation

817 H Street, Keesler AFB, MS 39534

DSN 597-8510; Commercial (228) 377-8510

Fax DSN 597-1923; Commercial (228) 337-1923

Email: Dennis.Price@keesler.af.mil

## 8. RESOLUTION OF DISAGREEMENTS

Nothing herein is intended to conflict with current DOC or the NOAA Aircraft Operations Center directives. If the terms of this agreement are inconsistent with existing directives of either of the agencies entering into this agreement, then those portions of this agreement which are determined to be inconsistent shall be invalid, but the remaining terms and conditions not affected by the inconsistency shall remain in full force and effect. At the first opportunity for review of the agreement, all necessary changes will be accomplished either by an amendment to this agreement or by entering into a new agreement, whichever is deemed expedient to the interest of both parties.

Should disagreement arise on the interpretation of the provisions of this agreement, or amendments and/or revisions thereto, that cannot be resolved at the operating level, the area(s) of disagreement shall be stated in writing by each party and presented to the other party for consideration. If agreement on interpretation is not reached within thirty (30) days, the parties shall forward the written presentation of the disagreement to respective higher officials for appropriate resolution.

FOR THE UNITED STATES AIR FORCE RESERVE COMMAND FOR THE NATIONAL OCEANIC AND ATMOSPHERIC ADMINISTRATION

RWM SXSW Capt NOAA

Date: 10/12/2000

# APPENDIX G RECCO, HDOB, MINOB, AND TEMP DROP CODES, TABLES, AND REGULATIONS

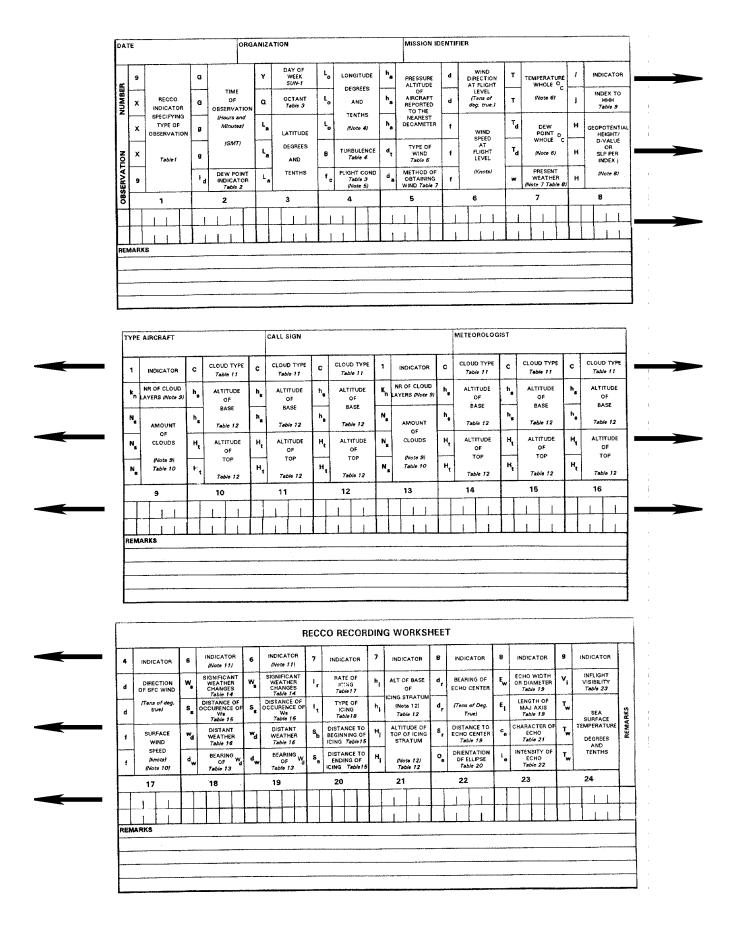


Figure G-1. Reconnaissance code recording form

## Table G-1. Reconnaissance code tables

#### TABLE 1 XXX

- Sec One Observation without radar capability
- Sec Three (intermediate) observation with or without radar capability
- Sec One Observation with radar capability

## TABLE 2 id

- No dew point capability/acft below 10.000 meters
- No dew point capability/acft at or above 10,000 meters
- No dew point capability/acft below 10,000 meters and flight IvI temp -50EC or colder
- No dew point capability/acft at or above 10,000 meters and flight Ivl temp -50EC or colder
- Dew point capability/acft below 10,000
- Dew point capability/acft at or above 10,000 meters
- Dew point capability/acft below 10,000 meters and flight Ivi temp -50EC or
- Dew point capability/acft at or above 10,000 meters and flight lvl temp 50EC or colder

#### TABLE 3 Q

0	0E -90E W	Northern
1	90E W - 180E	Northern
2	180E - 90E E	Northern
3	90E - 0E <b>E</b>	Northern
4	Not Used	
5	0E - 90E W	Southern
6	90E W - 180E	Southern
7	180E - 90E <b>E</b>	Southern
8	90E - 0E E	Southern

## TABLE 4 B

- None
- Light turbulence
- Moderate turbulence in clear air. infrequent
- Moderate turbulence in clear air, frequent
- Moderate turbulence in cloud, infrequent
- Moderate turbulence in cloud, frequent
- Severe Turbulence in clear air, infrequent
- Severe Turbulence in clear air, frequent
- Severe Turbulence in cloud,
- Severe Turbulence in cloud, frequent

## TABLE 5 f<sub>C</sub>

- In the clear 0
- In and out of clouds
- In clouds all the time (continuous IMC)
- Impossible to determine due to darkness or other cause

## TABLE 6 d<sub>t</sub>

- Spot of Wind
- Average wind
- No wind reported

#### TABLE 7 da

- Winds obtained using doppler radar or inertial systems
- Winds obtained using other navigation equipment and/or techniques
- Navigator unable to determine or wind not compatible

## TABLE 8 w

- Clear
- Scattered (trace to 4/8 cloud coverage)
- Broken (5/8 to 7/8 cloud coverage)
- Overcast/undercast
- Fog, thick dust or haze
- 5 Drizzle
- Rain (continuous or intermittent precip from stratiform clouds)
- Snow or rain and snow mixed
- Shower(s) (continuous or intermittent precip - from cumuliform clouds)
- Thunderstorm(s)
- Unknown for any cause, including darkness

## TA<u>BLE 9</u> j

- Sea level pressure in whole millibars (thousands fig if any omitted)
- Altitude 200 mb surface in geopotential decameters (thousands fig if any omitted)
- Altitude 850 mb surface in geopotential meters (thousands fig omitted)
- Altitude 700 mb surface in geopotential meters (thousands fig omitted)
- Altitude 500 mb surface in geopotential decameters
- Altitude 400 mb surface in geopotential decameters
- Altitude 300 mb surface in geopotential decameters
- Altitude 250 mb surface in geopotential decameters (thousands fig if any
- D Value in geopotential decameters; if negative 500 is added to HHH
- Altitude 925 mb surface in geopotential
- No absolute altitude available or geopotential data not within ± 30 meters/4 mb accuracy requirements

## TABLE 10 N<sub>s</sub>

- No additional cloud layers (place holder)
- 1 okta or less, but not zero (1/8 or less sky covered) 2 oktas (or 2/8 of sky covered) 3 oktas (or 3/8 of sky covered)

- 4 oktas (or 4/8 of sky covered) 5 oktas (or 5/8 of sky covered)
- 6 oktas (or 6/8 of sky covered)
- 7 oktas or more but not 8 oktas
- 8 oktas or sky completely covered
- 8 Sky obscured (place holder)

## TABLE 11 C

- Cirrus (Ci)
- Cirrocumulus (Cc)
- Cirrostratus (Cs)
- Altocumulus (Ac)
- Altostratus (As)
- 5 Nimbostratus (Ns)
- Stratocumulus (Sc)
- Stratus (St)
- 8 Cumulus (Cu)
- Cumulonimbus (Cb)
- Cloud type unknown due to darkness or other analogous phenomena

## TABLE 12 hshsHtHthihiHiHi

- Less than 100
- 01 100 ft 02 200 ft
- 03 300 ft
- etc. etc
- 49 4,900 ft 5,000 ft
- 51-55 Not used
- 6,000 ft 7,000 ft
- 57 etc, etc
- 29,000 ft
- 30,000 ft 35,000 ft 81
- 82 40,000 ft
- etc. etc
- Greater than 70,000 ft 89 Unknown

## TABLE 13 d<sub>w</sub>

- 0 No report **5 SW** NE 6 W 7 NW 2 SF 8 N
- 3 4 S 9 all directions

## TABLE 14 W<sub>S</sub>

- No change
- Marked wind shift
- Beginning or ending or marked turbulence
- Marked temperature change (not with altitude)
- Precipitation begins or ends
- Change in cloud forms
- Fog or ice fog bank begins or ends
- Warm front
- Cold Front
- Front, type not specified

## TABLE 15 S<sub>b</sub>S<sub>e</sub>S<sub>s</sub>

- No report
- Previous position Present position
- 30 nautical miles
- 60 nautical miles
- 90 nautical miles
- 120 nautical miles
- 150 nautical miles
- 180 nautical miles
- More than 180 nautical miles
- Unknown (not used for S<sub>a</sub>)

## Table G-1. Reconnaissance code tables (continued)

## TABLE 16 W<sub>d</sub>

- 0 No report
- Signs of a tropical cyclone
- Ugly threatening sky
- Duststorm or sandstorm
- Fog or ice fog
- Waterspout
- Cirrostratus shield or bank
- Altostratus or altocumulus shield or bank
- Line of heavy cumulus
- Cumulonimbus heads or thunderstorms

## TABLE 17 I<sub>r</sub>

- 7 Light
- Moderate
- Severe
- Unknown or contrails

## TABLE 18 I<sub>t</sub>

- 0 None
- Rime ice in clouds
- Clear ice in clouds
- Combination rime and clear ice in clouds

- Rime ice in precipitation Clear ice in precipitation Combination rime and clear ice in 6
- Precip
  Frost (icing in clear air)
  Nonpersistent contrails (less than 1/4 nautical miles long)
- Persistent contrails

- $\begin{array}{ccc} \underline{\mathsf{TABLE}} \ 19 \\ 0 \ \mathsf{ONM} & 5 \ \mathsf{50NM} \end{array}$ 10NM 6 60-80NM 2 20NM 7 80-100NM
- 3 30NM 8 100-150NM 4 40NM 9 Greater than 150NM
  - / Unknown

## TABLE 20 O<sub>e</sub>

- 0 Circular

- 1 NNE SSW 2 NE SW 3 ENE WSW 4 E W 5 ESE WNW
- 6 SE NW
- 7 SSE NNW 8 S-N
- / Unknown

## TABLE 21 c<sub>e</sub>

- Scattered Area
- 2 Solid Area
- 3 Scattered Line
- 4 Solid Line
- 5 Scattered, all quadrants
- 6 Solid, all quadrants
- / Unknown

## TABLE 22 i

- 2 Weak
- 5 Moderate
- 8 Strong
- / Unknown

## TABLE 23 V<sub>i</sub>

- 1 Inflight visibility 0 to and including 1 nautical mile
- Inflight visibility greater than 1 and not exceeding 3 nautical miles 3 Inflight visibility greater than 3 nautical miles

#### RECCO SYMBOLIC FORM

#### SECTION ONE (MANDATORY)

9XXX9 GGggid YQLaLaLaLaLoLoBfc hahahadtda

 $ddfff TTT_dT_dw/jHHH$ 

## SECTION TWO (ADDITIONAL)

 $1k_nN_sN_sN_s$   $Ch_sh_sH_tH_t$  ..... 4ddff

 $6 \mathsf{W_SS_SW_dd_W7I_rI_tS_bS_e7h_ih_iH_iH_i8d_rd_rS_rO_e}$ 

8EwElceie 9ViTwTwTw

SECTION THREE (INTERMEDIATE)

 $9XXX9 GGggi_d YQL_aL_aL_a L_oL_oL_oBf_c h_ah_ah_ad_td_a$ 

 $ddfff TTT_dT_dw/jHHH$ 

## Table G-2. Reconnaissance code regulations

- 1. At the time of the observation the aircraft observing platform is considered to be located on the axis of a right vertical cylinder with a radius of 30 nautical miles bounded by the earth's surface and the top atmosphere. Present weather, cloud amount and type, turbulence, and other subjective elements are reported as occurring within the cylinder. Flight level winds, temperature, dew point, and geopotential values are sensed or computed and reported as occurring at the center of the observation circle. Radar echoes, significant weather changes, distant weather, and icing are phenomena that may also be observed/reported. Code groups identifying these phenomena may be reported as necessary to adequately describe met conditions observed.
- 2. The intermediate observation (Section Three) is reported following Section One (or Section Two if appended to Section One) in the order that it was taken.
- 3. Plain language remarks may be added as appropriate. These remarks follow the last encoded portion of the horizontal or vertical observation and will clearly convey the intended message. Vertical observations will not include meteorological remarks. These remarks must begin with a letter or word-e.g. "FL TEMP" vice "700 MB FL TEMP." The last report plain language remarks are mandatory, i.e., "LAST REPORT. OBS 01 thru 08 to KNHC, OBS 09 and 10 to KBIX."
- 4. The hundreds digit of longitude is omitted for longitudes from 100E to 180E.
- 5. Describe conditions along the route of flight actually experienced at flight level by aircraft.
- 6. TT,  $T_dT_d$ . When encoding negative temperatures, 50 is added to the absolute value of the temperature with the hundreds figure, if any, being omitted. A temperature of -52EC is encoded as 02, the distinction between -52EC and 2EC being made from  $i_d$ . Missing or unknown temperatures are reported as //. When the dew point is colder than -49.4EC, Code  $T_dT_d$  as // and report the actual value as a plain language remark e.g. "DEW POINT NEG 52EC".
- 7. When two or more types of w co-exist, the type with the higher code figure will be reported. Code Figure 1, 2 and 3 are reported based on the total cloud amount through a given altitude, above or below the aircraft, and when other figures are inappropriate. The summation principle applies only when two or more cloud types share a given altitude.

- 8. When j is reported as a /, HHH is encoded as ///.
- 9. If the number of cloud layers reported exceeds 3,  $k_n$ in the first 1-group reports the total number of cloud layers. The second 1-group reports the additional number of layers being reported exclusive of those previously reported. In those cases where a cloud layer(s) is discernible, but a descriptive cloud picture of the observation circle is not possible, use appropriate remarks such as "Clouds Blo" or "As Blo" to indicate the presence of clouds. In such cases, coded entries are not made for group 9. The sequence in which cloud amounts are encoded depends upon type of cloud, cloud base, and vertical extent of the cloud. The cloud with the largest numerical value of cloud type code (C) is reported first, regardless of coverage, base, or vertical extent. Among clouds of the same cloud type code, sharing a common base, the cloud of greatest vertical extent is reported first. The summation principle is not used; each layer is treated as though no other clouds were present. The total amount of clouds through one altitude shared by several clouds will not exceed 8 oktas. Only use code figure 0 as a place holder when you can determine that no additional cloud layers exist. In case of undercast, overcast, etc., use code figure 9 as a placeholder.
- 10. Due to limitations in the ability to distinguish sea state features representative of wind speeds above 130 knots, surface wind speeds in excess of 130 knots will not be encoded. Wind speeds of 100 to 130 knots inclusive will be encoded by deleting the hundreds figure and adding 50 to dd. For wind speeds above 130 knots, dd is reported without adding 50 and ff is encoded as // with a plain language remark added, i.e., "SFC WIND ABOVE 130 KNOTS."
- 11. Significant weather changes which have occurred since the last observation along the track are reported for  $\mathbf{W}_{\mathrm{S}}$ .
- 12. When aircraft encounters icing in level flight, the height at which the icing occurred will be reported for  $h_ih_i$ . The  $H_iH_i$  will be reported as //.

HDOB messages are created automatically by IWRS. Each HDOB consists of 20 lines of HD/HA data. Each HD/HA data line is composed of 30 second averages for each parameter reported, except max wind which is a 10 second average. The highest max wind recorded during the encoding interval is used in the HDOB.

The encoding interval of the HD/HA data lines in the HDOB message is operator adjustable to 30 seconds, 1 minute or 2 minutes. A 30 second encoding interval encodes every HD/HA data line and creates an HDOB every 10 minutes. A 1 minute interval encodes every other HD/HA data line and generates an HDOB every 20 minutes. Likewise, a 2 minute interval encodes every fourth HD/HA data line and generates an HDOB every 40 minutes. Regardless of the encoding interval selected, the highest max wind value since the previous encoded HD/HA data line will be reported in the observation. Samples of each type message is shown below. Each complete message would have 20 data lines.

SXXX50 KNHC 040952 AF967 1017A OPAL HDOB 39

```
0942. 2643N 08846W 03036 5374 127 106 140 136 112 02680 0000000000
   0943 2641N 08847W 03036 5442 116 116 136 136 120 02612 0000000000
   0943, 2640N 08849W 03065 5521 100 087 140 140 099 02561 0000000000
   0944 2638N 08850W 03028 5591 087 059 186 160 074 02454 0000000000
   0944. 2637N 08850W 03053 5630 097 028 202 158 036 02440 0000000000
   0945 2635N 08850W 03059 5647 197 009 218 148 018 02429 0000000000
                          30-second data interval
SXXX50 KNHC 040952
AF967 1017A OPAL HDOB 39
   0942 2644N 08844W 03039 5333 135 094 138 136 096 02724 0000000000
   0943 2641N 08847W 03036 5442 116 116 136 136 120 02612 0000000000
   0944 2638N 08850W 03028 5591 087 059 186 160 099 02454 0000000000
   0945 2635N 08850W 03059 5647 197 009 218 148 036 02429 0000000000
   0946 2632N 08849W 03028 5632 274 052 226 148 067 02413 0000000000
   0947 2628N 08849W 03057 5488 271 118 194 130 124 02587 0000000000
                           1-minute data interval
SXXX50 KNHC 040952
AF967 1017A OPAL HDOB 39
   0942 2644N 08844W 03039 5333 135 094 138 136 096 02724 0000000000
   0944 2638N 08850W 03028 5591 087 059 186 160 120 02454 0000000000
   0946 2632N 08849W 03028 5632 274 052 226 148 067 02413 0000000000
   0948 2625N 08849W 03050 5378 263 113 172 140 124 02690 0000000000
   0950 2620N 08849W 03047 5268 259 094 142 134 109 02797 0000000000
   0952 2614N 08849W 03044 5217 262 075 162 108 090 02845 0000000000
                           2-minute data interval
```

Figure G-2. HDOB Description and Sample Messages

## Table G-3. HDOB Message Format

HHMM L<sub>2</sub>L<sub>2</sub>mmH L<sub>2</sub>L<sub>2</sub>mmH PPPPP DDDD WWW SSS TTT ddd MMM RRRRR FFFFFFFF

HHMM: The time of observation in hours and minutes (UTC). A period following

HHMM indicates a data time of 30 seconds past the minute.

L<sub>a</sub>L<sub>a</sub>mmH: The latitude of the observation in degrees, minutes and hemisphere

(N or S).

L<sub>0</sub>L<sub>0</sub>mmH: The longitude of the observation in degrees, minutes and hemisphere

(E or W).

PPPPP: The pressure altitude in meters.

DDDD: The absolute value of the D-value in meters (a 5 occupies the thousands

place if the D-value is negative. For example, -34m is encoded as 5034.

WWW: The wind direction in degrees, with 0 being true north, increasing

clockwise.

SSS: The wind speed in knots.

TTT: The air temperature in degrees and tenths Celsius. The tenths digit is even

for temperatures at or above OEC, odd for temperatures below OEC.

ddd: The dew point temperature, encoded the same way as air temperature.

MMM: The maximum wind speed in knots measured during the minute. This is the

peak wind speed averaged over a 10-sec period.

RRRRR: Radar altitude in meters

FFFFFFFF: Default status for the MINOB/HDOB data. A "1" indicates the parameter is

defaulted (suspect value) or based on a parameter that is defaulted. A "0" indicates the value is not defaulted. The field indicate default for (in order): latitude, longitude, pressure altitude, D-value, wind direction, wind speed,

air temperature, dew point, maximum wind speed, radar altimeter.

MinOb messages are created automatically by the NOAA P-3 Research Aircraft Measurement System (RAMS). Each MinOb message contains one or more lines of flight level data. Each line consists of data parameters, averaged over an operator-selected sample interval (common settings are 30 seconds and 1 minute). The time interval for collecting lines in a block before forming a message for transmission is also selectable, typically 10 or 15 minutes. The message length is based on the operator's selection of sample interval and block length, but will never exceed 3300 characters (approximately 50 lines) due to satellite transmission protocol limits.

Each line is terminated with an ASCII <cr><cr><lf> sequence (Hex 0D 0D 0A). The line length is variable, depending on whether the optional Stepped Frequency Microwave Radiometer (SFMR) fields are included (see Table G-4 description). All fields are separated by at least one ASCII blank (Hex 20) as shown in the Table by a . symbol.

```
URNT40 KWBC 261950
NOAA3 WX02A BONNIE
194030 3136 07758 6849 +0152 251053 +171 +106 251054 040 005
194100 3138 07758 6847 +0148 247053 +171 +102 249053 040 005
194130 3141 07758 6849 +0146 246053 +166 +106 247053 039 005
194200 3143 07758 6851 +0144 246054 +162 +111 246054 039 004
194230 3145 07758 6849 +0141 246053 +162 +112 246054 999 999
194300 3147 07558 6852 +0134 245053 +160 +114 245053 039 004
194330 3149 07759 6845 +0126 247052 +162 +110 247052 038 000

:
30-Second Data Interval (with optional SFMR data)
```

Note: Differences from the Air Force HDOB message include the following:

- 7 Time code includes seconds, rather than a period to show 30-second mark
- 7 Latitude and longitude hemispheres are denoted by a minus sign rather than an alphabetic character (N,S,E,W)
- 7 Pressure altitudes and D-values are in feet
- 7 D-value sign is explicit, rather than coded as a leading `5'
- 7 Temperature and dewpoint signs are explicit, rather than making tenths odd/even
- 7 There is no radar altitude or default status
- 7 There may be SFMR data fields

Figure G-3. MinOb Description and Sample Message

## Table G-4. NOAA MinOb Message Format

HHMMSS.	$L_aL_aL_a$ mm. $L_oL_oL_o$ mm. PPPPP. $\pm DDDD$ . WWWSSS. $\pm TTT$ . $\pm ddd$ . wwwsss. sss. rrr		
HHMMSS	The time of the observation in hours, minutes and seconds (UTC). All averages (except peak wind) are centered around this time.		
$L_aL_aL_a$ mm	The latitude of the observation in degrees and minutes. A negative number signifies the Southern hemisphere. There may be leading blanks in the degree subfield; the minutes will always be a two digit numeric (zero filled as required).		
$L_{o}L_{o}L_{o}mm$	The longitude of the observation in degrees and minutes. A negative number signifies the Eastern hemisphere. NOTE: This is opposite the normal convention. There may be leading blanks in the degree subfield; minutes will always be a two digit numeric.		
PPPPP	The pressure altitude in feet. There may be leading blanks.		
±DDDD The D-value (Geopotential Altitude - Pressure Altitude) in feet. There will always be a leading sign (+ or -) followed by four numeric characters (leading zeros if required)			
WWW	The wind direction in degrees, with 0 being true North, increasing clockwise. There will always be three numeric characters, with leading zeros if required.		
SSS	The wind speed in knots. There will always be three numeric characters, with leading zeros if required.		
±TTT	The air temperature in degrees and tenths Celsius. There will always be a leading sign (+ or -) followed by three numeric characters (leading zeros if required). For example, 5.3 C would be coded +053.		
±ddd	The dewpoint temperature, encoded the same way as air temperature.		
www	The direction of the peak wind during this interval (30 sec, 1 min, etc.). The peak wind is defined as the maximum 10 second average wind. Format is the same as wind direction above.		
SSS	The speed of the peak wind in knots. Format is the same as wind speed above.		
sss	The wind speed at the surface in knots, as measured by the Stepped Frequency Microwave Radiometer (SFMR). This is an optional field new for 1999, and may be omitted depending on the version of software being run. If omitted, the rain rate field will also be omitted, and the <cr><cr><lf> sequence will occur immediately after the peak wind speed field (no trailing blank). When present, there will be three numeric characters, with leading zeros if required. If the SFMR wind can not be calculated during the sample interval, it (and the rain rate) will be coded as 999.</lf></cr></cr>		
rrr	The rain rate in mm/hr, as measured by the SFMR. When present (see SFMR wind speed discussion above), there will be three numeric characters, with leading zeros if required. If rain rate can not be calculated it will be coded as 999.		

## Table G-5. TEMP DROP CODE

## EXTRACT FROM: WMO-No. 306 MANUAL ON CODES

FM 37-X Ext. TEMP DROP - Upper-level pressure, temperature, humidity and wind report from a sonde released by carrier balloons or aircraft. See Figure G-4 for an example TEMP DROP message for tropical cyclone operations.

## **CODE FORM:**

## PART A

SECTION 1	$\mathbf{M_i} \mathbf{M_i} \mathbf{M_j} \mathbf{M_j}  \mathbf{YYGGI_d}  99 \mathbf{L_a} \mathbf{L_a} \mathbf{L_a}  \mathbf{Q_c} \mathbf{L_o} \mathbf{L_o} \mathbf{L_o} \mathbf{L_o}  \mathbf{MMMU_{La}} \mathbf{U_{Lo}}$			
SECTION 2	$99P_{o}P_{o}P_{o}  T_{o}T_{o}T_{ao}D_{o}D_{o}  d_{o}d_{o}f_{o}f_{o}f_{o}$			
	$P_{1}P_{1}h_{1}h_{1}h_{1} \ T_{1}T_{1}T_{a1}D_{1}D_{1}  d_{1}d_{1}f_{1}f_{1}f_{1}$			
	$P_nP_nh_nh_nh_n \ T_nT_nT_{an}D_nD_n  d_nd_nf_nf_nf_n$			
SECTION 3	$\begin{array}{lll} 88P_tP_tP_t & T_tT_tT_{at}D_tD_t & d_td_tf_tf_tf_t\\ or\\ 88999 & & \end{array}$			
SECTION 4	$\begin{array}{cccccccccccccccccccccccccccccccccccc$			
SECTION 10	31313			
	51515 $101A_{df} A_{df} 0P_n P_n P'_n P'_n$ .			
	$ \begin{array}{ccc} 101A_{df} A_{df} & P_n P_n h_n h_n h_n \\ 61616 \end{array} $			
	62626			

## PART B

SECTION 7 31313  $s_r r_a r_a s_a s_a$  8GGgg

 $SECTION 9 \qquad 51515 \quad 101 A_{df} \ A_{df} \quad or \quad$ 

 $101 A_{\rm df} \, A_{\rm df} \quad 0 P_n P_n P'_n P'_n. \quad \text{or} \quad$ 

 $101A_{df} A_{df} P_n P_n h_n h_n h_n$ 

SECTION 10 61616

62626

## PART ALPHA (A)

## IDENTIFICATION LETTERS: M<sub>I</sub>M<sub>I</sub>

Identifier:  $M_IM_I$  - Identifier for Part A of the report.

## DATE/TIME GROUP: YYGGI<sub>d</sub>

Identifier: **YY** - Date group Identifier: **GG** - Time group

Identifier:  $I_d$  - The highest mandatory level for which wind is available.

## LATTITUDE: 99L<sub>a</sub>L<sub>a</sub>L

Identifier: 99 – Indicator for data on position follows. Identifier:  $L_aL_aL_a$  – Latitude in tenths of degrees

## LONGITUDE: Q<sub>c</sub>L<sub>o</sub>L<sub>o</sub>L<sub>o</sub>L

Identifier:  $\mathbf{Q}_{c}$  – The octant of the globe.

Identifier:  $L_0L_0L_0L_0$  – Longitude in tenths of degrees

## MARSDEN SQUARE: MMMUlaUlo

Identifier: MMM - Marsden square.

Identifier:  $U_{la}U_{lo}$  – Units digits in the reported latitude and longitude.

## SEA LEVEL PRESSURE: 99P<sub>0</sub>P<sub>0</sub>P<sub>0</sub> T<sub>0</sub>T<sub>0</sub>T<sub>0</sub>D<sub>0</sub>D<sub>0</sub> d<sub>0</sub>d<sub>0</sub>f<sub>0</sub>f<sub>0</sub>f<sub>0</sub>

Identifier: 99 – Indicator for data at the surface level follows

Identifier:  $P_0P_0P_0$  – Indicator for pressure of specified levels in whole millibars (thousands digit omitted) Identifier:  $T_0T_0T_0$  – Tens and digits of air temperature (not rounded off) in degrees Celsius, at specified levels

beginning with surface.

Identifier:  $\mathbf{D}_0 \mathbf{D}_0$  – Dewpoint depression at standard isobaric surfaces beginning with surface level.

#### **NOTE**

When the depression is 4.9C or less encode the units and tenths digits of the depression. Encode depressions of 5.0 through 5.4C as 50. Encode depressions of 5.5C through 5.9C as 56. Dew point depressions of 6.0 and above are encoded in tens and units with 50 added. Dew point depressions for relative humidities less then 20% are encoded as 80. When air temperature is below -40C report  $\mathbf{D_n}\mathbf{D_n}$  as //.

Identifier:  $\mathbf{d}_0 \mathbf{d}_0$  – True direction from which wind is blowing rounded to nearest 5 degrees. Report hundreds and tens digits. The unit digit (0 or 5) is added to the hundreds digit of wind speed.

Identifier:  $\mathbf{f}_0 \mathbf{f}_0 \mathbf{f}_0 - \mathbf{W}$  ind speed in knots. Hundreds digit is sum of speed and unit digit of direction, i.e.  $29\underline{5}^{\circ}$  at 125 knots encoded as  $29\underline{6}25$ .

NOTE: 1. When flight level is just above a standard surface and in the operator's best meteorological judgment, the winds are representative of the winds at the standard surface, then the operator may encode the standard surface winds using the data from flight level. If the winds are not representative, then encode /////.

NOTE: 2. The wind group relating to the surface level  $(d_o d_o f_o f_o f_o)$  will be included in the report; when the corresponding wind data are not available, the group will be encoded as /////.

## STANDARD ISOBARIC SURFACES: $P_1P_1h_1h_1h_1$ , $T_1T_1T_1D_1D_1$ , $d_1d_1f_1f_1f_1$

Identifier:  $P_1P_1$  – Pressure of standard isobaric surfaces in units of tens of millibars. (1000 mbs = 00, 925mbs = 92, 850mbs = 85, 700mbs = 70, 500mbs = 50, 400mbs = 40, 300mbs = 30, 250mbs = 25).

Identifier: **h**<sub>1</sub>**h**<sub>1</sub>**h**<sub>1</sub> – Heights of the standard pressure level in geopotential meters or decameters above the surface. Encoded in decameters at and above 500mbs omitting, if necessary, the thousands or tens of thousands digits. Add 500 to hhh for negative 1000mb or 925mb heights. Report 1000mb group as 00/// ////// when pressure is less than 950mbs.

Identifier:  $T_1T_1T_1D_1D_1$  – Same temperature/dew point encoding procedures apply to all levels.

Identifier:  $d_1d_1f_1f_1f_1$  – Same wind encoding procedures apply to all levels.

## DATA FOR TROPOPAUSE LEVELS: 88 P,P,P, T,T,T,D,D, d,d,f,f,f,

Identifier: 88 – Indicator for Tropopause level follows

Identifier:  $\mathbf{P}_t \mathbf{P}_t \mathbf{P}_t$  Pressure at the tropopause level reported in whole millibars. Report 88P<sub>n</sub>P<sub>n</sub>P<sub>n</sub> as 88999 when tropopause is not observed.

Identifier: T<sub>t</sub>T<sub>t</sub>T<sub>t</sub>D<sub>t</sub>D<sub>t</sub> - Same temperature/ dew point encoding procedures apply.

Identifier:  $\mathbf{d}_t \mathbf{d}_t \mathbf{f}_t \mathbf{f}_t \mathbf{f}_t$  - Same wind encoding procedures apply.

## MAXIMUM WIND DATA: 77P<sub>n</sub>P<sub>n</sub>P<sub>n</sub> d<sub>n</sub>d<sub>n</sub>f<sub>n</sub>f<sub>n</sub>f<sub>n</sub> 4v<sub>h</sub>v<sub>h</sub>v<sub>a</sub>v<sub>a</sub>

Identifier: 77 – Indicator that data for maximum wind level and for vertical wind shear follow when max wind does not coincide at flight. If the maximum wind level coincides with flight level encode as 66

Identifier:  $P_n P_n P_n$  – Pressure at maximum wind level in whole millibars.

Identifier:  $\mathbf{d}_{\mathbf{n}}\mathbf{d}_{\mathbf{n}}\mathbf{f}_{\mathbf{n}}\mathbf{f}_{\mathbf{n}}$  - Same wind encoding procedures apply.

## **VERTICAL WIND SHEAR DATA:** $4v_bv_bv_av_a$

Identifier: 4 – Data for vertical wind shear follow.

Identifier:  $\mathbf{v_b}\mathbf{v_b}$  – Absolute value of vector difference between max wind and wind 3000 feet BELOW the level of max wind, reported to the nearest knot. Use "//" if missing and a 4 is reported. A vector difference of 99 knots or more is reported with the code figure "99".

Identifier:  $v_a v_a$  – Absolute value of vector difference between max wind and wind 3000 feet above the level of max wind, reported to the nearest knot. Use "//" if missing and a 4 is reported. A vector difference of 99 knots or more is reported with the code figure "99".

## SOUNDING SYSTEM INDICATION, RADIOSONDE/ SYSTEM STATUS, LAUNCH TIME: 31313 s<sub>r</sub>r<sub>a</sub>r<sub>a</sub>s<sub>a</sub>s<sub>a</sub> 8GGgg

Identifier:  $\mathbf{s_r} \mathbf{r_a} \mathbf{r_a} \mathbf{s_a} \mathbf{s_a}$  - Sounding system indicator, radiosonde/ system status:  $\mathbf{s_a} \mathbf{r_a} \mathbf{r_a} \mathbf{s_a} \mathbf{s_a}$ 

Identifier:  $s_a$  - Solar and infrared radiation correction (0 - no correction)

Identifier:  $\mathbf{r_a}\mathbf{r_a}$  - Radiosonde/sounding system used (96 - Descending radiosonde)

Identifier:  $s_a s_a$  - Tracking technique/status of system used (08 - Automatic satellite navigation)

Identifier: **8GGgg** – Launch time Identifier: **8** – Indicator group Identifier: **GG** – Time in hours Identifier: **gg** – Time in minutes

## ADDITIONAL DATA GROUPS: 51515 101XX 0P,P,P,P

Identifier: **51515** – Additional data in regional code follow

Identifier: 10166 – Geopotential data are doubtful between the following levels  $OP_nP_nP_nP_n$ . This code figure is used

only when geopotential data are doubtful from one level to another.

Identifier: 10167 – Temperature data are doubtful between the following levels  $0P_nP_nP_nP_n$ . This code figure shall be reported when only the temperature data are doubtful for a portion of the descent. If a 10167 group is reported a 10166 will also be reported. EXAMPLE: Temperature is doubtful from 540mbs to 510mbs. SLP is 1020mbs. The additional data groups would be: 51515 10166 00251 10167 05451.

Identifier: 10190 – Extrapolated altitude data follows:

When the sounding begins within 25mbs below a standard surface, the height of the surface is reported in the format 10190 P<sub>n</sub>P<sub>n</sub>h<sub>n</sub>h<sub>n</sub>h<sub>n</sub>. The temperature group is not reported. EXAMPLE: Assume the release was made from 310mbs and the 300mb height was 966 decameters. The last reported standard level in Part A is the 400mb level. The data for the 300mb level is reported in Part A and B as 1019030966.

When the sounding does not reach surface, but terminates within 25mbs of a standard surface, the height of the standard surface is reported in Part A of the code in standard format and also at the end of Part A and Part B of the code in the format as **10190** P<sub>n</sub>P<sub>n</sub>h<sub>n</sub>h<sub>n</sub>h<sub>n</sub>. EXAMPLE: Assume termination occurred at 980mbs and the extrapolated height of the 1000mb level was 115 meters. The 1000mb level would be reported in Part A of the code as 00115 ///// ///// and in Part B as 10190 00115.

Identifier: 10191 – Extrapolated surface pressure precedes. Extrapolated surface pressure is only reported when the termination occurs between 850mbs and the surface. Surface pressure is reported in Part A as  $99P_0P_0P_0$  ///// and in Part B as  $00P_0P_0P_0$  /////. When surface pressure is extrapolated the 10191 group is the last additional data group reported in Part B.

#### AIRCRAFT AND MISSION IDENTIFICATION: 61616 AFXXX XXXXX XXXXX OB X

Identifier: **61616** – Aircraft and mission identification data follows.

Identifier: **AFXXX** – The identifier AF for U.S. Air Force and the last three digits of the aircraft's tail number.

Identifier: XXXXX XXXXX – The identifier for the type of mission being flown.

If a training mission the mission identifier is **WXWXA TRAIN.** The fifth letter "A" is the only character that could possibly change. The "A" defining that the flight originated in the Atlantic basin. The letter "C" identifies the Central Pacific area and the letter "E" identifies the Eastern Pacific.

If an operational storm mission: the first two numbers Identifier the number of times an aircraft has flown this system and the second two numbers Identifier the system number. The last character again identifies the basin flown. The name of the storm would replace TRAIN. EXAMPLE: AF968 0204A MARIE – Aircraft number 50968, this was the second flight into this system and the system was the fourth of the season. The system reached tropical storm strength and was named MARIE.

Identifier: **OB 14** – The observation (both vertical and horizontal) number as transmitted from the aircraft.

#### **NATIONALLY DEVELOPED CODES: 62626**

Identifier: **62626** – This is the remarks section. Only the remarks EYE, EYEWALL XXX, MXWNDBND XXX, or RAINBAND will be used. If the remarks EYEWALL is used it will be followed by the radian to the eye center.

Identifier: **SPL XXXXNXXXXXW** - Impact location of the sonde based on its last GPS position. The splash location will be recorded automatically by computer.

Identifier: **LAST WND XXX** - Height of the last reported wind. If a surface wind is reported the Last Wind remark is omitted. XXX will never be less than 13 meters

Identifier: **MBL WND dddff** - The mean boundary level wind. The mean wind in the lowest 500 meters of the sounding

Identifier: **AEV XXXXX** - This is the software version being used for the sounding.

Identifier: **DLM WND ddfff bbbttt** - The Deep Layer Mean wind. It is the average wind over the depth of the sounding. Where ddfff is the wind averaged from the first to the last available wind (these would correspond to the first and last significant levels for wind); ttt is the pressure at the top of the layer, and bbb is the pressure at the bottom of the layer (in whole mbs, with thousands digit omitted).

Identifier: **WL150 ddfff zzz** - Average wind over the lowest available 150 m of the wind sounding. Where ddfff is the mean wind over the 150 m layer centered at zzz m.

## PART ALPHA (B)

# DATA FOR SIGNIFICANT TEMPERATURE AND RELATIVE HUMIDITY LEVELSSIGNIFICANT ISOBARIC LEVELS: $n_0n_0P_0P_0P_0 T_0T_0T_0D_0D_0$

## IDENTIFICATION LETTERS: M<sub>J</sub>M<sub>J</sub>

Identifier:  $M_{I}M_{I}$  - Identifier for Part B of the report.

## DATE/TIME GROUP: YYGG8

Identifier: **YY** - Date group Identifier: **GG** - Time group

Identifier: 8 - Indicator for the use of satellite navigation for windfinding.

LATTITUDE: 99L<sub>a</sub>L<sub>a</sub> (Same as Part A)

**LONGITUDE:**  $Q_cL_oL_oL_oL_o$  (Same as Part A)

MARSDEN SQUARE: MMMU<sub>la</sub>U<sub>lo</sub> (Same as Part A)

## SEA LEVEL PRESSURE: n<sub>0</sub>n<sub>0</sub>P<sub>0</sub>P<sub>0</sub>P<sub>0</sub> T<sub>0</sub>T<sub>0</sub>T<sub>0</sub>D<sub>0</sub>D<sub>0</sub>

Identifier: nono – Indicator for number of level starting with surface level. Only surface will be numbered as "00".

Identifier:  $P_0P_0P_0$  Indicator for pressure of specified levels in whole millibars (thousands digit omitted)

Identifier:  $T_0T_0T_0$ —Tens and digits of air temperature (not rounded off) in degrees Celsius, at specified levels beginning with surface.

Identifier:  $\mathbf{D_0D_0}$  – Dewpoint depression at standard isobaric surfaces beginning with surface level. Encoded the same as Part A.

**FOR STORM DROPS ONLY.** If SLP is less than 950mb encode the 1000mb group as 00/// ///// .When the SLP is between 950mb and 999mb encode 1000mb as 00PoPoPo //// (500 meters are added to height below surface).

## DATA FOR SIGNIFICANT WIND LEVELS: $n_0 n_0 P_0 P_0 P_0 d_0 d_0 f_0 f_0 f_0$

Identifier:  $\mathbf{n}_0 \mathbf{n}_0$  – Number of level starting with surface level. Only surface will be numbered as "00".

Identifier:  $P_0P_0P_0$  – Pressure at specified levels in whole millibars.

Identifier:  $\mathbf{d}_{0}\mathbf{d}_{0}$  – True direction from which wind is blowing rounded to nearest 5 degrees. Report hundreds and tens

digits. The unit digit (0 or 5) is added to the hundreds digit of wind speed.

Identifier:  $\mathbf{f}_{0}\mathbf{f}_{0}\mathbf{f}_{0}$  – Wind speed in knots. Hundreds digit is sum of speed and unit digit of direction, i.e.  $29\underline{5}^{\circ}$  at 125 knots encoded as  $29\underline{6}25$ .

Same notes in Part A apply.

**31313**, **51515**, **61616**, **62626** – Repeated from Part A.

## FIGURE G-4. EXAMPLE TEMP DROP MESSAGE FOR TROPICAL CYCLONES

**UZNT13 KNHC 061851** 

XXAA 56187 99251 70786 08158 99990 26444 //// 00540 26247 13070 92827

22856 12565 85560 17834 13075 70200 13045 13585 88999 77999

31313 09608 81828

51515 10166 00270

61616 AF968 0204A MARIE OB 14

62626 MXWNDBND SPL 2525N07835W LST WND 012 MBL WND 13065

AEV 20200 DLM WND 13075 990699 WL150 13070 843

XXBB 56188 99251 70786 08158 00006 26444 11000 25841 22991 24657 33860

18233 44719 15657 55699 13045

21212 00990 //// 11983 13570 22959 13065 33865 12560 44787 13075 55719

13575 66699 13585

31313 09608 81828

51515 10166 00270

61616 AF968 0204A MARIE OB 14

62626 MXWNDBND SPL 2525N07835W LST WND 012 MBL WND 13065

AEV 20200 DLM WND 13075 990699 WL150 13070 843

## **APPENDIX H**

## WSR-88D OPERATIONS PLAN FOR TROPICAL CYCLONE EVENTS

In order to perform radar center-fixing and obtain other diagnostic information, TPC/NHC must obtain radar products from WSR-88D sites in the area of landfall. As a tropical cyclone approaches, software commands must be issued at the site, using the Unit Control Position (UCP), in order for TPC/NHC to obtain the necessary products. To facilitate this process, TPC/NHC, in cooperation with the NWS Weather Forecast Office, Melbourne, and the NEXRAD Radar Operations Center (ROC), has developed an operations plan for use during tropical cyclone events.

The latest addition can be found on the OFCM web site at:

http://www.ofcm.gov/homepage/text/pubs.htm.

## APPENDIX I

## TELEPHONE AND TELETYPE LISTING

## DEPARTMENT OF COMMERCE

AGENCY	LOCATION	$TTY^1$	TELEPHONE
Alternate NHC (NCEP, HPC)	Camp Springs, MD	В	COM 301-763-8201
AOC	Tampa Bay, FL		COM 813-828-3310
CPHC - Forecaster and Warning Desk - Admin - Director - Operations	Honolulu, HI	В	COM 808-973-5284 COM 808-973-5270 COM 808-973-5272 FAX 808-973-5281
CPHC Satellite Coordinator	Honolulu, HI	В	COM 808-973-5285
NWSO Tiyan, Guam Forecast Warning Desk	Tiyan, Guam		COM 671-471-7398
NDBC - Operations Branch	SSC, MS		COM 228-688-7720
NESDIS Satellite Analysis Branch	Camp Springs, MD	В	COM 301-763-8444
NHC	Miami, FL	AB	COM 305-229-4415
TAFB Lead Forecaster (TPC/NHC)	Miami, FL	AB	COM 305-229-4425
Hydrometeorological Prediction Center (HPC)	Camp Springs, MD	В	COM 301-763-8201
NCEP Senior Duty Met (Data QC)	Camp Springs, MD	В	COM 301-763-8298
NWS Hydrometeorological Services Core (Headquarters)	Silver Spring, MD		COM 301-713-1858 ext. 108 FAX 301-713-1520
	ANTER DED A DEL CENTRAL		FAX 301-/13-1320
	INTERDEPARTMENTAL		
OFCM	Silver Spring, MD		COM 301-427-2002 DSN 851-1460

<sup>&</sup>lt;sup>1</sup> A AWDS

B AWIPS

## DEPARTMENT OF DEFENSE

AGENCY	LOCATION	TTY	TELEPHO	ONE
AFWA	Offutt AFB, NE	AB	COM DSN	402-294-2586 271-2586
CARCAH OLA, 53 WRS	Miami, FL	A	COM DSN	305-229-4474 434-3420
FACSFAC VACAPES OAC	Oceana, VA		COM DSN	804-433-1233 433-1233
FACSFAC Roosevelt Roads	Roosevelt Roads, PR		COM DSN 83	787-865-7007 1-7007/5202/5203
17 OWS/WXJ (Satellite Analyst)	Pearl Harbor, HI	A	COM DSN	808-471-3533 471-3533
325 OSS/OSW (Southeast Air Defense Sector/WE)	Tyndall AFB, FL	A	COM DSN	904-283-2845 523-2845
Keesler AFB Command Post	Keesler AFB, MS		COM DSN	228-377-4330 597-4330
NAVLANTMETOCCEN	Norfolk, VA		COM 7 DSN	57-444-7583/7750 564-7583/7750
JTWC (Typhoon Duty Officer)	Pearl Harbor, HI	A	COM	808-474-2320
Fleet Numerical Meteorology and Oceanography Center (FNMOC) (Alternate JTWC)	Monterey, CA		COM DSN	831-656-4325 878-4325
53 WRS/DO	Keesler AFB, MS	A	COM DSN	228-377-2409 597-2409
53 WRS (Office)	Keesler AFB, MS		COM DSN	228-377-3207 597-3207
53 WRS (Alternate CARCAH)	Keesler AFB, MS	A	COM DSN	228-377-1939 597-1939
			2511	57. 1757

	ARTCC		ARTCC PHONE DIRECTOR	Y
	ID	TMO	ADMINISTRATION	WATCH DESK OPERATIONS MANAGER
ANCHORAGE	ZAN	907-269-1108	907-269-1137	907-269-1103
ALBUQUERQUE	ZAB	505-856-4547	505-856-4500	505-856-4500
CHICAGO	ZAU	630-906-8445	630-906-8220	630-906-8341
BOSTON	ZBW	603-879-6666	603-879-6638	603-879-6655
WASHINGTON	ZDC	703-771-3471	703-771-3440	703-771-3470
DENVER	ZDV	303-651-4540	303-651-4101	303-651-4248
FT. WORTH	ZFW	817-858-7520	817-858-7500	817-858-7503
HOUSTON	ZHU	281-230-5530	281-230-5600	281-230-5560
INDIANAPOLIS	ZID	317-247-2267	317-247-2231	317-247-2242
JACKSONVILLE	ZJX	904-549-1570	904-549-1414	904-549-1537
KANSAS CITY	ZKC	913-254-8502	913-254-8403	913-791-8500
LOS ANGELES	ZLA	661-265-8250	661-265-8215	661-265-8205
SALT LAKE CITY	ZLC	801-320-2580	801-320-2500	801-320-2560
MIAMI	ZMA	305-716-1736	305-716-1500	305-716-1588
MEMPHIS	ZME	901-368-8250	901-368-8103	901-368-8234
MINNEAPOLIS	ZMP	651-463-5517	651-463-5510	651-463-5580
NEW YORK	ZNY	631-468-1010	631-468-1001	631-468-5959
OAKLAND	ZOA	510-745-3812	510-745-3301	510-745-3331
CLEVELAND	ZOB	440-774-0319	440-774-0320	440-774-0426
SEATTLE	ZSE	253-351-3525	253-351-3500	253-351-3520
ATLANTA	ZTL	770-210-7697	770-210-7600	770-210-7622
HONOLULU	HNL	N/A	808-840-6100	808-840-6201
SAN JUAN	SJU		787-253-8707	787-253-8664/5
TORONTO	YYZ		905-676-4590/1/2	Note:
MONTREAL	YUL		514-633-3211	TMO - Traffic Management Officer
MONCTON	YOM		506-867-7176	Area Manager - Watch
WINNIPEG	YWG		204-983-8337	Supervisor
EDMONTON	YEG		780-890-8304/5	ARTCC - Air Route Traffic Control Center
GANDER	YQX		709-651-5225	Canadian ACC - Area Control
VANCOUVER	YVR		604-775-9601/6	Centre

AIR TRAFFIC TACTICAL OPERATIONS ATT-100 COM 703-904-4403
AIR TRAFFIC MANAGEMENT SERVICE COM 703-904-4401
AIR TRAFFIC CONTROL 800-333-4286
SYSTEM COMMAND CENTER - ATT 2

HERNDON, VA.

CENTRAL ALTITUDE 703-904-4427

RESERVATION FUNCTION (CARF) DSN 725-3331/725-3333

NATIONAL NOTAM OFFICE

HERNDON, VA 703-904-4557

ATCSCC NATIONAL OPERATIONS 703-904-4525/703-904-4953

MANAGER (NOM) 800-333-4286 MILITARY USE ONLY

## CANADIAN OFCF (ARU)

ADMIN HOURS 613-998-6583

TELECONFERENCE 613-954-7425

613-957-6390

ARU OPS (24 HRS) 613-957-6343 (ATCSCC OF CANADA) 613-992-9740

> 613-992-7940 613-992-9751

ARU FAX 613-957-6412

## CENTER WEATHER SERVICE UNITS (CWSU) in FAA Coastal Facilities

Boston ARTCC	603-879-7698
New York ARTCC	631-468-1083
Washington ARTCC	703-771-3480
Jacksonville ARTCC	904-549-1839
Miami ARTCC	305-716-1635
Houston ARTCC	281-230-5676
Los Angeles ARTCC	661-265-8258
Oakland ARTCC	510-745-3457
Seattle ARTCC	253-351-3741
Anchorage ARTCC	907-269-1145

## APPENDIX J

## PHONETIC PRONUNCIATION LISTING

## **CARIBBEAN BASIN**

Abaco AB-a-KO ang-GWIL-a Anguilla Antigua an-TEE-gua an-TILL-leez Antilles Aruba ah-ROO-ba uh-ZOHRZ Azores Bahamas ba-HAHM-ahs Barahona ba-ra-HO-na bar-BOO-dah Barbuda Barranquilla bahr-rahn-KEE-yah Basse-Terre baha-TER Bermuda ber-MYOO-da Biloxi bi-LUX-ee Bimini BIM-i-ni Bonaire ba-NAIR kahp ah-ee-SYAN Cap Haitien Caracas kah-RAH-kahs Caribbean kar-a-BE-an Castries KAS-tree kay-MAHN

Cayman Charlotte Amalie SHAR-lot a-MAHL-ye Cozumel koh-soo-MEL koor-a-SOH Curacao Dominica dom-i-NEE-ka Eleuthera el-OO-thera Exuma ek-SOO-ma Flores FLO-rish Fort de France for-de-FRAHCS Grenada gre-NAY-dah GWAH-deh-loop Guadaloupe Guatemala gwaht-eh-MAH-la LEE-ward Leeward

Maracaibo mar-a-KYE-boh mah-rah-KYE Maracay Marigot ma-ree-GOH Mayaguez may-yah-GWAYS MAY-re-thah Merida Miami mye-AM-ee Montego mon-TEE-go Montserrat mont-se-RAT Nicaragua nik-a-RAH-gwah OH-cho REE-os Ocho Rios Oranjestad o-RAHN-yuh-stat par-a-MAR-i-boh Paramaribo Parguera par-GWER-a Pointe-a-Pitre pwan-ta-PEE-tr PON-sa Ponce port-oh-PRINS Port-au-Prince

Saba SAH-ba Sao Miguel (Azores) soun ME-gel SAINT croy St. Croix St. Lucia SAINT LOO-she-a soo-free-AR Soufriere Surinam SOOR-i-nam tam-PEE-ko Tampico TAY-lah Tela Tobago to-BAY-go Yucatan yoo-ka-TAN

## APPENDIX K

## **ACRONYMS/ABBREVIATIONS**

#### -A-

AB Data type header for Tropical Weather Outlook

ADWS Automatic Digital Weather Switch

AFB Air Force Base

AFOS Automation of Field Operations and Services

AFRC Air Force Reserve Command

AFSATCOM Air Force Satellite Communications System

AFWA Air Force Weather Agency
AIM Airman's Information Manual

AMOS Automated Meteorological Observing Station

AMSU Advanced Microwave Sounding Unit AOC Aircraft Operations Center (NOAA) APT Automatic Picture Transmission

ARGOS Argos, Inc., a French data collection system

ARSA Airport Radar Service Area
ARTCC Air Route Traffic Control Center
ARWO Aerial Reconnaissance Weather Officer

APUP Associated Principal User Processor (WSR-88D)

ASDL Aircraft-to-Satellite Data Link

ATC Air Traffic Control

ATCSCC Air Traffic Control System Command Center AVHRR Advanced Very High Resolution Radiometer AWDS Automated Weather Distribution System

AWIPS Advanced Weather Interactive Processing System

AWN Automated Weather Network

-C-

CARCAH Chief, Aerial Reconnaissance Coordination, All Hurricanes

CARF Central Altitude Reservation Function

C.I. Current Intensity

C-MAN Coastal-Marine Automated Network

COM Commercial (telephone)
CONUS Continental United States

CPHC Central Pacific Hurricane Center

EC degree/degrees Celsius

-D-

DA Daylight Ascending
DCS Data Collection System
deg degree (latitude or longitude)

Det detachment

DMSP Defense Meteorological Satellite Program

DOC Department of Commerce
DOD Department of Defense
DOT Department of Transportation

DPTD departed

DROP dropsonde/dropwindsonde

DSN Defense Switched Network (formerly AUTOVON)

DTG date/time group

-E-

EDT Eastern Daylight Time
ESA European Space Agency
ETA Estimated Time of Arrival
ETD Estimated Time of Departure

-F-

FAA Federal Aviation Administration

FACSFAC Fleet Aerial Control and Surveillance Facility

FCM Federal Coordinator for Meteorological Services and Supporting

Research

FCMSSR Federal Committee for Meteorological Services and Supporting

Research

FCST forecast
FCSTR forecaster
FL flight level
FLT LVL flight level

FMH Federal Meteorological Handbook

FNMOC Fleet Numerical Meteorology and Oceanography Center (USN)

t foot/feet

FTS Federal Telephone System

-G-

GAC Global Area Coverage

GOES Geostationary Operational Environmental Satellite
GMDSS Global Maritime Distress and Safety System
GMS Geostationary Meteorological Satellite
GTS Global Telecommunications System

HA High Accuracy
HD High Density

HDOB High Density Observation

HF High Frequency

hPa hectopascal/hectopascals

h hour/hours

HLS Hurricane Local Statement

HNL Honolulu (CPHC)

HPC Hydrometeorological Prediction Center (NCEP)

HRD Hurricane Research Division (NOAA/OAR/ERL/AOML)

HRPT High Resolution Picture Transmission

-I-

ICAO International Civil Aviation Organization

ICMSSR Interdepartmental Committee for Meteorological Services and

Supporting Research

ID identification

IFR Instrument Flight Rules

INIT initials IR Infrared

IWRS Improved Weather Reconnaissance System

-J-

JTWC Joint Typhoon Warning Center

-K-

km kilometer/kilometers

KBIX ICAO identifier for Keesler AFB, MS

KMIA ICAO identifier for Miami, FL

KMKC ICAO identifier for Kansas City, MO WSFO KNEW ICAO identifier for New Orleans, LA WSFO

KNHC ICAO identifier for the Tropical Prediction Center/National

Hurricane Center, Miami, FL

KSFO ICAO identifier for San Francisco, CA

kt knot/knots

KWAL ICAO identifier for Wallops Island, VA

-L-

LAC Local Area Coverage

LF Light Fine (satellite data terminology)

LI Long Island

LS Light Smooth (satellite data terminology)

m meter/meters

MANOP communications header

MAX maximum

METEOSAT European Space Agency geostationary meteorological satellite

min/MIN minute

MINOB Minute Observation

MOU Memorandum of Understanding

mph mile/miles per hour

MVMT movement

-N-

NAPUP Non-associated Principal User Processor (WSR-88D)

NASA National Aeronautics and Space Administration

NAVLANTMETOCCEN
NAVLANTMETOCDET
NAVLANTMETOCFAC
NAVLANTMETOCFAC
NAVMETOCCOM
Naval Atlantic Meteorology and Oceanography Detachment
Naval Atlantic Meteorology and Oceanography Facility
Naval Meteorology and Oceanography Command

NAVOCEANO Naval Oceanographic Office

NAVPACMETOCCEN
NAVTRAMETOCFAC
NCEP
Naval Pacific Meteorology and Oceanography Center
Naval Training Meteorology and Oceanography Facility
National Centers for Environmental Prediction (NOAA/NWS)

NCO NCEP Central Operations NDBC National Data Buoy Center

NESDIS National Environmental Satellite, Data, and Information Service

NFDC National Flight Data notice to airman Center

NHC National Hurricane Center

NHOP National Hurricane Operations Plan

NLT Not Later Than nautical miles

NOAA National Oceanic and Atmospheric Administration

NOM National Operations Manager (FAA)

NSC NOAA Science Center

NSTL National Space Technology Laboratories (NASA)

NWS National Weather Service

**-O-**

OAC Oceanic Aircraft Coordinator (USN)

OB observation

OFCM Office of the Federal Coordinator for Meteorological Services and

Supporting Research

*OPC Ocean Prediction Center (NCEP)* 

OSDPD Office of Satellite Data Processing and Distribution (NESDIS)

OSF Operational Support Facility (WSR-88D)
OSS Operations Support Squadron (USAF)

PA Public Affairs

PANC ICAO identifier for Anchorage, AK
PCN Position Confidence Number
PHFO ICAO identifier for Honolulu, HI

POD Plan of the Day

POES Polar Orbiting Environmental Satellite
PRF pulse repetition frequency (WSR-88D)

-R-

RECCO Reconnaissance Code

RECON reconnaissance REQT requested

RPS routine product set (WSR-88D)

RSMC Regional/Specialized Meteorological Center (WMO)

-S-

SAB Satellite Analysis Branch

SFC surface

SFDF Satellite Field Distribution Facility

SLP Sea Level Pressure

SSM/I Special Sensor Microwave Imager (DMSP)
SSM/T Special Sensor Microwave Temperature Sounder

SST Sea Surface Temperature

SPC Storm Prediction Center (NCEP) SVD Supplementary Vortex Data

-T-

TAFB Tropical Analysis Forecast Branch (TPC)

TCA Aviation Tropical Cyclone Advisory

TCD Tropical Cyclone Discussion

TCPOD Tropical Cyclone Plan of the Day

TD Tropical Depression

TEMP temperature TEMP temporary

TEMP DROP Dropwindsonde Code

TF Thermal Fine takeoff

TMO Traffic Management Officer in air route centers and towers

T-number Tropical classification number

TOVS TIROS-N Operational Vertical Sounder

TPC Tropical Prediction Center

TS Thermal Smooth

TWO Tropical Weather Outlook

UCP unit control position (WSR-88D)

UHF Ultra High Frequency

US/U.S. United States

USAF United States Air Force USCG United States Coast Guard

USN United States Navy

UTC Universal Coordinated Time

-V-

VAS VISSR Atmospheric Sounder

VCP volume coverage pattern (WSR-88D)

VDM Vortex Data Message

VDUC VAS Data Utilization Center

VIS Visible

VISSR Visible and Infrared Spin Scan Radiometer
VMI velocity measurement increment (WSR-88D)
VTPR Vertical Temperature Profile Radiometer

-W-

WEFAX Weather Facsimile WESTPAC Western Pacific

WMO World Meteorological Organization

WND wind

WO Data type header for special tropical disturbance statements

WRS Weather Reconnaissance Squadron

WS Weather Squadron

WSD Wind Speed and Direction (data buoy)
WSEO Weather Service Forecast Office

WSFO Weather Service Forecast Office

WSR-88D Weather Surveillance Radar-1988 Doppler WT Data type header for hurricane bulletins

WW Data type header for subtropical storm bulletins

-X-

XMTD transmitted

-**Z**-

Z Zulu (UTC)

#### APPENDIX L

#### **GLOSSARY**

-A-

**Agency**. Any Federal agency or organization participating in the tropical cyclone warning service.

**Airport Radar Service Area** (ARSA). Regulatory airspace surrounding designated airports wherein ATC provides radar vectoring and sequencing on a full-time basis for all IFR and VFR aircraft. The service provided in an ARSA is called ARSA Service which includes: IFR/IFR-standard IFR separation; IFR/VFR-traffic advisories and conflict resolution; and VFR/VFR-traffic advisories and, as appropriate, safety alert. The Airman's Information Manual (AIM) contains an explanation of ARSA. The ARSA's are depicted on VFR aeronautical charts.

**Air Traffic Control System Command Center** (ATCSCC). The facility responsible for the real-time command, control, and oversight of air traffic activity within the National Airspace System. The ATCSCC is a 24 hour a day, 7 day a week operation.

**Area Manager**. Supervisor in charge of air route traffic control center or airport tower, shift to shift.

-C-

**Center Fix**. The location of the center of a tropical or subtropical cyclone obtained by means other than reconnaissance aircraft penetration. See also Vortex Fix.

**Controlled Airspace**. An airspace of defined dimensions within which air traffic control service is provided to IFR flights and to VFR flights in accordance with the airspace classification.

- a. Controlled airspace is a generic term that covers Class A, Class B, Class C, Class D, and Class E airspace.
- b. Controlled airspace is also that airspace within which all aircraft operators are subject to certain pilot qualifications, operating rules, and equipment requirements in FAR Part 91 (for specific operating requirements, please refer to FAR Part 91). For IFR operations in any class of controlled airspace, a pilot must file an IFR flight plan and receive an appropriate ATC clearance. Each Class B, Class C, and Class D airspace area designated for an airport contains at least one primary airport around which the airspace is designated (for specific designations and descriptions of the airspace classes, please refer to FAR Part 71).

c. Controlled airspace in the United States is designated as follows:

**CLASS A**: Generally, that airspace from 18,000 feet MSL up to and including FL 600, including the airspace overlying the waters within 12 nautical miles of the coast of the 48 contiguous States and Alaska. Unless otherwise authorized, all persons must operate their aircraft under IFR.

**CLASS B**: Generally, that airspace from the surface to 10,000 feet MSL surrounding the nations's busiest airports in terms of airport operations or passenger enplanements. The configuration of each Class B airspace area is individually tailored and consists of a surface area and two or more layers (some Class B airspaces areas resemble upside-down wedding cakes), and is designed to contain all published instrument procedures once an aircraft enters the airspace. An ATC clearance is required for all aircraft to operate in the area, and all aircraft that are so cleared receive separation services within the airspace. The cloud clearance requirement for VFR operations is "clear of clouds."

**CLASS** C: Generally, that airspace from the surface to 4,000 feet above the airport elevation (charted in MSL) surrounding those airports that have an operational control tower, are serviced by a radar approach control, and that have a certain number of IFR operations or passenger enplanements. Although the configuration of each Class C area is individually tailored, the airspace usually consists of a surface area with a 5 nautical mile (NM) radius, an outer circle with a 10 NM radius that extends from 1,200 feet to 4,000 feet above the airport elevation and an outer area. Each person must establish two-way radio communications with the ATC facility providing air traffic services prior to entering the airspace and thereafter maintain those communications while within the airspace. VFR aircraft are only separated from IFR aircraft within the airspace. (See OUTER AREA).

**CLASS D**: Generally, that airspace from the surface to 2,500 feet above the airport elevation (charted in MSL) surrounding those airports that have an operational control tower. The configuration of each Class D airspace area is individually tailored and when instrument procedures are published, the airspace will normally be designed to contain the procedures. Arrival extensions for instrument approach procedures may be Class D or Class E airspace. Unless otherwise authorized, each person must establish two-way radio communications with the ATC facility providing air traffic services prior to entering the airspace and thereafter maintain those communications while in the airspace. No separation services are provided to VFR aircraft.

**CLASS E**: Generally, if the airspace is not Class A, Class B, Class C, or Class D, and it is controlled airspace, it is Class E airspace. Class E airspace extends upward from either the surface or a designated altitude to the overlying or adjacent controlled airspace. When designated as a surface area, the airspace will be configured to contain all instrument procedures. Also in this class are Federal airways, airspace beginning at either 700 or 1,200 AGL used to transition to/from the terminal or en route environment, en route domestic, and offshore airspace areas designated below 18,000 feet MSL. Unless

designated at a lower altitude, Class E airspace begins at 14,500 MSL over the United States, including that airspace overlying the waters within 12 nautical miles of the 48 contiguous States and Alaska, up to, but not including 18,000 MSL, and the airspace above FL 600.

**Cyclone**. An atmospheric closed circulation rotating counter-clockwise in the Northern Hemisphere.

-E-

**Extratropical cyclone**. A synoptic scale low pressure system whose primary energy source is baroclinic.

**Eye**. The relatively calm center of the tropical cyclone that is more than one half surrounded by wall cloud.

**Eye Wall**. An organized band of cumuliform clouds immediately surrounding the center of a tropical cyclone. Eye wall and wall cloud are used synonymously.

-H-

**High Density/High Accuracy (HD/HA) Data**. Those data provided by automated airborne systems--WP-3s or WC-130s equipped with the Improved Weather Reconnaissance System.

**Hurricane/Typhoon**. A warm-core tropical cyclone in which the maximum sustained surface wind speed (1-min mean) is 64 kt (74 mph) or more.

**Hurricane Season**. The portion of the year having a relatively high incidence of hurricanes. The seasons for the specific areas are as follows:

7 Atlantic, Caribbean,
 and the Gulf of Mexico
 7 Eastern Pacific
 7 Central Pacific
 June 1 to November 30
 June 1 to November 30
 June 1 to November 30

**Hurricane Warning Offices**. The designated hurricane warning offices follow:

- 7 Tropical Prediction Center/National Hurricane Center, Miami, Florida
- 7 Central Pacific Hurricane Center, Honolulu, Hawaii

**Hurricane Warning**. A warning that sustained winds of 64 kt (74 mph) or higher associated with a hurricane are expected in a specified coastal area in 24 hours or less. A hurricane warning can remain in effect when dangerously high water or a combination of dangerously high water and exceptionally high waves continue, even though winds may be less than hurricane force.

**Hurricane Watch**. An announcement for specific coastal areas that a hurricane or an incipient hurricane condition poses a possible threat, generally within 36 hours.

-I-

**ICAO-Controlled Airspace**. An airspace of defined dimensions within which air traffic control service is provided to IFR flights and to VFR flights in accordance with the airspace classification. (*Note: Controlled airspace is a generic term which covers Air Traffic Service airspace Classes A, B, C, D, and E).* 

-M-

**Major Hurricane**. A "major" hurricane is one that is classified as a Category 3 or higher.

**Maximum 1-Min Sustained Surface Wind**. When applied to a particular weather system, refers to the highest 1-minute average wind (at an elevation on 10 meters with an unobstructed exposure) associated with that weather system at a particular point in time.

**Micronesia**. An area defined by the Commonwealth of the Northern Marianas Islands, the Republic of Palau, the Federated States of Micronesia, and the Republic of the Marshall Islands.

Miles. The term "miles" used in this plan refers to nautical miles (nm) unless otherwise indicated.

**Mission Identifier**. The nomenclature assigned to tropical and subtropical cyclone aircraft reconnaissance missions for weather data identification. It's an agency-aircraft indicator followed by a Chief, Aerial Reconnaissance Coordination, All Hurricanes (CARCAH) assigned mission-system indicator.

-N-

**National Operations Manager**. Supervisor in charge of the overall operation of the Air Traffic Control System Command Center.

-P-

**Present Movement**. The best estimate of the movement of the center of a tropical cyclone at a given time and at a given position. This estimate does not reflect the short-period, small-scale oscillations of the cyclone center.

**Reconnaissance Aircraft Sortie**. A flight that meets the requirements of the tropical cyclone plan of the day.

**Relocated**. A term used in an advisory to indicate that a vector drawn from the preceding advisory position to the latest known position is not necessarily a reasonable representation of the cyclone's movement.

-S-

**Storm Surge**. An abnormal rise in sea level accompanying a hurricane or other intense storm, and whose height is the difference between the observed level of the sea surface and the level that would have occurred in the absence of the cyclone. Storm surge is usually estimated by subtracting the normal or astronomic tide from the observed storm tide.

**Storm Tide**. The actual level of sea water resulting from the astronomic tide combined with the storm surge.

**Subtropical Cyclone**. A low pressure system that develops over subtropical waters that initially has a non-tropical circulation but in which some elements of tropical cyclone cloud structure are present.

**Subtropical Depression**. A subtropical cyclone in which the maximum sustained surface wind speed (l-min mean) is 33 kt (38 mph) or less.

**Subtropical Storm**. A non-frontal low pressure system that has characteristics of both tropical and extratropical cyclones.

- The most common type is an upper-level cold low with circulation extending to the surface layer and maximum sustained winds generally occurring at a radius of about 100 miles or more from the center. In comparison to tropical cyclones, such systems have a relatively broad zone of maximum winds that is located farther from the center, and typically have a less symmetric wind field and distribution of convection.
- A second type of subtropical cyclone is a mesoscale low originating in or near a frontolyzing zone of horizontal wind shear, with radius of maximum sustained winds generally less than 30 miles. The entire circulation may initially have a diameter of less than 100 miles. These generally short-lived systems may be either cold core or warm core.

**Super Typhoon**. A "super" typhoon is one that is classified as having winds of 130 kts (150 mph) or greater.

**Sustained Surface Wind**. The 1-minute averaged wind at the 10-meter elevation with an unobstructed exposure.

**Synoptic Surveillance** (formerly Synoptic Track). Weather reconnaissance mission flown to provide vital meteorological information in data sparse ocean areas as a supplement to existing surface, radar, and satellite data. Synoptic flights better define the upper atmosphere and aid in the prediction of tropical cyclone motion and intensity.

-T-

- **Traffic Management Specialist**. ATCSCC personnel responsible for the active management of traffic throughout the National Airspace System.
- **Tropical Cyclone**. A warm-core, non-frontal synoptic-scale cyclone, originating over tropical or subtropical waters, with organized deep convection and a closed surface wind circulation about a well-defined center.
- **Tropical Cyclone Plan of the Day.** A coordinated mission plan that tasks operational weather reconnaissance requirements during the next 1100 to 1100Z UTC day or as required, describes reconnaissance flights committed to satisfy both operational and research requirements, and identifies possible reconnaissance requirements for the succeeding 24-hour period.
- **Tropical Depression**. A tropical cyclone in which the maximum sustained surface wind speed (1-min mean) is 33 kt (38 mph) or less.
- **Tropical Disturbance**. A discrete tropical weather system of apparently organized convection--generally 100 to 300 mi in diameter--originating in the tropics or subtropics, having a nonfrontal migratory character, and maintaining its identity for 24 hours or more. It may or may not be associated with a detectable perturbation of the wind field.
- **Tropical Storm**. A tropical cyclone in which the maximum sustained surface wind speed (1-min mean) ranges from 34 kt (39 mph) to 63 kt (73 mph).
- **Tropical Storm Warning**. A warning for tropical storm conditions including sustained winds within the range of 39 to 73 mph (34 to 63 kt) that are expected in a specified coastal area within 24 hours or less.
- **Tropical Storm Watch**. An announcement that a tropical storm poses or tropical storm conditions pose a threat to coastal areas generally within 36 hours. A tropical storm watch should normally not be issued if the system is forecast to attain hurricane strength.

**Tropical Wave**. A trough or cyclonic curvature maximum in the trade-wind easterlies. The wave may reach maximum amplitude in the lower middle troposphere or may be the reflection of an upper tropospheric cold low or equatorial extension of a middle latitude trough.

**Tropical Weather System**. A designation for one of a series of tropical weather anomalies. As such, it is the basic generic designation, which in successive stages of intensification, may be classified as a tropical disturbance, wave, depression, storm, or hurricane.

**Typhoon/Hurricane**. A warm-core tropical cyclone in which the maximum sustained surface wind speed (l-min mean) is 64 kt (74 mph) or more.

-U-

**Uncontrolled Airspace** (Class G Airspace). That portion of the airspace that has not been designated as Class A, Class B, Class C, Class D, or Class E and within which Air Traffic Control has neither the authority nor the responsibility for exercising control over air traffic.

-V-

**Vortex Fix**. The location of the surface and/or flight level center of a tropical or subtropical cyclone obtained by reconnaissance aircraft penetration. See Center Fix, also.

-W-

**Wall Cloud.** An organized band of cumuliform clouds immediately surrounding the center of a tropical cyclone. Wall cloud and eye wall are used synonymously.

#### APPENDIX M

## **DISTRIBUTION**

### DEPARTMENT OF COMMERCE

#### NATIONAL OCEANIC AND ATMOSPHERIC ADMINISTRATION

Administration Office, Aircraft Operations Center (AOC)	20
Assistant Administrator for Satellite and Information Services (E)	2
Director, National Climatic Data Center (E/CC)	2
Chief, Library and Information Services Division (E/OC4)	4
Chief, Satellite Services Division (E/SP2)	1
Chief, Library Division MASC (MC5)	2
Assistant Administrator for Ocean Svcs and Coastal Zone Management (N)	1
Director, Office of Public Affairs, NOAA (PA)	2
Assistant Administrator for Oceanic and Atmospheric Research (R)	1
Director, Environmental Research Laboratories (R/E/FS)	4
Chief, International Programs (R/E/FS7)	2
Director, AOML Hurricane Research Division (R/E/AO)	5
Director, Program Development and Coordination Staff (R/PDC)	2
Assistant Administrator for Weather (W)	1
Director, National Data Buoy Center (W/DB)	6
Director, National Centers for Environmental Prediction (W/NP)	1
Director, Central Operations (W/NP1)	2
Director, Environmental Modeling Center (W/NP2)	1
Deputy Director, Environmental Modeling Center (W/NP2x1)	1
Director, Hydrometeorological Prediction Center (W/NP3)	2
Director, Marine Prediction Center (W/NP4)	2
Director, Tropical Prediction Center (W/NP8)	20
Director, Office of Hydrology (W/OH)	1
Director, Office of Meteorology (W/OM)	1
Chief, International Activities Division (W/IA)	1
Chief, Hydrometeorological Services Core (W/OM12)	20
Director, NWS Eastern Region (W/ER)	50
Director, NWS Central Region (W/CR)	16
Director, NWS Southern Region (W/SR)	56
Director, NWS Western Region (W/WR)	15
Director, NWS Pacific Region (W/PR)	15
NOAA Budget Officer, Office of Management and Budget	1

## DEPARTMENT OF DEFENSE

# OFFICE OF THE JOINT CHIEFS OF STAFF

Joint Staff/J3/ROD and JRC	2
UNIFIED/SPECIFIED COMMANDS	
USACOM/J335	1
USCENTCOM/J3-W	1
USCINCEUR/J3-OD-WE	1
USFORSCOM/FCJ2-WE	1
USCINCPAC/J316 (ENV.GP)	1
USCINCSO/SCJ3-SWO	1
USTRANSCOM/TCJ3/J4-OW	1
USSOCOM/SOJ3-W	1
USSOUTHCOM	1
DEPARTMENT OF THE AIR FORCE	
HQ USAF/XOW	3
HQ ACC/DOW	34
HQ AFMC/DOW	2
HQ AFSPC/DOW	5
HQ AFSOC/DOW	1
HQ AMC/DOW	10
HQ ANGRC/DOSW	48
HQ AOC/XPPD	1
HQ AETC/TTO	2
HQ AETC/DOTW	10
HQ AU/WE	1
HQ AFWA/XO	6
HQ AFCCC/TECH LIBRARY (DOL)	1
HQ PACAF/DOW	6
HQ USSTRATCOM/J-3615	2
HQ USAFE/DOOW	2
15 OSS/OSW	1
45 SPW/XP and SE	4
24 WS/CC	1
45 WS/CC	3
46 WS/CC	2
88 Weather Squadron	1
78 OSS/OSW	1
325 OSS/OSW	1
3395 TCHTG/TTKO	2

Phillips Laboratory/GPAS	1
SM-ALC/LHFBB	2 2
Det 13, 1st Weather Group	2
AFRC	
HQ USAF/REO	3
HQ AFRC/DOO	2
HQ AFRC/DOT	2
HQ 22AF/DOT/DOTA	2 3
403 WG/DO	
53 WRS	75
CARCAH (OL-A 53 WRS)	10
DEPARTMENT OF THE ARMY	
HQ Department of the Army/DAMI- POI	2
Topographic Engineering Center	1
COE/CEWES-CD-P	1
607th Weather Squadron	1
DEPARTMENT OF THE NAVY	
Commandant of the Marine Corps (DCS/Aviation)	12
Oceanographer of the Navy	2
NAVMETOCCOM	5
Commanding Officer, NAVOCEANO (N2513)	75
Commanding Officer, NAVLANTMETOCCEN	2
NAVPACMETOCCEN/JTWC, Pearl Harbor, HI	2
NAVLANTMETOCFAC Jacksonville	1
NAVTRAMETOCFAC Pensacola	1
CINCLANTFLT (N37)	2
CINCPACFLT (N3WX)	1
COMTHIRDFLT	1
COMFITMATAEWWINGLANT, NAS Oceana, VA	1
Commander, Naval Air Warfare Center, Weapons Division	2
Office of Naval Research (Code 1122MM)	2
NRL, Stennis Space Center, MS	1
NRL, Atmospheric Division, Monterey, CA	2
OPTEVFOR (Code 314)	1
Coastal System Station (Code 05W)	1
AFWTF Roosevelt Roads PR	1

# DEPARTMENT OF TRANSPORTATION

### FEDERAL AVIATION ADMINISTRATION

Air Trainc System Requirements Service ARS-1	1
Air Traffic System Requirements Service/Weather ARW-1	1
Air Traffic Operations ATO-1	3
Air Traffic Operations ATO-110	1
Air Traffic Operations ATO-120	3
Air Traffic Resource Management Program ATX-100/ATX-400	2
Air Traffic Control System Command Center (ATCSCC) ATO-200	9
FAA Regional Air Traffic Division Managers	
AAL-500 Anchorage	1
ACE-500 Kansas City	1
AEA-500 New York	1
AGL-500 Chicago	1
ANE-500 Boston	1
ANM-500 Seattle	1
ASO-500 Atlanta	1
ASW-500 Dallas/Fort Worth	1
AWP-500 Los Angeles	1
Albuquerque ARTCC	2
Atlanta ARTCC	3
Boston ARTCC	3
Honolulu ARTCC	3
Houston ARTCC	3
Jacksonville ARTCC	3
Los Angeles ARTCC	2
Memphis ARTCC	1
Miami ARTCC	3
New York ARTCC	3
Oakland ARTCC	2
San Juan ARTCC	3
Seattle ARTCC	2
Washington ARTCC	2
AMA-500, Oklahoma City, OK	1
AIA-100/AIA-200	3
AOP-4	1
APA-300	3
ARW-100/ARW-200	2
Houston AIFSS	3
Miami (QAS) AIFSS	2
New York AIFSS	1
San Juan AIFSS	2.

# U.S. COAST GUARD

Commandant, USCG Headquarters (G-NIO)	2
Commandant, USCG (FLAGPLOT)	1
Commander, Atlantic Area, USCG	2
Commander, Pacific Area, USCG	2
Commander, Maintenance and Logistics Command Atlantic	2
Commander, Maintenance and Logistics Command Pacific	1
Commander, First Coast Guard District	1
Commander, Fifth Coast Guard District	2 3
Commander, (RE) Seventh Coast Guard District	3
Commander, Eighth Coast Guard District	3
Commander, Eleventh Coast Guard District	1
Commander, Fourteenth Coast Guard District	2
Commanding Officer, USCG Air Station, Aquadilla, PR	1
Commanding Officer, USCG Air Station, Atlantic City, NJ	1
Commanding Officer, USCG Air Station, Kapolei, HI	1
Commanding Officer, USCG Air Station, Cape Cod, MA	1
Commanding Officer, USCG Air Station, Clearwater, FL	1
Commanding Officer, USCG Air Station, Corpus Christi, TX	1
Commanding Officer, USCG Air Station, Elizabeth City, NC	1
Commanding Officer, USCG Air Station, Kodiak, AK	1
Commanding Officer, USCG Air Station, McClellan AFB, CA	1
Commanding Officer, USCG Air Station, New Orleans, LA	1
Commanding Officer, USCG Air Station, North Bend, OR	1
Commanding Officer, USCG Air Station, Opa Locka, FL	1
Commanding Officer, USCG Air Station, San Diego, CA	1
Commanding Officer, USCG Air Station, Savannah, GA	1
Commanding Officer, USCG Air Station, Warrenton, OR	1
Commanding Officer, USCG Reserve Training Center	1
DEPARTMENT OF AGRICULTURE	
World Agriculture Outlook Board	1
DEPARTMENT OF ENERGY	
Office of Emergency Management	1
Office of Biological and Environmental Research	1
DEPARTMENT OF INTERIOR	
Bureau of Reclamation, Office of Liaison Engineering and Research	1

# DEPARTMENT OF STATE

Office of Advanced Technology	1
NATIONAL SCIENCE FOUNDATION	
Director, Meteorology Program Director, Atmospheric Sciences Division	1
NATIONAL AERONAUTICS AND SPACE ADMINISTRATION	
Goddard Space Flight Center, Code 912 Director, Atmospheric Sciences Division	1
FEDERAL EMERGENCY MANAGEMENT AGENCY	
FEMA, Mitigation Directorate FEMA Region I FEMA Region IV	2 1 2
OTHER U.S.	_
General Services Administration, Federal Information Center Congressional Research Service, Library of Congress University of Chicago Library, The Joseph Regenstein Library South Florida Water Management District Natural Hazards Research and Applications Information Center Department of Atmospheric Sciences, Colorado State University Cumberland County Maine Emergency Management Agency Meteorological Services, Inc., Tampa, FL GTE Government Systems Larkin Associates Nash C. Roberts, Jr. Consultants, New Orleans, LA Hurricane and Weather Specialists, Inc., Valrico, FL	1 1 1 1 1 1 1 1 1 1 1 1 1 1 1 1 1 1 1
GOVERNMENT OF CANADA	
Meteorological Operations Division, Canadian Meteorological Centre (AES), Dorval, QU Officer in Charge, METOC Centre, Maritime Command Headquarters, Halifax, NS Base Meteorological Officer, CFB Greenwood, NS Maritime Weather Centre (AES), Bedford, NS Atmospheric Environment Service, Downsview, ON Transport Canada, Altitude Reservation Unit Transport Canada, Monkton ACC	1 1 1 1 1 2 2
UNITED KINGDOM	
Assistant Director, Head of Defense Services, Meteorological Office	1