





**GULF STREAM SYSTEM  
FLOW CHART NO. 2450**

**NOAA Miami SFSS**

**GULF STREAM SYSTEM  
FLOW CHART NO. 2450**

Date: 07 AUG 1995

Depicted land should not be used for navigation.  
Position lines are for the edges of warmer water.


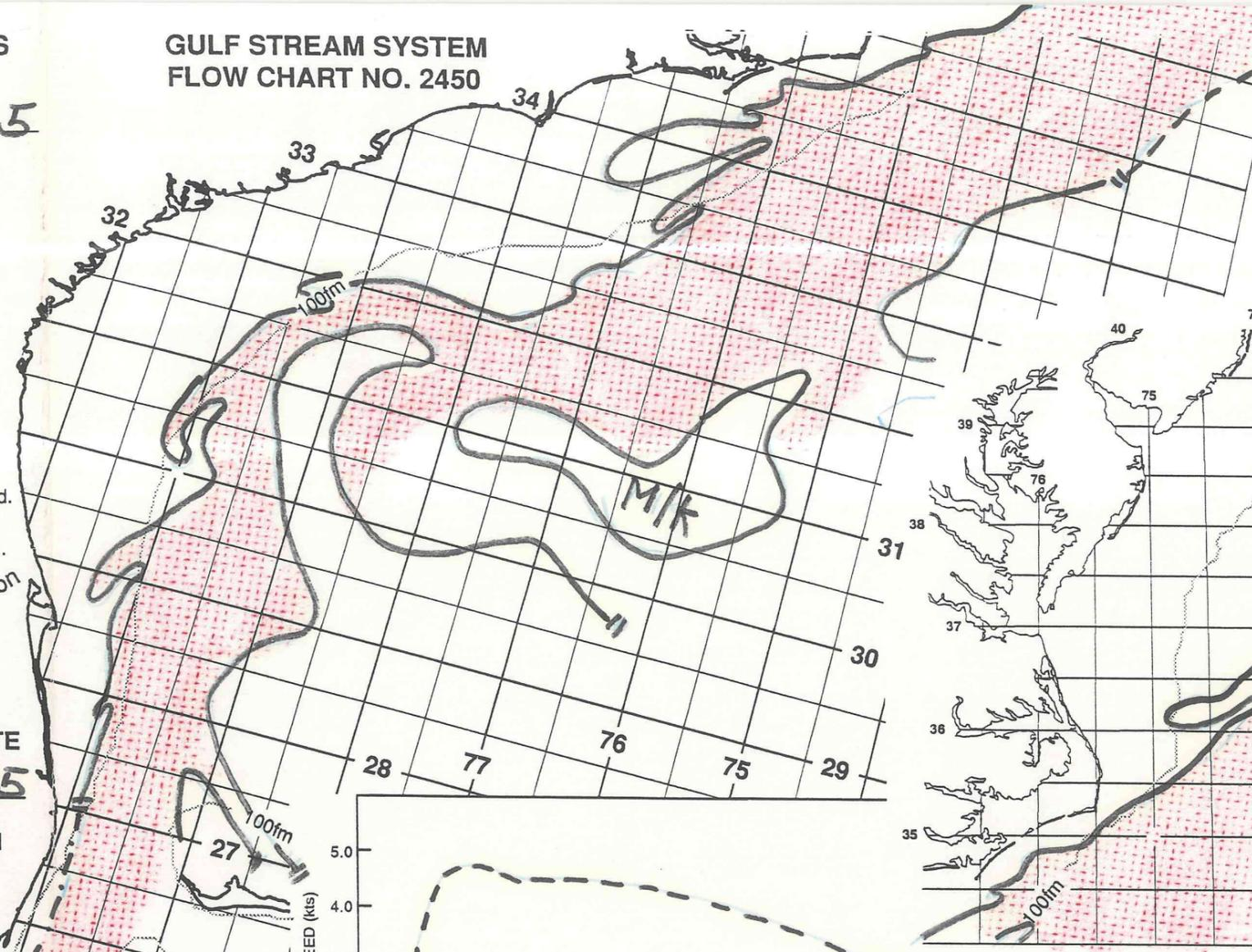
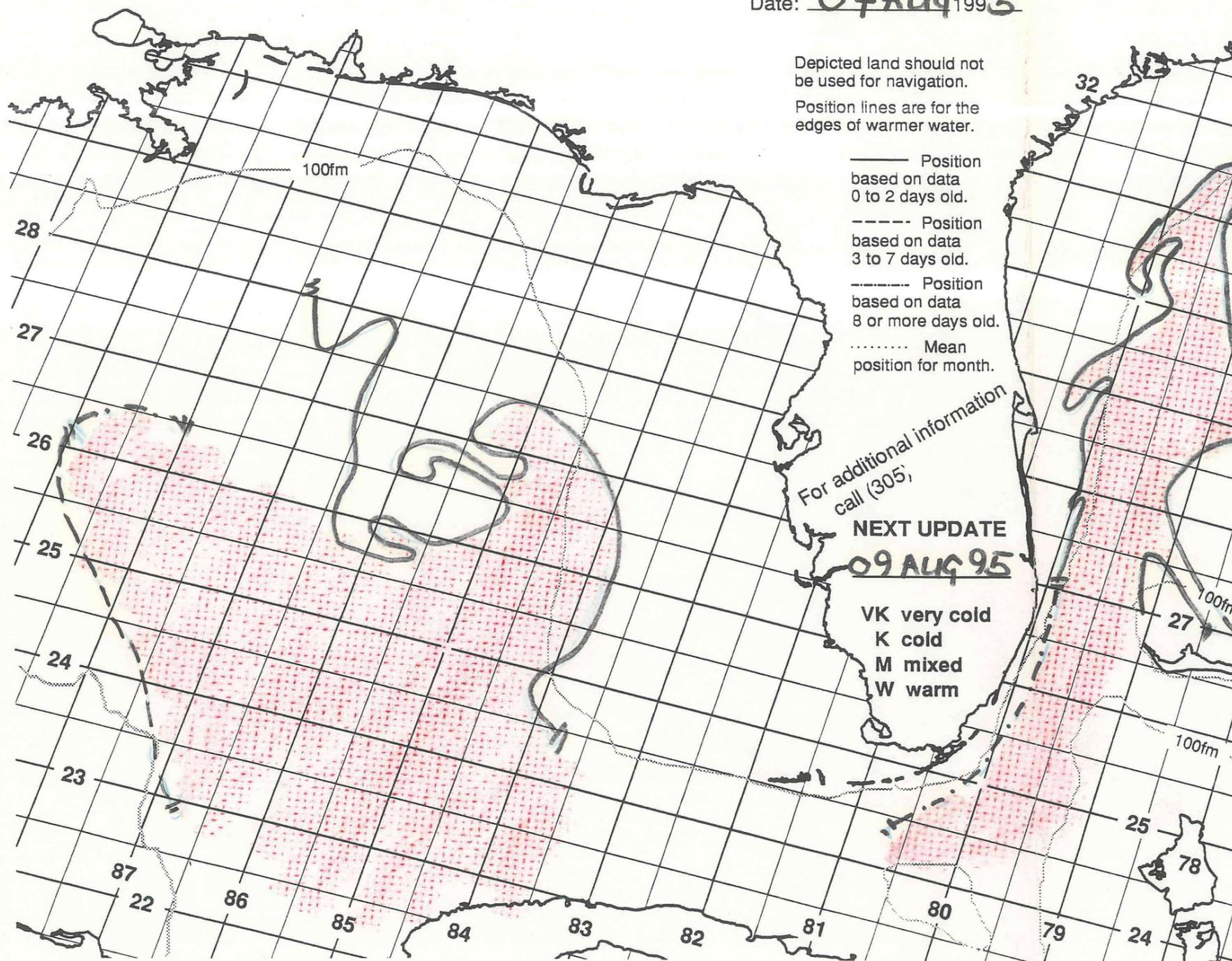
- Position based on data 0 to 2 days old.
- Position based on data 3 to 7 days old.
- Position based on data 8 or more days old.
- ..... Mean position for month.

For additional information  
call (305)

**NEXT UPDATE**

**09 AUG 95**

VK very cold  
K cold  
M mixed  
W warm



**GULF STREAM WALL BULLETIN**

.....	.....	.....	.....	.....	.....	.....	.....
.....	.....	.....	.....	.....	.....	.....	.....
.....	.....	.....	.....	.....	.....	.....	.....
.....	.....	.....	.....	.....	.....	.....	.....

**LOOP CURRENT BULLETIN**

.....	.....	.....	.....	.....	.....	.....	.....
.....	.....	.....	.....	.....	.....	.....	.....
.....	.....	.....	.....	.....	.....	.....	.....
.....	.....	.....	.....	.....	.....	.....	.....





**GULF STREAM SYSTEM  
FLOW CHART NO. 2450**

**NOAA Miami SFSS**

**GULF STREAM SYSTEM  
FLOW CHART NO. 2450**

Date: 11 AUG 19995

Depicted land should not be used for navigation.  
Position lines are for the edges of warmer water.


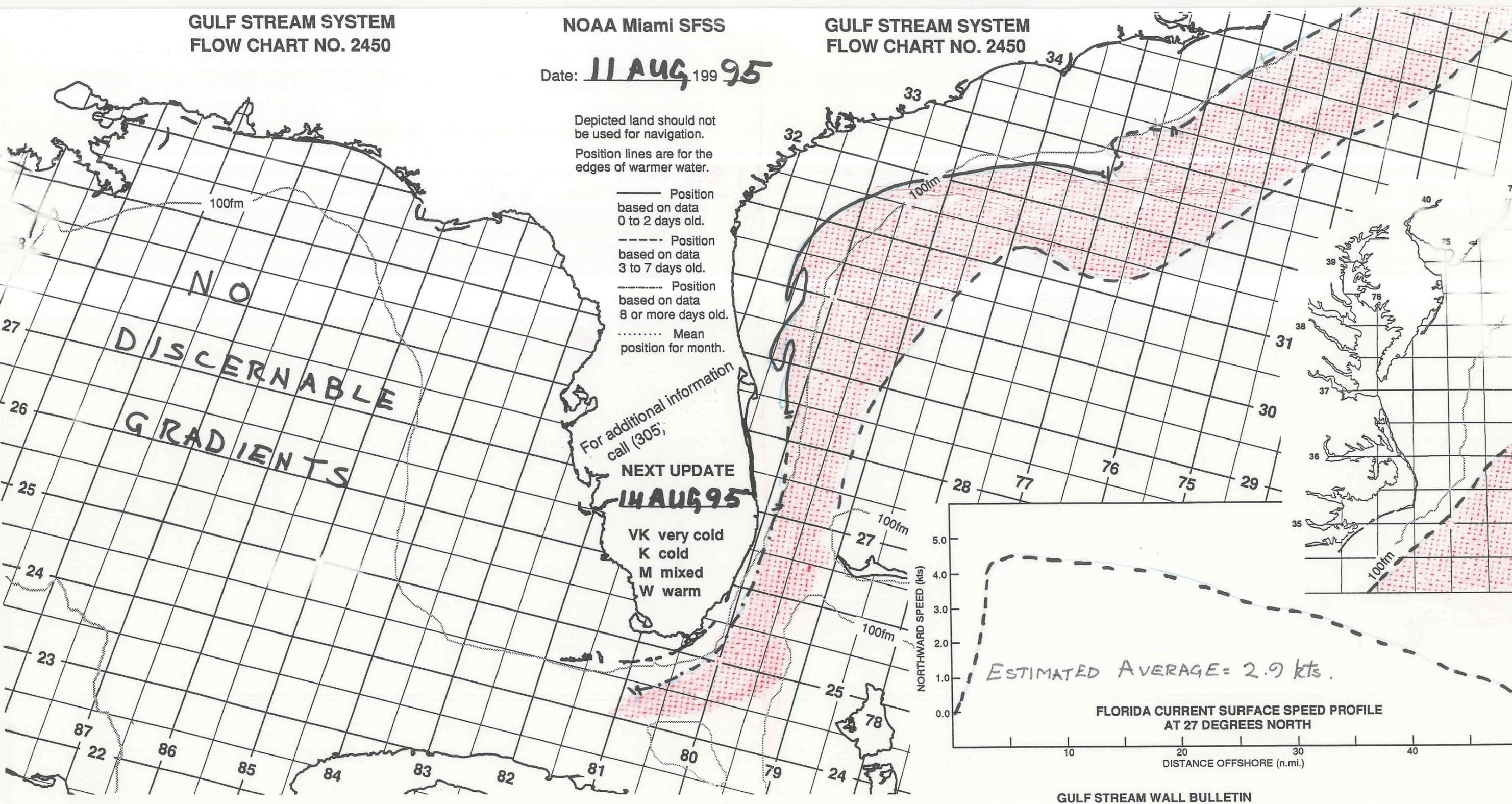
- Position based on data 0 to 2 days old.
- - - - Position based on data 3 to 7 days old.
- · - · - Position based on data 8 or more days old.
- · · · · Mean position for month.

For additional information call (305)

**NEXT UPDATE  
14 AUG 95**


VK very cold  
K cold  
M mixed  
W warm

NO  
DISCERNABLE  
GRADIENTS



**GULF STREAM WALL BULLETIN**


**LOOP CURRENT BULLETIN**

Date: **14 AUG 1995**

Depicted land should not  
be used for navigation.  
Position lines are for the  
edges of warmer water.

- Position based on data 0 to 2 days old.
- Position based on data 3 to 7 days old.
- Position based on data 8 or more days old.
- Mean position for month.

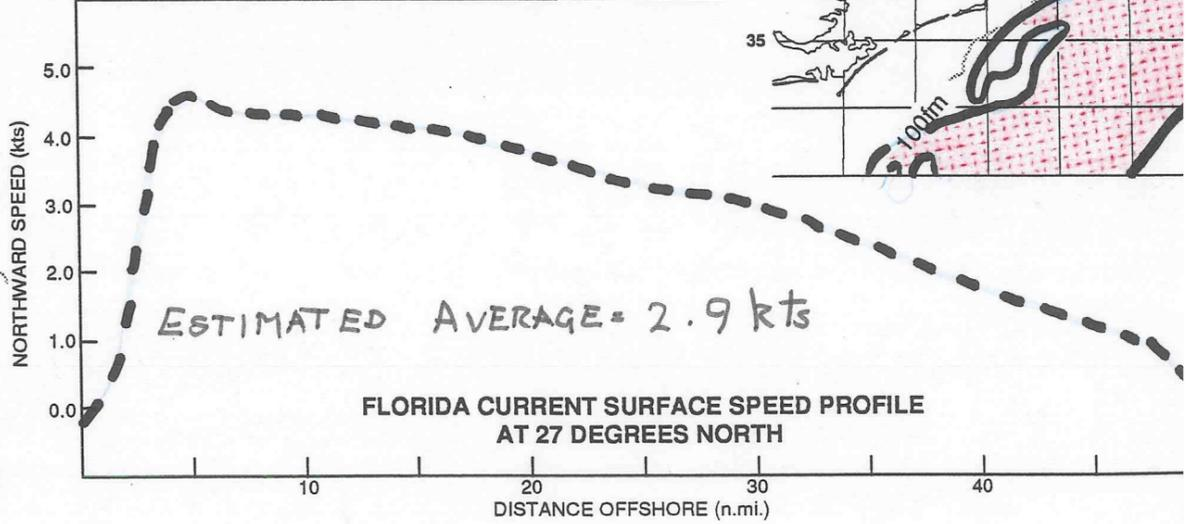
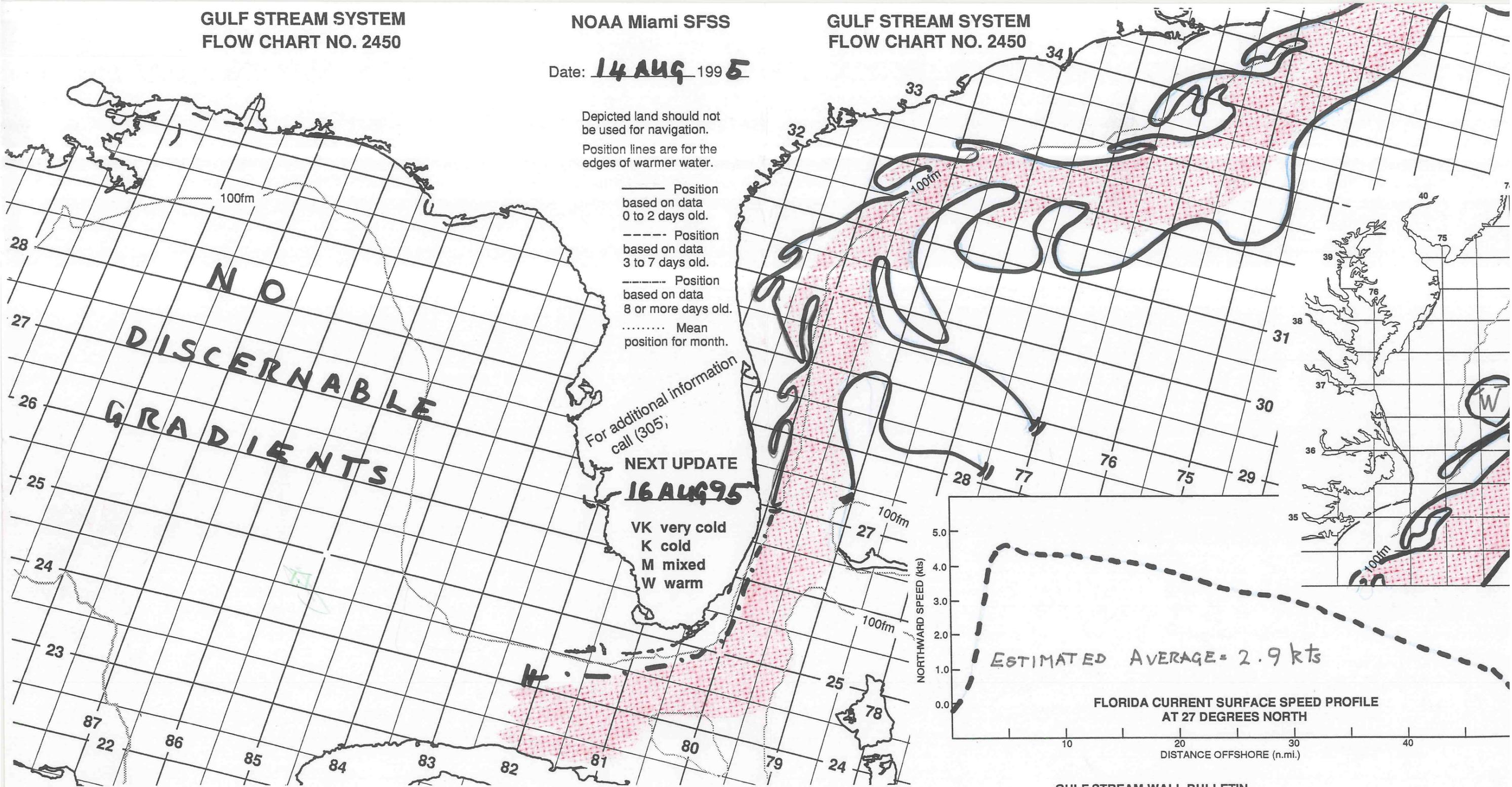
For additional information  
call (305)

NEXT UPDATE

**16 AUG 95**


- VK very cold
- K cold
- M mixed
- W warm

**NO  
DISCERNABLE  
GRADIENTS**



GULF STREAM WALL BULLETIN


LOOP CURRENT BULLETIN

**GULF STREAM SYSTEM  
FLOW CHART NO. 2450**

**NOAA Miami SFSS**

**GULF STREAM SYSTEM  
FLOW CHART NO. 2450**

Date: **16 AUG 1995**

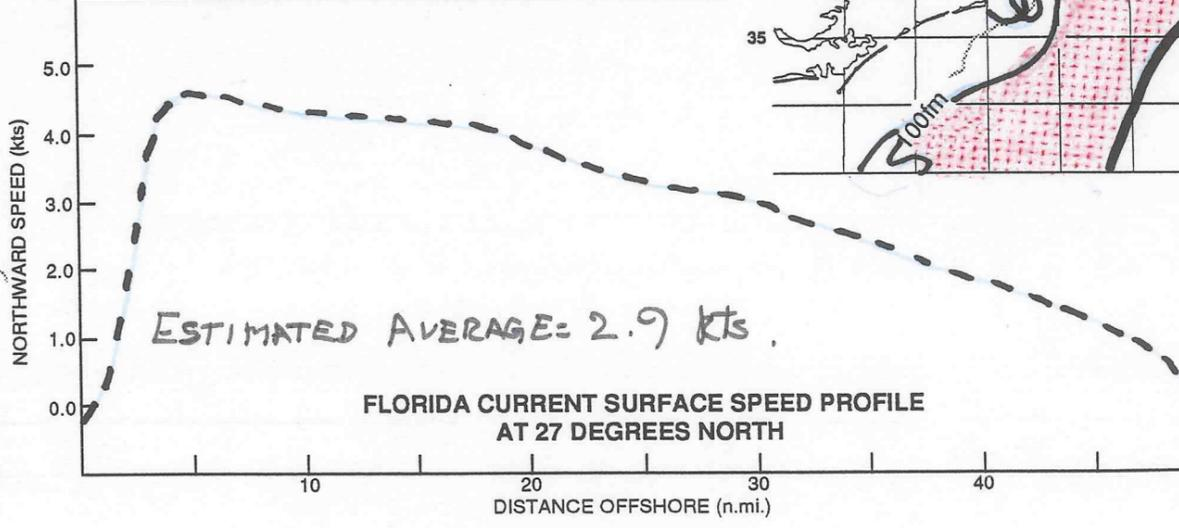
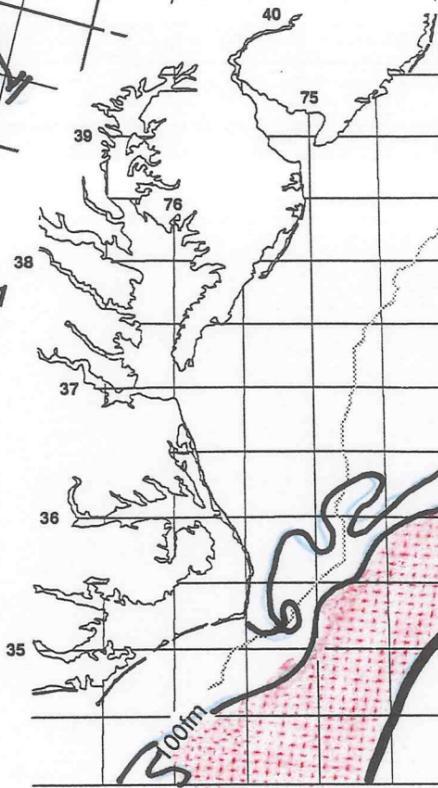
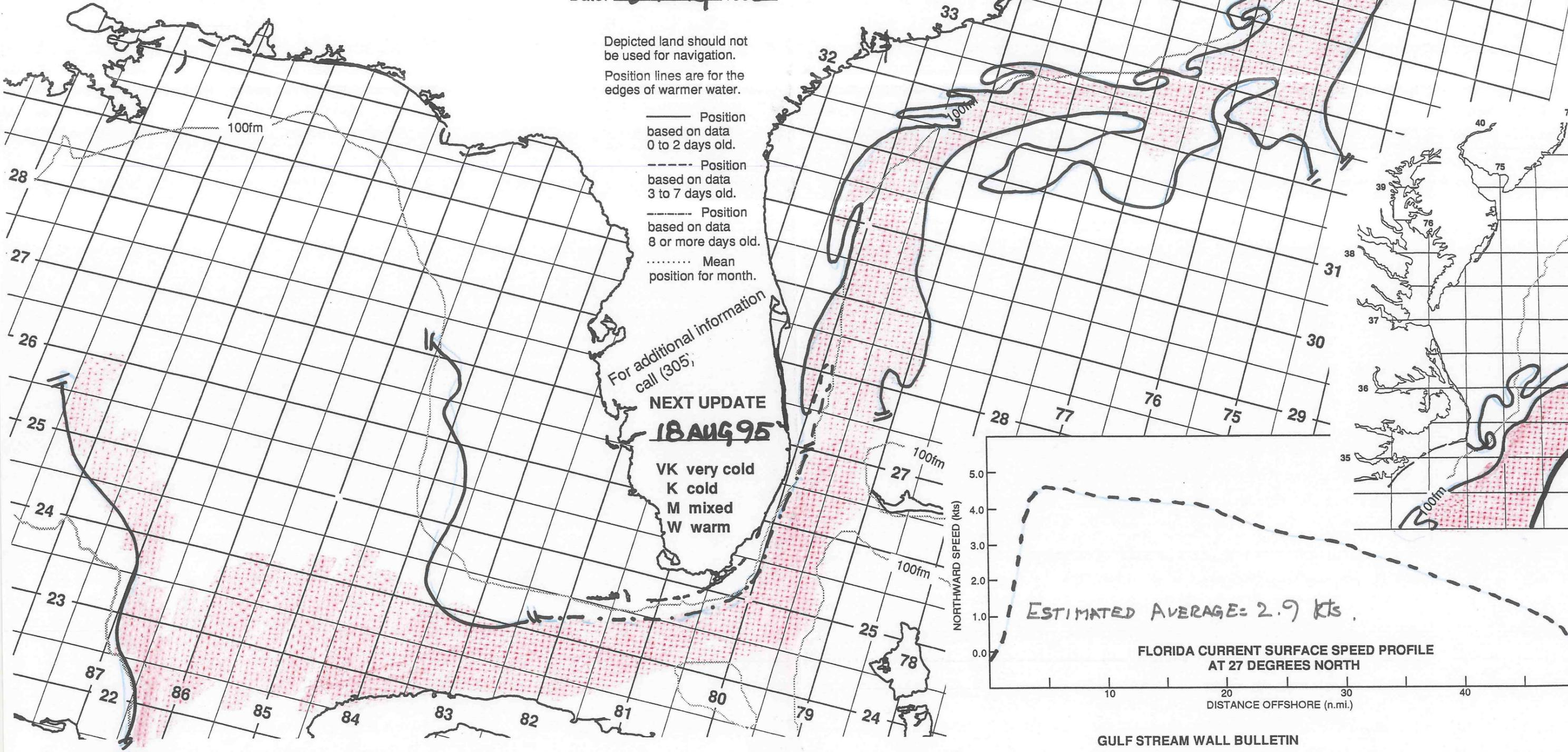
Depicted land should not  
be used for navigation.  
Position lines are for the  
edges of warmer water.

- Position based on data 0 to 2 days old.
- - - - -** Position based on data 3 to 7 days old.
- Position based on data 8 or more days old.
- .....** Mean position for month.

For additional information  
call (305)

**NEXT UPDATE  
18 AUG 95**

VK very cold  
K cold  
M mixed  
W warm



**GULF STREAM WALL BULLETIN**


**LOOP CURRENT BULLETIN**




GULF STREAM SYSTEM  
FLOW CHART NO. 2450

NOAA Miami SFSS

GULF STREAM SYSTEM  
FLOW CHART NO. 2450

Date: **18 AUG 1995**

Depicted land should not be used for navigation.  
Position lines are for the edges of warmer water.

- Position based on data 0 to 2 days old.
- - - - - Position based on data 3 to 7 days old.
- Position based on data 8 or more days old.
- ..... Mean position for month.

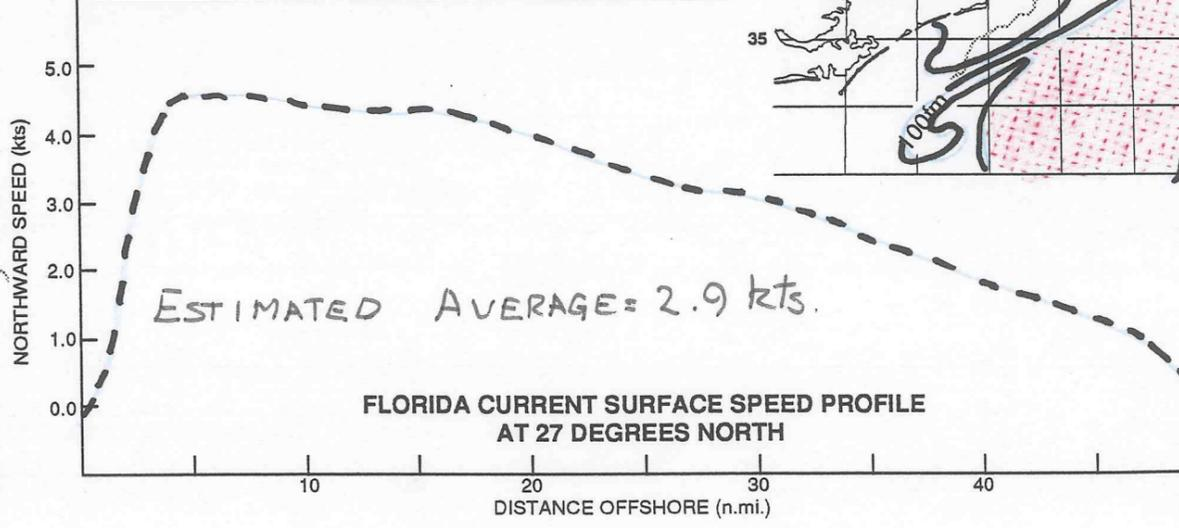
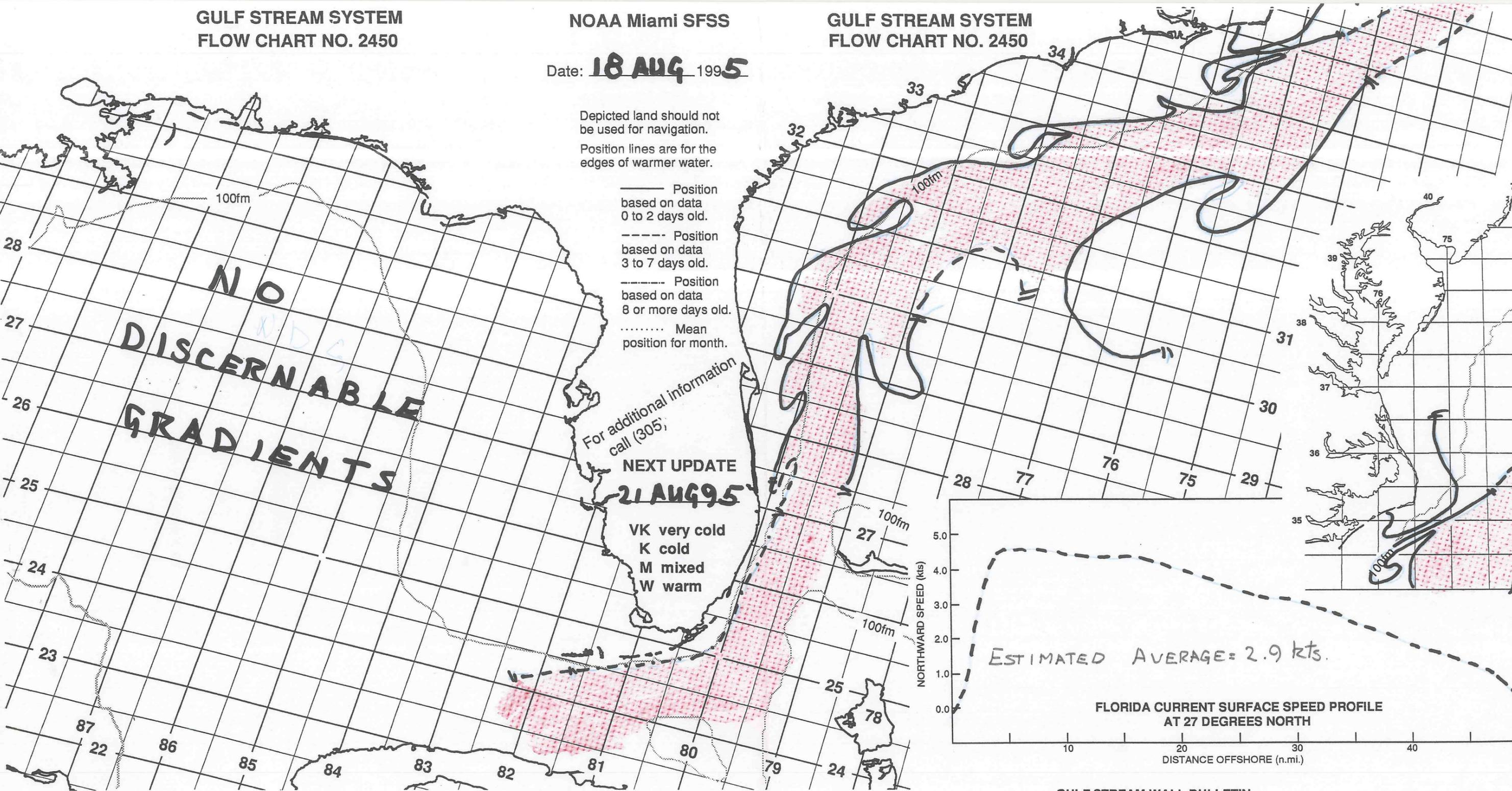
For additional information call (305)

NEXT UPDATE

**21 AUG 95**


- VK very cold
- K cold
- M mixed
- W warm

**NO  
DISCERNABLE  
GRADIENTS**



**GULF STREAM WALL BULLETIN**


**LOOP CURRENT BULLETIN**

**GULF STREAM SYSTEM  
FLOW CHART NO. 2450**

**NOAA Miami SFSS**

**GULF STREAM SYSTEM  
FLOW CHART NO. 2450**

Date: **21 AUG 1995**

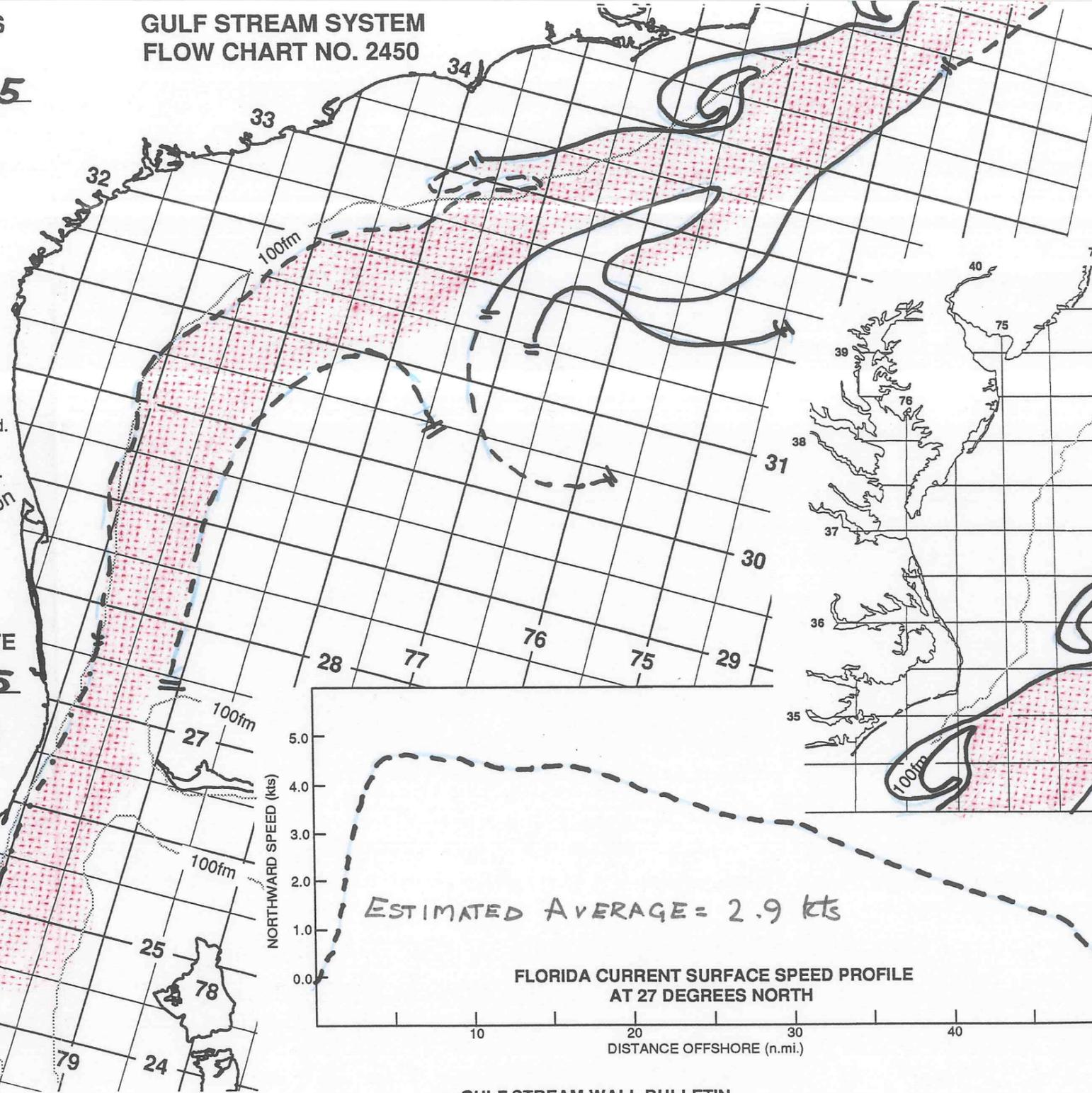
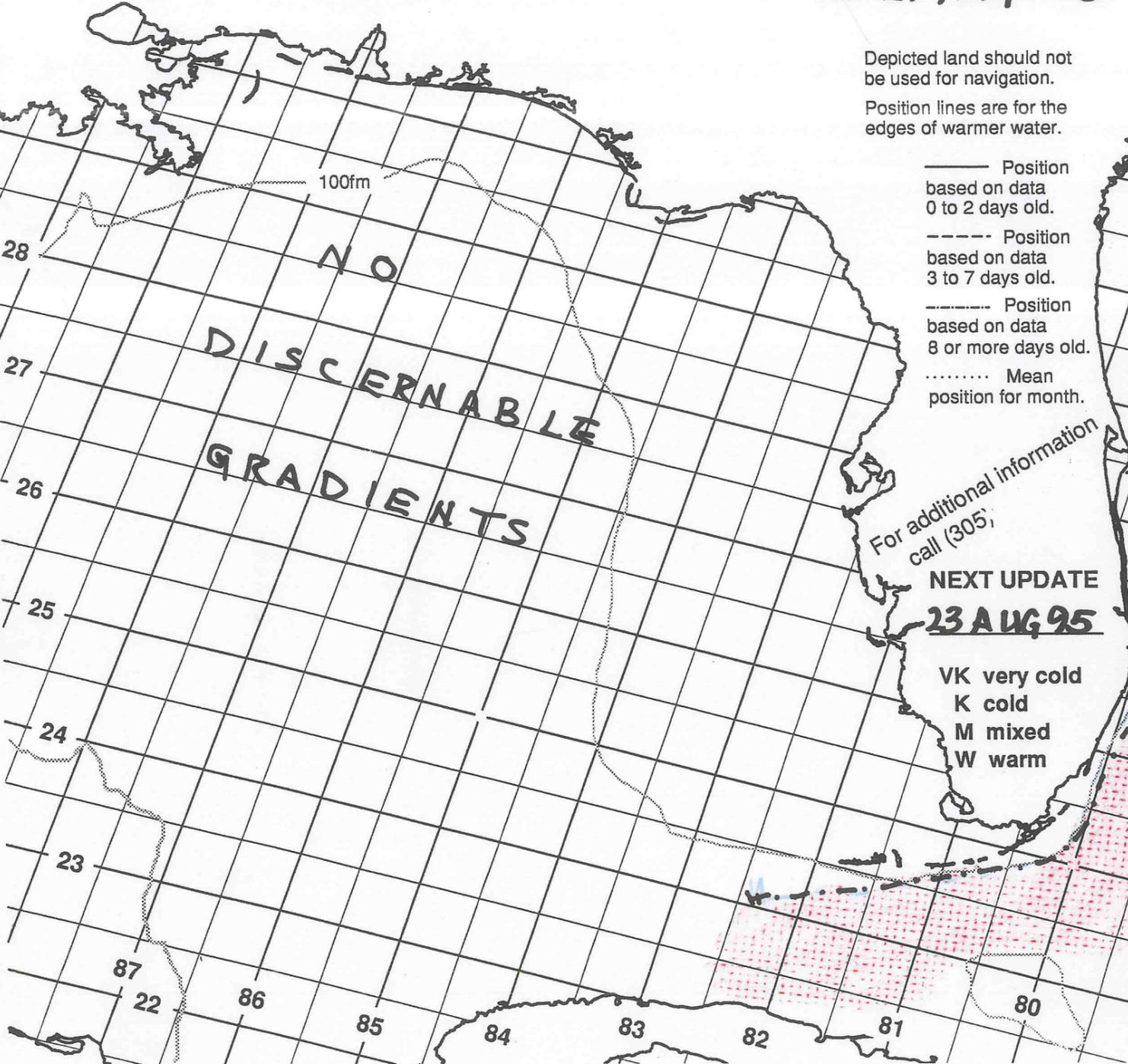
Depicted land should not be used for navigation.  
Position lines are for the edges of warmer water.

- Position based on data 0 to 2 days old.
- - - - Position based on data 3 to 7 days old.
- ..... Position based on data 8 or more days old.
- ..... Mean position for month.

For additional information call (305)


**NEXT UPDATE  
23 AUG 95**

VK very cold  
K cold  
M mixed  
W warm



**GULF STREAM WALL BULLETIN**


**LOOP CURRENT BULLETIN**

GULF STREAM SYSTEM  
FLOW CHART NO. 2450

NOAA Miami SFSS

GULF STREAM SYSTEM  
FLOW CHART NO. 2450

Date: **23 AUG 1995**

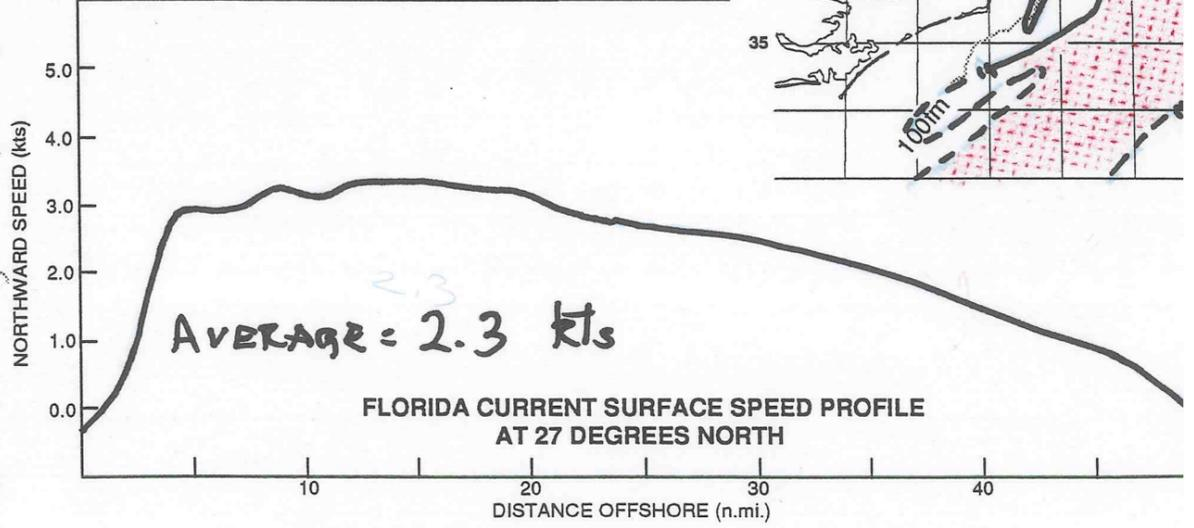
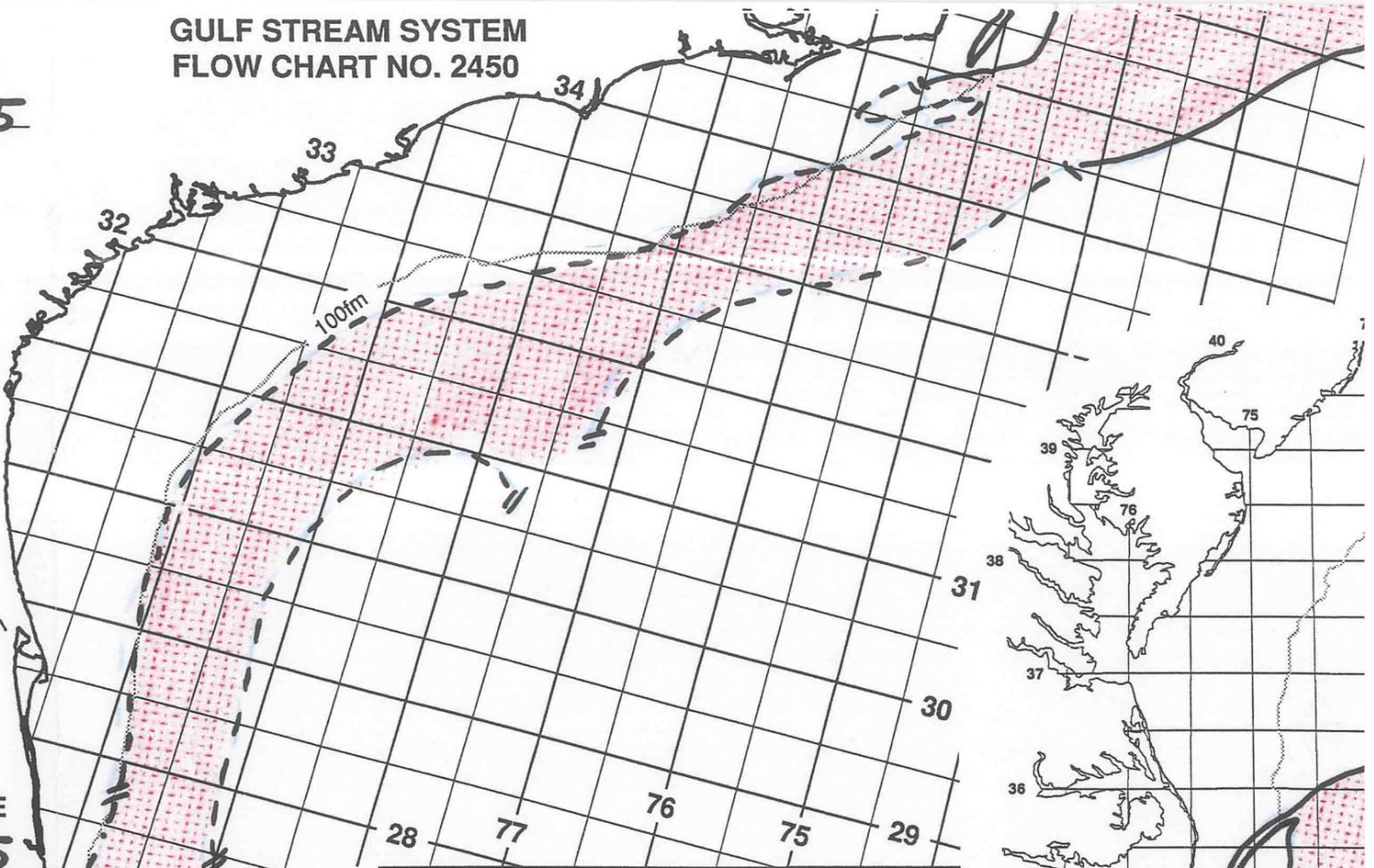
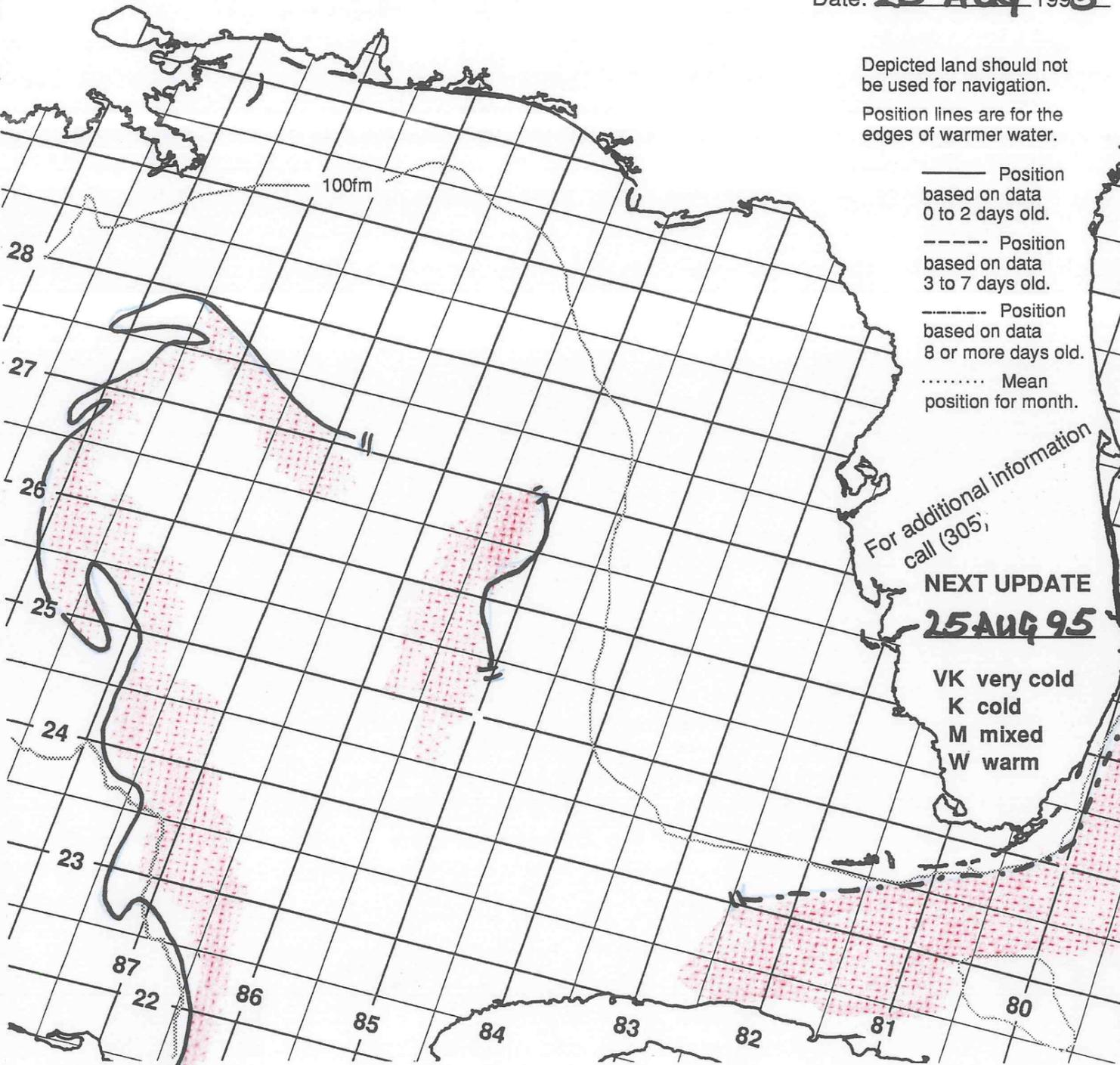
Depicted land should not be used for navigation.  
Position lines are for the edges of warmer water.

- Position based on data 0 to 2 days old.
- - - Position based on data 3 to 7 days old.
- · - · - Position based on data 8 or more days old.
- Mean position for month.

For additional information call (305)

**NEXT UPDATE  
25 AUG 95**

VK very cold  
K cold  
M mixed  
W warm



GULF STREAM WALL BULLETIN

-----

-----

-----

-----

-----

-----

LOOP CURRENT BULLETIN

-----


-----

-----

-----

-----

-----



GULF STREAM SYSTEM  
FLOW CHART NO. 2450

NOAA Miami SFSS

GULF STREAM SYSTEM  
FLOW CHART NO. 2450

Date: **25 AUG 1995**

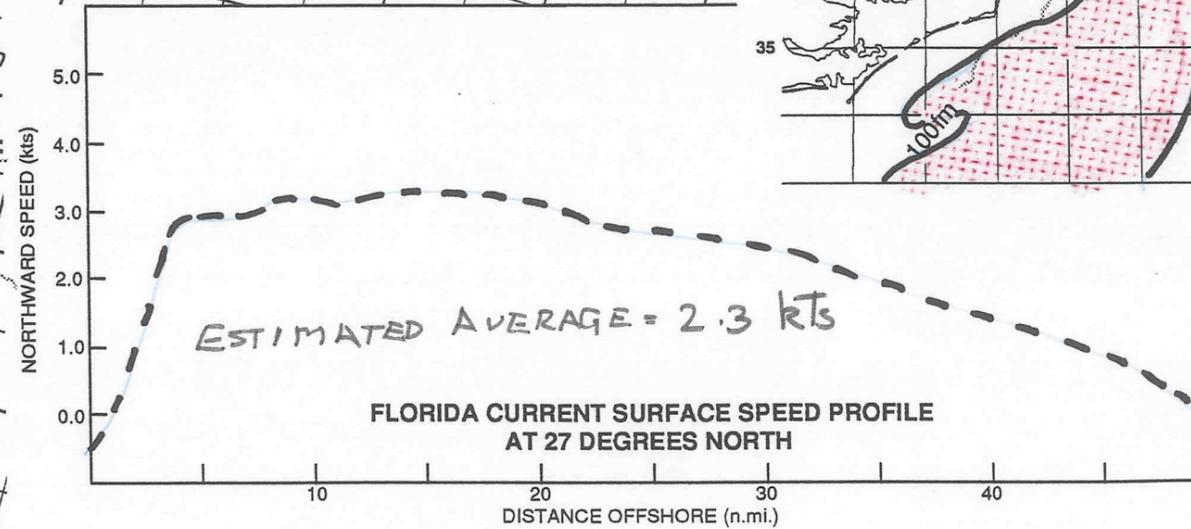
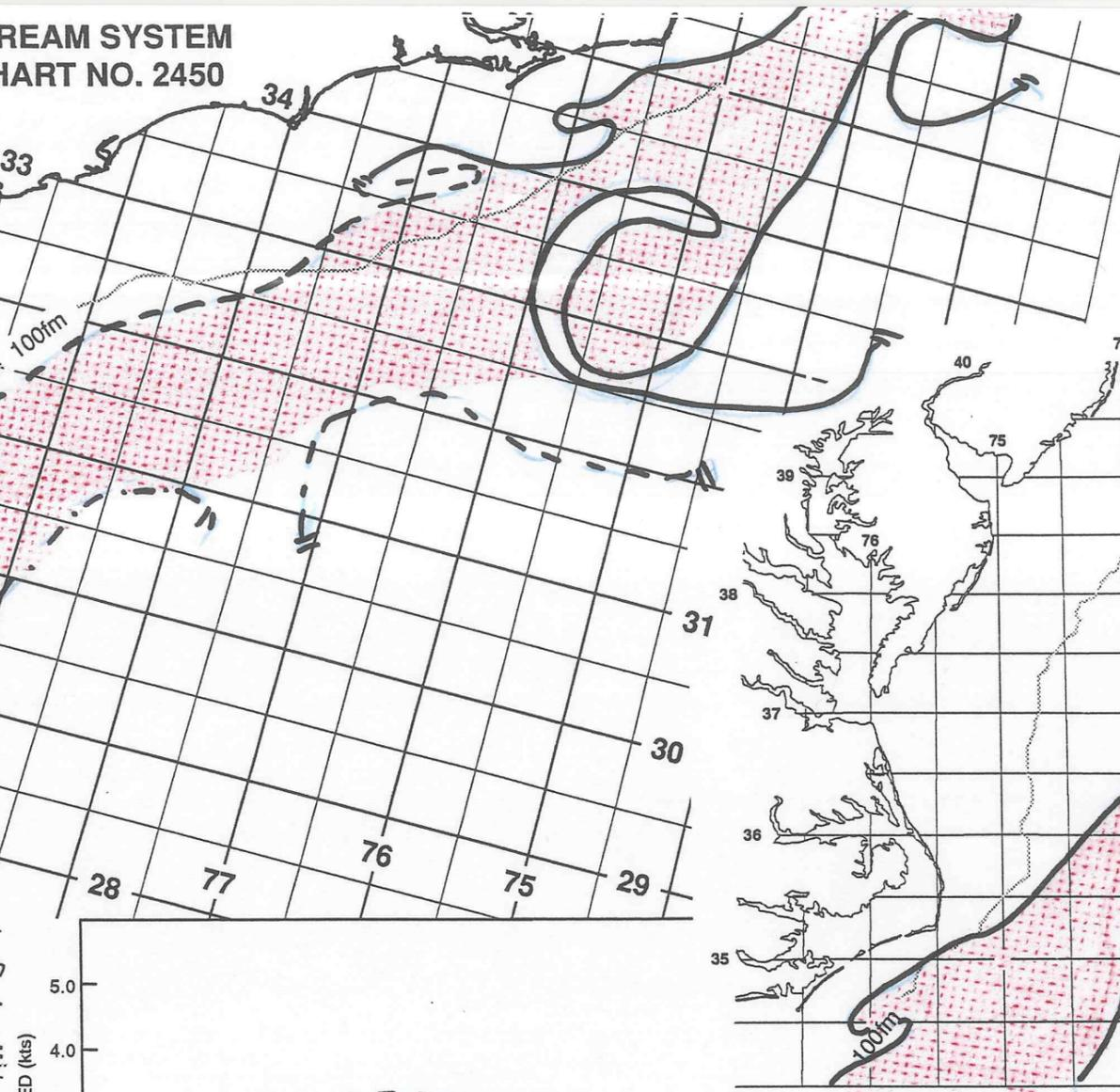
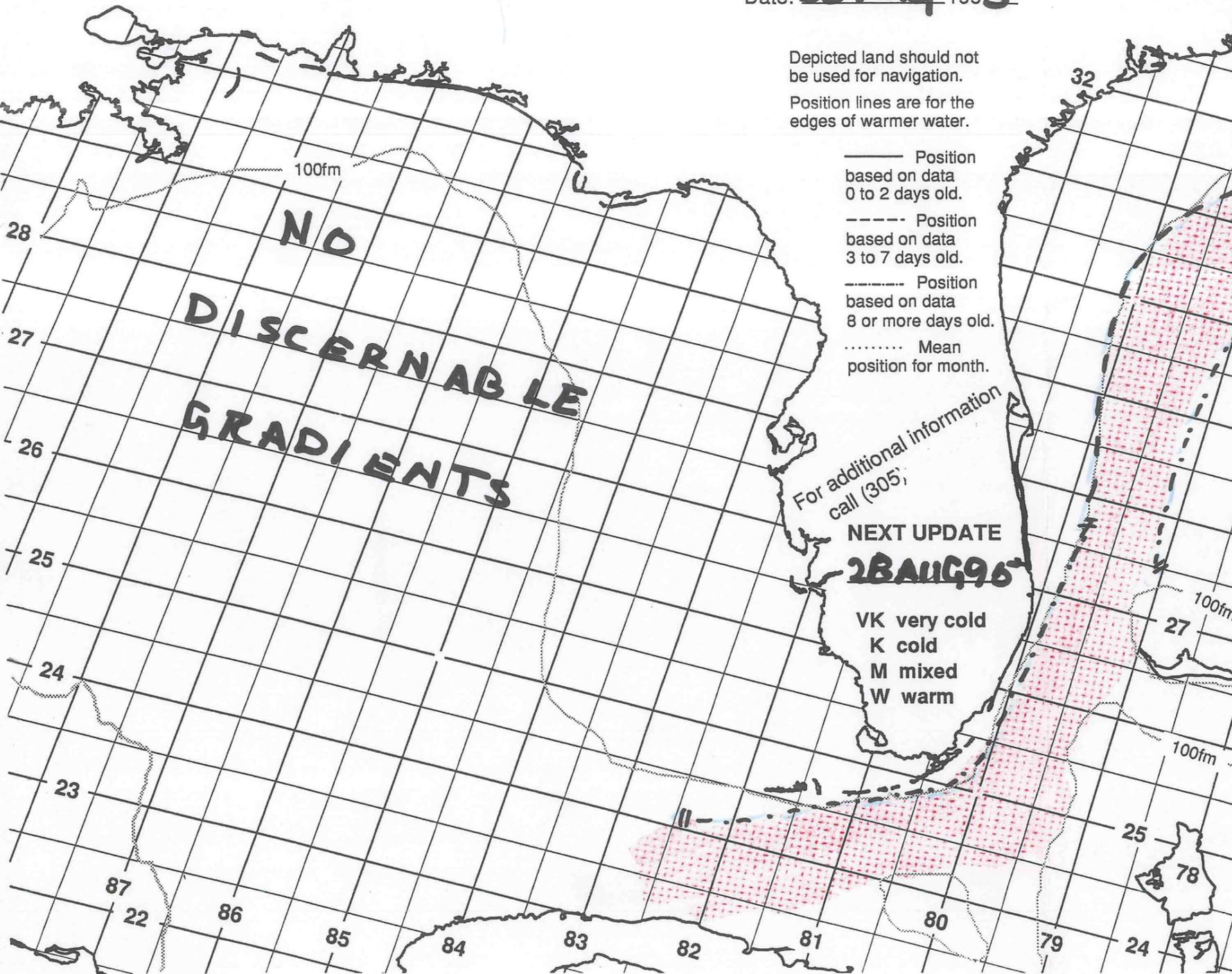
Depicted land should not  
be used for navigation.  
Position lines are for the  
edges of warmer water.

- Position based on data 0 to 2 days old.
- - - - Position based on data 3 to 7 days old.
- ..... Position based on data 8 or more days old.
- ..... Mean position for month.

For additional information  
call (305)


NEXT UPDATE  
**28 AUG 95**

VK very cold  
K cold  
M mixed  
W warm



GULF STREAM WALL BULLETIN


LOOP CURRENT BULLETIN

**GULF STREAM SYSTEM  
FLOW CHART NO. 2450**

**NOAA Miami SFSS**

**GULF STREAM SYSTEM  
FLOW CHART NO. 2450**

Date: 28 AUG 1995

Depicted land should not  
be used for navigation.  
Position lines are for the  
edges of warmer water.

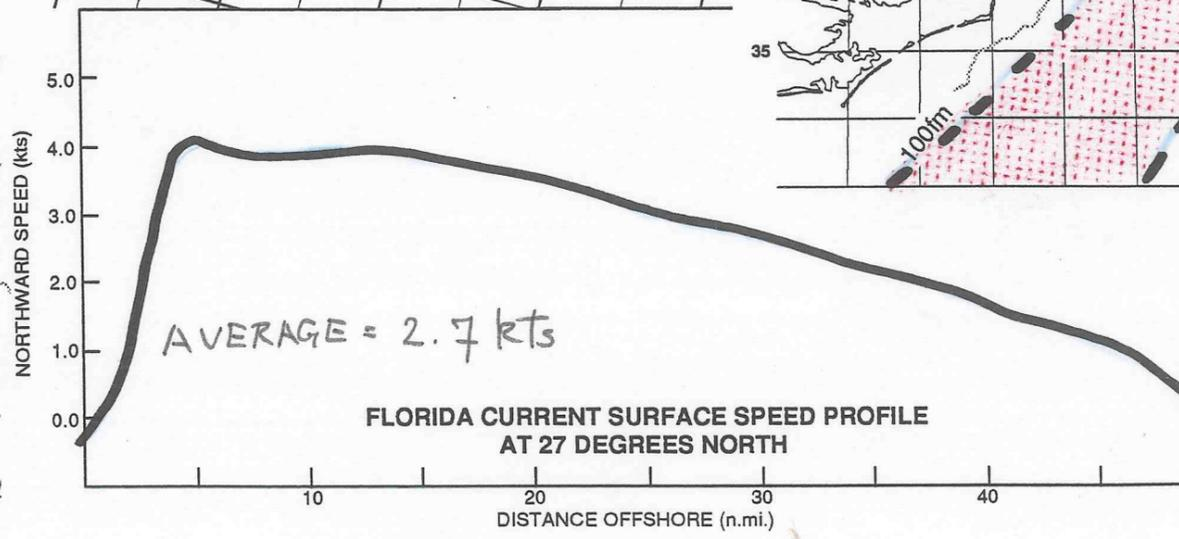
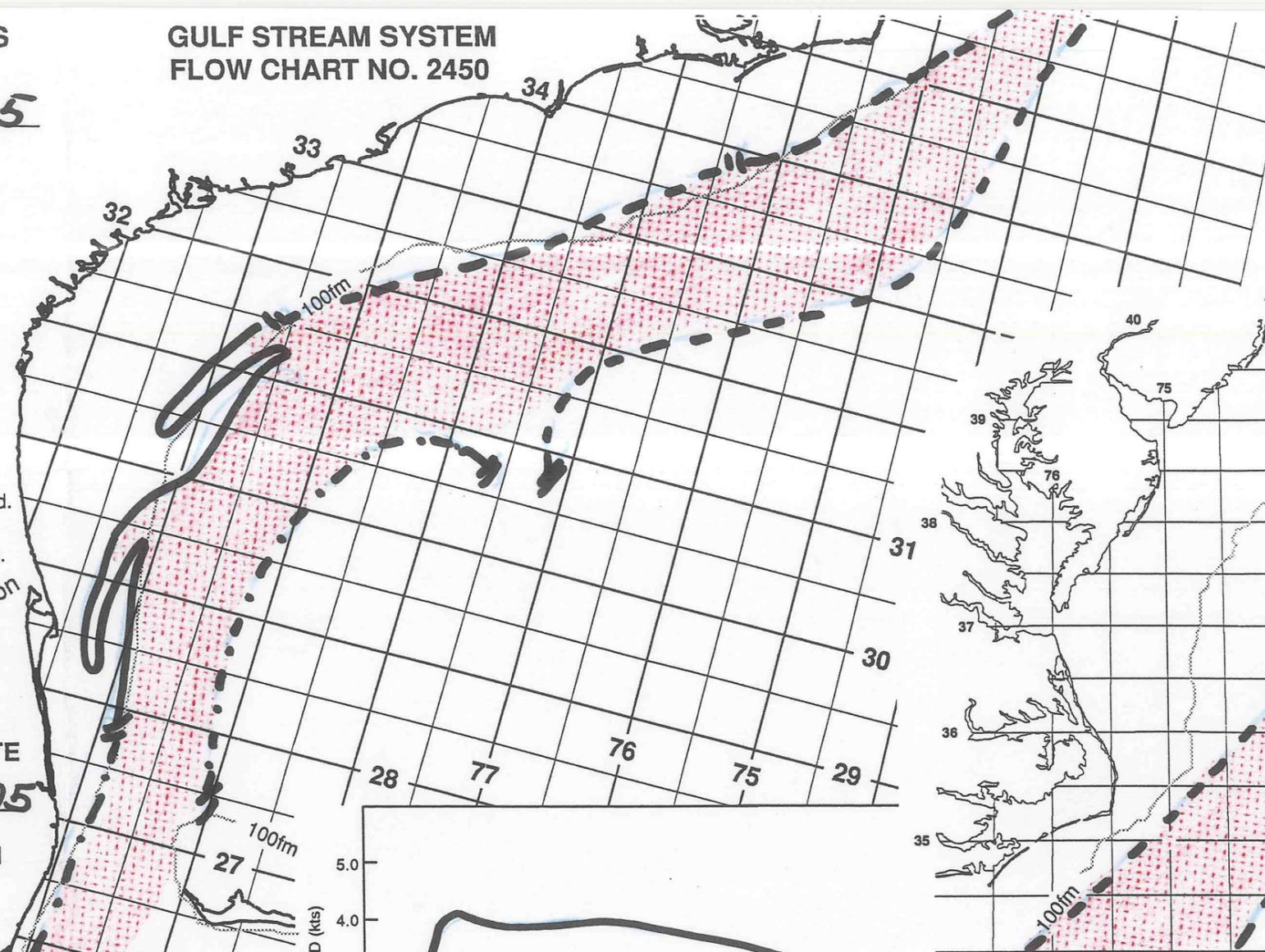
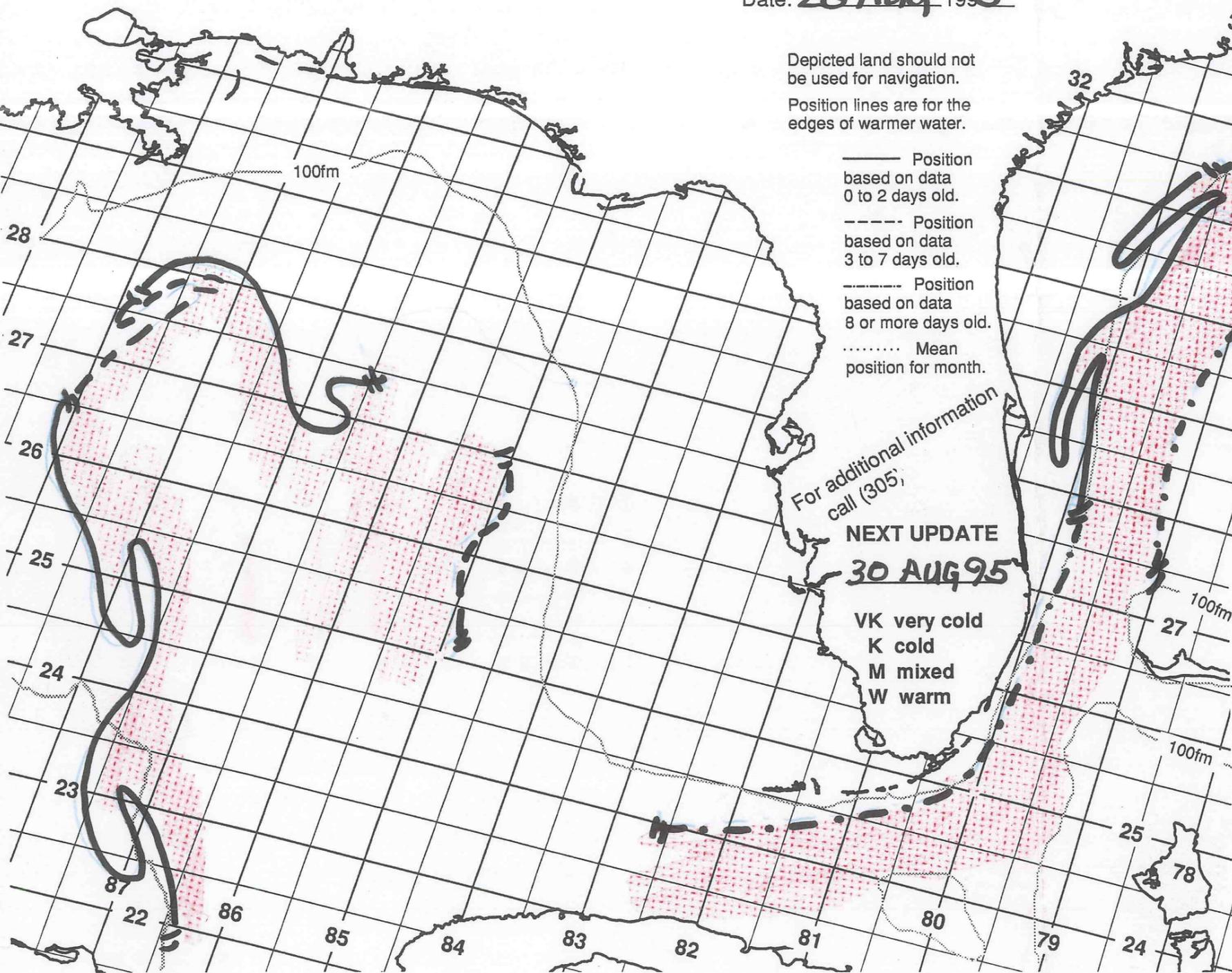
- Position based on data 0 to 2 days old.
- - - - Position based on data 3 to 7 days old.
- ..... Position based on data 8 or more days old.
- ..... Mean position for month.

For additional information  
call (305)

**NEXT UPDATE**


**30 AUG 95**

VK very cold  
K cold  
M mixed  
W warm



**GULF STREAM WALL BULLETIN**

**LOOP CURRENT BULLETIN**



GULF STREAM SYSTEM  
FLOW CHART NO. 2450

NOAA Miami SFSS

GULF STREAM SYSTEM  
FLOW CHART NO. 2450

Date: **30 AUG 1995**

Depicted land should not be used for navigation.  
Position lines are for the edges of warmer water.

- Position based on data 0 to 2 days old.
- - - Position based on data 3 to 7 days old.
- - - Position based on data 8 or more days old.
- ..... Mean position for month.

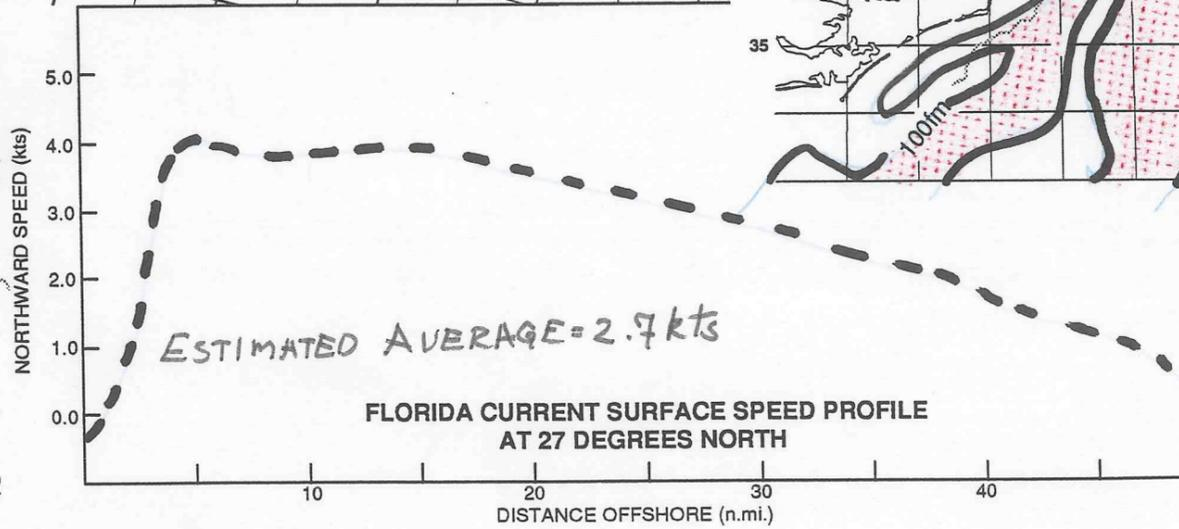
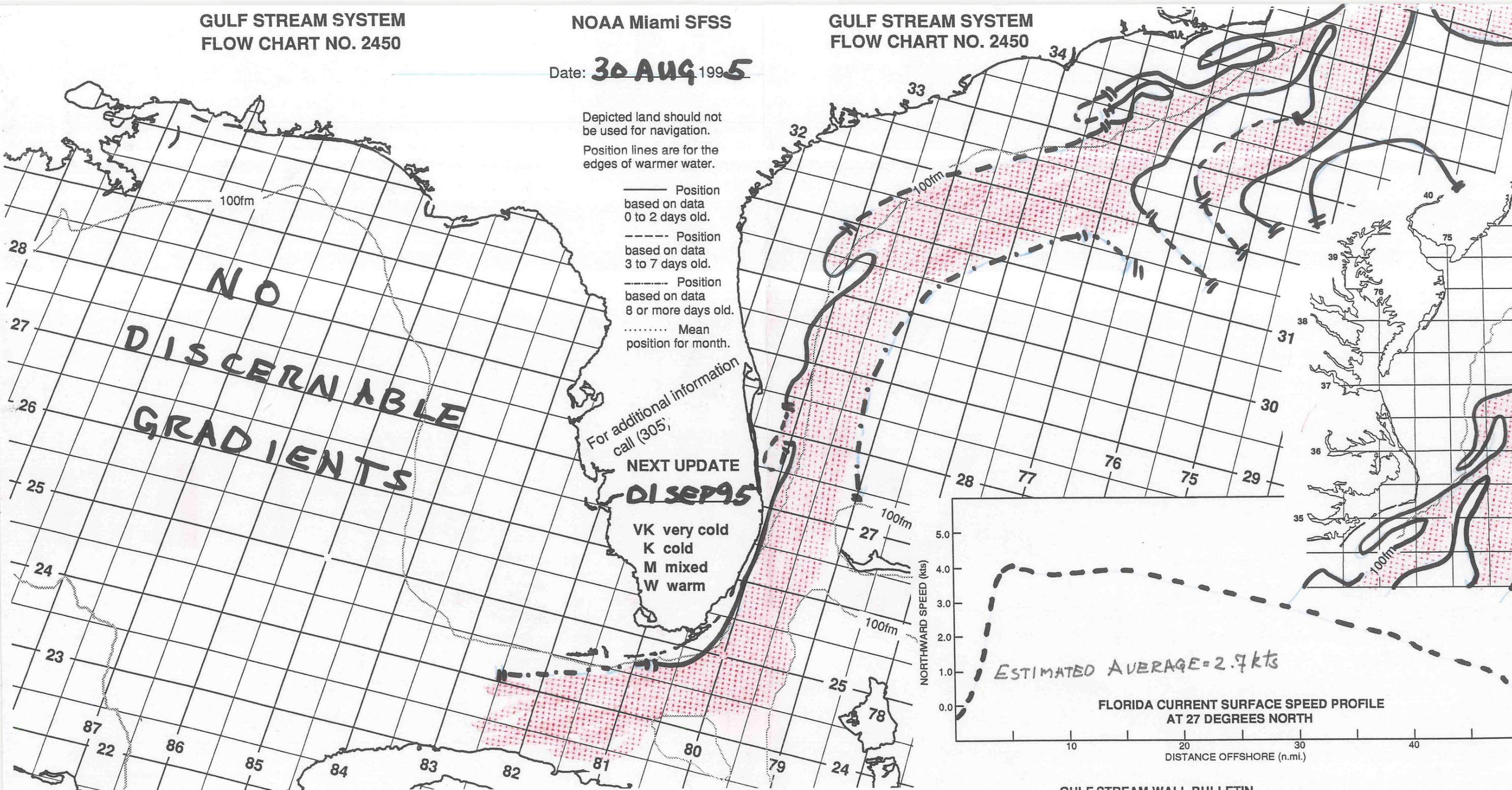
For additional information  
call (305)

NEXT UPDATE

**DI SEP 95**

- VK very cold
- K cold
- M mixed
- W warm

**NO  
DISCERNABLE  
GRADIENTS**



**GULF STREAM WALL BULLETIN**


**LOOP CURRENT BULLETIN**