

GULF STREAM SYSTEM  
FLOW CHART NO. 2450

NOAA Miami SFSS

GULF STREAM SYSTEM  
FLOW CHART NO. 2450

Date: 02 SEP 1994

Depicted land should not be used for navigation.  
Position lines are for the edges of warmer water.

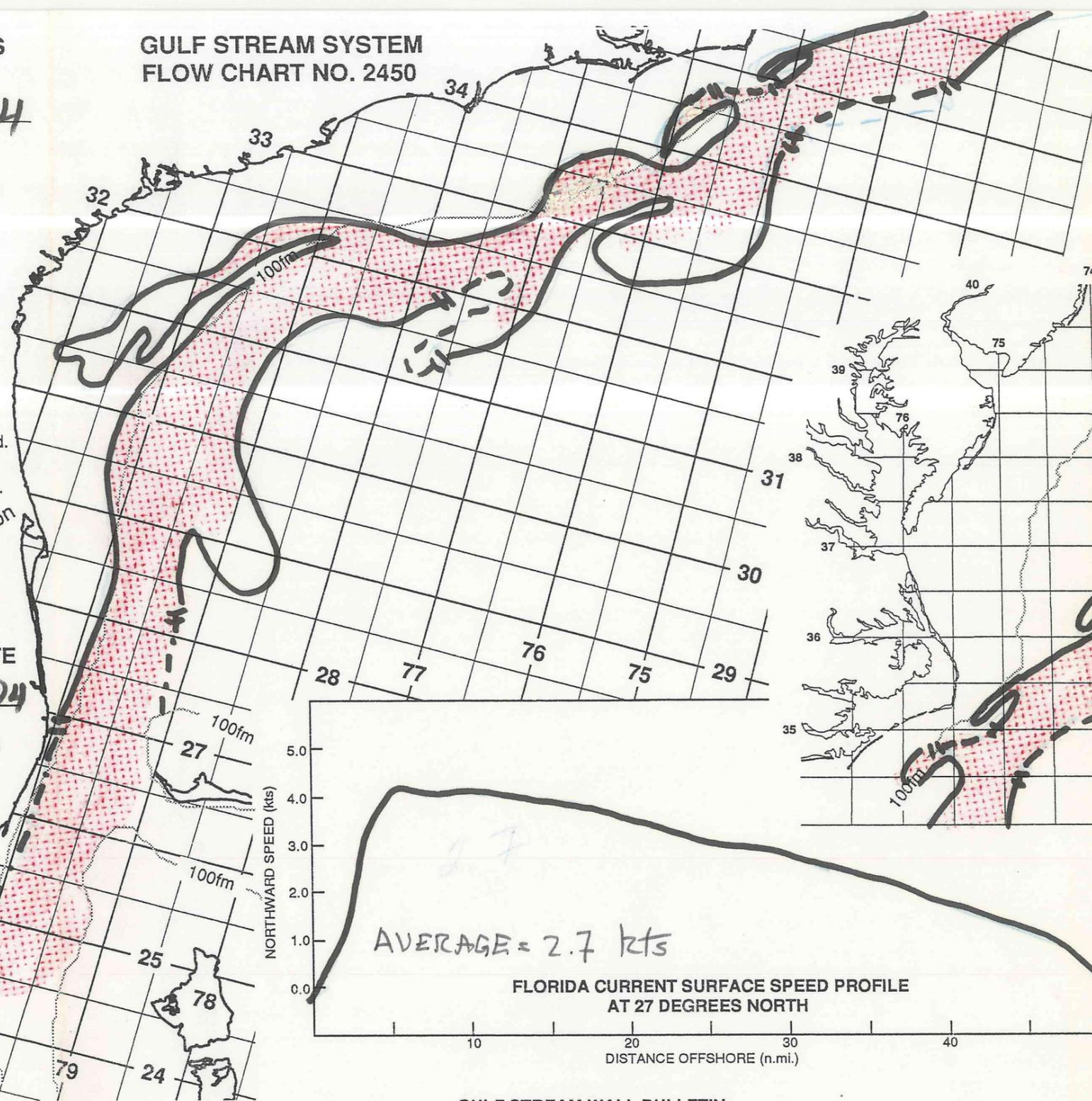
- Position based on data 0 to 2 days old.
- Position based on data 3 to 7 days old.
- Position based on data 8 or more days old.
- ..... Mean position for month.

For additional information call (305)665-4707

NEXT UPDATE


05 SEP 94

VK very cold  
K cold  
M mixed  
W warm

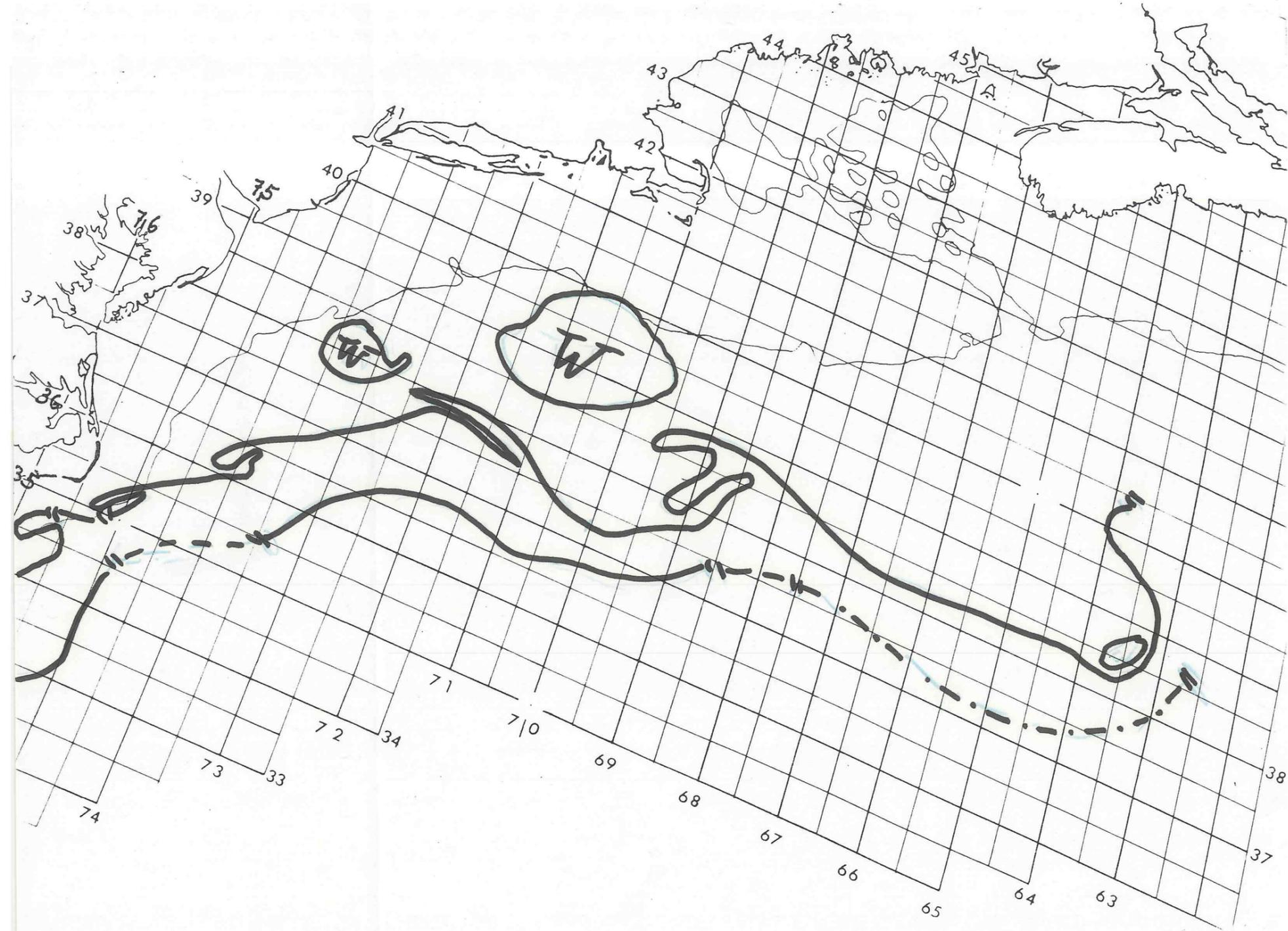


GULF STREAM WALL BULLETIN

LOOP CURRENT BULLETIN

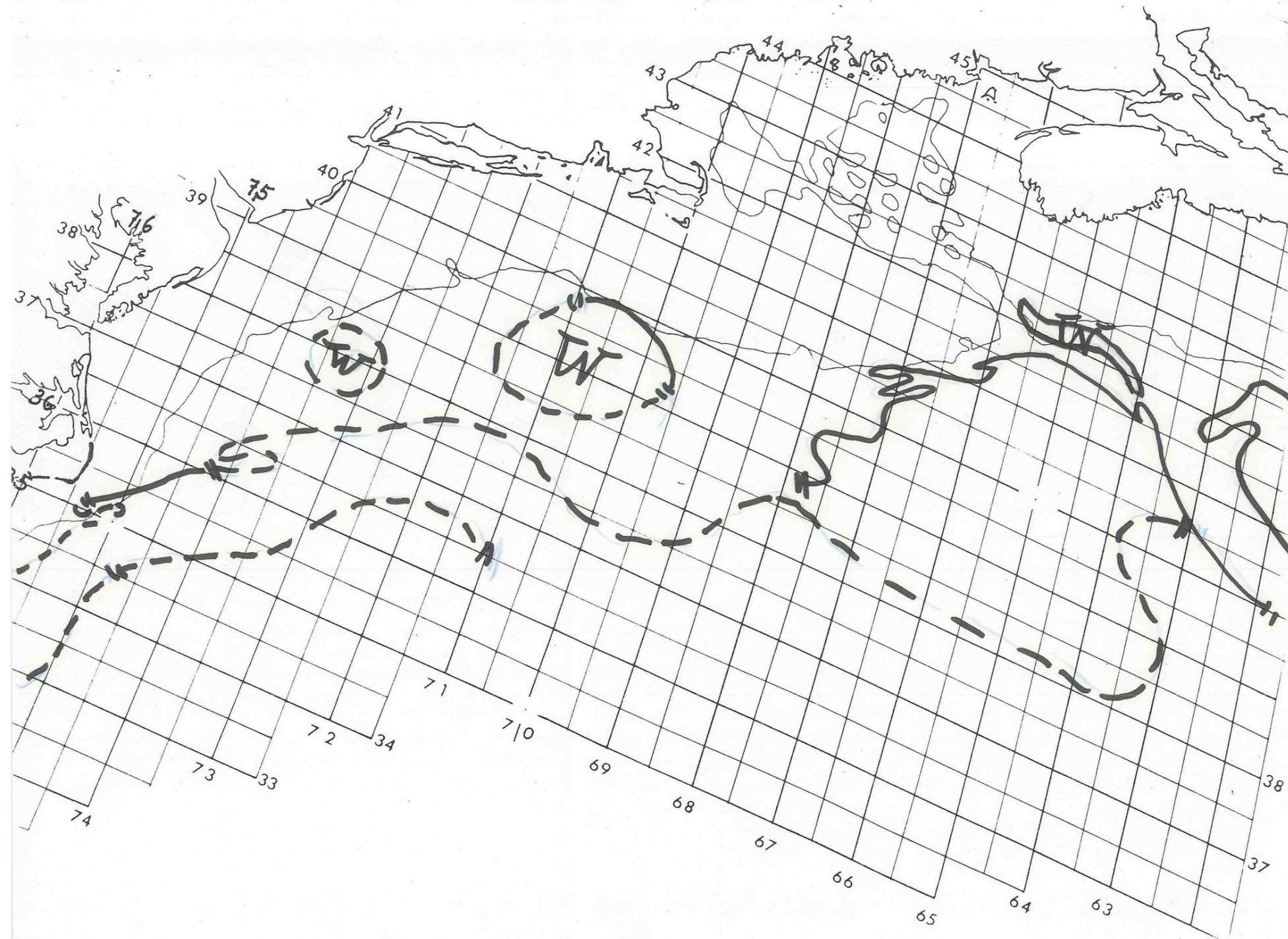


MIAMI SFSS ANALYSIS OF THE GULF STREAM: 02SEP 1994 PART B



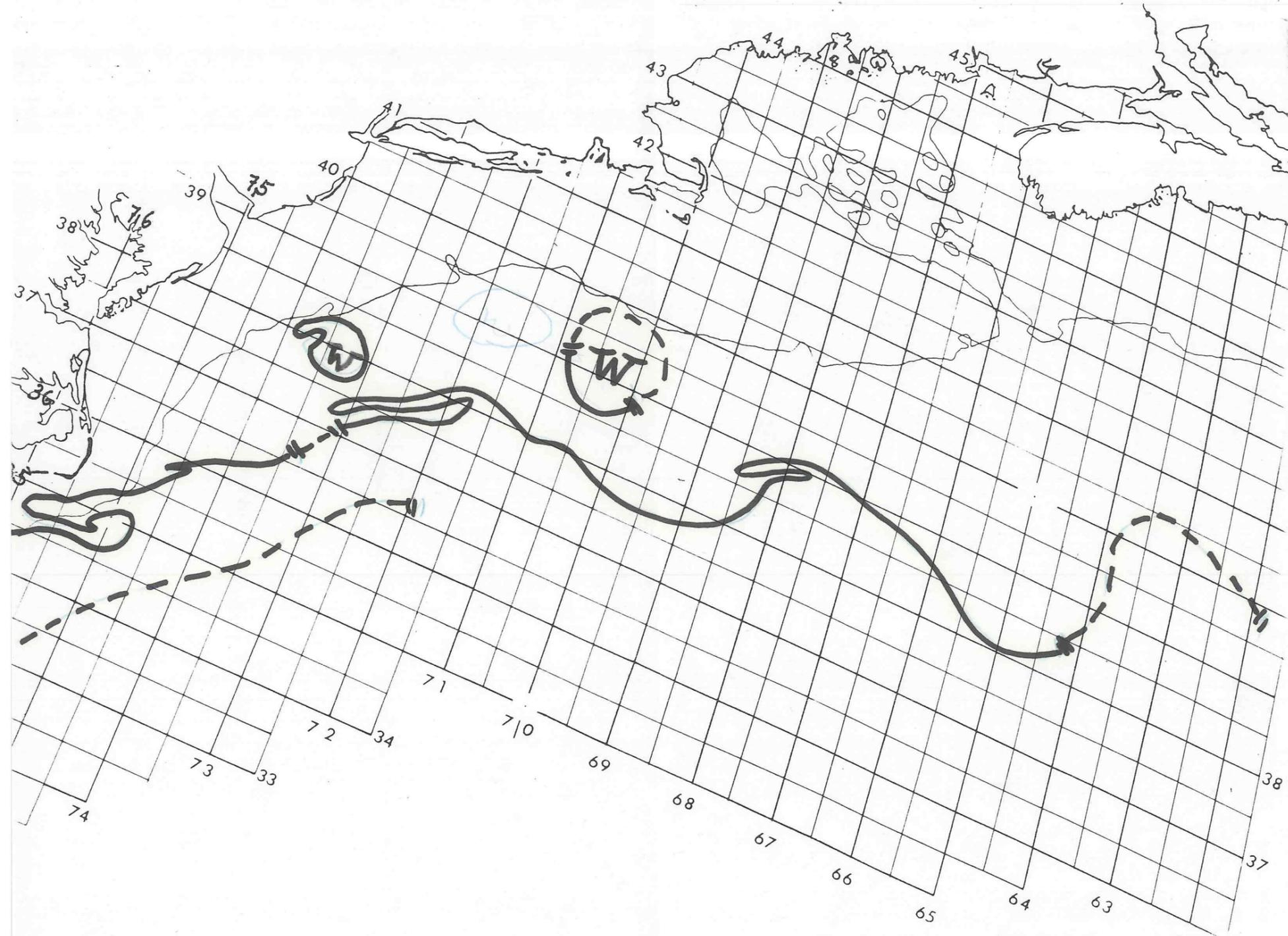


MIAMI SFSS ANALYSIS OF THE GULF STREAM: 05 SEP 1994 PART B



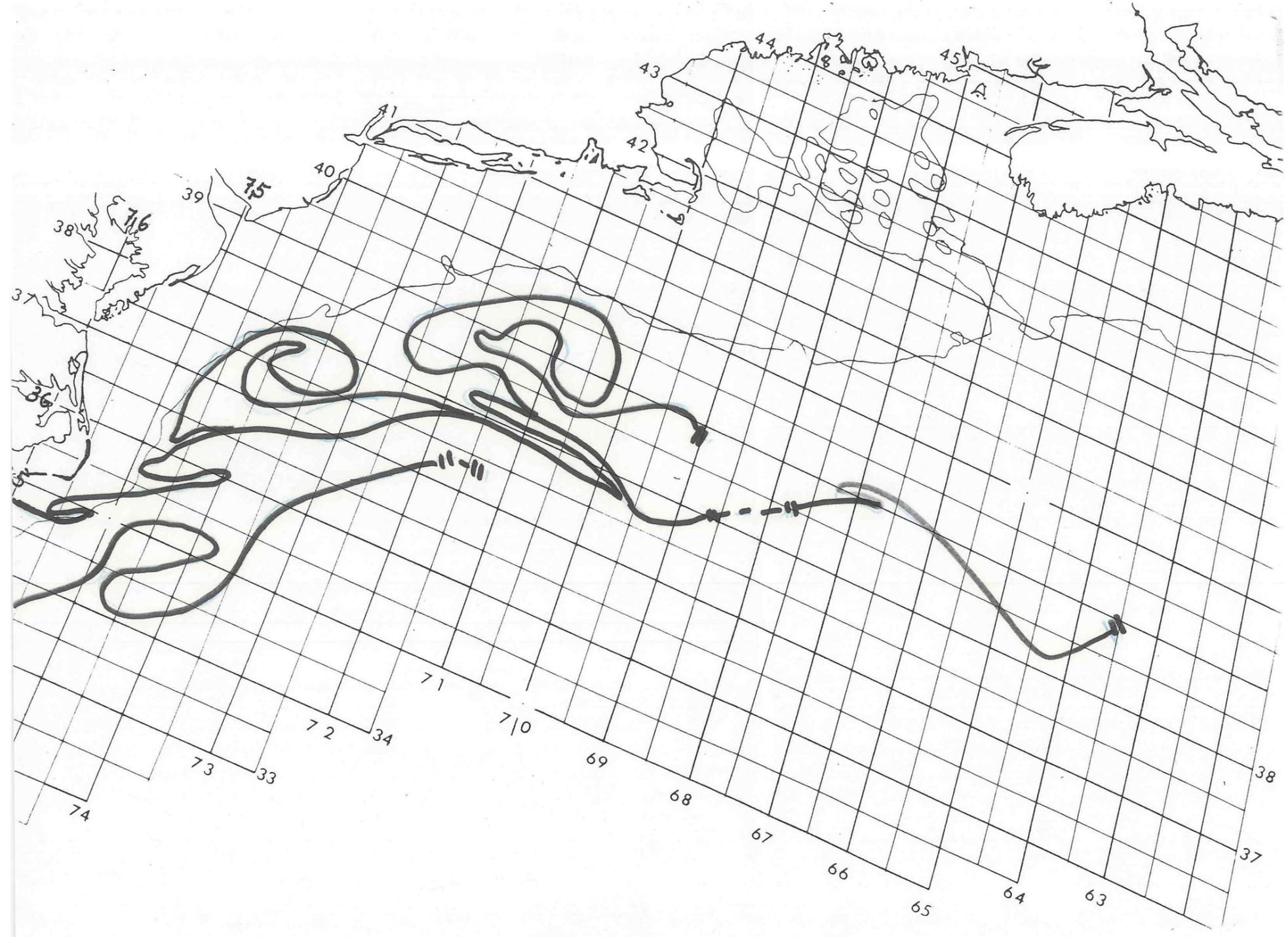


MIAMI SFSS ANALYSIS OF THE GULF STREAM: 07 SEP 1994 PART B





MIAMI SFSS ANALYSIS OF THE GULF STREAM: 09 SEP 1994 PART B









**GULF STREAM SYSTEM  
FLOW CHART NO. 2450**

**NOAA Miami SFSS**

**GULF STREAM SYSTEM  
FLOW CHART NO. 2450**

Date: 14 SEP 1994

Depicted land should not be used for navigation.  
Position lines are for the edges of warmer water.


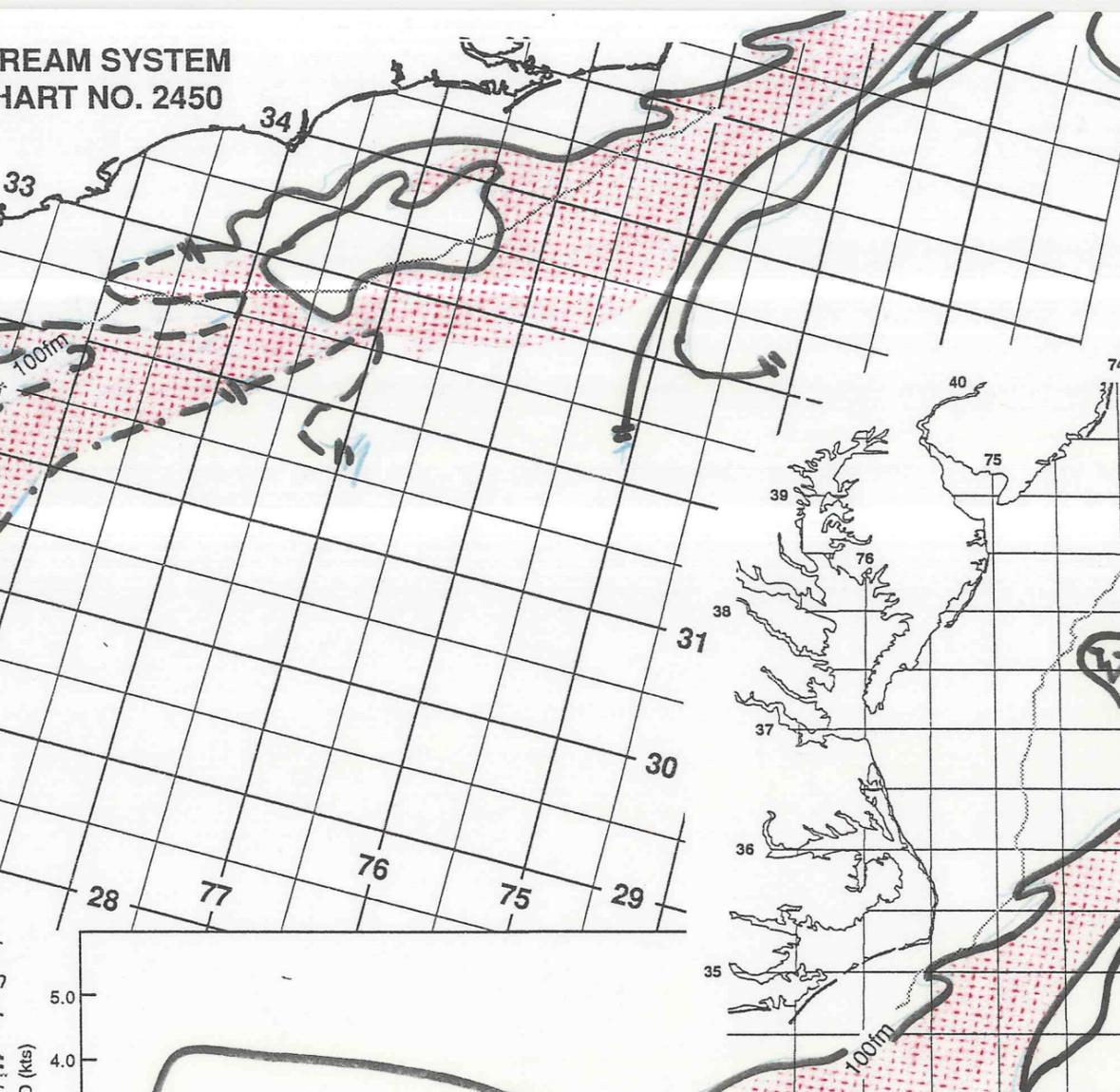
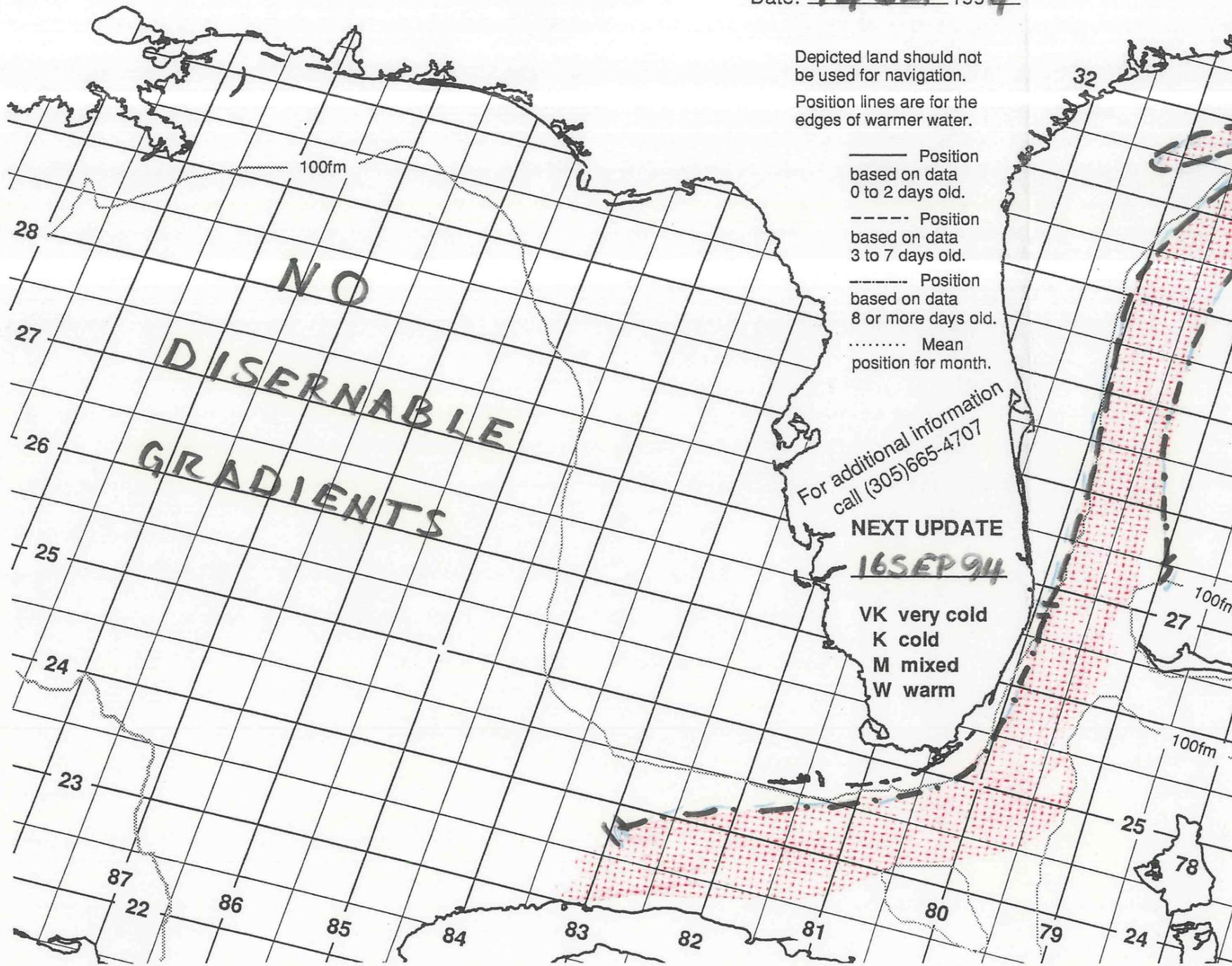
- Position based on data 0 to 2 days old.
- - - - Position based on data 3 to 7 days old.
- ..... Position based on data 8 or more days old.
- ..... Mean position for month.

For additional information call (305)665-4707

**NEXT UPDATE**

16 SEP 94

VK very cold  
K cold  
M mixed  
W warm



**GULF STREAM WALL BULLETIN**

.....

.....

.....

.....

.....

.....

.....

.....

.....

.....

**LOOP CURRENT BULLETIN**

.....

.....

.....

.....

.....


.....

.....

.....

.....

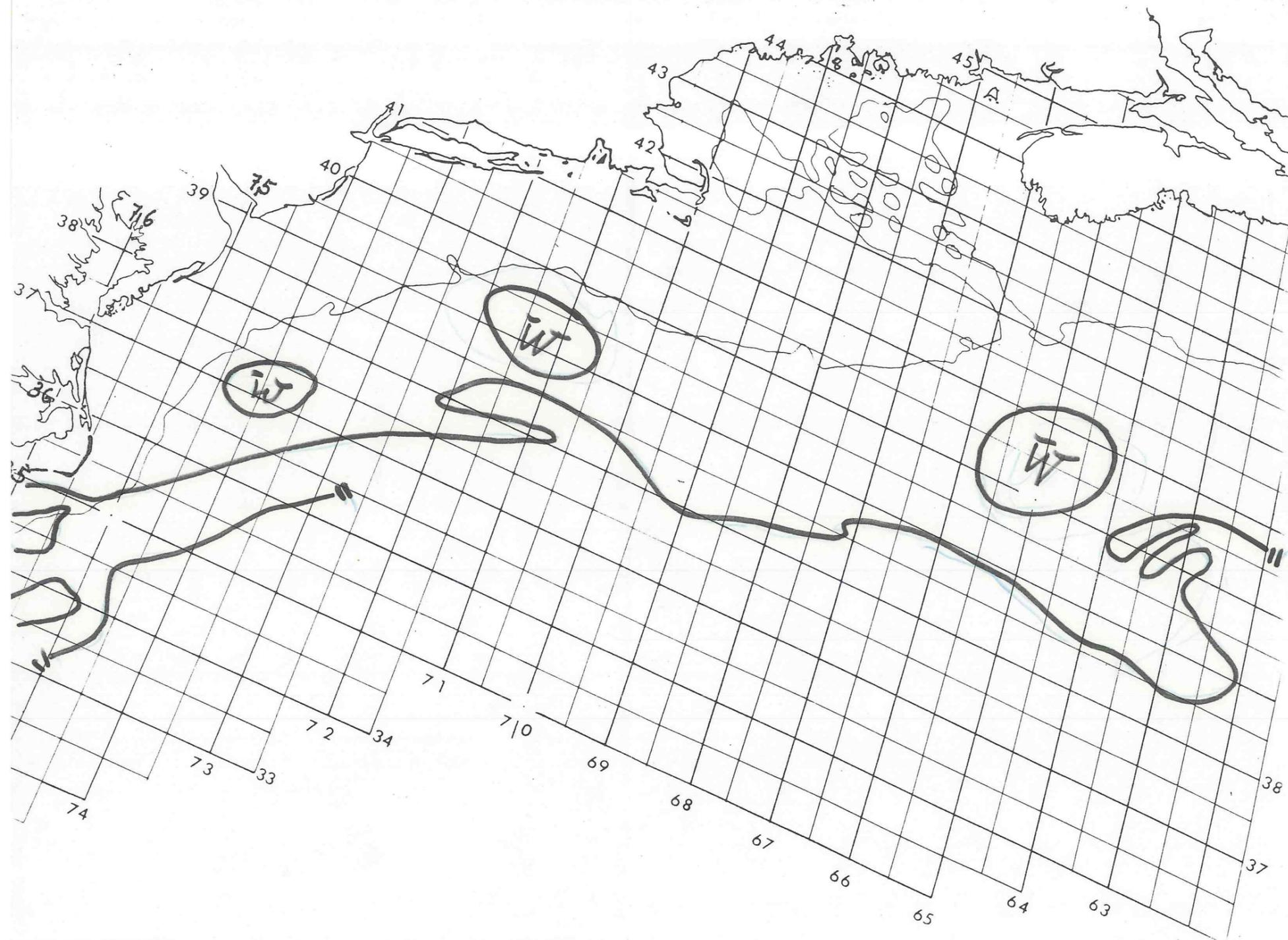
.....





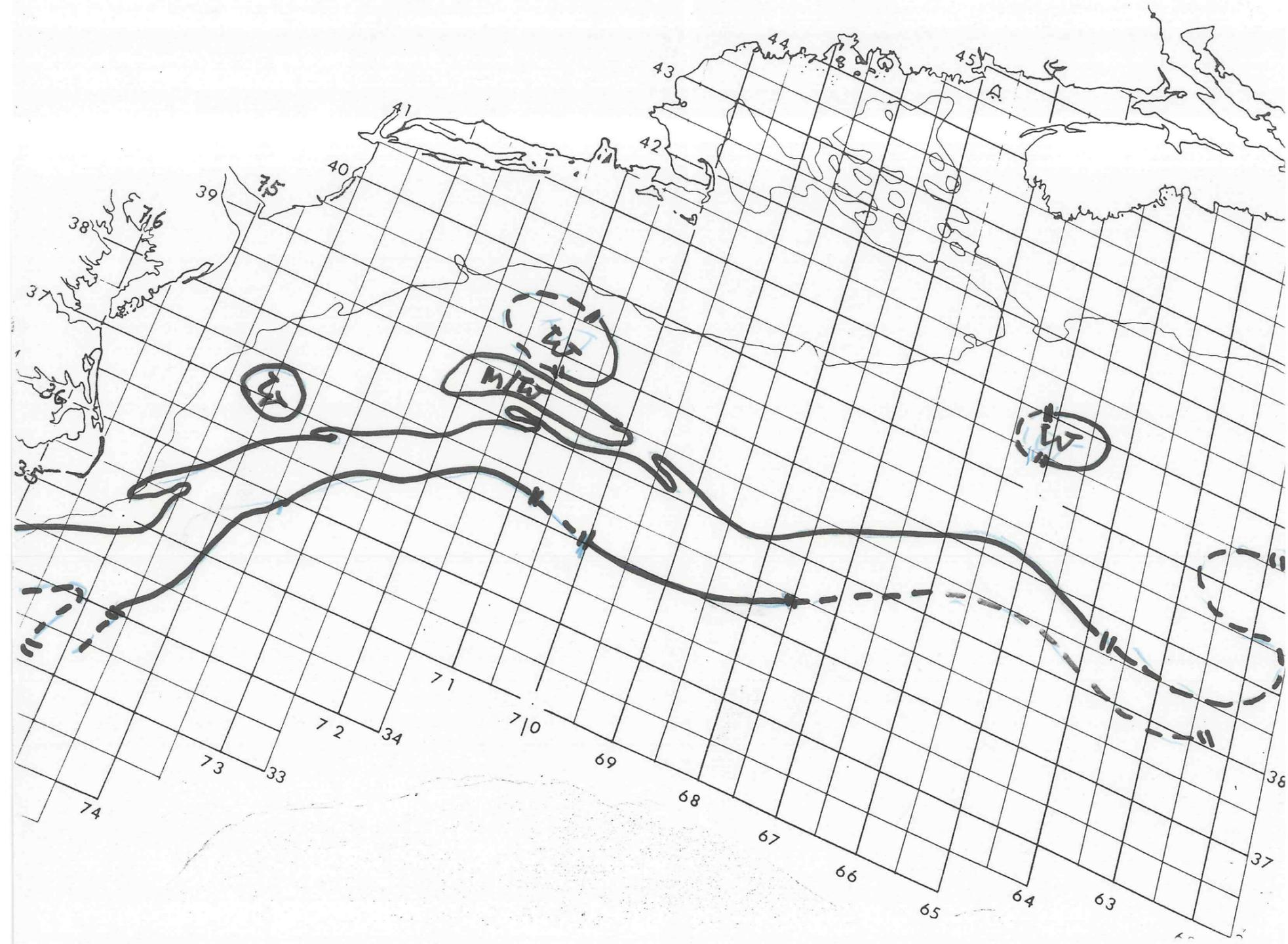


MIAMI SFSS ANALYSIS OF THE GULF STREAM: 16 SEP 1994 PART B





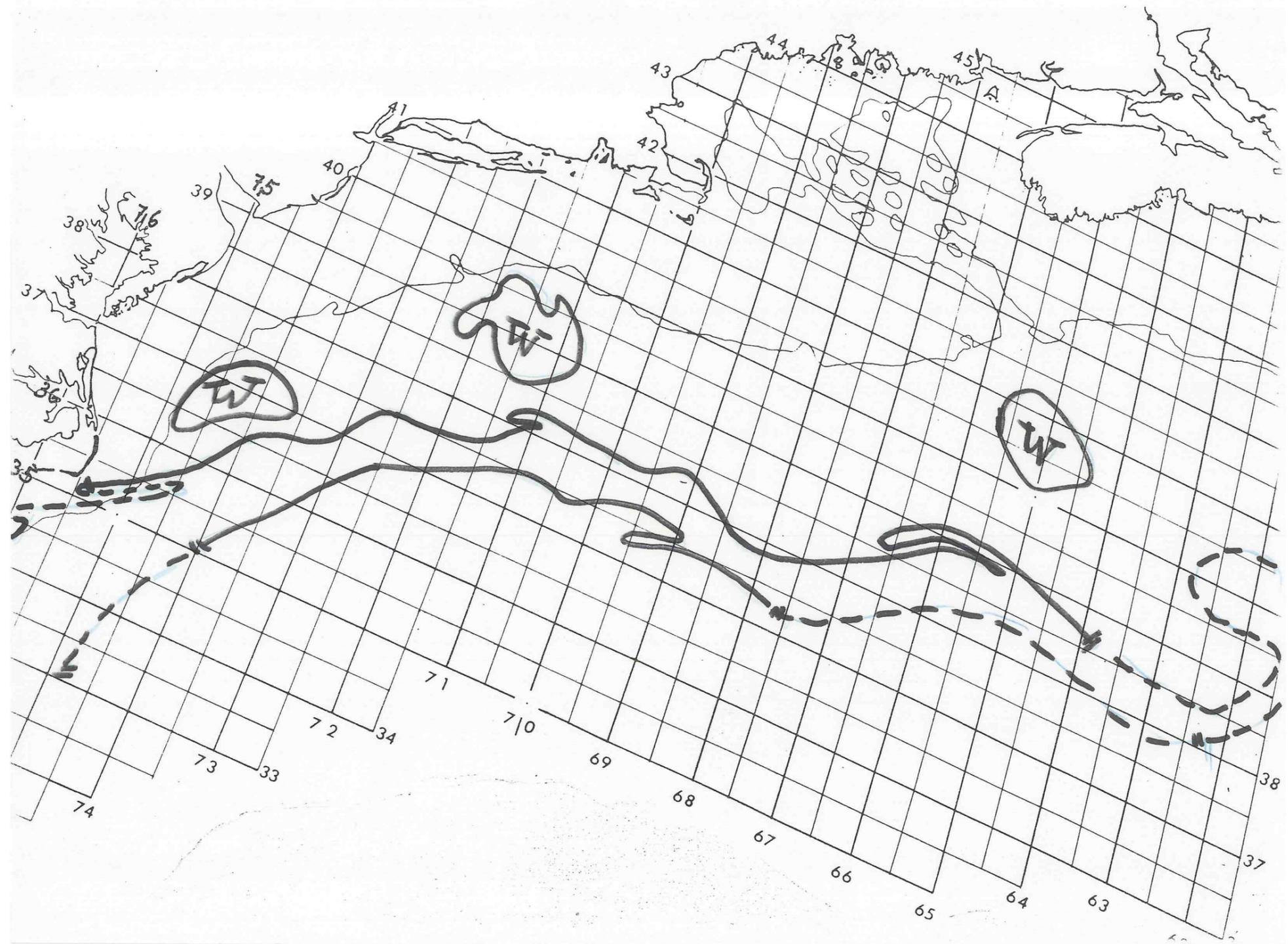
MIAMI SFSS ANALYSIS OF THE GULF STREAM: 19SEP 1994 PART B







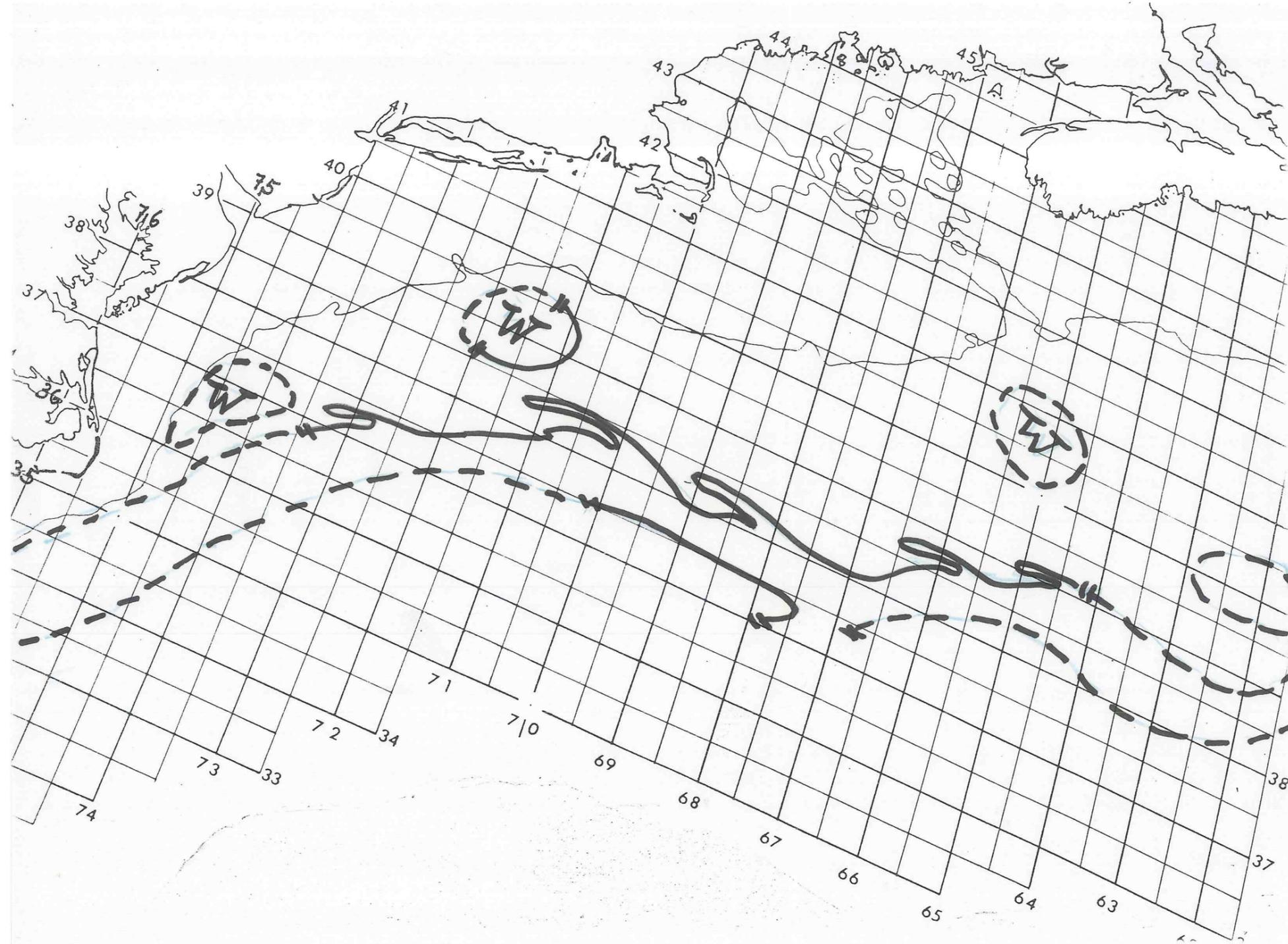
MIAMI SFSS ANALYSIS OF THE GULF STREAM: 21 SEP 1994 PART B







MIAMI SFSS ANALYSIS OF THE GULF STREAM: 26 SEP 1994 PART B







MIAMI SFSS ANALYSIS OF THE GULF STREAM: 30 SEP 1994 PART B

