



Dropwindsonde Moisture Data

Sim D. Aberson, Jonathan A. Zawislak, Kathryn J. Sellwood, Hui Christophersen, and Lisa R. Bucci

RH sensors have historically been unable to accurately measure at low temperature.

Modeling centers automatically reject observations at low temperature and pressure because of this.

Operational center	Temperature	Pressure
European Centre for Medium-Range Weather Forecasting (ECMWF)	<-40 oc	< 300 hPa
United Kingdom Meteorological Office (UKMET)	<-40 oc	
National Oceanic and Atmospheric Administration (GFS)		< 300 hPa

Sensors have improved, and these data may now be quite accurate.

Last year, a software bug leading to a dry bias in the RD94 and mini dropsonde (NRD94) humidity measurements from 2010 to 2015 was discovered. The technical note (https://www.eol.ucar.edu/system/files/software/Aspen/Windows/W7/documents/Tech%20Note%20Dropsonde_Dry_Bias_20160527_v1.3.pdf) describes the background of the dry bias, how to identify impacted files, how to correct existing data, and how to implement a correction in AVAPS; code is now available to correct these data. Data starting from the 2016 hurricane season was not impacted.

As a result of this bug correction, moisture data that were previously reported cannot now reliably be reported. During the 2016 season, these data were reported as missing. NHC requested that these missing values be reported as having 0.1% relative humidity. The true values could, in reality, be between 0% and 12% relative humidity. As the dropwindsonde data are quality controlled, the 0.1% relative humidity values will be filtered with other data and transmitted in real time via TEMP DROP and eventually via BUFR; some will likely be indistinguishable from data that the dropwindsonde can reliably report.

No tests of the impact of this change to operational models was conducted.

	# of Dfiles	# data lines (4 Hz)	# moisture data lines (2 Hz)	# of lines with 0.1% RH	% of RH data that are synthetic
GH	217	927,363	423,510	67,581	16%
G-IV	892	3,446,496	1,662,097	48,147	3%

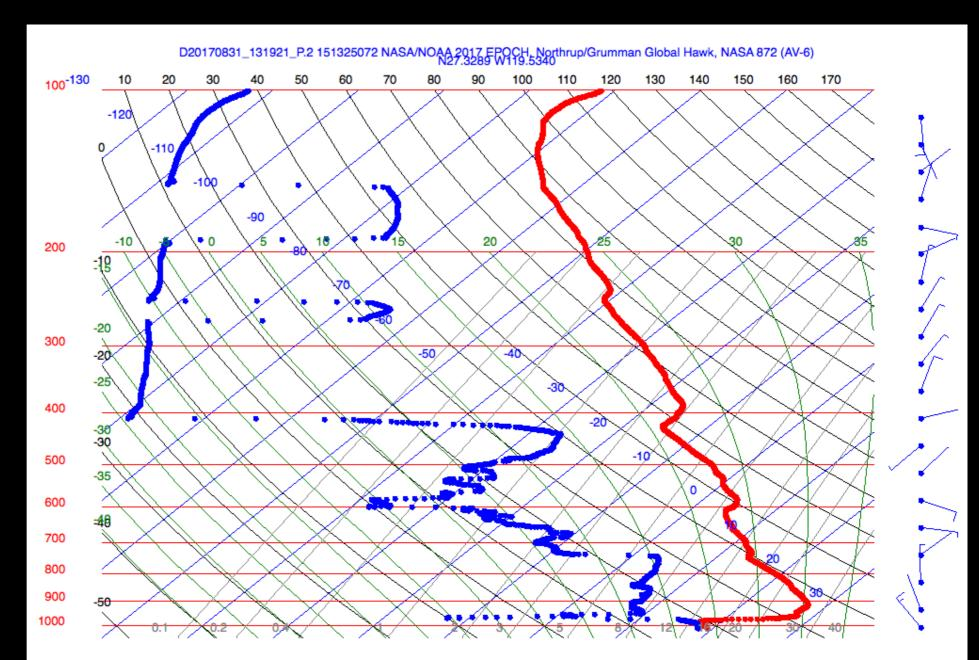
100% of sondes released by the Gulfstream-IV and Global Hawk have these synthetic humidity data.

16% or GH sonde RH data and 3% of G-IV sonde RH data are synthetic.

No P3 (low-level) sondes are impacted.

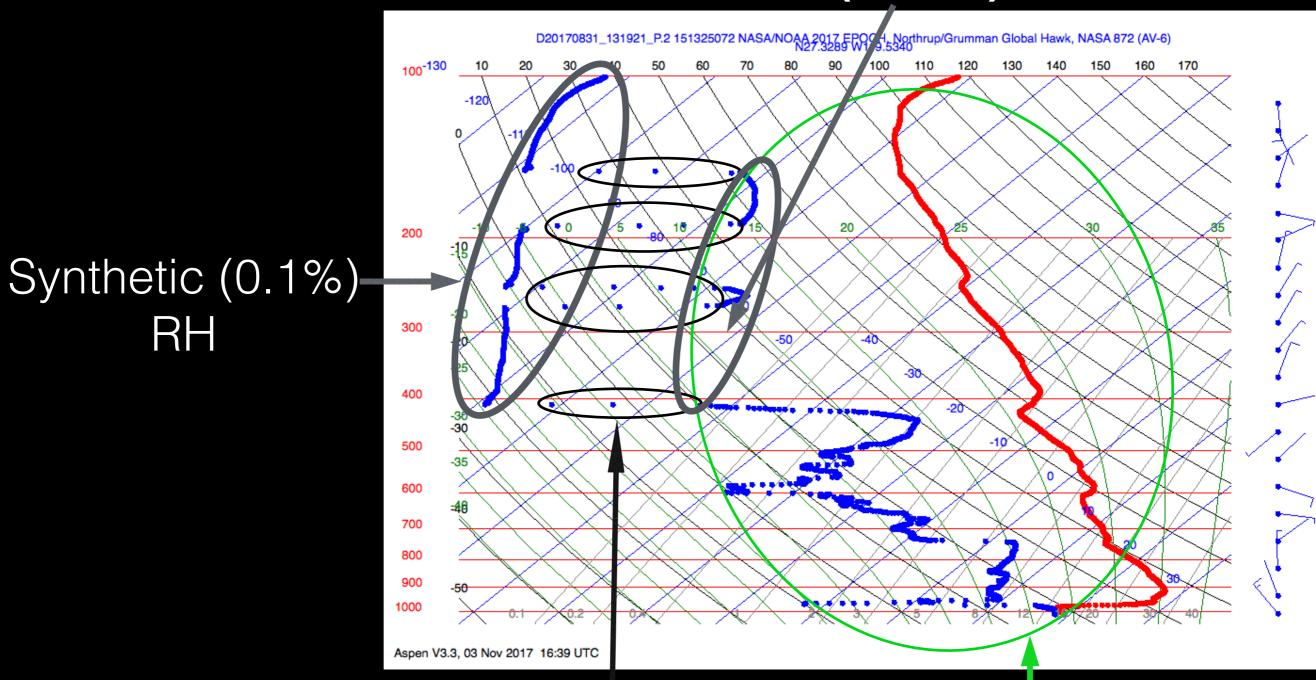
AF sondes not yet available.

Examples



Examples

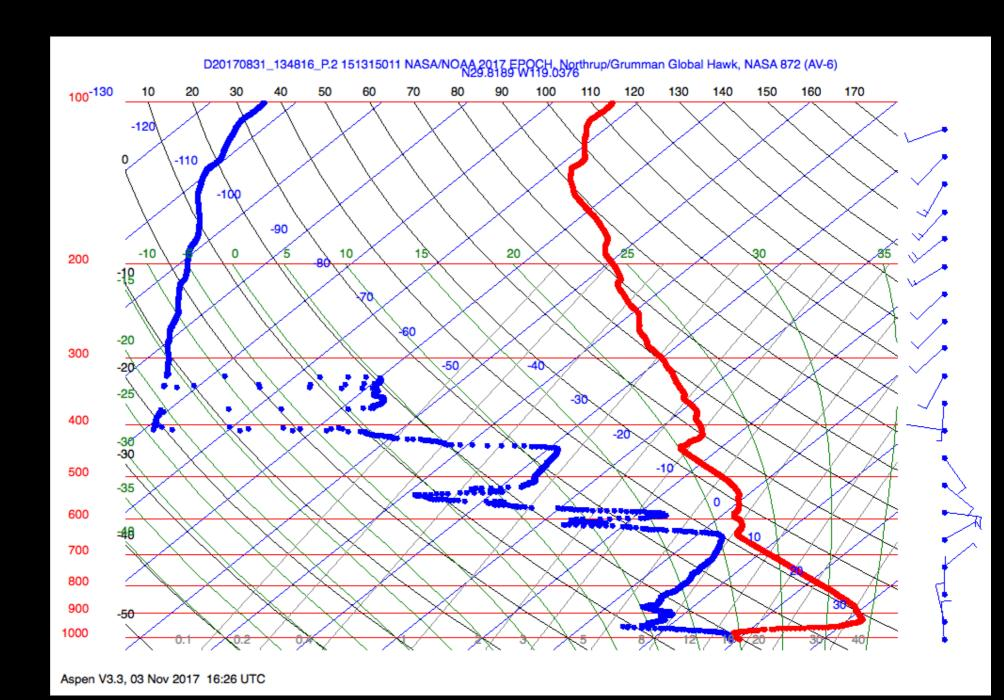
Real (~8.5%) RH



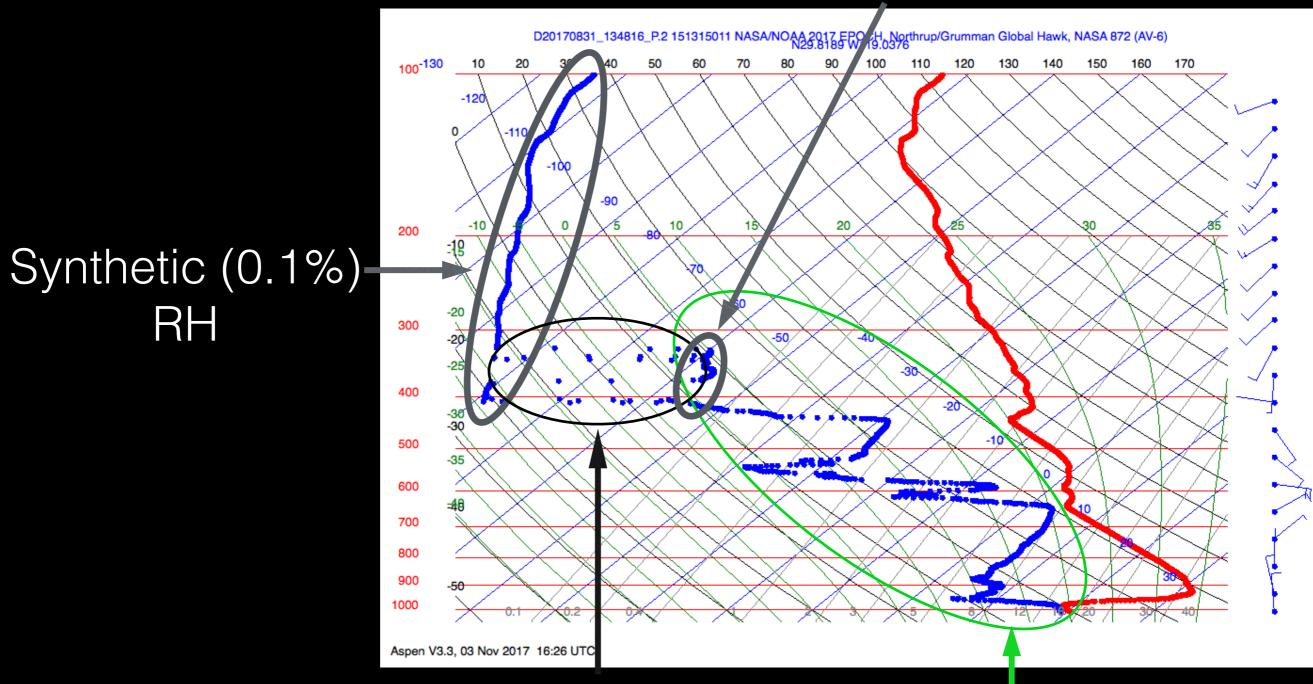
The result of filtering between real and synthetic RH

Real RH

Examples



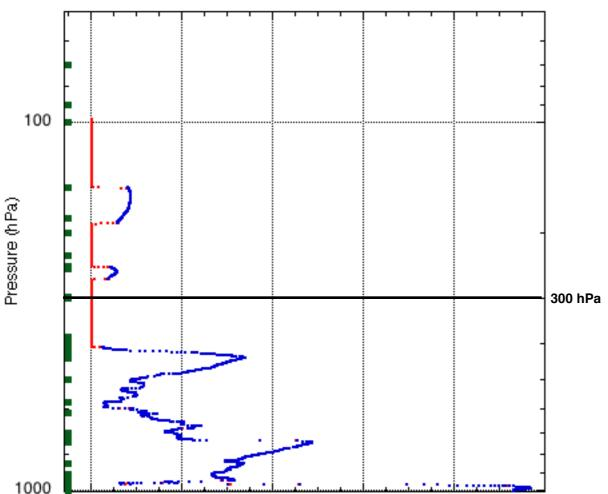
Real (~2.5%) RH



The result of filtering between Real RH real and synthetic RH

Two sondes from last slides processed with and without synthetic data

QC with all data QC with synthetic RH removed



40

Relative humidity (%)

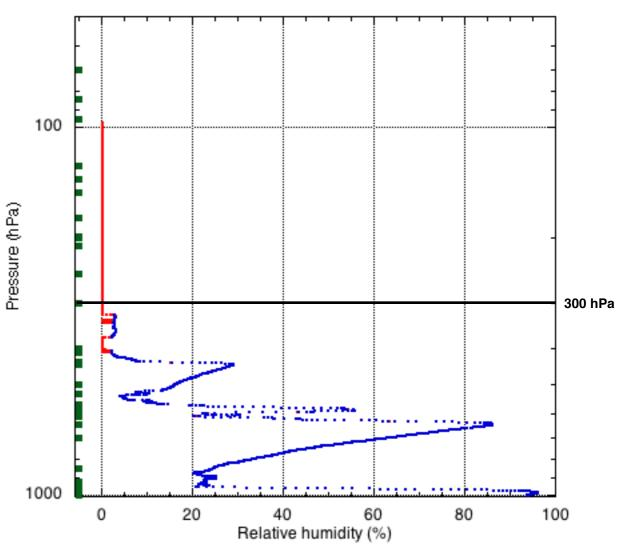
20

60

80

100

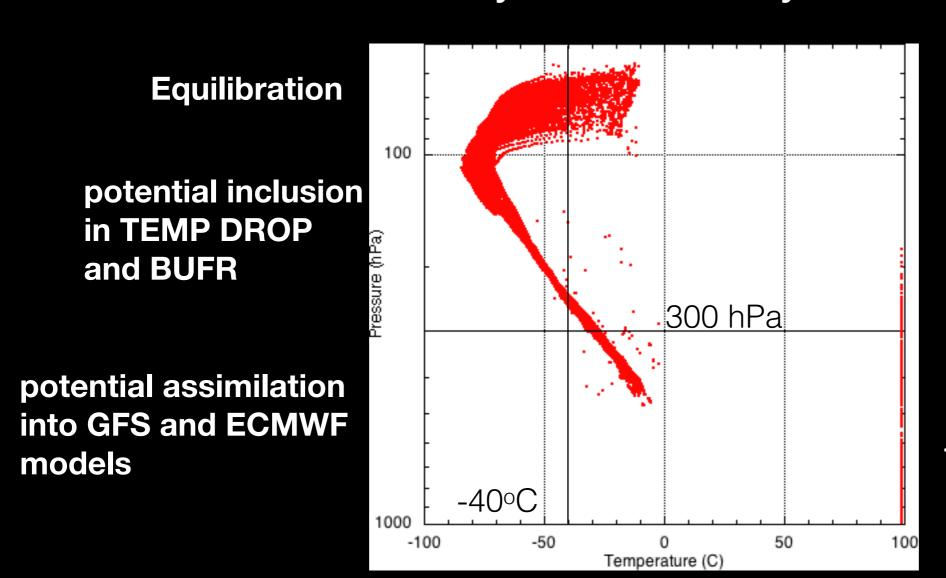
Green squares represent TEMP-DROP levels



217 D-files from Global Hawk flight received 927,363 lines of data (4 Hz) 423,510 lines of humidity data (2 Hz) 67,581 lines have 0.1% relative humidity 1804 of these lines have 0.1% RH with no temperature 16% of the humidity data have synthetic information

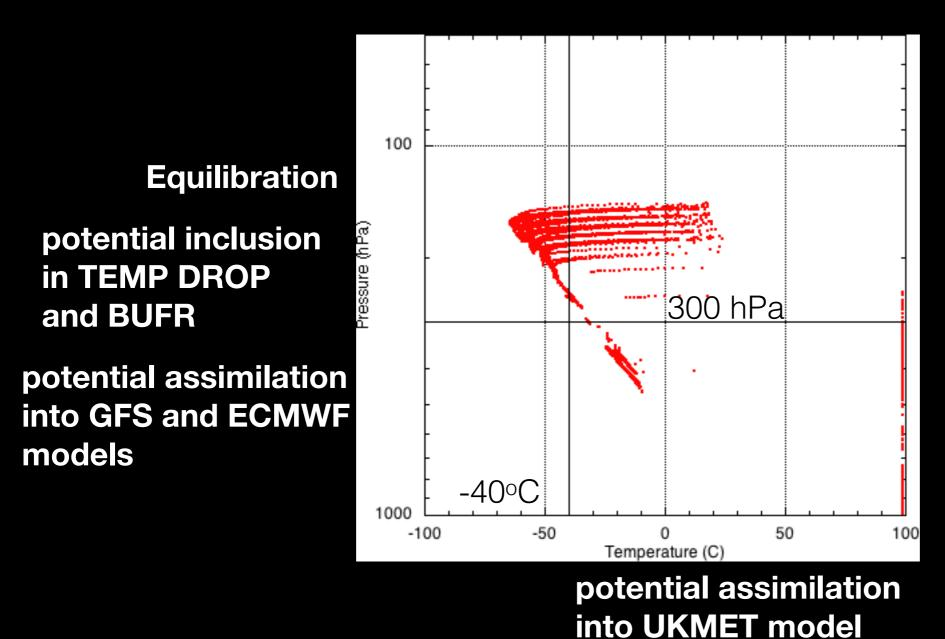
potential assimilation

into **UKMET** model




Missing temperatures ?

892 D-files from NOAA G-IV flights received 3,446496 lines of data (4 Hz) 1,662,097 lines of humidity data (2 Hz) 48,147 lines have 0.1% humidity (all from G-IV) 3% of the humidity data have synthetic information



Missing temperatures ?

Reports of relative humidity with no temperature



The current National Hurricane Operations Plan (Appendix G) for TEMP-DROP messages states

Dew-point depressions for relative humidities less then 20% are encoded as 80. When air temperature is below –40C report Dnn //.

This appears to be a legacy of the way NOAA encoded RAOB messages during the mid-20th century. Sensors, specifically those in the NCAR dropwindsonde, can now measure relative humidity at low temperature accurately, and NCAR engineers suggest that this practice may be outdated. In fact, this rule was never followed for dropwindsonde data since the advent of the NCAR dropwindsonde in 1997.

Recommendation: Remove this wording from the National Hurricane Operations Plan